Bridging OUR COMMUNITIES

## 2011-2014











THE 2011-2014 TRANSPORTATION IMPROVEMENT PROGRAM



# 2011-2014 Transportation Improvement Program (TIP)

for the Houston-Galveston Transportation Management Area

## PUBLIC MEETING DATE OF THE 2011-2014 TRANSPORTATION IMPROVEMENT PROGRAM:

June 17, 2010

Additional information regarding the public comment period including dates and locations of additional public presentations is available on the H-GAC website:

http://www.h-gac.com/taq/public\_info/default.aspx


## Adopted By Transportation Policy Council June 25, 2010

#### **Publication Date**

October, 2010\*

The contents of this report reflect the views of the authors who are responsible for the opinions, findings, and conclusions presented herein. The contents do not necessarily reflect the views or policies of the Federal Highway Administration, the Federal Transit Administration, or the Texas Department of Transportation.

http://www.h-gac.com/taq



#### **Table of Contents**

Preface	
Executive Summary	
Chapter 1 — Regional Overview and the Transportation Planning Process	1-3
Chapter 2 — Highway Projects	2-1
Federal and State Funding Categories	2-3
Table 2-1. 2011-2014 TIP Federal And State Funding Categories	
Project Listing	
Table 2-2. Chapter 2 Organization	
Houston District—FY 2011 Highway Projects	
Houston District—FY 2012 Highway Projects	2-14
Houston District—FY 2013 Highway Projects	2-24
Houston District—FY 2014 Highway Projects	
Beaumont District—Highway Projects	2-38
Grouped Projects/Statewide CSJs	2-39
Chapter 3 — Transit Projects	3-1
Transit Overview	3-3
Transit Providers	3-3
Transit Funding Categories	3-4
Table 3-1. Transit Funding Categories	3-4
Urban Areas and Formula Funds	3-5
Organization of This Chapter	3-6
Table 3-2. Chapter 3 Organization	3-6
FY 2011 Transit Projects	3-7
FY 2012 Transit Projects	3-14
FY 2013 Transit Projects	3-21
FY 2014 Transit Projects	3-29
Chapter 4 — Locally Funded Regionally Significant Projects	4-3
Organization of This Chapter	4-3
Table 4-1. Chapter 4 Organization	4-4
Locally Funded Regionally Significant Projects	4-5
Chapter 5 — Financial Plan	5-3
Highway and Air Quality Programs by Fiscal Year	5-4
Highway and Air Quality Programs—Grand Totals	5-5
Transit Programs—Federal Dollars	5-6
Transit Programs—Total Dollars	5-6
Transit Programs—FTA 5311 Funds	5-6
TIP Projects by Funding Category and Funding Source	5-7

TIP Projects by Coordinated Development Programs	5-8
TIP Projects by County and Fiscal Year	
TIP Projects by Sponsor and Fiscal Year	
Chapter 6 —Self Certification and Compliance	
Resolution	
MPO Self Certification Compliance	
Metropolitan Planning	
Statewide Planning	6-4
Title VI, Civil Rights Act of 1964	6-4
Environmental Justice	6-4
Disadvantaged Business Enterprises in Planning Projects	6-5
Americans with Disabilities Act of 1990	6-5
Restrictions On Influencing Certain Federal Activities	6-5
Clean Air Act: Air Pollution Prevention & Control	6-5
Appendix A — Progress from 2008-2011 TIP	A-1
Organization of Appendix A	A-3
Progress from 2008-2011 TIP	A-5
Appendix B — Project Development	B-3
Project Development for the TIP	B-3
Project Readiness For The TIP	B-3
Environmental Analyses	B-4
Plans, Specifications & Estimates (P, S & E)	B-4
Right-of-Way Acquisition	B-4
Other Factors Affecting Readiness	B-5
Appendix C — Unified Transportation Program State and Federal Funding Categories	C-1
Table C-1. Unified Transportation Program State and Federal Funding Categories	C-3
Appendix D — Projects Undergoing Environmental Assessment	D-1
Organization of Appendix D	D-3
Projects Undergoing Environmental Assessment	
Appendix E — Resolutions	E-1
Resolution No. 2035-21-RTP: Certifying Conformity for the 2035 RTP	E-3
Resolution No. 2035-29-RTP: Approving the 2011-2014 TIP	
Appendix F — Acronyms	
Transportation and Air Quality Planning Acronyms	F-3
Appendix G — Public Comments	
Public Involvement Process for 2011-2014 TIP	G-3
Overview of Formal Public Comment Period	
Table G-1. TIP Public Meetings for the 2011-2014 TIP	
Appendix H — Air Quality Conformity	
Executive Summary	H-3
Milestones	

Conformity Requirements	H-4
Regional Inventory	H-5
Motor Vehicle Emission Budgets	H-5
Table H-1. Reasonable Further Progress (RFP) Review Motor Vehicle Emission B	udgets H-5
Conformity Tests	H-5
Modeling	Н-6
Conformity Analysis Results	Н-6
Table H-2. Conformity Analysis Summary	Н-6
Figure H-1. VOC Emissions Summary	H-7
Figure H-2. NOx Emissions Summary	H-7
Background Information on Conformity	H-8
Endorsements/Resolutions	H-9
Resolution No. 2035-21-RTP: Certifying Conformity for the 2035 RTP	H-10
Federal Joint Conformity Determination	H-12
Appendix I — NOT USED	N.A.
Appendix J — Statewide Programs	J-1
Statewide Programs	J-3
Table J-1. Statewide CSJs	J-4
Organization of this Appendix	J-5
Table J-2. Appendix J Organization	J-5
Funding Summary by Funding Category and Fiscal Year	J-6
Funding Summary by Funding Category and Funding Source	J-6
Houston District—Bicycle and Pedestrian	J-7
Houston District—Bridge Replacement and Rehabilitation	J-8
Houston District—ITS—Intelligent Transportation Systems Deployment	J-27
Houston District—Landscaping	J-30
Houston District—PE—Preliminary Engineering	J-36
Houston District—Preventative Maintenance and Rehabilitation	J-37
Houston District—Safety	J-73
Beaumont District— Bridge Replacement and Rehabilitation	J-94
Beaumont District—Preventative Maintenance and Rehabilitation	J-97
Beaumont District—Safety	J-107

### **PREFACE**

The 2011 – 2014 *Transportation Improvement Program (TIP)* is the Houston-Galveston Area Council listing of all federally funded and regionally significant transportation projects within the eight- county region which will be implemented over the next four years.

The *TIP* is the result of a collaborative effort of participating local governments, the public, the Federal Highway Administration, Federal Transit Administration, public transportation providers, and the Texas Department of Transportation.

The projects in the TIP are consistent with achieving the goals of the 2035 Regional Transportation Plan.

#### **Executive Summary**

A regional overview and discussion of how the *TIP* supports the goals of the long-range plan. This chapter identifies the goals of the *RTP* and demonstrates the relationship between the goals of the plan and projects selected for the *TIP*.

#### Chapter 2:

Describes the federal and state funding categories and lists the projects that will use federal and state funds. The lists are organized by year and then by street name.

#### Chapter 3:

Identifies the regional transit providers, describes the transit formula programs and identifies the projects that will be receiving Federal Transit Administration funds over the TIP timeframe.

#### Chapter 4:

Lists the locally funded regionally significant projects scheduled for implementation within the TIP timeframe.

#### Chapter 5:

The fiscal overview of the 2011-2014 TIP. The information includes the accounting and demonstration of fiscal constraint, various financial summaries including by program area, by sponsor and by county.


#### Chapter 6:

Represents the MPO compliance that this TIP is developed in accordance with SAFETEA-LU requirements and meets other mandated requirements set forth in federal, state, environmental and civil rights regulations including the Americans with Disabilities Act, Older Americans Act, and the Rehabilitation Act.


#### Appendices A - K:

Include additional background information into the development of the TIP. Appendices include listing air quality benefits for specific projects, project evaluation and modification policies, demonstration of accomplishments from the 2008–2011 TIP, public comment review, demonstration of compliance with federal, state, and civil requirements, and the representatives involved in the development of the 2011-2014 TIP.





#### THE 2011-2014 TRANSPORTATION IMPROVEMENT PROGRAM







OUR COMMUNITAES





## THE 2011-2014 TRANSPORTATION IMPROVEMENT PROGRAM

The Transportation Improvement Program (TIP) is the implementation device for the Regional Transportation Plan (RTP). It identifies all regionally significant transportation projects proposed for implementation in the next four-years in the Houston region, project costs and federal, state and local funding sources. The TIP includes capacity expansion for roadway, transit and bike facilities, as well as operational and service improvements such as signal synchronizations, intersection reconfiguration, freeway ramp modifications, new bus routes, etc. The 2011-2014 TIP contains more than nine hundred transportation projects totalling over \$9.8 billion to maintain, enhance and expand the regional transportation system.

In developing the 2011-2014 TIP, the region's policy makers emphasized that the best projects are those that address a variety of transportation needs. Toward that end, projects were selected for inclusion in the TIP if the scope of work will result in traffic flow improvements, air quality benefits, enhanced multimodal options, and safety and security improvements for travelers. As a result, the 2011-2014 TIP is a priority list of projects that have the greatest impact on regional mobility and advance the five goals of the 2035 RTP.

#### SYSTEM EXPANSION AND PRESERVATION

#### **TRANSIT**

In a region with a population greater than 5 million residents and growing, there is an increasing need for reliable public transportation. A recurring comment from the public regarding transportation plans is the desire for more transit options across the region.

FOR MORE INFORMATION GO TO WWW.H-GAC.COM/TRANSPORTATION.

#### 2035 RTP GOALS

- Improve mobility and reduce congestion
- Improve access to jobs, homes and services
- Increase transit options
- Coordinate transportation and land use plans
- Create a healthier environment

#### 2011-2014 TIP PROGRAM AREAS

- System Expansion and Preservation
- Demand Management and Air Quality
- Operations Management

The 2011-2014 TIP programs over \$4.5 billion for projects that enhance and expand the existing public transportation service network. The most significant transit investment in the TIP will be the implementation of five light rail lines: the North, East End, Southeast, University and Uptown lines identified in METRO Solutions. Other important transit investments include additional service routes, more direct express services, and the initiation of an alternatives analysis for high-capacity transit services in the US 90A corridor south of the Texas Medical Center. This study

#### **PROJECT SELECTION PROCESSS**

Projects in the 2011-2014 TIP have been identified as priorities for the Houston region through a cooperative transportation planning process. That federally mandated process and the role of various regional entities is generalized below:

- 1. Projects included in the Plan and subsequently in the TIP, are identified by projects sponsors, namely the state and local government entities. H-GAC assists sponsors in developing projects in a number of ways, including developing demographic forecasts for the region and conducting planning studies that identify infrastructure and service improvements needs.
- 2. Prior to inclusion in the Plan, H-GAC staff evaluates projects in terms of regional benefits and consistency with fiscal and air quality constraints. This effort is undertaken with various subcommittees and in conjunction with local governments.
- 3. Once a project is included in the Plan, it proceeds through the development process. This includes environmental review, design, preliminary engineering, and right-of-way acquisition, as appropriate. For any given project, a variety of agencies, as well as the public, are involved in reviewing plans, designs and funding strategies at various stages in the development process. Large infrastructure projects often have several sources of funding from all levels of government (federal, state and local).
- 4. H-GAC staff and TPC committees evaluate projects based upon criteria approved by the TPC. Projects selected by the Texas Transportation Commission, including transit projects, are included in the TIP subject to TPC concurrence.
- Once the TIP is adopted, it is included in the Statewide TIP (STIP). The STIP is approved by federal agencies.
- Public comment on the Plan, TIP and STIP are required prior to final adoption.

## Transportation needs identified



Projects sponsored by cities, counties and transportation agencies



Regionally significant projects evaluated and included in the Regional Transportation Plan (RTP)



RTP adopted by the TPC



Highest priority projects
evaluated and ranked for
inclusion in the
Transportation
Improvement Program (TIP)



TIP is adopted by TPC



TIP is combined into the Statewide Transporation Program, approved by the Texas Transportation Commission complements those already underway in the US 290 (Northwest) and SH3 (Southeast) corridors, and advances the vision of region-wide commuter rail service outlined in the 2035 RTP.

While METRO is the largest provider of public transportation in the region, other counties and service providers have been responding to the growing needs and requests for transportation beyond the METRO service area. The 2011-2014 TIP includes bus service expansion in Fort Bend, Brazoria, Galveston, Montgomery and Harris Counties.

#### ROADWAYS

This program area consists of all investments for construction, widening, rehabilitation and maintenance of the region's roadway system. At just over \$5.4 billion, it represents the largest program category in the 2011-2014 TIP.

### PRESERVATION AND MAINTENANCE

Cost for maintaining and rehabilitating the roadway and transit systems continue to rise as facilities age. The 2035 plan indicates that, over time, added capacity projects will decrease as a share of total expenditures relative to system preservation costs. Routine maintenance of roadways, bridges, overpasses, transit stations and transit routes will also account for an increasingly greater share of expenditures as these systems expand.

#### **MAJOR CORRIDOR PROJECTS**

#### **Transit & Livable Centers**

- Transit Capital \$4.6B
- Transit Service \$53M
- Livable Centers \$39M

#### **Demand Management and Air Quality**

- Clean Vehicles \$25M
- Demand Management \$11M
- Pedestrian/Bicycle Improvements \$77.6M

#### **Operations Management**

■ ITS (Regional) – \$143M

#### **System Development and Preservation**

#### SH 99 - \$1.6B

- Construct Segments E, F1, F2
- Construct grade separations and approaches along Segment D
- Design Segments C and G

#### **Hempstead Hwy - \$965M**

- Design and construct 4 managed lanes from Jones Rd. to Mangum,2 lane frontage roads, and detention ponds
- Design 4 managed lanes from Huffmeister to Jones Rd.
- Widen segment from 12th to Washington to 6 lanes

#### Hardy Downtown Connector - \$423M

Construct extension of Hardy toll Rd. from Loop 610 to US 59

#### BW 8 - \$120M

■ Widen southwest segment From US59 S. to SH 288

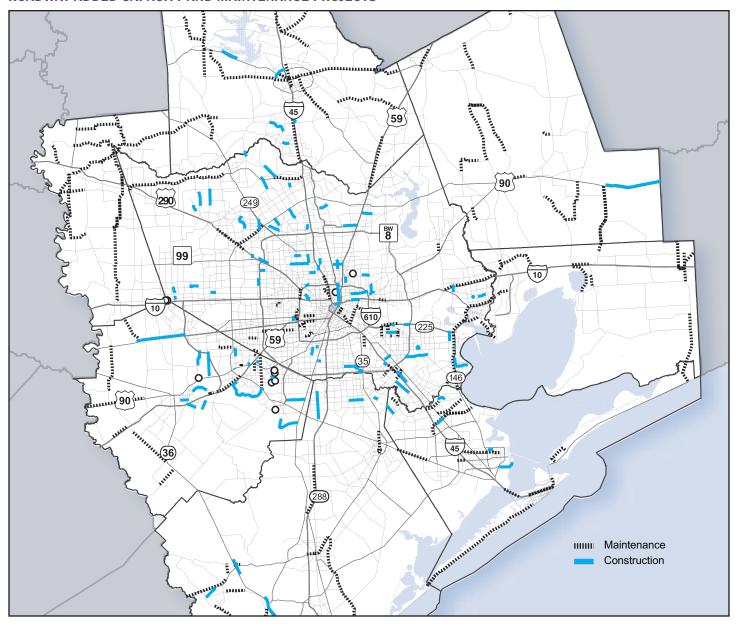
#### SH 36 - \$31.1M

Widen sections in Brazoria County

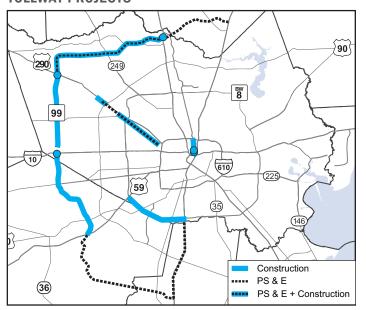


hoto: Courtesy of METRO

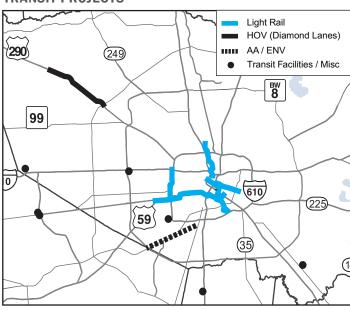
#### **ROADWAY ADDED CAPACITY AND MAINTENANCE PROJECTS**



#### **TOLLWAY PROJECTS**



#### **TRANSIT PROJECTS**





METRO's Bike on Buses program has seen a steady rise in activity over the last three years. Boarding for the first quarter of FY '10 increased by more than 34 percent over the same period last year.

#### BICYCLE AND PEDESTRIAN

Improving connections between modes of travel and destinations is a primary objective of the 2011-2014 TIP. The TIP invests \$77.6 million in bicycle and pedestrian improvements. Significant bicycle and pedestrian projects funded in the 2008 TIP include:

Sugar Land Town Center: \$2.8 million

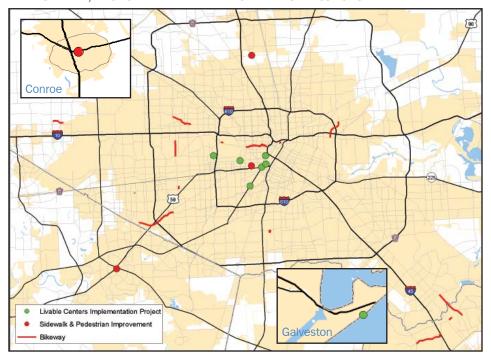
Airline District: \$3.2 million

Montrose Neighborhood: \$2.0 million Keegans Bayou trail: \$5.8 million Buffalo Bayou trail: \$5.4 million

West White Oak Bayou trail: \$5.4 million

Midtown Houston: \$2.5 million

#### PEDESTRIAN, BICYCLE AND LIVABLE CENTERS PROJECTS



#### LIVABLE CENTERS

Among the challenges in developing a regional transit system is the ability to establish service in areas that can generate consistent ridership. One of the solutions to that challenge is transit-oriented development known as Livable Centers. The 2011-2014 TIP invests \$39 million dollars for the implementation of Livable Centers. This investment will facilitate the creation of new town centers that will provide closer live-work-play options.

Examples of Livable Centers in our region include The Woodlands Town Center and Sugar Land Town Center, both described in national publications as "Best Places to Live."



These centers include bicycle, transit, and pedestrian elements that reduce the vehicle trips needed within local areas and reduce the demand on existing thoroughfares. Ideally, Livable Centers projects may be a part of a community's vision for itself helping define its identity and character.

> Uptown Pedestrian Streetscapes: \$18.5 million

Seawall Blvd: \$7.7 million City of Conroe: \$12.4 million

#### DEMAND MANAGEMENT AND AIR QUALITY

Travel demand management projects are designed to reduce demand on our roadways during peak travel periods.

#### COMMUTE SOLUTIONS



The largest demand management program in the 2011-2014 TIP is called Commute Solutions. The Commute Solutions program offers incentives for individuals to use carpools and vanpools as an alternative to driving alone. Commute Solu-

tions also offers incentives to employers to promote carpooling, vanpooling and teleworking for their employees. The 2011-2014 TIP invests \$11 million dollars in the Commute Solutions program.

#### CLEAN AIR ACTION



Clean Air Action is a federally funded public education program that focuses on the health hazards of exposure to ground level ozone, otherwise known as smog from on-road motor vehicles. The 2011-2014 TIP programs \$2.5 million for Clean Air Outreach.

Starting and expanding a telecommuting program in your workplace can improve employee performance, reduce costs, and save valuable time.

#### **CLEAN VEHICLES**



The Clean Vehicles Program provides grant assistance to public and private fleet managers for the retrofit and replacement of older diesel engines. Over the past five years, H-GAC's Clean Vehicles Program has replaced over 2,045 heavy-duty engines and developed several alternative fueling stations

while generating reductions of approximately 1,089 tons per year of NOx. The 2011-2014 TIP programs \$25 million for Clean Vehicles.



The H-GAC Drayage Loan Program is a low interest loan program that enables eligible truck owners to finance the purchase of newer, cleaner and more environmentally-friendly trucks.

#### **OPERATIONS MANAGEMENT**

perational projects aim to improve system efficiency. Operations management projects tend to be relatively low cost improvements that often have significant benefits in terms of improved traffic flow and safety. The 2011-2014 TIP programs over \$400 million dollars for projects designed to improve traffic flow on existing roadways.

#### **ACCESS MANAGEMENT**

Traffic flow strategies, often called access management, include synchronizing traffic signals, improving informational signs along roadways, extending turning bays, consolidating driveways and constructing raised medians. Access management is intended to reduce conflict points along thoroughfares and move traffic more efficiently without adding additional through lanes. These improvements benefit regional air quality by reducing delay and idling. They reduce vehicle conflict points thereby improving system safety.

#### GOODS MOVEMENT

The 2035 RTP forecasts a three-fold increase in the movement of goods through the region by 2035. In an effort to address this issue the TIP includes projects that will improve access to the region's marine ports. The 2011-2014 TIP funds freight traffic improvements into and out of the Port of Houston as well as improvements to the roads that access and connect



The purpose of the Regional Goods Movement plan is to enhance regional freight mobility, develop a safe and efficient goods movement system, and mitigate goods movement system impacts where possible.

the Port to neighboring communities. These improvements will reduce wearand-tear on local streets and improve traffic safety in neighborhoods. Regionally significant operations management projects include:

- SH 6 Access Management Phase II Improvements: \$3.4 million
- FM 1093 Access Management treatments: \$5.6 million
- Traffic signal improvements, including \$120 million within Harris County: \$128 million
- Loop 610 and SH 288 construction of emergency connectors into the Texas Medical Center: \$4.2 million

#### FINANCING THE 2011-14 TIP

#### REVENUES

Projects in the 2011-2014 TIP are financed through a combination of federal, state, and local revenues. Each project included in the TIP must have an identified funding source. The funding must come from reasonably expected revenues available from federal, state and local sources. Local sources account for more than 70 percent of the revenue for projects in the 2011-2014 TIP. Local revenue sources include METRO's sales tax revenue, toll revenue, county and municipal property tax receipts, bond programs and user fees.

State funding comes from the state motor fuels tax, vehicle registration fees, pass-through financing agreements and other state allocations. Projects that are funded entirely with state funds are selected by the appropriate Texas Department of Transportation district or by the Texas Transportation Commission at the statewide level.

The federal dollars programmed in the 2011-2014 TIP are primarily derived from allocations from the Federal Highway Administration and Federal Transit Administration. The majority of the federal dollars programmed in the TIP require a local match from project sponsors. In most cases federal funds for projects require a minimum 20 percent local match.

#### **EXPENDITURES**

With a total cost exceeding \$9.8 billion and more than 900 projects, the 2011-2014 TIP is one of the largest TIPs in the nation. It surpasses the budgets of several state departments of transportation. The costs for the major state facilities programmed in the 2011-2014 TIP include right of way acquisition, environmental mitigation and other direct costs, as well as construction costs. Revenues and costs for the 2011-2014 TIP are also reported in year of expenditure dollars for the first time.

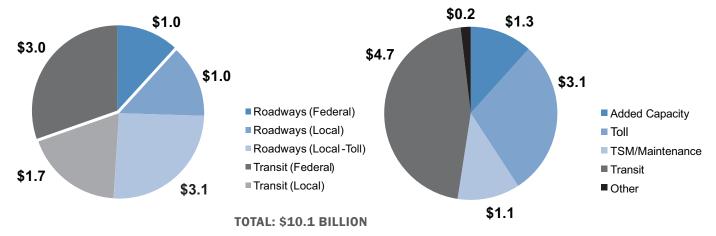
#### **FUNDING OUTLOOK**

At present, the revenue forecast has been revised downward due to the current economic recession. While this trend is not expected to continue indefinitely, its effect on the 2011-2014 TIP is pronounced. Beyond 2014, other factors are having a significant impact on revenue streams, most notable of which are the state and federal spending cuts due to the depletion of the Highway Trust Fund.

Beyond that, there are systemic problems in the way transportation expenditures are currently funded. The state and federal motor fuels taxes are the largest sources of transportation funding. However, rising fleet fuel efficiencies will significantly erode tax receipts in the future as less fuel is consumed. Also, the motor fuel taxes are static and lose purchasing power each year due to inflation. Action at both the state and federal levels is needed to overcome these funding obstacles. Two options for raising additional revenues that can be done locally are to increase user fees and toll rates, as well as miles of roadway subject to tolling.

A long-term, systemic solution for transportation funding is the adoption of a vehicle miles traveled tax (VMT tax) while eliminating the conventional motor fuels taxes. There are several obstacles that still need to be worked out before a VMT tax could be implemented, and overcoming these would likely require federal action.

Until new revenues sources are developed or the stability of current sources is improved, the long range outlook for transportation funding will continue to weaken.





The Houston-Galveston Area Council (H-GAC) is a voluntary association of local governments and local elected officials in the 13-county Gulf Coast Planning Region. The Gulf Coast Planning Region consists of Austin, Brazoria, Chambers, Colorado, Fort Bend, Galveston, Harris, Liberty, Matagorda, Montgomery, Walker, Waller, and Wharton counties. Organized in 1966, H-GAC provides a forum for the discussion of area-wide concerns, promoting regional cooperation through comprehensive planning and services to local governments.

This document was funded, in part, through grant(s) from the Federal Highway Administration, Federal Transit Administration, U.S. Department of Transportation, and Texas Department of Transportation. The views and opinions of the authors, expressed herein, do not necessarily reflect those of the U.S. Department of Transportation or the Texas Department of Transportation.

## Chapter 1 Regional Overview and the Transportation Planning Process



Introduction Chapter 1 1-3

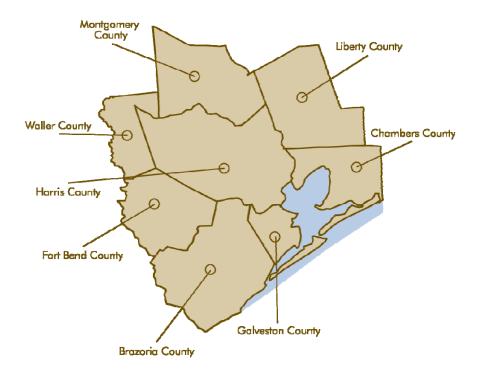
#### Chapter 1 — Regional Overview and Summary

The Transportation Improvement Program (TIP) is a staged, multiyear program of projects approved for funding by federal, state, and local sources within the Houston region. Every two to three years, the Houston-Galveston Area Council (H-GAC), in cooperation with the Texas Department of Transportation (TxDOT), local governments, and transportation agencies, develops a new TIP. The 2011-2014 Transportation Improvement Program (TIP) details a program of projects to maintain, enhance and expand the multimodal, regional transportation system. Projects in the 2011-2014 TIP have been identified as priorities for the Houston region. The projects meet initial project development and environmental requirements allowing them to proceed through advanced development and construction within the next four years.

#### **The Regional Transportation Planning Process**

To ensure local participation in transportation planning and project development, the federal government mandates establishment of Metropolitan Planning Organizations (MPOs) in urbanized areas. In 1974, the Houston-Galveston Area Council (H-GAC) was designated by the Governor as the MPO for the eight-county Houston metropolitan region.

Figure 1: Houston Transportation Management Area



#### **Roles and Responsibilities**

H-GAC – serves as the fiscal agent for the MPO. The H-GAC Board of Directors approves procurements of professional services and other contracts necessary for the operation of the MPO. H-GAC also provides staff support for the MPO policy board.

MPO – responsibilities are defined in federal and state regulations. The Transportation Policy Council (TPC) is the policy-making board for the MPO. Its twenty-eight (28) voting members are responsible for development and approval of transportation plans and programs. Membership on the TPC consists of local elected officials and heads of transportation agencies. The TPC establishes regional transportation priorities through its approval of the Regional Transportation Plan and the Transportation Improvement Program.

Regional Transportation Plan (Plan) - Updated every four years, the Plan sets out a vision for development of the region's transportation infrastructure over the next 20 to 30 years. Inclusion in the Plan is the all-important first step toward making a transportation project idea into reality. The 2035 Plan is the most recently approved long-range plan for the Houston area. It is a multimodal plan that includes all regionally significant projects and programs planned for the region regardless of the likely funding source.

Transportation Improvement Program (TIP) - Updated every two years, the TIP is the implementation device for projects in the Plan. It is essentially a capital improvements program and constitutes the first four years of the Plan. The TIP identifies federal, state and local funding for transportation projects that will be implemented within the TIP's 4-year timeframe. A transportation project must be included in the TIP to receive federal funding. With certain exceptions, projects must also be included in the Plan prior to being included in the TIP.

The Plan and the TIP must be fiscally constrained, that is not include more projects than can be implemented based upon assumptions about "reasonably" available funding. The Plan and the TIP are also constrained by air quality mandates for this region.

The TPC approves both documents and their program of projects.

#### **Planning and Project Development**

Projects included in the Plan and subsequently in the TIP, are identified by projects sponsors, namely the state and local government entities. H-GAC assists sponsors in developing projects in a number of ways, including developing demographic forecasts for the region and conducting planning studies that identify infrastructure and service improvements needs.

Prior to inclusion in the Plan, H-GAC staff evaluates projects in terms of regional benefits and consistency with fiscal and air quality constraints. This effort is undertaken with various subcommittees and in conjunction with local governments.

Once a project is included in the Plan, it proceeds through the development process. This includes environmental review, design, preliminary engineering, and right-of-way acquisition, as appropriate. For any given project, a variety of agencies, as well as the public, are involved in reviewing plans, designs and funding strategies at various stages in the development process. Large infrastructure projects often have several sources of funding from all levels of government (federal, state and local).

H-GAC staff and TPC committees evaluate projects based upon criteria approved by the TPC. Projects selected by the Texas Transportation Commission, including transit projects, are included in the TIP subject to TPC concurrence. Once the TIP is adopted, it is included in the Statewide TIP (STIP). The STIP is approved by federal agencies. Public comment on the Plan, TIP, and STIP are required prior to final adoption.



Chapter 1 1-5

### Transportation needs identified



Projects sponsored by cities, counties and transportation agencies



Regionally significant projects evaluated and included in the Regional Transportation Plan (RTP)



RTP adopted by the TPC



Highest priority projects
evaluated and ranked for
inclusion in the
Transportation
Improvement Program (TIP)



TIP is adopted by TPC



TIP is combined into the Statewide Transporation Program, approved by the Texas Transportation Commission

Introduction

#### **TIP Funding and Project Selection**

The transportation project selection and approval process involves shared decision-making. TPC approves all projects included in the TIP but many are developed and selected in other forums. For example, the Texas Transportation Commission selects major mobility, maintenance, rehabilitation and safety projects on the state system. It also selects bridge program projects both on and off the state system. With the exception of the Houston Urbanized Area (UZA), the state administers the region's transit funding programs. H-GAC facilitates discussions between local transit agencies on the division of federal funds allocated to the Houston UZA.

The TPC selects projects for two funding categories: Surface Transportation Program – Metropolitan Mobility (STP-MM) and Congestion Mitigation and Air Quality Program (CMAQ). These two funding categories have specific eligibility requirements defined in the federal regulatory code. As part of the TIP update process, H-GAC typically conducts a "call for projects". The state and local governments submit projects that will be ready for implementation in the timeframe of the TIP.

H-GAC staff evaluates candidate projects based upon criteria approved by the TPC. Typically the criteria include cost effectiveness measures and "readiness" for implementation within the TIP timeframe. In recent years, the TPC has provided funding for non-traditional transportation programs such as Livable Centers.

The 2011-2014 TIP was developed and reviewed by technical and policy committees. Technical review was provided by the Technical Advisory Committee (TAC). Members of this Committee are lead transportation personnel from local governments, TxDOT, and other transportation agencies in the Houston region. This Committee aided in the development of the criteria/processes used to evaluate and select projects in MPO-selected categories included in the 2008-2011 TIP. They also guided the refinement of programmed projects, which in turn, provided input for the 2011-2014 TIP. The committee serves as the technical body that recommends the TIP for TPC approval.

#### **Legal Requirements**

The TIP is developed in accordance with the metropolitan planning requirements set forth in the Statewide and Metropolitan Planning Final Rule (23 CFR Part 450, 49 CFR Part 613) promulgated in the October 28, 1993 Federal Register as required by the Intermodal Surface Transportation Efficiency Act of 1991 (ISTEA), which was reauthorized as the Transportation Equity Act for the 21st Century (TEA-21), and more recently reauthorized as the Safe, Accountable, Flexible, Efficient Transportation Equity Act: A Legacy for Users (SAFETEA-LU). The 2008-2011 TIP was prepared under guidelines set forth in the Code of Federal Regulations (referenced above) as updated on June 9, 2006, and in SAFETEA-LU.

#### **Air Quality**

The U.S. Environmental Protection Agency (EPA) has designated the eight-county Houston-Galveston-Brazoria area as nonattainment for ground-level ozone (O<sub>3</sub>). While transportation is not this region's sole source of ozone pre-cursor pollutants, continued reductions of pollutants from on-road vehicles is an essential part of our plan to attain clean air standards. Consequently, the long-range transportation plan is required to conform to emission limits set by the Texas Commission on Environmental Quality (TCEQ) and approved by the EPA.



## Chapter 2 Highway Projects

**Houston-Galveston Area Council** 

This page left blank intentionally.

#### **Chapter 2 — Highway Projects**

#### **Federal and State Funding Categories**

The 2011-2014 TIP programs federal, state and local funds for transportation projects. Federal funds to states are authorized in multiyear transportation bills. The most recent bill, the Safe, Accountable, Flexible, Efficient Transportation Equity Act (SAFETEA-LU) was signed into law in 2005. The law expired in 2009. Since that time, transportation appropriations have been completed as part of continuing resolutions. The current resolution extends transportation funding to states at FY 2009 SAFETEA-LU levels until the end of calendar year 2010.

This chapter of the 2011-2014 TIP lists projects to be funded using a federal or state funding source. The projects are grouped under the funding categories set by the TxDOT Unified Transportation Plan (UTP) as shown in the detailed listing on the following pages. Table 2-1 shows a brief look at the funding categories.

There are 12 categories of funding in the UTP which fall into the two TxDOT goals of Maintain It and Build It. The projects in the Maintain It category are represented by projects in Categories: 1 - Preventative Maintenance & Rehab, 6 - Structures and Bridges, and 8 - Safety, which are projects that preserve the existing transportation network.

The projects in the Build It category are represented by system development projects funded in the other nine categories. The name for each category is listed in the table of information below and again in Appendix C. Appendix C gives an in-depth review of the TxDOT categories, an explanation of the selection process for each category, and the funding requirements and restrictions.

In February 2009, the President signed into law the American Recovery and Reinvestment Act (ARRA). The ARRA included almost \$509 million for highway and bridge improvements in the eight-county Houston metropolitan region. ARRA funded projects are shown in this chapter as Category 19 or ARRA.

#### TABLE 2-1 2011-2014 TRANSPORTATION IMPROVEMENT PROGRAM FEDERAL AND STATE FUNDING CATEGORIES

	CATEGORY
1	Preventative Maintenance & Rehabilitation
-	Metropolitan Area (TMA) Corridor Projects
2	2
3	Urban Area (Non TMA) Corridor Projects
4	Statewide Connectivity Corridor Projects
5	Congestion Mitigation Air Quality Improvement (CMAQ)
6	Structures Replacement & Rehabilitation
7	Surface Transportation Metropolitan
_	Mobility/Rehabilitation (STP-MM)
8	Safety
9	Transportation Enhancements
10	Miscellaneous
11	District Discretionary
12	Strategic Priority
ARRA	American Recovery and Reinvestment Act (2009)
PROP-12	Proposition 12
PROP-14	Proposition 14
PTF	Pass-Through Financing Agreement
LOCAL	Locally Funded
ROW-UTIL	Right-of-way (ROW) state funded
TOLL	Toll funded
ROW-UTIL-TOLL	Right-of-way (ROW) toll funded

#### **Project Listing**

The project listings provided in this chapter are for two Texas Department of Transportation (TxDOT) Districts - Houston and Beaumont. The projects in Chapter 2 represent the highway investments for the next four years. The project list is grouped by Fiscal Year, which means the year the project is estimated to let to contract. Once the projects were grouped into years, they were sorted by street name and project limits.

The details associated with each project are explained in Table 2-2.

#### **Fiscal Year**

Fiscal years begin September 1st and continue through August 31st of the following year. For example, fiscal year 2011 begins September 1, 2010 and ends August 31, 2011.

Fiscal years are used in the TIP project listing to show the year in which a particular project phase is funded, or the fiscal year in which funds are committed to a project. All projects in FY 2011-2014 are fiscally constrained and have identified funding commitments.

#### **Total Costs**

Major projects in Chapter 2 are represented in total cost dollars which includes all facets of the construction project. To clarify, total project cost includes acquisition of ROW, utility relocation, design and engineering costs, contingencies and inflation. The purpose of this is to reflect the entirety of the investment.

Typically, major roadway projects require a variety of funding sources. The project listing illustrates the funding sources for each project.

#### Year-of-Expenditure (YOE)

Funding for all projects is shown in YOE dollars. TxDOT uses a 4% inflation rate statewide.

#### **Grouped Projects**

The project listing also includes grouped projects. The Federal Highway Administration (FHWA) and Texas Department of Transportation understand that some projects are subsets of a larger investment. In some instances there are projects that would seem very minor as independent projects but lumped into a grouped project cover a number of investments of similar scope providing a bigger picture and resulting in a more significant representation of investment. There are also some instances where it would be difficult to identify projects at the time of adoption of the TIP due to the emergency nature of the project. This is the case for projects such as emergency repair and maintenance. For these purposes the FHWA has encouraged the use of grouped projects.

#### TABLE 2-2 2011-2014 TRANSPORTATION IMPROVEMENT PROGRAM CHAPTER 2 ORGANIZATION

County	County were the project is located
MPO ID	Sequential number given to all projects used for identification by H-GAC
	that corresponds to the GIS and modeling networks and RTP
CSJ Number	The Control Section Job Number is TxDOT's statewide system for
	identifying a highway project on the state system with the control being
	the most general and section and job breakdown being more specific as to
	location. The CSJ is a unique identifying nine-digit number for a project.
Sponsor ID	Number sponsor assigns their projects such as a Capital Improvement
	Program (CIP) number
Let Date	Estimated date for project to be let to contract
Sponsor	Sponsor Agency, usually the agency submitting project and providing
	matching funds
Street	Street/Highway where project is located. If project is not located on a
	specific facility then VA or N/A is listed for street
From Limit	Beginning limit of the project
To Limit	Ending limit of the project
Project Description	Scope of work or description of project as submitted by the sponsor.
Phases	A code to indicate the project's phase in the TIP/STIP. Valid codes are
	"C" = Construction, "E" = Preliminary Engineering, "R" = Right-of-Way
	and "T" = Transfer of funds.
Funding	The source of funds: See Appendix C for detailed descriptions of funding
	categories.
Federal	Federal funds programmed for that funding category
State	State funds programmed for that funding category
Local	Local funds programmed for that funding category (match)
Total	Amount programmed for that funding category
Project Totals:	
Federal	Total Federal funds programmed for the project
State	Total State funds programmed for the project
Local	Total Local funds programmed for the project
Total	Total programmed for the project

COUNTY SPONSOR **CSJ NUMBER** STREET MPO ID FROM LIMIT SPONSOR ID TO LIMIT PHASE LET DATE

**TXDOT DISTRICT: HOUSTON** 

Grouped by District, Fiscal Year and Sorted by Funding Category, Street and CSJ Number

PROJECT DESCRIPTION

**GALVESTON** CITY OF GALVESTON

0912-73-137 **BROADWAY ST** 

1024 6TH ST 61ST ST

С

8/1/2011

**UPGRADE TRAFFIC SIGNALS & SYNCHRONIZATION** 

**Total Project Cost Information:** 

Preliminary Engineering \$133,770 **ROW Purchase:** \$136,500 Construction Engineering: \$163,800 Construction Cost: \$2,730,000 Contingencies: \$273,000

Year of Expenditure (YOE) Project Cost Information:

Fund Cat Federal Local Total \$2,184,000 5 \$546,000 \$2,730,000 \$2,184,000 YOE Cost: \$546,000 \$2,730,000

Indirect Costs: \$138,684 \$3,575,754 **Total Project Cost** 

**HARRIS** CITY OF HOUSTON

0912-71-503 **BUFFALO BAYOU TRAIL** 

3064 SHEPHERD DR N-000420-018 SABINE 1/1/2011

**Total Project Cost Information:** 

Year of Expenditure (YOE) Project Cost Information:

& ALLEN PKWY

Preliminary Engineering \$194,086 **ROW Purchase:** \$198,047 Construction Engineering: \$237,656 Construction Cost: \$3,960,930 Contingencies: \$396,093 Indirect Costs: \$201,215 **Total Project Cost** \$5.188.026

Fund Cat Federal State Local Total 5 \$3,168,744 \$792,186 \$3,960,930 YOE Cost: \$3,168,744 \$792,186 \$3,960,930

**HARRIS** TXDOT HOUSTON DISTRICT

INSTALL VIVDS, PAN TILT CAMERAS AND DYNAMIC MESSAGE

BIKE TRAIL ON BUFFALO BAYOU PARALLEL TO MEMORIAL DR

SIGNS AT MAJOR INTERSECTIONS

2941-02-048 FM 2920 11976 IH 45

KUYKENDAHL

С 8/1/2011 **Total Project Cost Information:** 

Year of Expenditure (YOE) Project Cost Information:

Preliminary Engineering \$19,664 **ROW Purchase:** \$0 Construction Engineering: \$36,118 Construction Cost: \$401,310 Contingencies: \$40,131 Indirect Costs: \$20,387 **Total Project Cost** \$517,610

Fund Cat	Federal	State	Local	Total
5	\$321,048		\$80,262	\$401,310
YOE Cost:	\$321,048		\$80,262	\$401,310

MIDTOWN LIVABLE COMMUNITIES INITIATIVE (PHASE II)

0912-70-008 GRAY ST (SMITH TO MAIN)

10770 ALABAMA ST (MILAM TO CHENEVERT)

MIDTOWN MANAGEMENT DISTRICT

8/1/2011

**HARRIS** 

**Total Project Cost Information:** Year of Expenditure (YOE) Project Cost Information:

Preliminary Engineering	\$0	Fund Cat	Federal	State	Local	Total
ROW Purchase:	\$0	5	\$2,000,000		\$500.000	\$2,500,000
Construction Engineering:	\$0 =		Ψ2,000,000		Ψοσο,σσο	Ψ2,000,000
Construction Cost:	\$2,500,000	YOE Cost:	\$2,000,000		\$500,000	\$2,500,000
Contingencies:	\$0					
Indirect Costs:	\$0					
Total Project Cost	\$2,500,000					

Houston-Galveston Area Council June 30, 2010

COUNTY SPONSOR **CSJ NUMBER** STREET MPO ID FROM LIMIT SPONSOR ID TO LIMIT PHASE LET DATE

**TXDOT DISTRICT: HOUSTON** 

Grouped by District, Fiscal Year and Sorted by Funding Category, Street and CSJ Number

PROJECT DESCRIPTION

**MULTIPLE** H-GAC

0912-00-373 HOUSTON-GALVESTON TRANSPORTATION MANAGEM

11195 VA VA STRATEGIC INVESTMENT TO ENHANCE PEDESTRIAN & BICYCLE SAFETY WITHIN HIGH-ACTIVITY AREAS, STRATEGIC

PLACEMENT OF SIDEWALKS, CROSSWALKS, ETC.

С 8/1/2011

**Total Project Cost Information:** 

Year of Expenditure (YOE) Project Cost Information:

\$22,356					
ΨΖΖ,330	Fund Cat	Federal	State	Local	Total
\$22,813	5	\$365,000		\$Q1 250	\$456,250
\$41,063	<u> </u>	ψ303,000		ψ91,230	ψ+30,230
\$456,250	YOE Cost:	\$365,000		\$91,250	\$456,250
\$45,625					
\$23,178					
\$611,284					
	\$22,813 \$41,063 \$456,250 \$45,625 \$23,178	\$22,813 \$41,063 \$456,250 \$45,625 \$23,178	\$22,813 \$41,063 \$456,250 \$45,625 \$23,178	\$22,813 \$41,063 \$456,250 \$45,625 \$23,178	\$22,813 \$41,063 \$456,250 \$45,625 \$23,178

H-GAC MAJOR CRASH HOT SPOTS THAT ARE IN THE RTP MULTIPLE

0912-00-376 HOUSTON-GALVESTON TRANSPORTATION MANAGEM

\$520,000

11214 VA VA

С 1/1/2011

Total Project Cost Information:		Year of Expenditu	ire (YOE) Project Cost	Information:		
Preliminary Engineering	\$0	Fund Cat	Federal	State	Local	Total
ROW Purchase:	\$0	5	\$416.000		\$104.000	\$520.000
Construction Engineering:	\$0	<u> </u>	φ410,000		\$104,000	φ320,000
Construction Cost:	\$520,000	YOE Cost:	\$416,000		\$104,000	\$520,000
Contingencies:	\$0					
Indirect Costs:	\$0					

**HARRIS** TXDOT HOUSTON DISTRICT RECONSTRUCT ROADWAY

0271-14-222 IH 610

**Total Project Cost** 

14630 TC JESTER BLVD

ELLA BLVD

C,E 5/1/2011 **Total Project Cost Information:** 

Year of Expenditure (YOE) Project Cost Information:

Preliminary Engineering	\$1,528,344	Fund Cat	Federal	State	Local	Total
ROW Purchase:	\$0	5	\$952.553	\$238.138		\$1,190,691
Construction Engineering:	\$1,247,628		,	,,		
Construction Cost:	\$31,190,691		\$24,000,000	\$6,000,000		\$30,000,000
Contingencies:	\$3,119,069	YOE Cost:	\$24,952,553	\$6,238,138		\$31,190,691
Indirect Costs:	\$1,584,487					
Total Project Cost	\$38,670,219					

**HARRIS** CITY OF HOUSTON **CBD COMMUNICATIONS SYSTEM** 

0912-72-141 MIDTOWN/DOWNTOWN HOUSTON

11977 VA N-000650 VA 8/1/2011

**Total Project Cost Information:** 

Year of Expenditure (YOE) Project Cost Information:

Preliminary Engineering	\$88,494	Fund Cat	Federal	State	Local	Total
ROW Purchase:	\$0		\$1.444.803		\$361.201	\$1.806.004
Construction Engineering:	\$108,360	5	\$1,444,603	<b></b>	\$301,201	\$1,000,004
Construction Cost:	\$1,806,004	YOE Cost:	\$1,444,803		\$361,201	\$1,806,004
Contingencies:	\$180,600					
Indirect Costs:	\$91,745					
Total Project Cost	\$2,275,204					

COUNTY SPONSOR **CSJ NUMBER** STREET MPO ID FROM LIMIT SPONSOR ID TO LIMIT PHASE LET DATE

**TXDOT DISTRICT: HOUSTON** 

Grouped by District, Fiscal Year and Sorted by Funding Category, Street and CSJ Number

IMPLEMENT PHASE 1 (PART 2) ACCESS MANAGEMENT

COMMUTE SOLUTIONS STAFF MARKETING AND OUTREACH

PROJECT DESCRIPTION

**IMPROVEMENTS** 

FORT BEND TXDOT HOUSTON DISTRICT

0192-01-088 SH<sub>6</sub>

14655 500' S OF TEAL BEND BLVD

FM 521

С 8/1/2011

**Total Project Cost Information:** 

#### Year of Expenditure (YOE) Project Cost Information:

Preliminary Engineering	\$49,000
ROW Purchase:	\$50,000
Construction Engineering:	\$60,000
Construction Cost:	\$1,000,000
Contingencies:	\$100,000
Indirect Costs:	\$50,800
Total Project Cost	\$1 309 800

Fund Cat Federal Local Total \$200,000 5 \$800,000 \$1,000,000 YOE Cost: \$800,000 \$200,000 \$1,000,000

**MULTIPLE** H-GAC

**VARIOUS** 0912-00-366

13695 VA VA

С 9/1/2010

**Total Project Cost Information:** 

#### Year of Expenditure (YOE) Project Cost Information:

(FY 2011)

Preliminary Engineering	\$0
ROW Purchase:	\$0
Construction Engineering:	\$0
Construction Cost:	\$945,000
Contingencies:	\$0
Indirect Costs:	\$0
Total Project Cost	\$945,000

			<u> </u>		
Total	Local	State	Federal	Fund Cat	_
\$945,000			\$945,000	- 5	_
\$945,000			\$945,000	YOE Cost:	_

COMMUTE SOLUTIONS PROGRAM (FY 2011)

**MULTIPLE** H-GAC **VARIOUS** 0912-00-368 13692 VA VA

С 9/1/2010 **Total Project Cost Information:** 

#### Year of Expenditure (YOE) Project Cost Information:

Total Project Cost	\$2,500,000
Indirect Costs:	\$0
Contingencies:	\$0
Construction Cost:	\$2,500,000
Construction Engineering:	\$0
ROW Purchase:	\$0
Preliminary Engineering	\$0

_	Fund Cat	Federal	State	Local	Total
_	5	\$2,000,000		\$500,000	\$2,500,000
_	YOE Cost:	\$2,000,000		\$500,000	\$2,500,000

**MULTIPLE METRO** 

**VARIOUS** 0912-00-370 13701 VA

9/1/2010

REGIONAL VANPOOL PROGRAM (FY 2011) CMAQ

**Total Project Cost Information:** 

VA

#### Year of Expenditure (YOE) Project Cost Information:

Total Project Cost	\$2,000,000
Indirect Costs:	\$0
Contingencies:	\$0
Construction Cost:	\$2,000,000
Construction Engineering:	\$0
ROW Purchase:	\$0
Preliminary Engineering	\$0

_	Fund Cat	Federal	State	Local	Total
_	5	\$2,000,000			\$2,000,000
- -	YOE Cost:	\$2,000,000			\$2,000,000

Houston-Galveston Area Council

COUNTY SPONSOR
CSJ NUMBER STREET
MPO ID FROM LIMIT
SPONSOR ID TO LIMIT
PHASE LET DATE

**TXDOT DISTRICT: HOUSTON** 

Grouped by District, Fiscal Year and Sorted by Funding Category, Street and CSJ Number

PROJECT DESCRIPTION

HARRIS CITY OF PASADENA

VINCE BAYOU PEDESTRIAN AND BICYCLE TRAIL IN PASADENA

0912-71-793 VINCE BAYOU PEDESTRIAN AND BICYCLE TRAIL

10346 STRAWBERRY PARK

R031 BURKE/CRENSHAW PARK ON VINCE BAYOU

C 8/1/2010

Total Project Cost Information: Year of Expenditure (YOE) Project Cost Information:

Preliminary Engineering	\$116,596	Fund Cat	Federal	State	Local	Total
ROW Purchase:	\$118,976	5	\$308.700		\$77.175	\$385,875
Construction Engineering:	\$142,771	5	\$306,700		\$11,115	\$300,070
		9	\$1,074,398			\$1,074,398
Construction Cost:	\$2,379,520	LOCAL CONT			¢010 247	¢010.247
Contingencies:	\$237,952	LOCAL CONT		<b></b>	\$919,247	\$919,247
Indirect Costs:	\$120,880	YOE Cost:	\$1,383,098		\$996,422	\$2,379,520
Total Project Cost	\$3 116 695					

MULTIPLE METRO REGIONAL VANPOOL PROGRAM (FY 2011) (NON-LETTING)

0912-00-901 METRO SERVICE AREA

14729 VA VA

C 9/1/2010

Total Project Cost Information: Year of Expenditure (YOE) Project Cost Information:

Preliminary Engineering	\$0	Fund Cat	Federal	State	Local	Total
ROW Purchase:	\$0	7	\$1,650,000		\$412.500	\$2,062,500
Construction Engineering:	\$0		Ψ1,030,000		Ψ+12,300	Ψ2,002,300
Construction Cost:	\$2,062,500	YOE Cost:	\$1,650,000		\$412,500	\$2,062,500
Contingencies:	\$0					
Indirect Costs:	\$0					

FORT BEND CITY OF SUGAR LAND CONSTRUCT 4-LANE ROADWAY

\$2,062,500

\$6,589,139

0912-34-146 UNIVERSITY BLVD

431 US 90A

**Total Project Cost** 

**Total Project Cost** 

ST0506 CURRENT TERMINUS S OF DITCH-H

C 1/1/2011

Total Project Cost Information: Year of Expenditure (YOE) Project Cost Information:

Preliminary Engineering	\$213,848	Fund Cat	Federal	State	Local	Total
ROW Purchase:	\$1,091,062	7	\$3,491,397		\$872.849	\$4.364.246
Construction Engineering:	\$261,855		φ3,491,39 <i>1</i>		φ012,049	φ4,304,240
Construction Cost:	\$4,364,246	YOE Cost:	\$3,491,397		\$872,849	\$4,364,246
Contingencies:	\$436,425					
Indirect Costs:	\$221,704					

HARRIS CITY OF SOUTHSIDE PLACE

0912-71-794 BELLAIRE BLVD 10339 W OF ACADEMY ST

E OF EDLOE ST

C 11/1/2010

BELLAIRE BOULEVARD BEAUTIFICATION IN SOUTHSIDE

PLACE

**Total Project Cost Information:** 

ost Information: Year of Expenditure (YOE) Project Cost Information:

	==		( · · · – ) · · · · <b>,</b>			
Preliminary Engineering	\$43,316	Fund Cat	Federal	State	Local	Total
ROW Purchase:	\$44,200		\$469,259			\$469.259
Construction Engineering:	\$79,560		φ <del>4</del> 09,239			φ <del>4</del> 09,239
Construction Engineering.	Ψ1 3,300	LOCAL CONT			\$414.741	\$414,741
Construction Cost:	\$884,000	EOOAL OOM			ΨΤΙΤ,ΓΤΙ	ΨΤΙΤ,7ΤΙ
Contingencies:	\$88,400	YOE Cost:	\$469,259		\$414,741	\$884,000
Indirect Costs:	\$44,907					
Total Project Cost	\$1,184,383					

COUNTY SPONSOR **CSJ NUMBER** STREET MPO ID FROM LIMIT SPONSOR ID TO LIMIT PHASE LET DATE

**TXDOT DISTRICT: HOUSTON** 

Grouped by District, Fiscal Year and Sorted by Funding Category, Street and CSJ Number

PROJECT DESCRIPTION

RECONSTRUCT STREET

CITY OF HOUSTON **HARRIS** 

FREEDMANS TOWN 0912-71-459

2589 IN HOUSTON

N-001315

11/1/2010 С **Total Project Cost Information:** 

Year of Expenditure (YOE) Project Cost Information:

Preliminary Engineering	\$35,501
ROW Purchase:	\$181,125
Construction Engineering:	\$65,205
Construction Cost:	\$724,500
Contingencies:	\$72,450
Indirect Costs:	\$36,805
T / ID : / O /	04 445 505

-	Fund Cat	Federal	State	Local	Total
-	9	\$579,600		\$144,900	\$724,500
-	YOE Cost:	\$579,600		\$144,900	\$724,500

MUSTANG TRAIL SYSTEM

Total Project Cost \$1 115 585

**BRAZORIA** CITY OF ALVIN

0912-31-121 MUSTANG TRAIL SYSTEM 7061 CITY POOL IN ALVIN

SOUTH ST

С 10/1/2010 **Total Project Cost Information:** 

Year of Expenditure (YOE) Project Cost Information:

Preliminary Engineering	\$37,044
ROW Purchase:	\$37,800
Construction Engineering:	\$68,040
Construction Cost:	\$756,000
Contingencies:	\$75,600
Indirect Costs:	\$38,405
Total Project Cost	\$1.012.889

	•	· , , ,			
_	Fund Cat	Federal	State	Local	Total
	9	\$582,120		\$173,880	\$756,000
	YOE Cost:	\$582,120		\$173,880	\$756,000

10' WIDE SHARED USE PATH: SOUTH MAYDE CREEK PEDESTRIAN AND BICYCLE FACILITY - HARRIS COUNTY

PRECINCT 3

**HARRIS** HARRIS COUNTY

0912-71-808 SOUTH MAYDE CREEK PED/BIKE FACILITY

10354 ARMARANTH RD

0.2 MI E OF GREENHOUSE ON MAYDE CREEK

С 10/1/2010 **Total Project Cost Information:** 

Year of Expenditure (YOE) Project Cost Information:

Preliminary Engineering	\$119,424
ROW Purchase:	\$121,862
Construction Engineering:	\$146,234
Construction Cost:	\$2,437,233
Contingencies:	\$243,723
Indirect Costs:	\$123,811
Total Project Cost	\$3,192,288

_	Fund Cat	Federal	State	Local	Total
_	9	\$1,949,786		\$487,447	\$2,437,233
	YOE Cost:	\$1,949,786		\$487,447	\$2,437,233

**HARRIS** CITY OF PASADENA

0912-72-063 **PRESTON** 13521 BW 8

S049 GENOA RED BLUFF RD

8/1/2011

CONSTRUCT 4-LANE DIVIDED THOROUGHFARE

**Total Project Cost Information:** 

Year of Expenditure (YOE) Project Cost Information:

-	
Preliminary Engineering	\$66,951
ROW Purchase:	\$341,587
Construction Engineering:	\$81,981
Construction Cost:	\$1,366,347
Contingencies:	\$136,635
Indirect Costs:	\$69,410
Total Project Cost	\$2,062,911

· · · · · · · · · · · · · · · · · · ·					
	Fund Cat	Federal	State	Local	Total
_	10	\$929,369		\$232,342	\$1,161,711
_	LOCAL CONT			\$204,636	\$204,636
_	YOE Cost:	\$929,369		\$436,978	\$1,366,347
·					

COUNTY SPONSOR
CSJ NUMBER STREET
MPO ID FROM LIMIT
SPONSOR ID TO LIMIT
PHASE LET DATE

**TXDOT DISTRICT: HOUSTON** 

Grouped by District, Fiscal Year and Sorted by Funding Category, Street and CSJ Number

PROJECT DESCRIPTION

MULTIPLE TXDOT HOUSTON DISTRICT

0912-00-904 TXDOT HOUSTON DISTRICT

MISC WORK WITHIN THE HOUSTON DISTRICT (FY 11)

14733 VA VA

C 8/1/2011

Total Project Cost Information:

#### Year of Expenditure (YOE) Project Cost Information:

Preliminary Engineering	\$71,540
ROW Purchase:	\$365,000
Construction Engineering:	\$87,600
Construction Cost:	\$1,460,000
Contingencies:	\$146,000
Indirect Costs:	\$74,168
Total Project Cost	\$2 204 308

 Fund Cat
 Federal
 State
 Local
 Total

 11
 \$1,168,000
 \$292,000
 -- \$1,460,000

 YOE Cost:
 \$1,168,000
 \$292,000
 -- \$1,460,000

=

WIDEN AND RECONSTRUCT TO 10 MAIN LANES, TWO 3-LANE FRONTAGE ROADS AND ONE HOV REVERSIBLE LANE

0500-03-462 IH 45 S 334 NYACK DR

**HARRIS** 

С

0.7881 MI S OF FM 1959

TXDOT HOUSTON DISTRICT

C 5/1/2011

**Total Project Cost Information:** 

Year of Expenditure (YOE) Project Cost Information:

Preliminary Engineering	\$1,960,000
ROW Purchase:	\$10,000,000
Construction Engineering:	\$1,600,000
Construction Cost:	\$40,000,000
Contingencies:	\$4,000,000
Indirect Costs:	\$2,032,000
Total Project Cost	\$59.592.000

Fund Cat	Federal	State	Local	Total
PROP-12		\$40,000,000		\$40,000,000
YOE Cost:		\$40,000,000		\$40,000,000

WIDEN EXISTING PAVEMENT AND RESTRIPE FROM 6 TO 8 LANES

HARRIS TXDOT HOUSTON DISTRICT

0500-03-550 IH 45 S 13465 KURLAND DR NYACK DR

5/1/2011

**Total Project Cost Information:** 

Year of Expenditure (YOE) Project Cost Information:

**FRONTAGE** 

Preliminary Engineering	\$147,000
ROW Purchase:	\$150,000
Construction Engineering:	\$180,000
Construction Cost:	\$3,000,000
Contingencies:	\$300,000
Indirect Costs:	\$152,400
Total Project Cost	\$3,929,400

	Fund Cat	Federal	State	Local	Total
_	PROP-12		\$3,000,000		\$3,000,000
_	YOE Cost:		\$3,000,000		\$3,000,000

WIDEN AND RECONSTRUCT TO 10 MAIN LANES, TWO 3-LANE

Total Project Cost\$3,929,400HARRISTXDOT HOUSTON DISTRICT

HARRIS TXDOT HOUSTON DISTRICT 0500-03-565 IH 45 S

14707 0.7881 MI S OF FM 1959 0.9884 MI S OF FM 2351

81 MI S OF FM 1959 ROADS AND 1 HOV REVERSIBLE LANE

C 5/1/2011

Total Project Cost Information: Year of Expenditure (YOE) Project Cost Information:

Total Project Cost	\$85,687,337
Indirect Costs:	\$2,921,813
Contingencies:	\$5,751,600
Construction Cost:	\$57,516,000
Construction Engineering:	\$2,300,640
ROW Purchase:	\$14,379,000
Preliminary Engineering	\$2,818,284

Local	State	Federal	Fund Cat
	\$57,516,000		PROP-12
	\$57,516,000		YOE Cost:
		\$57,516,000	\$57,516,000

June 30, 2010

**TXDOT DISTRICT: HOUSTON** 

COUNTY SPONSOR **CSJ NUMBER** STREET MPO ID FROM LIMIT SPONSOR ID TO LIMIT PHASE LET DATE

Grouped by District, Fiscal Year and Sorted by Funding Category, Street and CSJ Number

PROJECT DESCRIPTION

TXDOT HOUSTON DISTRICT **HARRIS** 

IH 610

0271-14-217

13826

TC JESTER TO N OF IH 10 ON IH 610

AND TO 34TH ST ON US 290

С 5/1/2011 WITH DC'S WITH TWO 2-LANE FRONTAGE ROADS (PHASE 1)

RECONSTRUCT US 290/IH 610 IC, CONSTRUCT INTERCHANGE

**Total Project Cost Information:** Year of Expenditure (YOE) Project Cost Information:

Preliminary Engineering	\$10,456,332	Fund Cat	Federal	State	Local	Total
ROW Purchase:	\$53,348,631	PROP-12		\$178.823.000		£470 000 000
Construction Engineering:	\$8,535,781	PROP-12		\$170,023,000	<b></b>	\$178,823,000
Construction Cost:	\$213,394,525	5	\$23,357,572	\$5,839,393		\$29,196,965
Contingencies:	\$21.339.453	7	\$4,299,648	\$1,074,912		\$5,374,560
Indirect Costs:	\$10,840,442	YOE Cost:	\$27,657,220	\$185,737,305		\$213,394,525
Total Project Cost	\$317 015 163					

MONTGOMERY TXDOT HOUSTON DISTRICT

3538-01-030 SH 242 13513 AT IH 45 CONSTRUCT ELECTRONICALLY TOLLED DIRECT

CONNECTORS FROM WB SH

242 TO SB IH 45 & NB IH 45 TO WB SH 242 (PTF)

OVERLAY AND WIDEN FROM 2 TO 4-LANES

8/1/2011

**Total Project Cost Information:** Year of Expenditure (YOE) Project Cost Information:

-		-	• , ,			
Preliminary Engineering	\$1,192,464	Fund Cat	Federal	State	Local	Total
ROW Purchase:	\$6,084,000	PTF			\$22.900.000	\$22,900,000
Construction Engineering:	\$1,216,800				Ψ22,900,000	\$22,900,000
Constitution Engineering.		LOCAL CONT			\$1.436.000	\$1,436,000
Construction Cost:	\$24,336,000				Ψ1,400,000	Ψ1,400,000
Contingencies:	\$2,433,600	YOE Cost:			\$24,336,000	\$24,336,000
Indirect Costs:	\$1,236,269					
Total Project Cost	¢26 400 122					

**BRAZORIA BRAZORIA COUNTY** 

0188-04-046 SH 36 14713 N OF CR 348

S OF CR 310 IN CITY OF BRAZORIA

С 12/1/2010

Year of Expenditure (YOE) Project Cost Information: **Total Project Cost Information:** 

Preliminary Engineering	\$199,332	Fund Cat	Federal	State	Local	Total
ROW Purchase:	\$1,017,000	PTF			\$4.068.000	\$4,068,000
Construction Engineering:	\$244,080	F 11			\$4,000,000	\$4,000,000
Construction Cost:	\$4,068,000	YOE Cost:			\$4,068,000	\$4,068,000
Contingencies:	\$406,800					
Indirect Costs:	\$206,654					
Total Project Cost	\$6,141,866					

Houston-Galveston Area Council June 30, 2010 PHASE

#### **HOUSTON-GALVESTON MPO** 2011-2014 TRANSPORTATION IMPROVEMENT PROGRAM **FY 2012 PROJECTS**

COUNTY SPONSOR **CSJ NUMBER** STREET MPO ID FROM LIMIT SPONSOR ID TO LIMIT

**TXDOT DISTRICT: HOUSTON** 

Grouped by District, Fiscal Year and Sorted by Funding Category, Street and CSJ Number

CONSTRUCT 2 DETENTION PONDS AND 1 MITIGATION SITE

PROJECT DESCRIPTION

WIDEN FROM 2 TO 4-LANES

CONSTRUCT DETENTION FACILITY

WIDEN FROM 2 TO 4 LANES

FORT BEND TXDOT HOUSTON DISTRICT

LET DATE

1415-02-044 FM 1464

14745 SHILOH LAKE DR

SH 99

С 10/1/2011

<b>Total Project Cost Information</b>	:	Year of Expenditure (YOE) Project Cost Information:				
Preliminary Engineering	\$52,998	Fund Cat	Federal	State	Local	Total
ROW Purchase:	\$54,080	2	\$865.280	\$216.320		¢1 001 600
Construction Engineering:	\$64,896		φουσ,2ου 	\$210,320	<b></b>	\$1,081,600
Construction Cost:	\$1,081,600	YOE Cost:	\$865,280	\$216,320		\$1,081,600
Contingencies:	\$108,160					
Indirect Costs:	\$54,945					
Total Project Cost	\$1,416,680					

MONTGOMERY TXDOT HOUSTON DISTRICT

3050-02-021 FM 2978

14746 CONROE HUFFSMITH RD

HARRIS CL

11/1/2011

Total Project Cost Information:		Year of Expenditure (YOE) Project Cost Information:				
Preliminary Engineering	\$31,799	Fund Cat	Federal	State	Local	Total
ROW Purchase:	\$162,240	2	\$519.168	\$129.792		\$648,960
Construction Engineering:	\$58,406	2	φ319,100	φ129,792		<b>Φ040,900</b>
Construction Cost:	\$648,960	YOE Cost:	\$519,168	\$129,792		\$648,960
Contingencies:	\$64,896					
Indirect Costs:	\$32 967					

**HARRIS** TXDOT HOUSTON DISTRICT

3050-03-015 FM 2978

**Total Project Cost** 

С

13554 0.065 MIS OF BOGS RD

> 0.145 MI S OF BOGS RD 9/1/2011

Year of Expenditure (YOE) Project Cost Information: **Total Project Cost Information:** 

\$999,269

Total Troject Got morniation						
Preliminary Engineering	\$46,512	Fund Cat	Federal	State	Local	Total
ROW Purchase:	\$47,462	2	\$759.387	\$189.847		\$949,234
Construction Engineering:	\$85,431		Ψ1 39,301	ψ103,0 <del>4</del> 1		ψ3 <del>+</del> 3,23 <del>+</del>
Construction Cost:	\$949,234	YOE Cost:	\$759,387	\$189,847		\$949,234
Contingencies:	\$94,923					
Indirect Costs:	\$48,221					
Total Project Cost	\$1,271,784					

**HARRIS** TXDOT HOUSTON DISTRICT

3050-03-019 FM 2978

14747 MONTGOMERY CL

S OF BOGS RD

11/1/2011

**Total Project Cost Information:** Year of Expenditure (YOE) Project Cost Information:

Preliminary Engineering	\$8,480	Fund Cat	Federal	State	Local	Total
ROW Purchase:	\$43,264	2	\$138.445	\$34.611		£172.0EC
Construction Engineering:	\$15,575	۷	φ130,440	\$34,011	<b></b>	\$173,056
Construction Cost:	\$173,056	YOE Cost:	\$138,445	\$34,611		\$173,056
Contingencies:	\$17,306					
Indirect Costs:	\$8,791					
Total Project Cost	\$266 472					

COUNTY SPONSOR
CSJ NUMBER STREET
MPO ID FROM LIMIT
SPONSOR ID TO LIMIT
PHASE LET DATE

**TXDOT DISTRICT: HOUSTON** 

Grouped by District, Fiscal Year and Sorted by Funding Category, Street and CSJ Number

PROJECT DESCRIPTION

3 DETENTION PONDS

HARRIS TXDOT HOUSTON DISTRICT

1006-01-065 FM 529 14744 SH 99

FRY RD

C 9/1/2011

Total Project Cost Information:

#### Year of Expenditure (YOE) Project Cost Information:

Preliminary Engineering	\$42,399	Fund Cat	Federal	State	Local	Total
ROW Purchase:	\$43,264	2	\$692.224	\$173.056		\$865,280
Construction Engineering:	\$77,875		Ψ032,224	Ψ170,000		ψ000,200
Construction Cost:	\$865,280	YOE Cost:	\$692,224	\$173,056		\$865,280
Contingencies:	\$86,528					
Indirect Costs:	\$43,956					
Total Project Cost	\$1,159,302					

HARRIS TXDOT HOUSTON DISTRICT CONSTRUCT NOISE WALL

0271-07-303 IH 10 W

14740 AT W OF WILCREST

C 11/1/2011

#### Total Project Cost Information: Year of Expenditure (YOE) Project Cost Information:

rotar i rojoot ooot iiiioiiiiaaioiii		roar or Exponential (102) 1 roject cost information				
Preliminary Engineering	\$8,374	Fund Cat	Federal	State	Local	Total
ROW Purchase:	\$8,545	2	\$153.804	\$17.089		\$170.893
Construction Engineering:	\$15,380		ψ100,004	Ψ17,009		ψ170,093
Construction Cost:	\$170,893	YOE Cost:	\$153,804	\$17,089		\$170,893
Contingencies:	\$17,089					
Indirect Costs:	\$8 681					

HARRIS TXDOT HOUSTON DISTRICT DESIGN AND CONSTRUCTION OF 3 DETENTION FACILITIES

0500-03-556 IH 45 S

**Total Project Cost** 

14192 VARIOUS LOCATIONS

C 8/1/2012

#### Total Project Cost Information: Year of Expenditure (YOE) Project Cost Information:

\$228,962

-		•	` '			
Preliminary Engineering	\$158,995	Fund Cat	Federal	State	Local	Total
ROW Purchase:	\$162,240	2	\$2,920,320	\$324.480		\$3,244,800
Construction Engineering:	\$194,688		Ψ2,920,320	Ψ324,400		ψ3,244,000
Construction Cost:	\$3,244,800	YOE Cost:	\$2,920,320	\$324,480		\$3,244,800
Contingencies:	\$324,480					
Indirect Costs:	\$164,836					
Total Project Cost	\$4,250,039					

MONTGOMERY TXDOT HOUSTON DISTRICT WIDEN TO 4-LANES UNDIVIDED RURAL

0338-11-051 LP 336 14742 FM 2854 IH 45

C 11/1/2011

Total Project Cost Information:

#### Year of Expenditure (YOE) Project Cost Information:

Preliminary Engineering	\$390,455	Fund Cat	Federal	State	Local	Total
ROW Purchase:	\$1,992,120	2	\$6.374.783	\$1,593,696		\$7,968,479
Construction Engineering:	\$398,424	۷	φ0,374,763	\$1,595,090	<b></b>	\$7,900,479
Construction Cost:	\$7,968,479	YOE Cost:	\$6,374,783	\$1,593,696		\$7,968,479
Contingencies:	\$796,848					
Indirect Costs:	\$404,799					
Total Project Cost	\$11,951,125					

Houston-Galveston Area Council June 30, 2010

COUNTY SPONSOR **CSJ NUMBER** STREET MPO ID FROM LIMIT SPONSOR ID TO LIMIT PHASE LET DATE

**TXDOT DISTRICT: HOUSTON** 

Grouped by District, Fiscal Year and Sorted by Funding Category, Street and CSJ Number

WIDEN WESTBOUND FROM 2 TO 3 LANES

CONSTRUCT NORTHBOUND DIRECT CONNECTOR

PROJECT DESCRIPTION

TXDOT HOUSTON DISTRICT **MONTGOMERY** 

0338-03-087 SH 105 14741 WALDEN RD

OLD RIVER RD

С 3/1/2012

Year of Expenditure (YOE) Project Cost Information:

<b>Total Project Cost Information:</b>		Year of Expenditure (YOE) Project Cost Information:				
Preliminary Engineering	\$52,998	Fund Cat	Federal	State	Local	Total
ROW Purchase:	\$270,400	2	\$865.280	\$216.320		\$1,081,600
Construction Engineering:	\$64,896		φουσ,2ου	φ2 10,320		\$1,061,000
Construction Cost:	\$1,081,600	YOE Cost:	\$865,280	\$216,320		\$1,081,600
Contingencies:	\$108,160					
Indirect Costs:	\$54,945					
Total Project Cost	\$1,633,000					

**HARRIS** TXDOT HOUSTON DISTRICT

0389-05-119 SH 146

14621 AT BNSF RR/PORT RD

1/1/2012

**Total Project Cost Information:** Year of Expenditure (YOE) Project Cost Information:

Preliminary Engineering	\$391,263	Fund Cat	Federal	State	Local	Total
ROW Purchase:	\$1,996,238	2	\$3.950.003	\$987.501		\$4,937,504
Construction Engineering:	\$399,248		ψ5,950,005	ψ901,301		ψ4,957,504
Constituction Engineering.	ψ399, <b>2</b> 40	10	\$2,157,062	\$539.266		\$2,696,328
Construction Cost:	\$7,984,950	10	φ2, 137,002	\$559,200		\$2,090,320
CONSTRUCTION COST.	Ψ1,004,000	LOCAL CONT			\$351.118	\$351,118
Contingencies:	\$798,495	LOCAL CONT			φ351,116	क्उंग, 110
Indirect Costs:	\$405,635	YOE Cost:	\$6,107,065	\$1,526,767	\$351,118	\$7,984,950
Total Project Cost	\$11 975 828					

**HARRIS** TXDOT HOUSTON DISTRICT

NOISE WALL CONTRACT 1

3510-05-011 SH 99

11364 NE OF KINGSLAND BLVD @ GOVERNORS PL

С 11/1/2011

Year of Expenditure (YOE) Project Cost Information: **Total Project Cost Information:** 

-		•	· , .			
Preliminary Engineering	\$20,775	Fund Cat	Federal	State	Local	Total
ROW Purchase:	\$21,199	2	\$339.190	\$84.797		\$423.987
Construction Engineering:	\$38,159		Ψ000,100	φοτ,τοτ		Ψ-120,007
Construction Cost:	\$423,987	YOE Cost:	\$339,190	\$84,797		\$423,987
Contingencies:	\$42,399					
Indirect Costs:	\$21,539					

**FORT BEND** CITY OF STAFFORD

0912-34-120 5TH ST

**Total Project Cost** 

10773 AT PRESENT ST NEW STAND-ALONG TRAFFIC SIGNAL UTILIZING VIDEO IMAGING VEHICLE DETECTION SYSTEM (VIVDS) AND 3M OPTICOM PRIORITY CONTROL SYSTEM FOR EMERGENCY **VEHICLES** 

2/1/2012

**Total Project Cost Information:** Year of Expenditure (YOE) Project Cost Information:

\$568,058

		· · · · · · · · · · · · · · · · · · ·				
Preliminary Engineering	\$10,573	Fund Cat	Federal	State	Local	Total
ROW Purchase:	\$10,789	5	\$172.623		\$43.156	\$215,779
Construction Engineering:	\$19,420	<u> </u>	Ψ172,023		Ψ+3, 130	Ψ213,779
Construction Cost:	\$215,779	YOE Cost:	\$172,623		\$43,156	\$215,779
Contingencies:	\$21,578					
Indirect Costs:	\$10,962					
Total Project Cost	\$289,101					

June 30, 2010 Houston-Galveston Area Council

COUNTY SPONSOR **CSJ NUMBER** STREET MPO ID FROM LIMIT SPONSOR ID TO LIMIT PHASE LET DATE

**TXDOT DISTRICT: HOUSTON** 

Grouped by District, Fiscal Year and Sorted by Funding Category, Street and CSJ Number

PROJECT DESCRIPTION

AIRLINE IMPROVEMENT DISTRICT **HARRIS** 0912-00-424 AIRLINE IMPROVEMENT DISTRICT AIRLINE IMPROVEMENT DISTRICT BICYCLE/PEDESTRIAN

14656 VA VA

С 9/1/2011

<b>Total Project Cost Information:</b>		Year of Expenditure (YOE) Project Cost Information:				
Preliminary Engineering	\$155,906	Fund Cat	Federal	State	Local	Total
ROW Purchase:	\$159,088	5	\$2.545.403		\$636.351	\$3,181,754
Construction Engineering:	\$190,905	<u> </u>	\$2,040, <del>4</del> 00		φυου,οο i	φ3,101,734
Construction Cost:	\$3,181,754	YOE Cost:	\$2,545,403		\$636,351	\$3,181,754
Contingencies:	\$318,175					
Indirect Costs:	\$161,633					
Total Project Cost	\$4,167,461					

FORT BEND CITY OF SUGAR LAND CITY OF SUGAR LAND PEDESTRIAN/BICYCLE IMPROVEMENTS

0912-34-162 CITY OF SUGAR LAND TOWN CENTER

14658 VA VA С 9/1/2011

**Total Project Cost Information:** 

Year of Expenditure (YOE) Project Cost Information:

-		•	` <i>'</i>			
Preliminary Engineering	\$137,242	Fund Cat	Federal	State	Local	Total
ROW Purchase:	\$140,043	5	\$2,240,687		\$560.172	\$2,800,859
Construction Engineering:	\$168,052		Ψ2,240,007		ψ300,172	Ψ2,000,039
Construction Cost:	\$2,800,859	YOE Cost:	\$2,240,687		\$560,172	\$2,800,859
Contingencies:	\$280,086					

Indirect Costs: \$142,284 **Total Project Cost** \$3,668,565 **HARRIS** HARRIS COUNTY

HARRIS COUNTY

ITS FOR HIGH DEMAND ARTERIAL STREETS, HARRIS COUNTY

ARTERIAL TRAFFIC MANAGEMENT SYSTEM BUILDOUT (FIBER

June 30, 2010

PHASE 4 RCTSS

10817 VA VA

0912-72-190

С 8/1/2012

Year of Expenditure (YOE) Project Cost Information:

Total Project Cost Information:		Year of Expenditure (YOE) Project Cost Information:				
Preliminary Engineering	\$347,802	Fund Cat	Federal	State	Local	Total
ROW Purchase:	\$354,900	5	\$5.678.400		\$1.419.600	£7,000,000
Construction Engineering:	\$354,900	<u> </u>	\$5,076, <del>4</del> 00		\$1,419,000	\$7,098,000
Construction Cost:	\$7,098,000	YOE Cost:	\$5,678,400		\$1,419,600	\$7,098,000
Contingencies:	\$709,800					
Indirect Costs:	\$360,578					
Total Project Cost	\$9,225,980					

HARRIS COUNTY **HARRIS** 

CONNECTIVITY AND COMMUNICATIONS)

HARRIS COUNTY PRECINCT 2

13675 VA VA

0912-72-196

8/1/2012 **Total Project Cost Information:** 

Year of Expenditure (YOE) Project Cost Information:

Preliminary Engineering	\$251,851	Fund Cat	Federal	State	Local	Total
ROW Purchase:	\$256,991	Б.	\$4,111,855		\$1.027.964	\$5,139,819
Construction Engineering:	\$256,991	5	φ4,111,033		\$1,027,904	φ3, 139,619
Construction Cost:	\$5,139,819	YOE Cost:	\$4,111,855		\$1,027,964	\$5,139,819
Contingencies:	\$513,982					
Indirect Costs:	\$261,103					
Total Project Cost	\$6,680,737					

Houston-Galveston Area Council

С

#### **HOUSTON-GALVESTON MPO** 2011-2014 TRANSPORTATION IMPROVEMENT PROGRAM **FY 2012 PROJECTS**

COUNTY SPONSOR **CSJ NUMBER** STREET MPO ID FROM LIMIT SPONSOR ID TO LIMIT PHASE LET DATE

**TXDOT DISTRICT: HOUSTON** 

Grouped by District, Fiscal Year and Sorted by Funding Category, Street and CSJ Number

PROJECT DESCRIPTION

HARRIS COUNTY **HARRIS** 

0912-71-045 HARRIS COUNTY PRECINCT 3

9/1/2011

13676 VA VA DEMAND AND CONGESTED ARTERIALS THROUGH TRAFFIC SIGNAL SYSTEM ENHANCEMENTS

IMPROVE TRAFFIC FLOW ALONG VARIOUS PRECINCT 3 HIGH

ARTERIAL TRAFFIC MANAGEMENT SYSTEM BUILDOUT (FIBER

**Total Project Cost Information:** 

Year of Expenditure (YOE) Project Cost Information:

Preliminary Engineering	\$271,159	
ROW Purchase:	\$276,692	
Construction Engineering:	\$276,692	===
Construction Cost:	\$5,533,847	
Contingencies:	\$553,385	
Indirect Costs:	\$281,119	
Total Project Cost	\$7,192,894	

Fund Cat Federal State Local Total 5 \$4,427,077 \$1,106,770 \$5,533,847 \$1,106,770 YOE Cost: \$4,427,077 \$5,533,847

CONNECTIVITY AND COMMUNICATIONS)

HARRIS COUNTY **HARRIS** 

0912-72-198 HARRIS COUNTY PRECINCT 4

13677 VA VA С

8/1/2012 **Total Project Cost Information:** 

Year of Expenditure (YOE) Project Cost Information:

Preliminary Engineering	\$26,945
ROW Purchase:	\$27,495
Construction Engineering:	\$49,491
Construction Cost:	\$549,895
Contingencies:	\$54,990
Indirect Costs:	\$27,935
Total Project Cost	\$736,749

H-GAC

		. , . , . ,			
5	Fund Cat	Federal	State	Local	Total
5	5	\$439,916		\$109,979	\$549,895
5	YOE Cost:	\$439,916		\$109,979	\$549,895

CLEAN CITIES/CLEAN VEHICLES PROGRAM (FY 2011)

0912-00-362 HOUSTON-GALVESTON TRANSPORTATION MANAGEM

13704 VA VA

**MULTIPLE** 

**MULTIPLE** 

0912-00-907

С 9/1/2011 **Total Project Cost Information:** 

Year of Expenditure (YOE) Project Cost Information:

Indirect Costs:  Total Project Cost	\$0 \$10,000,000	
Contingencies:	\$0	
Construction Cost:	\$10,000,000	
Construction Engineering:	\$0	=
ROW Purchase:	\$0	-
Preliminary Engineering	\$0	

H-GAC

	Fund Cat	Federal	State	Local	Total
_	5	\$8,000,000		\$2,000,000	\$10,000,000
	YOE Cost:	\$8,000,000		\$2,000,000	\$10,000,000

CLEAN AIR ACTION PROGRAM STAFF MARKETING AND

OUTREACH (FY 2012) HOUSTON-GALVESTON TRANSPORTATION MANAGEM

14717 VA VA

C 9/1/2011

Total Project Cost Information:		Year of Expenditu	ure (YOE) Project Cost	Information:		
Preliminary Engineering	\$0	Fund Cat	Federal	State	Local	Total
ROW Purchase:	\$0	5	\$437.500			\$437,500
Construction Engineering:	\$0	<u> </u>	φ <del>4</del> 37,300	<b></b>	<b></b>	φ437,300
Construction Cost:	\$437,500	YOE Cost:	\$437,500			\$437,500
Contingencies:	\$0					
Indirect Costs:	\$0					
Total Project Cost	\$437,500					

COUNTY SPONSOR **CSJ NUMBER** STREET MPO ID FROM LIMIT SPONSOR ID TO LIMIT PHASE LET DATE

**TXDOT DISTRICT: HOUSTON** 

Grouped by District, Fiscal Year and Sorted by Funding Category, Street and CSJ Number

REGIONAL VANPOOL PROGRAM (FY 2012) CMAQ

PROJECT DESCRIPTION

MULTIPLE H-GAC

COMMUTE SOLUTIONS PROGRAM (FY 2012) HOUSTON-GALVESTON TRANSPORTATION MANAGEM

14718 VA VA

0912-00-908

С 9/1/2011

**Total Project Cost Information:** 

Year of Expenditure (YOE) Project Cost Information:

			·· · <b>,</b> · <b>,</b> · <b>,</b> · · <b>,</b> · · · · · · · · · · · · · · · · · · ·			
Preliminary Engineering	\$0	Fund Cat	Federal	State	Local	Total
ROW Purchase:	\$0	5	\$2,000,000		\$500.000	\$2,500,000
Construction Engineering:	\$0 =	<u> </u>	\$2,000,000		\$300,000	\$2,500,000
Construction Cost:	\$2,500,000	YOE Cost:	\$2,000,000		\$500,000	\$2,500,000
Contingencies:	\$0					
Indirect Costs:	\$0					
Total Project Cost	\$2,500,000					

**METRO MULTIPLE** 

0912-00-919 METRO SERVICE AREA

14719 VA VA

С 9/1/2011

Total Project Cost Information:		Year of Expendi	iture (YOE) Project Co	ost Information:		
Preliminary Engineering	\$0	Fund Cat	Federal	State	Local	Total
ROW Purchase:	\$0	5	\$2,000,000			\$2,000,000
Construction Engineering:	\$0		Ψ2,000,000			Ψ2,000,000
Construction Cost:	\$2,000,000	YOE Cost:	\$2,000,000			\$2,000,000
Contingencies:	\$0					

Indirect Costs: \$0 **Total Project Cost** \$2,000,000

**HARRIS** CITY OF HOUSTON MONTROSE NEIGHBORHOOD PEDESTRIAN IMPROVEMENTS

0912-00-447 MONTROSE NEIGHBORHOOD

14715 VA VA С 9/1/2011

**Total Project Cost Information:** 

Year of Expenditure (YOE) Project Cost Information:

Preliminary Engineering	\$98,000	Fund Cat	Federal	State	Local	Total
ROW Purchase:	\$100,000	5	\$1.600.000		\$400.000	\$2,000,000
Construction Engineering:	\$120,000	<u> </u>	\$1,000,000		φ400,000	\$2,000,000
Construction Cost:	\$2,000,000	YOE Cost:	\$1,600,000		\$400,000	\$2,000,000
Contingencies:	\$200,000					
Indirect Costs:	\$101,600					
Total Project Cost	\$2,619,600					

**MULTIPLE** TXDOT HOUSTON DISTRICT IMPLEMENT PHASE II ACCESS MANAGEMENT IMPROVEMENTS

0912-00-399 SH 6 14620 IH 10 VOSS RD

8/1/2012 **Total Project Cost Information:** 

Year of Expenditure (YOE) Project Cost Information:

Preliminary Engineering	\$118,460	Fund Cat	Federal	State	Local	Total
ROW Purchase:	\$120,877	5	\$1,934,036		\$483.509	\$2,417,545
Construction Engineering:	\$145,053	J	\$1,934,030		φ403,309	φ2,417,545
Construction Cost:	\$2,417,545	YOE Cost:	\$1,934,036		\$483,509	\$2,417,545
Contingencies:	\$241,755					
Indirect Costs:	\$122,811					
Total Project Cost	\$3,166,500					

Houston-Galveston Area Council June 30, 2010

COUNTY SPONSOR **CSJ NUMBER** STREET MPO ID FROM LIMIT SPONSOR ID TO LIMIT PHASE LET DATE

**TXDOT DISTRICT: HOUSTON** 

Grouped by District, Fiscal Year and Sorted by Funding Category, Street and CSJ Number

PROJECT DESCRIPTION

UPPER KIRBY DISTRICT **HARRIS** 

0912-71-043 UPPER KIRBY MANAGEMENT DISTRICT

13672 VARIOUS INTERSECTIONS

SIGNALIZATION, INTERSECTION, AND TRANSIT ACCESS IMPROVEMENTS TO REDUCE INTERSECTION DELAY AT INTERSECTIONS IN THE UPPER KIRBY MANAGEMENT DISTRICT INCLUDING KIRBY AT ALABAMA, KIRBY AT SAN FELIPE, KIRBY AT WESTHEIMER, AND RICHMOND AT WESLAYAN AND ASSOCIATED PEDESTRIAN ACCESSIBILITY.

IMPROVE TRAFFIC FLOW ALONG VARIOUS PRECINCT 1 HIGH

DEMAND AND CONGESTED ARTERIALS THROUGH TRAFFIC

Τ 9/1/2011

**Total Project Cost Information:** Year of Expenditure (YOE) Project Cost Information:

Preliminary Engineering	\$0
ROW Purchase:	\$0
Construction Engineering:	\$0
Construction Cost:	\$2,469,605
Contingencies:	\$0
Indirect Costs:	\$0
Total Project Cost	\$2,469,605

Fund Cat Federal Local Total 5 \$1,975,684 \$493,921 \$2,469,605

YOE Cost: \$1,975,684 \$493,921 \$2,469,605

**HARRIS** HARRIS COUNTY

0912-71-046 VA

**Total Project Cost** 

13673 VARIOUS LOCATIONS

HARRIS COUNTY PRECINCT 1

С 9/1/2011

**Total Project Cost Information:** 

Year of Expenditure (YOE) Project Cost Information:

Total Project Cost	\$3,668,678
Indirect Costs:	\$142,288
Contingencies:	\$280,095
Construction Cost:	\$2,800,945
Construction Engineering:	\$168,057
ROW Purchase:	\$140,047
Preliminary Engineering	\$137,246

Fund Cat	Federal	State	Local	Total
5 \$2,240,756			\$560,189	\$2,800,945
YOE Cost:	\$2,240,756		\$560,189	\$2,800,945

SIGNAL SYSTEM ENHANCEMENTS

**BRAZORIA BRAZORIA COUNTY** 

RECONSTRUCT AND WIDEN TO 4-LANES DIVIDED

0912-31-224 **CR 48** CR 894 13576 SH<sub>6</sub>

С 1/1/2012 **Total Project Cost Information:** 

Year of Expenditure (YOE) Project Cost Information:

Preliminary Engineering	\$600,148
ROW Purchase:	\$3,061,980
Construction Engineering:	\$612,396
Construction Cost:	\$12,247,921
Contingencies:	\$1,224,792
Indirect Costs:	\$622,194
Total Project Cost	\$18,369,432

.	Fund Cat	Federal	State	Local	Total
-	7	\$9,798,337		\$2,449,584	\$12,247,921
	YOE Cost:	\$9,798,337		\$2,449,584	\$12,247,921

**CONSTRUCT 4-LANE DIVIDED SECTION** 

**HARRIS** HARRIS COUNTY

0912-71-896 **GELLHORN DR** 

7932 IH 610

B20005 WALLISVILLE RD

10/1/2011 **Total Project Cost Information:** 

Year of Expenditure (YOE) Project Cost Information:

Total Project Cost	\$9,084,229
Indirect Costs:	\$307,694
Contingencies:	\$605,696
Construction Cost:	\$6,056,960
Construction Engineering:	\$302,848
ROW Purchase:	\$1,514,240
Preliminary Engineering	\$296,791

_	Fund Cat	Federal	State	Local	Total
-	7 \$4,845,568			\$1,211,392	\$6,056,960
-	YOE Cost:	\$4,845,568		\$1,211,392	\$6,056,960
_					

COUNTY SPONSOR
CSJ NUMBER STREET
MPO ID FROM LIMIT
SPONSOR ID TO LIMIT
PHASE LET DATE

**TXDOT DISTRICT: HOUSTON** 

Grouped by District, Fiscal Year and Sorted by Funding Category, Street and CSJ Number

PROJECT DESCRIPTION

MULTIPLE METRO

0912-00-448 METRO SERVICE AREA

14730 VA VA

C 9/1/2011

REGIONAL VANPOOL PROGRAM (FY 2012) (NON-LETTING)

#### **Total Project Cost Information:**

Preliminary Engineering	\$0
ROW Purchase:	\$0
Construction Engineering:	\$0
Construction Cost:	\$3,750,000
Contingencies:	\$0
Indirect Costs:	\$0

Year of Expenditure (YOE) Project Cost Information:

Fund Cat Fede		Federal	State	Local	Total
7 \$3,000,000		\$3,000,000		\$750,000	\$3,750,000
	YOE Cost: \$3,000,000			\$750,000	\$3,750,000

Total Project Cost \$3,750,000

HARRIS CITY OF HOUSTON 0912-71-688 SHAVER ST S

5005 IH 45 N-000582 SH 3 C 8/1/2012 RECONSTRUCT AND WIDEN TO 6-LANE DIVIDED (WITH RAISED MEDIAN)

Total Project Cost Information:

#### Year of Expenditure (YOE) Project Cost Information:

Preliminary Engineering	\$928,653
ROW Purchase:	\$4,738,026
Construction Engineering:	\$947,605
Construction Cost:	\$18,952,103
Contingencies:	\$1,895,210
Indirect Costs:	\$962,767
Total Project Cost	\$28,424,364

_	Fund Cat	Federal	State	Local	Total
_	7	\$5,914,621		\$1,478,655	\$7,393,276
_	LOCAL CONT			\$11,558,827	\$11,558,827
_	YOE Cost:	\$5,914,621		\$13,037,482	\$18,952,103

MONTGOMERY MONTGOMERY COUNTY

0912-37-199 WOODLANDS PKWY
2924 E PANTHER CREEK DR

GROGAN'S MILL RD

C 8/1/2012

WIDEN TO 6-LANE DIVIDED

#### **Total Project Cost Information:**

#### Year of Expenditure (YOE) Project Cost Information:

Preliminary Engineering	\$319,081
ROW Purchase:	\$1,627,965
Construction Engineering:	\$325,593
Construction Cost:	\$6,511,858
Contingencies:	\$651,186
Indirect Costs:	\$330,802
Total Project Cost	\$9,766,485

	Fund Cat	Federal	State	Local	Total
_	7	\$3,407,040		\$851,760	\$4,258,800
-	LOCAL CONT			\$2,253,058	\$2,253,058
	YOE Cost:	\$3,407,040		\$3,104,818	\$6,511,858

HARRIS CITY OF HOUSTON

0912-71-799 N BANK OF BUFFALO BAYOU

10348 ALLEN ST MCKEE ST

C 1/1/2012

12' WIDE CONCRETE SHARED USE PATH: BUFFALO HERITAGE CORRIDOR SHARED USE TRAIL IN HOUSTON

#### **Total Project Cost Information:**

#### Year of Expenditure (YOE) Project Cost Information:

Preliminary Engineering	\$184,302	Fund Cat	Federal	State	Local	Total
ROW Purchase:	\$188,063	0	\$3.009.009		\$752.252	P2 764 064
Construction Engineering:	\$225,676	9	\$5,009,009		\$752,252	\$3,761,261
Construction Cost:	\$3,761,261	YOE Cost:	\$3,009,009		\$752,252	\$3,761,261
Contingencies:	\$376,126					
Indirect Costs:	\$191,072					
Total Project Cost	\$4.926.500					

Houston-Galveston Area Council

Local

\$3,750,000

\$15,361,200

Total

\$19,250,000

\$15,361,200

#### **HOUSTON-GALVESTON MPO** 2011-2014 TRANSPORTATION IMPROVEMENT PROGRAM **FY 2012 PROJECTS**

COUNTY SPONSOR **CSJ NUMBER** STREET MPO ID FROM LIMIT SPONSOR ID TO LIMIT PHASE LET DATE

**TXDOT DISTRICT: HOUSTON** 

Grouped by District, Fiscal Year and Sorted by Funding Category, Street and CSJ Number

REPLACE BASCULE BRIDGE WITH LIFT BRIDGE

PROJECT DESCRIPTION

**GALVESTON** US COAST GUARD

ATSF RR BRIDGE 0912-73-123

13474 PARALLEL TO NEW IH 45 GALVESTON CAUSEWAY

С 8/1/2012

#### **Total Project Cost Information:**

rear of Expenditure (TOE) Project Cost information:				
Fund Cat	Federal	State		

\$15,500,000

10

LOCAL CONT

YOE Cost:

Preliminary Engineering	\$1,695,949
ROW Purchase:	\$1,730,560
Construction Engineering:	\$1,384,448
Construction Cost:	\$34,611,200
Contingencies:	\$3,461,120
Indirect Costs:	\$1,758,249
Total Project Cost	\$44.641.526

\$15,500,000 \$19,111,200 \$34,611,200

**HARRIS** CITY OF HOUSTON MAIN STREET CORRIDOR REVITALIZATION: PH6: PEDESTRIAN & TRANSIT IMPROVEMENTS ENGINEERING & CONSTRUCTION

0912-72-004 MAIN ST

12817 INTERSECTION OF HOLCOMBE, MAIN & FANNIN

#### С 7/1/2012

#### **Total Project Cost Information:** Year of Expenditure (YOE) Project Cost Information:

<b>Total Project Cost</b>	\$4,572,859
Indirect Costs:	\$177,356
Contingencies:	\$349,127
Construction Cost:	\$3,491,265
Construction Engineering:	\$209,476
ROW Purchase:	\$174,563
Preliminary Engineering	\$171,072

Fund Cat	Federal	State	Local	Total
10	\$3,040,601	\$450,664		\$3,491,265
YOE Cost:	\$3,040,601	\$450,664		\$3,491,265

**HARRIS TEXAS PARKS & WILDLIFE** 

PR 138

CONSTRUCT EMBANKMENT, FLEXIBLE BASE, ACP, STRUCTURES, CULVERTS METAL BEAM GUARD FENCE,

WETLANDS AND FLOODPLAIN EXCAVATION

13442 INSIDE SHELDON LAKE STATE PARK

С 9/1/2011

0912-71-888

#### Year of Expenditure (YOE) Project Cost Information: **Total Project Cost Information:**

Preliminary Engineering	\$201,635
ROW Purchase:	\$0
Construction Engineering:	\$246,900
Construction Cost:	\$4,115,000
Contingencies:	\$411,500
Indirect Costs:	\$209,042
Total Project Cost	\$5.184.077

Fund Cat	Federal	State	Local	Total
 10		\$4,115,000		\$4,115,000
YOE Cost:		\$4,115,000		\$4,115,000

**HARRIS** TXDOT HOUSTON DISTRICT

0912-72-072 TEXAS MEDICAL CENTER CONSTRUCTION OF PROJECTS THAT RELIEVE CONGESTION

13518 VA VA

8/1/2012

**Total Project Cost Information:** 

#### Year of Expenditure (YOE) Project Cost Information:

<b>Total Project Cost</b>	\$13,355,705
Indirect Costs:	\$521,980
Contingencies:	\$1,027,520
Construction Cost:	\$10,275,200
Construction Engineering:	\$513,760
ROW Purchase:	\$513,760
Preliminary Engineering	\$503,485

· · · · · · · · · · · · · · · · · · ·					
Total	Local	State	Federal	Fund Cat	
\$9,517,701		\$1,903,540	\$7,614,161	10	_
\$757,499	\$757,499			LOCAL CONT	_
\$10,275,200	\$757,499	\$1,903,540	\$7,614,161	YOE Cost:	_

June 30, 2010 Houston-Galveston Area Council

COUNTY SPONSOR **CSJ NUMBER** STREET MPO ID FROM LIMIT SPONSOR ID TO LIMIT PHASE LET DATE

**TXDOT DISTRICT: HOUSTON** 

Grouped by District, Fiscal Year and Sorted by Funding Category, Street and CSJ Number

MISC WORK WITHIN THE HOUSTON DISTRICT (FY 12)

PROJECT DESCRIPTION

MULTIPLE TXDOT HOUSTON DISTRICT

0912-00-913 TXDOT HOUSTON DISTRICT 14734

VA VA

С 8/1/2012

**Total Project Cost Information:** 

Year of Expenditure (YOE) Project Cost Information:

Preliminary Engineering	\$122,500
ROW Purchase:	\$625,000
Construction Engineering:	\$150,000
Construction Cost:	\$2,500,000
Contingencies:	\$250,000
Indirect Costs:	\$127,000
Total Project Cost	\$3,774,500

Fund Cat Federal State Local Total \$500,000 11 \$2,000,000 \$2,500,000 YOE Cost: \$2,000,000 \$500,000 \$2,500,000

STREET FACILITY (PHASE 1 OF 2)

CONSTRUCT 8-LANE DIVIDED (RAISED MEDIAN) URBAN

**HARRIS** TXDOT HOUSTON DISTRICT 8170-12-006 WASHINGTON AVE / HEMPSTEAD RD

13806 WASHINGTON/KATY ROAD SPLIT

IH 10

С 9/1/2011

**Total Project Cost Information:** 

Year of Expenditure (YOE) Project Cost Information:

<b>Total Project Cost</b>	\$13,335,544
Indirect Costs:	\$451,691
Contingencies:	\$889,155
Construction Cost:	\$8,891,548
Construction Engineering:	\$444,577
ROW Purchase:	\$2,222,887
Preliminary Engineering	\$435,686

3	Fund Cat	Federal	State	Local	Total
7	2	\$1,112,058	\$278,015		\$1,390,073
r R	10	\$801,180	\$200,295		\$1,001,475
5	12	\$5,200,000	\$1,300,000		\$6,500,000
1	YOE Cost:	\$7,113,238	\$1,778,310		\$8,891,548
1					

GRADE SEPARATION OVER NEW SH 35, OVERLAY AND

**RESTRIPE PAVEMENT FROM 2 TO 4-LANES** 

**BRAZORIA BRAZORIA COUNTY** 

0188-03-022 SH 36

14712 N CITY LIMITS OF WEST COLUMBIA

S OF NEW SH 35

С 12/1/2011

Year of Expenditure (YOE) Project Cost Information:

<b>Total Project Cost Information:</b>	
Preliminary Engineering	\$593,123
ROW Purchase:	\$3,026,140
Construction Engineering:	\$605,228
Construction Cost:	\$12,104,560
Contingencies:	\$1,210,456
Indirect Costs:	\$614,912
Total Project Cost	\$18 154 419

-	Fund Cat	Federal	State	Local	Total
-	PTF			\$11,539,000	\$11,539,000
-	LOCAL CONT			\$565,560	\$565,560
-	YOE Cost:			\$12,104,560	\$12,104,560

Houston-Galveston Area Council

COUNTY SPONSOR **CSJ NUMBER** STREET MPO ID FROM LIMIT SPONSOR ID TO LIMIT PHASE LET DATE

**TXDOT DISTRICT: HOUSTON** 

Grouped by District, Fiscal Year and Sorted by Funding Category, Street and CSJ Number

PROJECT DESCRIPTION

CITY OF HOUSTON **HARRIS** CITY OF HOUSTON 0912-72-195

11695 VA VA

Indirect Costs:

**Total Project Cost** 

INSTALL ADVANCED SIGNAL CONTROL EQUIPMENT, COMMUNICATIONS, RR CROSSING EQUIPMENT, UPGRADE SIGNAL INFRASTRUCTURE, PEDESTRIAN CONTROL DEVICES AND OPTIMIZE TRAFFIC SIGNAL TIMING PATTERNS IN

PRIORITIZED 11 CORRIDORS

С 8/1/2013

#### **Total Project Cost Information:**

Preliminary Engineering	\$130,506
ROW Purchase:	\$133,169
Construction Engineering:	\$159,803
Construction Cost:	\$2,663,385
Contingencies:	\$266,339

Year of Expenditure (YOE) Project Cost Information:

Fund Cat	ınd Cat Federal		Local	Total
5	\$2,130,708		\$532,677	\$2,663,385
YOE Cost:	<b>YOE Cost:</b> \$2,130,708		\$532,677	\$2,663,385

CONSTRUCT HIKE AND BIKE TRAIL, BENCHES, LIGHTING AND

**BRIDGES** 

**HARRIS** TIMBER LANE UTILITY DISTRICT

0912-72-184 CYPRESS CREEK HIKE & BIKE TRAIL

\$135,300

\$3.488.502

13600 RAMBLING BROOK DR TIMBER LANE PARK

9/1/2012

#### **Total Project Cost Information:**

#### Year of Expenditure (YOE) Project Cost Information:

Preliminary Engineering	\$0
ROW Purchase:	\$0
Construction Engineering:	\$0
Construction Cost:	\$4,284,141
Contingencies:	\$0
Indirect Costs:	\$0
Total Project Cost	\$4,284,141

Fund Cat	Federal	State	Local	Total
5	\$3,427,313		\$856,828	\$4,284,141
YOE Cost:	\$3,427,313		\$856,828	\$4,284,141
	5	5 \$3,427,313	5 \$3,427,313	5 \$3,427,313 \$856,828

TXDOT HOUSTON DISTRICT

IMPLEMENT ACCESS MANAGEMENT TREATMENTS

1258-04-056 FM 1093 11982 IH 610 SH<sub>6</sub> С 8/1/2013

**HARRIS** 

**Total Project Cost Information:** 

#### Year of Expenditure (YOE) Project Cost Information:

Total Project Cost	\$7,310,491
Indirect Costs:	\$285,715
Contingencies:	\$562,432
Construction Cost:	\$5,624,320
Construction Engineering:	\$281,216
ROW Purchase:	\$281,216
Preliminary Engineering	\$275,592

	Fund Cat	Federal	State	Local	Total
_	5	\$3,100,407		\$775,102	\$3,875,509
-	LOCAL CONT			\$1,748,811	\$1,748,811
-	YOE Cost:	\$3,100,407		\$2,523,913	\$5,624,320
-					

**MULTIPLE** H-GAC

CLEAN AIR ACTION PROGRAM (FY 2013)

0912-00-914 HOUSTON-GALVESTON TRANSPORTATION MANAGEM

14720 VA VA

9/1/2012

#### Year of Expenditure (YOE) Project Cost Information:

<b>Total Project Cost Information:</b>	Year of Expendit	ure (YOE) Project Cost	Information:			
Preliminary Engineering	\$0	Fund Cat	Federal	State	Local	Total
ROW Purchase:	\$0	5	\$1.212.000		\$303.000	\$1,515,000
Construction Engineering:	\$0	J	φ1,212,000	<b></b>	φ303,000	\$1,313,000
Construction Cost:	\$1,515,000	YOE Cost:	\$1,212,000		\$303,000	\$1,515,000
Contingencies:	\$0					
Indirect Costs:	\$0					
Total Project Cost	\$1,515,000					

June 30, 2010

COUNTY SPONSOR
CSJ NUMBER STREET
MPO ID FROM LIMIT
SPONSOR ID TO LIMIT
PHASE LET DATE

**TXDOT DISTRICT: HOUSTON** 

Grouped by District, Fiscal Year and Sorted by Funding Category, Street and CSJ Number

PROJECT DESCRIPTION

MULTIPLE H-GAC

14721

0912-00-915 HOUSTON-GALVESTON TRANSPORTATION MANAGEM

CLEAN AIR ACTION PROGRAM STAFF MARKETING AND OUTREACH (FY 2013)

VA

VA C 9/1/2012

Total Project Cost Information:

Year of Expenditure (YOE) Project Cost Information:

rotar i roject cost illiorillationi.		Tour or Experient	and (102) 1 10juut 0001	innonnation.		
Preliminary Engineering	\$0	Fund Cat	Federal	State	Local	Total
ROW Purchase:	\$0	5	\$437.500			\$437,500
Construction Engineering:	\$0 =	J	Ψ+37,300			Ψ437,300
Construction Cost:	\$437,500	YOE Cost:	\$437,500			\$437,500
Contingencies:	\$0					
Indirect Costs:	\$0					
Total Project Cost	\$437,500					

MULTIPLE H-GAC CLEAN CITIES/CLEAN VEHICLES PROGRAM (FY 2013)

0912-00-916 HOUSTON-GALVESTON TRANSPORTATION MANAGEM

14722 VA VA C 9/1/2012

**Total Project Cost Information:** 

Year of Expenditure (YOE) Project Cost Information:

-		•	` <i>'</i>			
Preliminary Engineering	\$0	Fund Cat	Federal	State	Local	Total
ROW Purchase:	\$0	5	\$6,000,000		\$1.500.000	\$7,500,000
Construction Engineering:	\$0	J	ψ0,000,000		Ψ1,500,000	Ψ1,500,000
Construction Cost:	\$7,500,000	YOE Cost:	\$6,000,000		\$1,500,000	\$7,500,000
Contingencies:	\$0					
Indirect Costs:	\$0					

Total Project Cost \$7,500,000

MULTIPLE H-GAC

COMMUTE SOLUTIONS PROGRAM (FY 2013)

14723 VA VA

0912-00-917

**HARRIS** 

C 9/1/2012

Total Project Cost Information: Year of Expenditure (YOE) Project Cost Information:

HOUSTON-GALVESTON TRANSPORTATION MANAGEM

-		•	` '			
Preliminary Engineering	\$0	Fund Cat	Federal	State	Local	Total
ROW Purchase:	\$0	5	\$2,000,000		\$500.000	\$2,500,000
Construction Engineering:	\$0		Ψ2,000,000		Ψ300,000	Ψ2,300,000
Construction Cost:	\$2,500,000	YOE Cost:	\$2,000,000		\$500,000	\$2,500,000
Contingencies:	\$0					

Indirect Costs: \$0

Total Project Cost \$2,500,000

CITY OF HOUSTON

CONSTRUCT HIKE & BIKE TRAIL

0912-71-631 KEEGANS BAYOU TRAIL

9351 KIRKWOOD N-000420-5-2 GESSNER C 9/1/2012

**Total Project Cost Information:** 

Year of Expenditure (YOE) Project Cost Information:

Preliminary Engineering	\$320,809	Fund Cat	Federal	State	Local	Total
ROW Purchase:	\$327,356	5	\$5,237,703		\$1.309.426	\$6,547,129
Construction Engineering:	\$327,356	J	\$5,257,705		\$1,309,420	φ0,547,12 <del>9</del>
Construction Cost:	\$6,547,129	YOE Cost:	\$5,237,703		\$1,309,426	\$6,547,129
Contingencies:	\$654,713					
Indirect Costs:	\$332,594					
Total Project Cost	\$8 509 958					

Houston-Galveston Area Council June 30, 2010

COUNTY SPONSOR **CSJ NUMBER** STREET MPO ID FROM LIMIT SPONSOR ID TO LIMIT PHASE LET DATE

**TXDOT DISTRICT: HOUSTON** 

Grouped by District, Fiscal Year and Sorted by Funding Category, Street and CSJ Number

REGIONAL VANPOOL PROGRAM (FY 2013) CMAQ

PROJECT DESCRIPTION

MULTIPLE **METRO** 

0912-00-923 METRO SERVICE AREA

14724 VA VA

С 9/1/2012

**Total Project Cost Information:** 

Year of Expenditure (YOE) Project Cost Information:

Preliminary Engineering	\$0	
ROW Purchase:	\$0	-
Construction Engineering:	\$0	=
Construction Cost:	\$2,000,000	
Contingencies:	\$0	
Indirect Costs:	\$0	

_	Fund Cat	Federal	State	Local	Total
_	5	\$2,000,000			\$2,000,000
-	YOE Cost:	\$2.000.000			\$2.000.000

\$2,000,000 **Total Project Cost** 

**HARRIS** TXDOT HOUSTON DISTRICT INTERSECTION IMPROVEMENTS

1685-05-089 SH<sub>6</sub>

13470 AT BELLAIRE BLVD

С 4/1/2013

**Total Project Cost Information:** 

Year of Expenditure (YOE) Project Cost Information:

Total Project Cost	\$1,957,734
Indirect Costs:	\$75,930
Contingencies:	\$149,468
Construction Cost:	\$1,494,682
Construction Engineering:	\$89,681
ROW Purchase:	\$74,734
Preliminary Engineering	\$73,239

-	Fund Cat	Federal	State	Local	Total
-	5	\$1,195,746	\$298,936		\$1,494,682
-	YOE Cost:	\$1,195,746	\$298,936		\$1,494,682

TXDOT HOUSTON DISTRICT

INSTALL ARTERIAL TRAFFIC MANAGEMENT SYSTEM

0367-06-058 SH 87

**GALVESTON** 

1025 HARBOR VIEW

E OF 6TH ST 9/1/2012

С **Total Project Cost Information:** 

Year of Expenditure (YOE) Project Cost Information:

Preliminary Engineering	\$17,137
ROW Purchase:	\$17,486
Construction Engineering:	\$31,475
Construction Cost:	\$349,726
Contingencies:	\$34,973
Indirect Costs:	\$17,766
Total Project Cost	\$468,563

_	Fund Cat	Federal	State	Local	Total
-	5	\$279,781	\$69,945		\$349,726
-	YOE Cost:	\$279,781	\$69,945		\$349,726

**HARRIS** UPTOWN HOUSTON DISTRICT UPTOWN HOUSTON DISTRICT 0912-71-042

13661 VA VA 1/1/2013 PEDESTRIAN STREETSCAPE IMPROVEMENTS DISTRICT-WIDE INCLUDING PEDESTRIAN LIGHTING, LANDSCAPING, TREES,

SIDEWALK IMPROVEMENTS, SIGNAGE AND SITE

**FURNISHINGS** 

**Total Project Cost Information:** Year of Expenditure (YOE) Project Cost Information:

Preliminary Engineering	\$0
ROW Purchase:	\$0
Construction Engineering:	\$0
Construction Cost:	\$18,539,038
Contingencies:	\$0
Indirect Costs:	\$0
Total Project Cost	\$18,539,038

•	· , ,			
Fund Cat	Federal	State	Local	Total
5	\$6,636,664		\$1,659,166	\$8,295,830
LOCAL CONT			\$10,243,208	\$10,243,208
YOE Cost:	\$6,636,664		\$11,902,374	\$18,539,038

COUNTY SPONSOR **CSJ NUMBER** STREET MPO ID FROM LIMIT SPONSOR ID TO LIMIT PHASE LET DATE

**TXDOT DISTRICT: HOUSTON** 

Grouped by District, Fiscal Year and Sorted by Funding Category, Street and CSJ Number

PROJECT DESCRIPTION

HARRIS COUNTY **HARRIS** 

0912-72-199 VARIOUS ARTERIALS

12894 VA VA

С 8/1/2013 HARRIS COUNTY RCTSS PROGRAM PHASE 3

#### **Total Project Cost Information:**

Preliminary Engineering	\$202,560
ROW Purchase:	\$206,694
Construction Engineering:	\$248,033
Construction Cost:	\$4,133,875
Contingencies:	\$413,388
Indirect Costs:	\$210,001
Total Project Cost	\$5,414,549

Year of Expenditure (YOE) Project Cost Information:

	Fund Cat	Federal	State	Local	Total
-	5	\$3,307,100		\$826,775	\$4,133,875
	YOE Cost:	\$3,307,100		\$826,775	\$4,133,875

WESTPARK TOLLROAD PARK & RIDE

FORT BEND FORT BEND COUNTY

0912-34-147 WESTPARK TOLLWAY P&R

11537 AT SH 99

FB-3

Τ 9/1/2012

**Total Project Cost Information:** 

#### Year of Expenditure (YOE) Project Cost Information:

Total Project Cost	\$3,130,219
Indirect Costs:	\$0
Contingencies:	\$0
Construction Cost:	\$3,130,219
Construction Engineering:	\$0
ROW Purchase:	\$0
Preliminary Engineering	\$0

_	Fund Cat	Federal	State	Local	Total
_	5	\$2,504,175		\$626,044	\$3,130,219
	YOE Cost:	\$2,504,175		\$626,044	\$3,130,219

**GALVESTON** TXDOT HOUSTON DISTRICT 3049-01-027 FM 646 13877 SH<sub>3</sub> IH 45

С 7/1/2013 WIDENING FROM 2 LANES TO 4-LANE DIVIDED WITHOUT GRADE SEPARATION (PHASE I)

**Total Project Cost Information:** 

#### Year of Expenditure (YOE) Project Cost Information:

Preliminary Engineering	\$890,767
ROW Purchase:	\$4,544,732
Construction Engineering:	\$908,946
Construction Cost:	\$18,178,927
Contingencies:	\$1,817,893
Indirect Costs:	\$923,489
Total Project Cost	\$27,264,755

_	Fund Cat	Federal	State	Local	Total
_	7	\$5,952,780	\$1,488,195		\$7,440,975
-	LOCAL CONT			\$10,737,952	\$10,737,952
	YOE Cost:	\$5,952,780	\$1,488,195	\$10,737,952	\$18,178,927

CONSTRUCT 4-LANE CONCRETE DIVIDED SECTION W/ CURB & GUTTER AND 4-LANE BRIDGE

GREENS RD W 8062 SH 249 (700' W of HCFCD ditch)

HARRIS COUNTY

B40064 **CUTTEN RD** С 3/1/2013

**HARRIS** 

0912-71-895

**Total Project Cost Information:** 

#### Year of Expenditure (YOE) Project Cost Information:

Construction Engineering:	\$614,912
Construction Cost:	\$12,298,246
Contingencies:	\$1,229,825
Indirect Costs:	\$624,751
Total Project Cost	\$18,444,909

Fund Cat	Federal	State	Local	Total					
7	\$9,524,448		\$2,381,112	\$11,905,560					
LOCAL CONT			\$392,686	\$392,686					
YOE Cost:	\$9,524,448		\$2,773,798	\$12,298,246					
	Fund Cat 7 LOCAL CONT	Fund Cat         Federal           7         \$9,524,448           LOCAL CONT	Fund Cat         Federal         State           7         \$9,524,448            LOCAL CONT	Fund Cat         Federal         State         Local           7         \$9,524,448          \$2,381,112           LOCAL CONT           \$392,686					

Houston-Galveston Area Council June 30, 2010

COUNTY SPONSOR
CSJ NUMBER STREET
MPO ID FROM LIMIT
SPONSOR ID TO LIMIT
PHASE LET DATE

**TXDOT DISTRICT: HOUSTON** 

Grouped by District, Fiscal Year and Sorted by Funding Category, Street and CSJ Number

PROJECT DESCRIPTION

MULTIPLE METRO

0912-00-912 METRO SERVICE AREA

14731 VA VA

C 9/1/2012

REGIONAL VANPOOL PROGRAM (FY 2013) (NON-LETTING)

#### **Total Project Cost Information:**

 Preliminary Engineering
 \$0

 ROW Purchase:
 \$0

 Construction Engineering:
 \$0

 Construction Cost:
 \$3,750,000

 Contingencies:
 \$0

 Indirect Costs:
 \$0

 Total Project Cost
 \$3,750,000

Year of Expenditure (YOE) Project Cost Information:

Fund Cat	Federal	State	Local	Total
7	\$3,000,000		\$750,000	\$3,750,000
YOE Cost:	\$3,000,000		\$750,000	\$3,750,000

12' WIDE CONCRETE SHARED USE PATH IN GREATER GREENSPOINT MANAGEMENT DISTRICT

HARRIS GREATER GREENSPOINT MANAGEMENT DISTRICT

0912-71-797 GREENS BAYOU TRAIL 10347 GEARS RD

BRADFIELD PARK

C 11/1/2012

**Total Project Cost Information:** 

Year of Expenditure (YOE) Project Cost Information:

Preliminary Engineering	\$163,318	Fund Cat	Federal	State	Local	Total
ROW Purchase:	\$166,651		\$2.316.030		\$579.008	\$2,895,038
Construction Engineering:	\$199,982	9	φ2,310,030	<b></b>	,,	
Construction Cost:	\$3,333,027	LOCAL CONT			\$437,989	\$437,989
Contingencies:	\$333,303	YOE Cost:	\$2,316,030		\$1,016,997	\$3,333,027
Indirect Costs:	\$169,318					
Total Project Cost	\$4 365 500					

HARRIS HARRIS COUNTY

0912-71-701 TERRY HERSHEY PARK

7068 AT TERRY HERSHEY PARK IN HOUSTON

CONSTRUCT BIKE/PEDESTRIAN TIE-IN AT TERRY HERSHEY

PARK IN HOUSTON

C 11/1/2012

**Total Project Cost Information:** 

Year of Expenditure (YOE) Project Cost Information:

Preliminary Engineering	\$113,027	Fund Cat	Federal	State	Local	Total
ROW Purchase:	\$115,334	5	\$1.041.737	\$260.434		\$1,302,171
Construction Engineering:	\$138.400		\$1,041,737	\$200,434		\$1,302,171
Construction Engineering.	Ψ130,+00	9	\$1.004.502			\$1,004,502
Construction Cost:	\$2,306,673		Ψ1,00-1,002			Ψ1,004,002
Contingencies:	\$230,667	YOE Cost:	\$2,046,239	\$260,434		\$2,306,673
Indirect Costs:	\$117,179					

HARRIS TEXAS PARKS & WILDLIFE

0912-71-810 W OF VISTA RD

SAN JACINTO BATTLEGROUND VISITOR CENTER-TEXAS

PARKS AND WILDLIFE DEPARTMENT

10356 IN SAN JACINTO BATTLEGROUND STATE PARK

\$3,021,280

C 5/1/2013

**Total Project Cost** 

Total Project Cost Information: Year of Expenditure (YOE) Project Cost Information:

rotar r rojout ocut mnormation	••	rour or Exponent	a. o ( . o = ) o joot o o	ot iiiioiiiiatioiii		
Preliminary Engineering	\$191,864	Fund Cat	Federal	State	Local	Total
ROW Purchase:	\$195,780	9	\$2.784.760	\$696.190		\$3,480,950
Construction Engineering:	\$234,936		Ψ2,704,700	ψ030,130		ψυ,του,υυο
Conocidation Engineering.		LOCAL CONT			\$434.645	\$434.645
Construction Cost:	\$3,915,595	=======================================			φτοτ,στο	Ψτοτ,στο
Contingencies:	\$391,560	YOE Cost:	\$2,784,760	\$696,190	\$434,645	\$3,915,595
Indirect Costs:	\$198,912					
Total Project Cost	\$5,128,646					

COUNTY SPONSOR **CSJ NUMBER** STREET MPO ID FROM LIMIT SPONSOR ID TO LIMIT PHASE LET DATE

**TXDOT DISTRICT: HOUSTON** 

Grouped by District, Fiscal Year and Sorted by Funding Category, Street and CSJ Number

PROJECT DESCRIPTION

CITY OF HOUSTON **HARRIS** 0912-71-803 WESTCHASE TRAIL N

12' WIDE CONCRETE SHARED USE PATH: WESTCHASE DISTRICT TRAIL - NORTH-CITY OF HOUSTON & WESTCHASE MANAGEMENT DISTRICT IN HOUSTON

10351 DEERWOOD TO WESTHEIMER E OF HCFCD DITCH

W 157 TO S BANK OF HCFCD DITCH D 124 N-000420-34-2

Τ 8/1/2013

**Total Project Cost Information:** 

Year of Expenditure (YOE) Project Cost Information:

Preliminary Engineering	\$0
ROW Purchase:	\$0
Construction Engineering:	\$0
Construction Cost:	\$4,901,088
Contingencies:	\$0
Indirect Costs:	\$0
Total Duciost Cost	£4.004.000

Fund Cat Federal State Local Total 9 \$3,920,870 \$980,218 \$4,901,088 YOE Cost: \$3,920,870 \$980,218 \$4,901,088

RECONSTRUCT CLINTON DRIVE

Total Project Cost \$4.901.088

**HARRIS** CITY OF HOUSTON

**CLINTON DR** 

11179 PORT OF HOUSTON GATE 8

N-000787 IH 610 10/1/2012

0912-72-075

**Total Project Cost Information:** Year of Expenditure (YOE) Project Cost Information:

Preliminary Engineering	\$959,511
ROW Purchase:	\$4,895,464
Construction Engineering:	\$979,093
Construction Cost:	\$19,581,856
Contingencies:	\$1,958,186
Indirect Costs:	\$994,758
Total Project Cost	\$29.368.868

	Fund Cat	Federal	State	Local	Total
_	10	\$8,973,217		\$2,243,304	\$11,216,521
_	LOCAL CONT			\$8,365,335	\$8,365,335
_	YOE Cost:	\$8,973,217		\$10,608,639	\$19,581,856

**HARRIS** TXDOT HOUSTON DISTRICT

0912-72-046 IH 610 AND SH 288

VA 13449 VA

С 6/1/2013

EMERGENCY SERVICES CONNECTORS TO TEXAS MEDICAL

**CENTER** 

**Total Project Cost Information:** 

Year of Expenditure (YOE) Project Cost Information:

Year of Expenditure (YOE) Project Cost Information:

Preliminary Engineering	\$203,840
ROW Purchase:	\$0
Construction Engineering:	\$249,600
Construction Cost:	\$4,160,000
Contingencies:	\$416,000
Indirect Costs:	\$211,328
Total Project Cost	\$5,240,768

_	Fund Cat	Federal	State	Local	Total
_	10	\$2,081,688	\$161,494		\$2,243,182
_	LOCAL CONT			\$1,916,818	\$1,916,818
_	YOE Cost:	\$2,081,688	\$161,494	\$1,916,818	\$4,160,000

**HARRIS** TXDOT HOUSTON DISTRICT 0912-72-044 TEXAS MEDICAL CENTER

13447

TRANSPORTATION OPERATIONS CENTER

6/1/2013

Preliminary Engineering

**Total Project Cost Information:** 

Fund Cat Federal State Local Total 10 \$400,000 \$400,000 LOCAL CONT \$32,640 \$32,640 YOE Cost: \$400,000 \$32.640 \$432.640

**ROW Purchase:** \$21,632 Construction Engineering: \$38,938 Construction Cost: \$432,640 Contingencies: \$43,264 Indirect Costs: \$21,978 **Total Project Cost** \$579,651

\$21,199

COUNTY SPONSOR
CSJ NUMBER STREET
MPO ID FROM LIMIT
SPONSOR ID TO LIMIT
PHASE LET DATE

**TXDOT DISTRICT: HOUSTON** 

Grouped by District, Fiscal Year and Sorted by Funding Category, Street and CSJ Number

MISC WORK WITHIN THE HOUSTON DISTRICT (FY 13)

PROJECT DESCRIPTION

MULTIPLE TXDOT HOUSTON DISTRICT

0912-00-905 TXDOT HOUSTON DISTRICT

14748 VA VA

C 8/1/2013

**Total Project Cost Information:** 

#### Year of Expenditure (YOE) Project Cost Information:

Total Project Cost	\$3,210,656
Indirect Costs:	\$108,028
Contingencies:	\$212,654
Construction Cost:	\$2,126,544
Construction Engineering:	\$127,593
ROW Purchase:	\$531,636
Preliminary Engineering	\$104,201

 Fund Cat
 Federal
 State
 Local
 Total

 11
 \$1,701,235
 \$425,309
 -- \$2,126,544

 YOE Cost:
 \$1,701,235
 \$425,309
 -- \$2,126,544

FORT BEND COUNTY

1258-02-034 FM 1093 14738 JAMES LN

**Total Project Cost Information:** 

FM 1093/FM 359

C 1/1/2013

#### Year of Expenditure (YOE) Project Cost Information:

PHASE 3 PTF)

Preliminary Engineering	\$137,796
ROW Purchase:	\$703,040
Construction Engineering:	\$168,730
Construction Cost:	\$2,812,160
Contingencies:	\$281,216
Indirect Costs:	\$142,858
Total Project Cost	\$4,245,799

Fund Cat	Federal	State	Local	Total
PTF			\$2,500,000	\$2,500,000
LOCAL CONT			\$312,160	\$312,160
YOE Cost:			\$2,812,160	\$2,812,160
	PTF LOCAL CONT	PTF LOCAL CONT	PTF             LOCAL CONT	PTF          \$2,500,000           LOCAL CONT           \$312,160

FORT BEND FORT BEND COUNTY

1258-03-042 FM 1093 14739 SH 99

FM 1463/FM 359

C 10/1/2012

ONE-WAY FRONTAGE LANES (EXTEND WEST PARK PHASE 1

WIDEN TO 4 MAIN LANES (EXTEND WEST PARK, NON-TOLL,

PTF)

**Total Project Cost Information:** 

#### Year of Expenditure (YOE) Project Cost Information:

Preliminary Engineering	\$1,102,365
ROW Purchase:	\$5,624,313
Construction Engineering:	\$1,124,863
Construction Cost:	\$22,497,250
Contingencies:	\$2,249,725
Indirect Costs:	\$1,142,860
Total Project Cost	\$33,741,376

_	Fund Cat	Federal	State	Local	Total
-	PTF			\$20,000,000	\$20,000,000
-	LOCAL CONT			\$2,497,250	\$2,497,250
-	YOE Cost:			\$22,497,250	\$22,497,250

FORT BEND FORT BEND COUNTY

ONE-WAY FRONTAGE LANES (EXTEND WEST PARK PHASE 1

PTF)

0543-02-063 FM 359 14736 FM 1463/FM 359

EAST CITY LIMITS OF FULSHEAR

C 10/1/2012

#### Total Project Cost Information: Year of Expenditu

Total Project Cost	\$15,521,052
Indirect Costs:	\$525,716
Contingencies:	\$1,034,875
Construction Cost:	\$10,348,748
Construction Engineering:	\$517,437
ROW Purchase:	\$2,587,187
Preliminary Engineering	\$507,089

#### Year of Expenditure (YOE) Project Cost Information:

	Fund Cat	Federal	State	Local	Total
_	PTF			\$9,200,000	\$9,200,000
-	LOCAL CONT			\$1,148,748	\$1,148,748
-	YOE Cost:			\$10,348,748	\$10,348,748

June 30, 2010 Houston-Galveston Area Council

COUNTY SPONSOR **CSJ NUMBER STREET** MPO ID FROM LIMIT SPONSOR ID TO LIMIT PHASE LET DATE

**TXDOT DISTRICT: HOUSTON** 

Grouped by District, Fiscal Year and Sorted by Funding Category, Street and CSJ Number

PROJECT DESCRIPTION

FORT BEND FORT BEND COUNTY

0543-02-065 FM 359 WIDEN TO 4 MAIN LANES (EXTEND WEST PARK, NON-TOLL PHASE 3 PTF)

14737 EAST CITY LIMITS OF FULSHEAR

FM 1093/FM 359

С 1/1/2013

**Total Project Cost Information:** 

#### Year of Expenditure (YOE) Project Cost Information:

Preliminary Engineering	\$413,388	
ROW Purchase:	\$2,109,120	_
Construction Engineering:	\$421,824	_
Construction Cost:	\$8,436,480	=
Contingencies:	\$843,648	
Indirect Costs:	\$428,573	
Total Project Cost	\$12,653,033	

Fund Cat Federal Local Total PTF \$7,500,000 ---\_\_\_ \$7,500,000 LOCAL CONT \$936,480 \$936,480 **YOE Cost:** \$8,436,480 \$8,436,480

**BRAZORIA COUNTY BRAZORIA SH 36** 

GS OVER T-INTERSECTION OF SH 36/FM 1495 AND FUTURE

**RR TRACKS** 

8007 AT FM 1495

0111-08-118

С 11/1/2012

#### Year of Expenditure (YOE) Project Cost Information: **Total Project Cost Information:**

	•••					
Preliminary Engineering	\$736,625	Fund Cat	Federal	State	Local	Total
ROW Purchase:	\$3,758,290	PTF			\$13.799.000	\$13,799,000
Construction Engineering:	\$751,658	- ' ''			ψ10,730,000	Ψ10,700,000
	<u> </u>	LOCAL CONT			\$1.234.158	\$1,234,158
Construction Cost:	\$15,033,158				<del>+ 1,= 1,1 = 1</del>	Ψ1,201,100
Contingencies:	\$1,503,316	YOE Cost:			\$15,033,158	\$15,033,158
Indirect Costs:	\$763,684					
Total Project Cost	\$22,546,730					

Houston-Galveston Area Council June 30, 2010

COUNTY SPONSOR
CSJ NUMBER STREET
MPO ID FROM LIMIT
SPONSOR ID TO LIMIT
PHASE LET DATE

TXDOT DISTRICT: HOUSTON

Grouped by District, Fiscal Year and Sorted by Funding Category, Street and CSJ Number

PROJECT DESCRIPTION

HARRIS TXDOT HOUSTON DISTRICT

3256-01-095 BW 8

13863 W LITTLE YORK

N OF US 290

C 9/1/2013

CONSTRUCT TWO 3-LANE FRONTAGE ROADS

#### **Total Project Cost Information:**

Preliminary Engineering	\$917,169
ROW Purchase:	\$4,679,434
Construction Engineering:	\$935,887
Construction Cost:	\$18,717,737
Contingencies:	\$1,871,774
Indirect Costs:	\$950,861
Total Project Cost	\$28 072 862

Year of Expenditure (YOE) Project Cost Information:

Total	Local	State	Federal	Fund Cat
\$18,717,737		\$3,743,547	\$14,974,190	2
\$18,717,737		\$3,743,547	\$14,974,190	YOE Cost:

HARRIS TXDOT HOUSTON DISTRICT

0050-09-071 US 290 11575 W OF FM 529

E OF W LITTLE YORK

C 8/1/2014

Total Project Cost Information:

Year of Expenditure (YOE) Project Cost Information:

(INBOUND ONLY)

Preliminary Engineering	\$3,066,784		
ROW Purchase:	\$15,646,858		
Construction Engineering:	\$2,503,497		
Construction Cost:	\$62,587,433		
Contingencies:	\$6,258,743		
Indirect Costs:	\$3,179,442		
Total Project Cost	\$03 242 758		

Total	Local	State	Federal	Fund Cat	
\$62,587,433		\$12,517,487	\$50,069,946	2	
\$62,587,433		\$12,517,487	\$50,069,946	YOE Cost: \$50	

HARRIS CITY OF HOUSTON CITY OF HOUSTO

0912-71-627 CITY OF HOUSTON

9713 VA

VA 9/1/2013

С

VA

CITY OF HOUSTON RCTSS PROGRAM: IMPROVE TRAFFIC

Total

\$3,385,644

\$4,128,144

\$742,500

CONSTRUCT 10 MAIN LANES WITH AUXILIARY LANES, TWO 2-

LANE FRONTAGE ROADS AND GRADE SEPARATIONS

CONTROL DEVICES

**Total Project Cost Information:** 

Year of Expenditure (YOE) Project Cost Information:

<b>Total Project Cost</b>	\$5,407,043
Indirect Costs:	\$209,710
Contingencies:	\$412,814
Construction Cost:	\$4,128,144
Construction Engineering:	\$247,689
ROW Purchase:	\$206,407
Preliminary Engineering	\$202,279

_	Fund Cat	Federal	State	Local
-	5	\$2,708,515		\$677,129
-	10	\$742,500		
1 1	YOE Cost:	\$3,451,015		\$677,129
_				

HARRIS CITY OF HOUSTON

0912-71-924 CITY OF HOUSTON

11694 VA

SEE ATTACHMENTS

C 9/1/2013

**UPGRADE EXISTING HATSS INTERSECTIONS** 

#### Total Project Cost Information:

Tota	Project	Cost	Informa	tion:

#### Year of Expenditure (YOE) Project Cost Information:

-						
Preliminary Engineering	\$143,730	Fund Cat	Federal	State	Local	Total
ROW Purchase:	\$146,663	E	\$2.346.614		\$586.654	¢2 022 260
Construction Engineering:	\$175,996	5	\$2,340,014	<b></b>	φ360,034	\$2,933,268
Construction Cost:	\$2,933,268	YOE Cost:	\$2,346,614		\$586,654	\$2,933,268
Contingencies:	\$293,327					
Indirect Costs:	\$149,010					
Total Project Cost	\$3,841,994					

COUNTY SPONSOR **CSJ NUMBER** STREET MPO ID FROM LIMIT SPONSOR ID TO LIMIT PHASE LET DATE

**TXDOT DISTRICT: HOUSTON** 

Grouped by District, Fiscal Year and Sorted by Funding Category, Street and CSJ Number

CITY OF PASADENA SIGNAL PROGRAM

PROJECT DESCRIPTION

CITY OF PASADENA **HARRIS** 0912-72-132 CITY OF PASADENA

11979 VARIOUS LOCATIONS IN PASADENA

VA

С 8/1/2014

**Total Project Cost Information:** 

#### Year of Expenditure (YOE) Project Cost Information:

Preliminary Engineering	\$124,305
ROW Purchase:	\$126,842
Construction Engineering:	\$152,210
Construction Cost:	\$2,536,832
Contingencies:	\$253,683
Indirect Costs:	\$128,871
Total Project Cost	\$3 322 743

Fund Cat Federal Local Total \$507,366 5 \$2,029,466 \$2,536,832 YOE Cost: \$2,029,466 \$507,366 \$2,536,832

**BICYCLE/PEDESTRIAN IMPROVEMENTS** 

3312-01-008 FM 270 13850 NASA 1

**HARRIS** 

HARRIS C/L

TXDOT HOUSTON DISTRICT

С 5/1/2014 **Total Project Cost Information:** 

#### Year of Expenditure (YOE) Project Cost Information:

Total Project Cost	\$1,138,976
Indirect Costs:	\$43,186
Contingencies:	\$85,011
Construction Cost:	\$850,109
Construction Engineering:	\$76,510
ROW Purchase:	\$42,505
Preliminary Engineering	\$41,655

5	Fund Cat	Federal	State	Local	Total
<u>5</u> า	5	\$680,087		\$170,022	\$850,109
9	YOE Cost:	\$680,087		\$170,022	\$850,109

**BICYCLE/PEDESTRIAN IMPROVEMENTS** 

3312-02-012 FM 270 14488 HARRIS C/L PAINTBRUSH AVE

TXDOT HOUSTON DISTRICT

11/1/2013 **Total Project Cost Information:** 

**GALVESTON** 

#### Year of Expenditure (YOE) Project Cost Information:

Preliminary Engineering	\$39,705		
ROW Purchase:	\$40,515		
Construction Engineering:	\$72,927		
Construction Cost:	\$810,301		
Contingencies:	\$81,030		
Indirect Costs:	\$41,163		
Total Project Cost	\$1,085,641		

Fund Cat	Federal	State	Local	Total
5	\$648,241		\$162,060	\$810,301
YOE Cost:	\$648,241		\$162,060	\$810,301

**MULTIPLE** CLEAN AIR ACTION PROGRAM STAFF MARKETING AND H-GAC

OUTREACH (FY 2014) HOUSTON-GALVESTON TRANSPORTATION MANAGEM 0912-00-920

14725 VA VA

9/1/2013

#### Year of Expenditure (YOE) Project Cost Information:

Total Project Cost Information:	Year of Expenditure (YOE) Project Cost Information:					
Preliminary Engineering	\$0	Fund Cat	Federal	State	Local	Total
ROW Purchase:	\$0		\$437.500			\$437,500
Construction Engineering:	\$0	=======================================	φ437,300			φ437,300
Construction Cost:	\$437,500	YOE Cost:	\$437,500			\$437,500
Contingencies:	\$0					
Indirect Costs:	\$0					
Total Project Cost	\$437,500					

Houston-Galveston Area Council

COUNTY SPONSOR **CSJ NUMBER** STREET MPO ID FROM LIMIT SPONSOR ID TO LIMIT PHASE LET DATE

**TXDOT DISTRICT: HOUSTON** 

Grouped by District, Fiscal Year and Sorted by Funding Category, Street and CSJ Number

PROJECT DESCRIPTION

**MULTIPLE** H-GAC

CLEAN CITIES/CLEAN VEHICLES PROGRAM (FY 2014)

0912-00-921 HOUSTON-GALVESTON TRANSPORTATION MANAGEM

14726 VA VA С 9/1/2013

**Total Project Cost Information:** 

#### Year of Expenditure (YOE) Project Cost Information:

	••	. ca. cxpca	(			
Preliminary Engineering	\$0	Fund Cat	Federal	State	Local	Total
ROW Purchase:	\$0	5	\$6,000,000		\$1,500,000	\$7,500,000
Construction Engineering:	\$0 =	<u>J</u>	Ψ0,000,000		Ψ1,300,000	Ψ1,300,000
Construction Cost:	\$7,500,000	YOE Cost:	\$6,000,000		\$1,500,000	\$7,500,000
Contingencies:	\$0					
Indirect Costs:	\$0					
Total Project Cost	\$7,500,000					

**MULTIPLE** H-GAC COMMUTE SOLUTIONS PROGRAM (FY 2014)

0912-00-922 HOUSTON-GALVESTON TRANSPORTATION MANAGEM

\$2,500,000

\$69,122

14727 VA VA 9/1/2013

**Total Project Cost Information:** 

#### Year of Expenditure (YOE) Project Cost Information:

-		•	` '			
Preliminary Engineering	\$0	Fund Cat	Federal	State	Local	Total
ROW Purchase:	\$0	5	\$2,000,000		\$500.000	\$2,500,000
Construction Engineering:	\$0		Ψ2,000,000		Ψ300,000	Ψ2,300,000
Construction Cost:	\$2,500,000	YOE Cost:	\$2,000,000		\$500,000	\$2,500,000
Contingencies:	\$0					
Indirect Costs:	\$0					

**HARRIS** SOUTHWEST HOUSTON REDEVELOPMENT AUTHORITY MARINETTE ON-STREET BIKE PATH

0912-72-133 MARINETTE DR 11974 **CLAREWOOD BELLAIRE BLVD** 

С 8/1/2014

**Total Project Cost** 

Year of Expenditure (YOE) Project Cost Information:

Total Project Cost Information:		Year of Expenditure (YOE) Project Cost Information:				
Preliminary Engineering	\$2,528	Fund Cat	Federal	State	Local	Total
ROW Purchase:	\$2,580	<b>E</b>	\$41.273		\$10.318	\$51,591
Construction Engineering:	\$4,643	5	Φ <del>4</del> 1,273	<b></b>	φ10,310	क्ठा,उड़ा
Construction Cost:	\$51,591	YOE Cost:	\$41,273		\$10,318	\$51,591
Contingencies:	\$5,159					
Indirect Costs:	\$2.621					

**MULTIPLE METRO** 

**Total Project Cost** 

REGIONAL VANPOOL PROGRAM (FY 2014) CMAQ

METRO SERVICE AREA 0912-00-924

14728 VA VA 9/1/2013

**Total Project Cost Information:** 

#### Year of Expenditure (YOE) Project Cost Information:

Preliminary Engineering	\$0	Fund Cat	Federal	State	Local	Total
ROW Purchase:	\$0	5	\$2,000,000			\$2,000,000
Construction Engineering:	\$0 =		Ψ2,000,000			Ψ2,000,000
Construction Cost:	\$2,000,000	YOE Cost:	\$2,000,000			\$2,000,000
Contingencies:	\$0					
Indirect Costs:	\$0					
Total Project Cost	\$2,000,000					

Total

#### **HOUSTON-GALVESTON MPO** 2011-2014 TRANSPORTATION IMPROVEMENT PROGRAM **FY 2014 PROJECTS**

COUNTY SPONSOR **CSJ NUMBER** STREET MPO ID FROM LIMIT SPONSOR ID TO LIMIT PHASE LET DATE

**TXDOT DISTRICT: HOUSTON** 

Grouped by District, Fiscal Year and Sorted by Funding Category, Street and CSJ Number

PROJECT DESCRIPTION

ISLAND TRANSIT **GALVESTON** 

0912-73-141 SEAWALL BLVD 11206 4TH ST **GALSTEP-4** 83RD ST

SEAWALL BLVD TRANSIT/PEDESTRIAN ACCESS AND

**BEAUTIFICATION** 

**Total Project Cost Information:** 

Τ

Preliminary Engineering \$0 **ROW Purchase:** \$0 Construction Engineering: \$0 Construction Cost: \$7,724,305 Contingencies: \$0 \$0 Indirect Costs:

10/1/2013

Year of Expenditure (YOE) Project Cost Information:

Fund Cat Federal Local Total 5 \$2,070,639 \_\_\_ \$517,660 \$2,588,299 LOCAL CONT \$5,136,006 \$5,136,006 YOE Cost: \$2,070,639 \$5,653,666 \$7,724,305

**Total Project Cost** \$7.724.305

MONTGOMERY THE DISTRICT (BRAZOS TRANSIT DISTRICT) 0912-37-190 WOODLANDS TOWN CENTER TRANSIT TERMINAL/P&R

13671 AT SIX PINES DR & LAKE ROBBINS DR

CONSTRUCT 250 SPACE INTERMODAL TERMINAL/P&R TO SERVE EXPRESS BUS FROM WOODLANDS TOWN CENTER TRANSIT CORRIDOR AND INTERFACE OF OTHER FUTURE TRANSIT MODES (BRT, LIGHT RAIL, ETC), AS WELL AS SERVE THE WOODLANDS TOWN CENTER TRANSIT CORRIDOR.

WIDEN TO 4-LANE CONCRETE BLVD W/ BRIDGES & DRAINAGE

Local

10/1/2013

**Total Project Cost Information:** 

Year of Expenditure (YOE) Project Cost Information:

Federal

Fund Cat

Contingencies: Indirect Costs:	\$0 \$0
Construction Cost:	\$3,940,271
Construction Engineering:	\$0
ROW Purchase:	\$0
Preliminary Engineering	\$0

5 \$2,070,639 \$517,660 \$2,588,299 LOCAL CONT \$1,351,972 \$1,351,972 YOE Cost: \$2,070,639 \$1,869,632 \$3,940,271

State

**HARRIS** HARRIS COUNTY

0912-71-894 BEAMER RD 620 DIXIE FARM RD B10003 W BAY AREA BLVD

3/1/2014 **Total Project Cost Information:** 

Year of Expenditure (YOE) Project Cost Information:

Preliminary Engineering	\$852,200
ROW Purchase:	\$4,347,960
Construction Engineering:	\$869,592
Construction Cost:	\$17,391,838
Contingencies:	\$1,739,184
Indirect Costs:	\$883,505
Total Ducinet Cont	#00 004 0 <del>7</del> 0

Fund Cat	Federal	State	Local	Total
7	\$13,913,470		\$3,478,368	\$17,391,838
YOE Cost:	\$13,913,470		\$3,478,368	\$17,391,838

Total Project Cost \$26,084,279 **HARRIS METRO** 

CONSTRUCT INTERMODAL TRANSIT TERMINAL

0912-71-044 INTERMODAL TERMINAL

TBD

13517 5.1.4

9/1/2013

Year of Expenditure (YOE) Project Cost Information: **Total Project Cost Information:** 

Total Project Cost	\$17,492,415
Indirect Costs:	\$0
Contingencies:	\$0
Construction Cost:	\$17,492,415
Construction Engineering:	\$0
ROW Purchase:	\$0
Preliminary Engineering	\$0

	Fund Cat	Federal	State	Local	Total
_	7	\$13,993,932		\$3,498,483	\$17,492,415
_	YOE Cost:	\$13,993,932		\$3,498,483	\$17,492,415

Houston-Galveston Area Council June 30, 2010

COUNTY SPONSOR **CSJ NUMBER** STREET MPO ID FROM LIMIT SPONSOR ID TO LIMIT PHASE LET DATE

**TXDOT DISTRICT: HOUSTON** 

Grouped by District, Fiscal Year and Sorted by Funding Category, Street and CSJ Number

PROJECT DESCRIPTION

MULTIPLE **METRO** 

0912-00-918 METRO SERVICE AREA

14732 VA VA

С 9/1/2013 REGIONAL VANPOOL PROGRAM (FY 2014) (NON-LETTING)

**Total Project Cost Information:** 

Preliminary Engineering \$0 **ROW Purchase:** \$0 Construction Engineering: \$0 Construction Cost: \$3,750,000 Contingencies: \$0 Indirect Costs: \$0 \$3,750,000 **Total Project Cost** 

Year of Expenditure (YOE) Project Cost Information:

Fund Cat Federal Local Total \$750,000 7 \$3,000,000 \$3,750,000 YOE Cost: \$3,000,000 \$750,000 \$3,750,000

FORT BEND FORT BEND COUNTY 0912-34-144 TRAMMEL FRESNO RD

7803 VICKSBURG BLVD

40 FM 521 9/1/2013 CONSTRUCT FROM 2-LANE TO 4-LANE CONCRETE DIVIDED ROADWAY W/ CURB & GUTTER, LANDSCAPING, DIRECT

CONNECTOR TO FORT BEND PKWY

**Total Project Cost Information:** 

Preliminary Engineering \$877,043 Fund Cat **ROW Purchase:** \$4,474,709 7 Construction Engineering: \$894,942 LOCAL CONT \$17,898,836 Construction Cost:

E. TIDWELL, LEY RD & E. LITTLE YORK

\$68,796

Contingencies: \$1,789,884 Indirect Costs: \$909,261 \$26.844.674 **Total Project Cost** 

Year of Expenditure (YOE) Project Cost Information:

Federal State Local Total \$13,993,932 \$3,498,483 \$17,492,415 \$406,421 \$406,421 YOE Cost: \$13,993,932 \$3,904,904 \$17,898,836

**HARRIS** CITY OF HOUSTON

CONSTRUCT HIGHWAY IMPROVEMENTS

13519

13525

0912-72-071

С 9/1/2013

**Total Project Cost Information:** 

Year of Expenditure (YOE) Project Cost Information:

Total Project Cost	\$3,405,480
Indirect Costs:	\$132,080
Contingencies:	\$260,000
Construction Cost:	\$2,600,000
Construction Engineering:	\$156,000
ROW Purchase:	\$130,000
Preliminary Engineering	\$127,400

Fund Cat State Total Federal Local \$400,590 \$2,002,950 10 \$1,602,360 LOCAL CONT \$597,050 \$597,050 YOE Cost: \$1,602,360 \$997,640 \$2,600,000

**Total Project Cost HARRIS** CITY OF HOUSTON

0912-72-068 **GELLHORN HIKE & BIKE TRAIL** 

**FACILITY** 

TIE HIKE & BIKE INTO GELLHORN DRIVE PROJECT, PROVIDING AN IMPROVED MULTI-MODAL TRANSPORTATION

9/1/2013

**Total Project Cost Information:** 

Year of Expenditure (YOE) Project Cost Information:

Preliminary Engineering **ROW Purchase:** \$70,200 \$84,240 Construction Engineering: \$1,404,000 Construction Cost: \$140,400 Contingencies: Indirect Costs: \$71,323 **Total Project Cost** \$1,838,959

_	Fund Cat	Federal	State	Local	Total
_	10	\$640,944		\$160,236	\$801,180
_	LOCAL CONT			\$602,820	\$602,820
_	YOE Cost:	\$640,944		\$763,056	\$1,404,000
_					

COUNTY SPONSOR **CSJ NUMBER** STREET MPO ID FROM LIMIT SPONSOR ID TO LIMIT PHASE LET DATE

**TXDOT DISTRICT: HOUSTON** 

Grouped by District, Fiscal Year and Sorted by Funding Category, Street and CSJ Number

PROJECT DESCRIPTION

MULTIPLE TXDOT HOUSTON DISTRICT 0912-00-909 TXDOT HOUSTON DISTRICT

14749 VA VA

С 8/1/2014 MISC WORK WITHIN THE HOUSTON DISTRICT (FY 14)

**Total Project Cost Information:** 

\$122,500 Preliminary Engineering **ROW Purchase:** \$625,000 Construction Engineering: \$150,000 Construction Cost: \$2,500,000 Contingencies: \$250,000 Indirect Costs: \$127,000 **Total Project Cost** \$3,774,500

Year of Expenditure (YOE) Project Cost Information:

Fund Cat Federal State Local Total \$2,000,000 \$2,500,000 11 \$500,000 \$2,000,000 YOE Cost: \$500,000 \$2,500,000

> EXTENSION OF BW 8 WITH GRADE SEPARATIONS (TWO 3-LANE FRONTAGE ROADS)

TXDOT HOUSTON DISTRICT **HARRIS** 

3256-04-061 **BW 8** 

5070 AT MYKAWA RD AND SFRR

С 8/1/2014

**Total Project Cost Information:** 

Year of Expenditure (YOE) Project Cost Information:

Preliminary Engineering \$325,703 **ROW Purchase:** \$1,661,750 Construction Engineering: \$332,350 Construction Cost: \$6,647,000 Contingencies: \$664,700 Indirect Costs: \$337,668 **Total Project Cost** \$9.969.171

Fund Cat Federal State Local Total 12 \$5,317,600 \$1,329,400 \$6,647,000 YOE Cost: \$5,317,600 \$1,329,400 \$6,647,000

**HARRIS** TXDOT HOUSTON DISTRICT

0912-71-753 HARDY TOLL RD

10243 IH 610/SP 548 AND AT IH 10

CONSTRUCT DIRECT CONNECTORS WITH EXTENSION OF HARDY "TOLL" ROAD

С 9/1/2013

**Total Project Cost Information:** 

Year of Expenditure (YOE) Project Cost Information:

Preliminary Engineering	\$3,567,200
ROW Purchase:	\$18,200,000
Construction Engineering:	\$2,912,000
Construction Cost:	\$72,800,000
Contingencies:	\$7,280,000
Indirect Costs:	\$3,698,240
Total Project Cost	\$108 457 440

Fund Cat	Federal	State	Local	Total
12	\$13,600,000	\$3,400,000		\$17,000,000
LOCAL CONT			\$55,800,000	\$55,800,000
YOE Cost:	\$13,600,000	\$3,400,000	\$55,800,000	\$72,800,000

**HARRIS** TXDOT HOUSTON DISTRICT

8170-12-001 HEMPSTEAD RD & WASHINGTON AVE

83 W OF 12TH ST CONSTRUCT 6-LANE DIVIDED (FLUSH MEDIAN) URBAN ST FACILITY W/ AUTOMATIC PUMP STATION AND RR LINE W/

**UNDERPASSES (PHASE 2)** 

E OF WASHINGTON AVE/KATY RD SPLIT

9/1/2013 **Total Project Cost Information:** 

Year of Expenditure (YOE) Project Cost Information:

Preliminary Engineering	\$426,300	Fund Cat	Federal	State	Local	Total
ROW Purchase:	\$2,175,000	12	\$6.960.000	\$1.740.000		\$8,700,000
Construction Engineering:	\$435,000	12	\$6,960,000	\$1,740,000		\$6,700,000
Construction Cost:	\$8,700,000	YOE Cost:	\$6,960,000	\$1,740,000		\$8,700,000
Contingencies:	\$870,000					
Indirect Costs:	\$441,960					
Total Project Cost	\$13.048.260					

Houston-Galveston Area Council

COUNTY SPONSOR **CSJ NUMBER** STREET FROM LIMIT MPO ID SPONSOR ID TO LIMIT **PHASE** LET DATE

**TXDOT DISTRICT: BEAUMONT** 

Grouped by District, Fiscal Year and Sorted by Funding Category, Street and CSJ Number

ADD 2 LANES TO EXISTING 2-LANE HIGHWAY

PROJECT DESCRIPTION

LIBERTY TXDOT BEAUMONT DISTRICT

0028-05-042 US 90

173 4.0 MI W OF JEFFERSON C/L

SH 61 IN DEVERS

С 1/1/2013

Year of Expenditure (YOE) Project Cost Information:

<b>Total Project Cost Information:</b>		Year of Expendit				
Preliminary Engineering	\$788,192	Fund Cat	Federal	State	Local	Total
ROW Purchase:	\$4,021,389	7	\$5,208,683	\$1,302,171		\$6,510,854
Construction Engineering:	\$804,278		φ3,200,003	φ1,302,171		
Construction Cost:	\$16,085,556	LOCAL CONT			\$9,574,702	\$9,574,702
Contingencies:	\$1,608,556	YOE Cost:	\$5,208,683	\$1,302,171	\$9,574,702	\$16,085,556
Indirect Costs:	\$817,146					
Total Project Cost	\$24,125,117					

#### **HOUSTON-GALVESTON MPO**

### 2011-2014 TRANSPORTATION IMPROVEMENT PROGRAM TXDOT DISTRICT: HOUSTON/BEAUMONT

COUNTY CSJ NUMBER MPO ID Statewide CSJ PHASE	SPONSOR STREET FROM LIMIT TO LIMIT LET DATE	TXDOT DISTRICT: HOUSTON/BEAUMONT  Grouped by Statewide Program, and Sorted by Fiscal Year, Street and Limits PROJECT DESCRIPTION						
VARIOUS				BICYCL	E AND PEDESTRIAN	J PROJECTS		
5000-00-916	VA			DIO I OLI	L / (I V ) L L L L C I I (I / II	TINOULOTO		
0000 00 010	VA							
5000-00-916	VA							
Total Project Co	ost Information:	Y	ear of Expendi	ture (YOE) Project C	Cost Information:			
Preliminary Engi	neering:	\$0	Fund Cat	Federal	State	Local	Total	
ROW Purchase:		\$0				2000.		
Construction En	gineering:	\$0	CONSTRAIN	ED STATEWIDE SEE	E APPENDIX J			
Construction Co	st:	\$0						
Contingencies:		\$0			· ·			
Indirect Costs:		\$0 -						
Total Project Co	ost		OE Cost:					
VARIOUS		·		LANDSO	CAPING			
5000-00-915	VA			LANDSC	JAI INU			
3000-00-913	VA							
E000 00 01E								
5000-00-915	VA							
<b>-</b>		•						
	ost Information:		ear of Expendi	ture (YOE) Project C	cost Information:			
Preliminary Engi		\$0	Fund Cat	Federal	State	Local	Total	
ROW Purchase:		\$0	CONSTRAIN	ED STATEWIDE SEE	APPENDIX J			
Construction En		\$0						
Construction Co	st:	\$0						
Contingencies:		\$0						
Indirect Costs:		\$0 -						
Total Project Co	ost	\$0	OE Cost:					
VARIOUS				BRIDGE	REPLACEMENT AN	ND REHABILITATIO	N	
5000-00-953	VA							
	VA							
5000-00-953	VA							
Total Project Co	ost Information:	,	ear of Expendi	ture (YOE) Project C	Cost Information:			
Preliminary Engi		\$0				1 1	T-4-1	
ROW Purchase:		\$0	Fund Cat	Federal	State	Local	Total	
Construction En		\$0	CONSTRAINE	ED STATEWIDE SEE	APPENDIX J			
Construction Co	· · · · · · · · · · · · · · · · · · ·	\$0						
Contingencies:	31.	\$0						
Indirect Costs:		\$0 \$0 -						
			OE Cost:					
Total Project Co	ost	φU						
VARIOUS					ELLIGENT TRANSP	ORTATION SYSTE	MS	
5800-00-915	VA			DEPLOY	INIENI			
	VA							
5800-00-915	VA							
			_					
	ost Information:		ear of Expendi	ture (YOE) Project C	Cost Information:			
Preliminary Engi		\$0	Fund Cat	Federal	State	Local	Total	
ROW Purchase:		\$0	CONSTRAINI	ED STATEWIDE SEE	APPENDIX .I			
Construction En		\$0						
Construction Co	st:	\$0						
Contingencies:		\$0						
Indirect Costs:		\$O <del>-</del>						
Total Project Co	ost	\$0 <b>\</b>	OE Cost:					

June 30, 2010 Houston-Galveston Area Council

#### **HOUSTON-GALVESTON MPO**


### 2011-2014 TRANSPORTATION IMPROVEMENT PROGRAM TXDOT DISTRICT: HOUSTON/BEAUMONT

COUNTY **SPONSOR CSJ NUMBER** STREET MPO ID FROM LIMIT Grouped by Statewide Program, and Sorted by Fiscal Year, Street and Limits Statewide CSJ TO LIMIT **LET DATE** PHASE PROJECT DESCRIPTION **VARIOUS LANDSCAPING** 5000-00-956 VA VA 5000-00-956 VA **Total Project Cost Information:** Year of Expenditure (YOE) Project Cost Information: Preliminary Engineering: \$0 Fund Cat Federal Local Total State **ROW Purchase:** \$0 CONSTRAINED STATEWIDE SEE APPENDIX J \$0 Construction Engineering: Construction Cost: \$0 Contingencies: \$0 Indirect Costs: \$0 **YOE Cost: Total Project Cost** \$0 **VARIOUS** PE--PRELIMINARY ENGINEERING 5000-00-950 VA VA 5000-00-950 VA **Total Project Cost Information:** Year of Expenditure (YOE) Project Cost Information: Preliminary Engineering: \$0 Fund Cat Federal State Local Total **ROW Purchase:** \$0 CONSTRAINED STATEWIDE SEE APPENDIX J \$0 Construction Engineering: Construction Cost: \$0 Contingencies: \$0 Indirect Costs: \$0 **YOE Cost: Total Project Cost** \$0 **VARIOUS** PREVENTATIVE MAINTENANCE AND REHABILITATION 5000-00-958 VA VA 5000-00-958 VA **Total Project Cost Information:** Year of Expenditure (YOE) Project Cost Information: Preliminary Engineering: \$0 **Fund Cat** Local Federal State Total **ROW Purchase:** \$0 CONSTRAINED STATEWIDE SEE APPENDIX J Construction Engineering: \$0 Construction Cost: \$0 Contingencies: \$0 Indirect Costs: \$0 YOE Cost: \$0 **Total Project Cost VARIOUS** PREVENTATIVE MAINTENANCE AND REHABILITATION 5000-00-957 VA VA 5000-00-957 VA **Total Project Cost Information:** Year of Expenditure (YOE) Project Cost Information: Preliminary Engineering: \$0 **Fund Cat** Federal Local Total State **ROW Purchase:** \$0 CONSTRAINED STATEWIDE SEE APPENDIX J \$0 Construction Engineering: Construction Cost: \$0 Contingencies: \$0 Indirect Costs: \$0 YOE Cost: **Total Project Cost** \$0

#### **HOUSTON-GALVESTON MPO**

### 2011-2014 TRANSPORTATION IMPROVEMENT PROGRAM TXDOT DISTRICT: HOUSTON/BEAUMONT

COUNTY CSJ NUMBER MPO ID Statewide CSJ PHASE	SPONSOR STREET FROM LIMIT TO LIMIT LET DATE	TXDOT DISTRICT: HOUSTON/BEAUMONT  Grouped by Statewide Program, and Sorted by Fiscal Year, Street and Limits PROJECT DESCRIPTION						
	ELI BALL					NOT AND DELIADI	UITATION	
VARIOUS	\/A			PREVEN	TATIVE MAINTENA	INCE AND REHABI	ILITATION	
5000-00-952	VA							
5000 00 050	VA							
5000-00-952	VA							
Total Project Co	ost Information:		Year of Expendit	ture (YOE) Project Co	ost Information:			
Preliminary Engi		\$0	Fund Cat	Federal	State	Local	Total	
ROW Purchase:		\$0				Loodi	Total	
Construction En	gineering:	\$0	CONSTRAINE	ED STATEWIDE SEE	APPENDIX J			
Construction Co	st:	\$0						
Contingencies:		\$0						
Indirect Costs:		\$0	-					
Total Project C	ost	\$0	YOE Cost:					
VARIOUS				RAII ROA	D GRADE SEPARA	ATIONS		
5000-00-954	VA							
5000-00-954	VA VA							
5000-00-954 5000-00-954	VA VA VA							
	VA							
5000-00-954 Total Project Co	VA VA ost Information:		Year of Expendit	ture (YOE) Project Co	ost Information:			
5000-00-954 <b>Total Project C</b> Preliminary Engi	VA VA ost Information: ineering:	\$0	Year of Expendit	ture (YOE) Project Co Federal	ost Information:	Local	Total	
5000-00-954 <b>Total Project C</b> Preliminary Engi  ROW Purchase:	VA VA ost Information: ineering:	\$0	Fund Cat	Federal	State	Local	Total	
5000-00-954  Total Project Country Enging ROW Purchase: Construction Engine Roman Roman Engine Roman Roma	VA VA  ost Information: ineering: gineering:	\$0 \$0	Fund Cat		State	Local	Total	
Total Project Corpreliminary Enging ROW Purchase: Construction Engonstruction Corporation	VA VA  ost Information: ineering: gineering:	\$0 \$0 \$0	Fund Cat	Federal	State	Local	Total	
Total Project Control Project Construction En Construction Contingencies:	VA VA  ost Information: ineering: gineering:	\$0 \$0 \$0 \$0	Fund Cat	Federal	State	Local	Total	
Total Project Control Project Construction En Construction Contingencies:	VA VA  ost Information: ineering: :: gineering: ist:	\$0 \$0 \$0 \$0 \$0	Fund Cat  CONSTRAINE	Federal	State	Local	Total	
Total Project Control Project Construction En Construction Contingencies:	VA VA  ost Information: ineering: :: gineering: ist:	\$0 \$0 \$0 \$0	Fund Cat	Federal	State	Local	Total	
Total Project Correliminary Enging ROW Purchase: Construction Engine Construction Correction Contingencies: Indirect Costs:	VA VA  ost Information: ineering: :: gineering: ist:	\$0 \$0 \$0 \$0 \$0	Fund Cat  CONSTRAINE	Federal	State	Local	Total	
Total Project Control Project Construction En Construction Contingencies: Indirect Costs:	VA VA  ost Information: ineering: :: gineering: ist:	\$0 \$0 \$0 \$0 \$0	Fund Cat  CONSTRAINE	Federal ED STATEWIDE SEE	State	Local	Total	
5000-00-954  Total Project Country Enging ROW Purchase: Construction Engine Roman Roman Engine Roman Roma	VA VA  ost Information: ineering: gineering: sst: ost	\$0 \$0 \$0 \$0 \$0	Fund Cat  CONSTRAINE	Federal ED STATEWIDE SEE	State	Local	Total	
Total Project Control Project Construction En Construction Contingencies: Indirect Costs:	VA VA  ost Information: ineering: gineering: sst:  ost  VA	\$0 \$0 \$0 \$0 \$0	Fund Cat  CONSTRAINE	Federal ED STATEWIDE SEE	State	Local	Total	
Fotal Project Control Project Construction En Construction Contingencies: Indirect Costs:  Fotal Project CovARIOUS  5800-00-950	VA VA  ost Information: ineering: gineering: sst:  ost  VA VA VA	\$0 \$0 \$0 \$0 \$0	Fund Cat  CONSTRAINE	Federal ED STATEWIDE SEE	State	Local	Total	
Fotal Project Coreliminary Engineration Construction Englishment Construction Contingencies: Indirect Costs: Fotal Project Covarion Covarion Covarion Covarion Costs: Fotal Project Covarion Covarion Covarion Costs: Fotal Project Covarion Covarion Costs: Fotal Project Covarion	VA VA  ost Information: ineering: gineering: sst:  ost  VA VA VA	\$0 \$0 \$0 \$0 \$0	Fund Cat  CONSTRAINE  YOE Cost:	Federal ED STATEWIDE SEE	State APPENDIX J	Local	Total	
Fotal Project Coreliminary Engineration Construction Engineration Contingencies: Indirect Costs: Fotal Project Covariant Construction Contingencies: Indirect Costs: Fotal Project Covariant Construction Contingencies: Fotal Project Covariant Construction Contingencies: Fotal Project Continuation Continuation Continuation Continuation Construction Continuation Continua	VA VA  ost Information: ineering: gineering: st:  ost  VA VA VA VA VA ost Information: ineering:	\$0 \$0 \$0 \$0 \$0	Fund Cat  CONSTRAINE  YOE Cost:	Federal ED STATEWIDE SEE SAFETY	State APPENDIX J	Local	Total	
Fotal Project Coreliminary Enging ROW Purchase: Construction Engineer Contingencies: Indirect Costs: Fotal Project Coreliminary Engineer Coreliminary Engineer Cow Purchase: ROW Purchas	VA VA  ost Information: ineering: gineering: st:   ost  VA VA VA VA VA ost Information: ineering:	\$0 \$0 \$0 \$0 \$0 \$0 \$0 \$0	Fund Cat  CONSTRAINE  YOE Cost:  Year of Expendit  Fund Cat	Federal ED STATEWIDE SEE  SAFETY  ture (YOE) Project Co	State  APPENDIX J  ost Information:  State			
Fotal Project Continued in the construction of	VA VA  ost Information: ineering: gineering: st:   ost  VA VA VA VA VA ost Information: ineering:	\$0 \$0 \$0 \$0 \$0 \$0 \$0	Fund Cat  CONSTRAINE  YOE Cost:  Year of Expendit  Fund Cat	Federal ED STATEWIDE SEE  SAFETY  sture (YOE) Project Co	State  APPENDIX J  ost Information:  State			
Fotal Project Construction En Construction En Construction En Construction En Construction En Contingencies: Indirect Costs:  Fotal Project CovARIOUS  5800-00-950  Fotal Project Contingencies  Fotal Project CovARIOUS  Fotal Project Construction En Constr	VA VA  ost Information: ineering: gineering: st:  VA VA VA VA VA vost Information: ineering: gineering:	\$0 \$0 \$0 \$0 \$0 \$0 \$0 \$0	Fund Cat  CONSTRAINE  YOE Cost:  Year of Expendit  Fund Cat	Federal ED STATEWIDE SEE  SAFETY  ture (YOE) Project Co	State  APPENDIX J  ost Information:  State			
Fotal Project Construction Construction Contingencies: Indirect Cotal Project Construction Contingencies: Indirect Costs: Fotal Project CovARIOUS Indirect Costs Indirect C	VA VA  ost Information: ineering: gineering: st:  VA VA VA VA VA vost Information: ineering: gineering:	\$0 \$0 \$0 \$0 \$0 \$0 \$0 \$0	Fund Cat  CONSTRAINE  YOE Cost:  Year of Expendit  Fund Cat	Federal ED STATEWIDE SEE  SAFETY  ture (YOE) Project Co	State  APPENDIX J  ost Information:  State			
Total Project Control Project Construction En Construction Contingencies: Indirect Costs: Total Project CovARIOUS 5800-00-950	VA VA  ost Information: ineering: gineering: st:  VA VA VA VA VA vost Information: ineering: gineering:	\$0 \$0 \$0 \$0 \$0 \$0 \$0 \$0 \$0 \$0 \$0 \$0	Fund Cat  CONSTRAINE  YOE Cost:  Year of Expendit  Fund Cat	Federal ED STATEWIDE SEE  SAFETY  ture (YOE) Project Co	State  APPENDIX J  ost Information:  State			



# Chapter 3 Public Transportation Projects

Transit Projects Chapter 3 3-2

This page left blank intentionally.

### **Chapter 3 — Public Transportation Projects**

#### **Public Transportation Overview**

Within the Houston region, transportation services are provided by private for-profit, private nonprofit, and public entities such as regional transportation authorities, small urban providers, and rural providers. These entities coordinate the provision of transportation services to the general public in the Houston, Galveston, Lake Jackson/Angleton, Texas City/LaMarque UZA, and The Woodlands Urbanized Areas (UZA) as well as to residents of the region's nonurbanized areas.

The 2011-2014 TIP details the program of projects from federal, state and local sources for the public transportation providers within the Houston region. Public comment on the 2011-2014 TIP satisfies the federal requirement for opportunity for the public to review and comment on the program of projects for each of the service providers listed below.

#### **Service Providers**

Public service providers in the Houston region that provide fixed route, demand response, and/or paratransit services include:

**The District** – As a public transportation provider, The District operates demand response, paratransit, and fixed route services across sixteen counties. Within the region, it operates Park and Ride and Park and Pool lots in The Woodlands, Spring and Liberty with access to the central business district of Houston, Greenway Plaza, and the Texas Medical Center. The District provides paratransit service to the VA hospital in Houston, the Texas Medical Center, and Liberty County. It also operates six water cruisers in The Woodlands along the Woodlands waterway, reducing short local trips to retail and restaurants within the area. The District receives funding from the Texas Department of Transportation and Federal Transit Administration.

**Colorado Valley Transit** – As a public transportation provider, Colorado Valley Transit (CVTD) provides demand response and fixed-route service for four counties. Within the region, CVTD provides demand response and limited fixed route service to the residents in Waller County. CVTD receives funding from the Federal Transportation Administration and from the Texas Department of Transportation. These funds reimburse CVTD for a portion of trip expenses with the remaining cost made up by county and city contributions, fares, grants and other local sources.

**Connect Transit** – Operated by the Gulf Coast Center, Connect Transit provides demand response service in Galveston and Brazoria Counties. Since 2008, Connect Transit has offered fixed route service in Texas City and La Marque. In cooperation with Island Transit, Connect Transit began Park and Ride service between Texas City and Galveston Island in 2009. The 2011-2014 TIP includes funding to support 5 new fixed routes in southern Brazoria County, known as Southern Brazoria County Transit (services initiated in 2010).

**Island Transit** – Island Transit provides fixed-route transit, dial-a-ride and trolley service in the Galveston area. The Galveston trolley has 20 stops that connect the City of Galveston downtown, Seawall Boulevard, the Historic Strand, and UTMB. They also offer dial-a-ride service to those that qualify.



**METRO** – As the largest transit provider in the region, METRO offers numerous transportation solutions including traditional local fixed-route transit service, light rail, 113 miles of HOV lanes along six major corridors, 25 park and ride lots, 18 transit centers, paratransit service known as METROLift, and Rideshare programs, including vanpool operations.

**Harris County** – Developed through the Community and Economic Development department of Harris County, this provider operates service in areas not served by METRO within Harris County. Services being developed and implemented in this TIP include park and ride services in Eastern Harris County, including Pasadena and Baytown as well as circulator services. Harris County also operates the Rides program which is a demand response service that can be either a shared ride or taxi service. Harris County receives funding from the Houston Urbanized Area allocations from the Federal Transit Administration.

**Fort Bend** – As a public transportation provider, Fort Bend County (FBC) operates demand response service within Fort Bend County and provides service to Harris County destinations including the Texas Medical Center and central business district of Houston. FBC also supports a commuter service known as TREKEXPRESS which provides commuter trips to Greenway Plaza and the Galleria. Within this TIP, Fort Bend County will be expanding park and ride facilities to include SH 36 at University of Houston – Sugar Land, Sienna Plantation, and Westpark.

#### Transit Funding Categories

This chapter of the TIP contains projects funded through Federal Transit Administration (FTA) and the State Public Transportation Fund (PTF). The following table lists the United States Code section reference number and describes the activity for the transit grant programs funded through the FTA and PTF:

Table 3-1
Transit Funding Categories

49 U.S.C. Section	Description
5303	Metropolitan Transportation Planning
5304	Statewide Transportation Planning
5307/5340	Urbanized Area Program
5308	Clean Fuels Program
5309	Capital Programs: Fixed Guideway Modernization, Bus and
	Bus Facility Program, New Starts
5310	Elderly and Persons with Disabilities Program
5311 <sup>1</sup>	Nonurbanized Area Formula Program and Rural Transit
	Assistance Program (RTAP)
5316	Job Access and Reverse Commute (JARC)
5317	New Freedom Program

<sup>&</sup>lt;sup>1</sup> Section 5311 Nonurbanized Area Formula Program and Rural Transit Assistance Program will be programmed by TxDOT Public Transportation Division (PTN) into the STIP.



#### **Federal Transit Administration Programs**

Section 5303/5304 Planning Funds - provide funding to support cooperative, continuous, and comprehensive planning for making transportation investment decisions in metropolitan areas and statewide, State Departments of Transportation (DOTs) and Metropolitan Planning Organizations (MPOs). Federal planning funds are first apportioned to State DOTs. State DOTs then allocate planning funding to MPOs.

Section 5307/5340 Urban Areas Formula Funds – provide funding to support a variety of public transportation services and facilities. The funds are authorized through the transportation authorization bill and are apportioned annually for urban areas based on legislative formulas.

Large urbanized areas are defined as those with populations greater than 200,000. Small urbanized areas have populations between 50,000 and 200,000. The Houston region includes the large Houston UZA and four small urbanized areas, Texas City/LaMarque, Galveston, The Woodlands and Lake Jackson/Angleton. The boundaries of the Houston UZA extend into parts of Brazoria, Fort Bend, Galveston and Montgomery counties. For this reason in this TIP, Fort Bend County and Harris County receive a share of funds from the Houston UZA apportionment.

**Section 5308 Clean Fuels Grant Program -** discretionary program with a two-fold purpose. First, the program was developed to assist nonattainment and maintenance areas in achieving or maintaining the National Ambient Air Quality Standards for ozone and carbon monoxide (CO). Second, the program supports emerging clean fuel and advanced propulsion technologies for transit buses and markets for those technologies.

Section 5309 Major Capital Investments - provides capital assistance for three primary activities:

- New and replacement buses and facilities (Bus and Bus Related Facilities program),
- Modernization of existing rail systems (Fixed Guideway Modernization program), and
- New fixed guideway systems (New Starts program and Small Starts).

The New Starts program provides funds for construction of new fixed-guideway systems or extensions to existing fixed-guideway systems. The Small Starts program provides funds to capital projects that either (a) meet the definition of a fixed guideway for at least 50 percent of the project length in the peak period or (b) are corridor-based bus projects with 10-minute peak/15 minute off-peak headways or better while operating at least 14 hours per weekday. The Federal assistance provided or to be provided under Section 5309 must be less than \$75 million and the project must have a total capital cost of less than \$250 million, both in year of expenditure dollars.

Section 5310 Elderly and Persons with Disabilities - funds transportation projects for the elderly and persons with disabilities in all areas: metropolitan, urbanized, and nonurbanized areas. To administer the program, FTA allocates capital funds to TxDOT based on the State's population of elderly and persons with disabilities. Funds are distributed to the TxDOT Districts for capital projects, including the purchase of replacement vehicles, new vehicles for service expansion, and auxiliary equipment such as radios, vehicle shelters, wheelchair lifts and restraints, microcomputer hardware and software, etc. Existing metropolitan, urban, and nonurban transit providers serve as the primary recipients of funds for their service areas.

**Section 5311 Rural and Small Urban Areas -** funds public transportation in nonurbanized areas (i.e., areas with less than 50,000 population). The goal of the Program is to enhance the access of people in



nonurbanized areas to health care, shopping, education, employment, public services, and recreation. In Texas, the Program is administered by the Texas Department of Transportation (TxDOT). Funds are apportioned to the State by formula, and may be used for capital, operating, and administrative purposes.

Section 5316 Job Access and Reverse Commute Program - was established to address the unique transportation challenges faced by welfare recipients and low income persons seeking to obtain and maintain employment. Many new entry level jobs are located in suburban areas, and low income individuals have difficulty accessing these jobs from their inner city, urban, or rural neighborhoods. In addition, many entry level jobs require working late at night or on weekends when conventional transit services are either reduced or non-existant. Finally, many employment related trips are complex and involve multiple destinations, including reaching childcare facilities or other services.

**Section 5317 New Freedom Program -** aims to provide additional tools to overcome existing barriers facing Americans with disabilities seeking integration into the work force and full participation in society. Lack of adequate transportation is a primary barrier to work for individuals with disabilities. The 2000 Census showed that only 60 percent of people between the ages of 16 and 64 with disabilities are employed. The New Freedom formula grant program seeks to reduce barriers to transportation services and expand the transportation mobility options available to people with disabilities beyond the requirements of the Americans with Disabilities Act (ADA) of 1990.

#### Organization of this Chapter

Chapter 3 of the 2011-2014 TIP contains the project listing that identifies individual projects for the transit programs in the TIP. This project listing is separated by the program year in which the project is estimated to let to contract. The projects are sorted by funding category and urbanized area, then sorted by the project name. The details of each project are explained in **Table 3-2**.

TABLE 3-2 2011-2014 TRANSPORTATION IMPROVEMENT PROGRAM CHAPTER 3 ORGANIZATION

Urbanized Area (UZA)	Urbanized Area for Urban Programs, Rural program counties are		
	listed		
MPO ID	Sequential number given to all projects used for identification by H-		
	GAC that corresponds to the GIS and modeling networks and RTP.		
Sponsor ID/CSJ #	Sponsor Agency's project number or for STP-MM & CMAQ Funded		
	CSJ.		
Est Let Date	The date the project is estimated to let to contract.		
Fiscal Year	Year the project is estimated to let to contract in.		
Sponsor	Sponsor Agency usually the agency providing matching funds.		
Location	Location of project.		
Project Name	Scope of work or description of project as submitted by the sponsor.		
Funding Category	The funding category or categories the project is funded in.		
Federal	Federal cost of the project.		
State	State cost of the project.		
Local	Local cost of the project.		
Total	Current estimated cost of project.		

Public Transportation Projects 3-7

#### HOUSTON-GALVESTON MPO 2011-2014 TRANSPORTATION IMPROVEMENT PROGRAM FY 2011 TRANSIT PROJECT LISTING

#### **FUNDING CATEGORY: 5307**

CAI	LVES	TON	1171
GAI	LVES	I UN	UZA

MPO ID CSJ NUMBER	SPONSOR LOCATION	Year of Expend	diture (YOE) Projec	ct Cost Informat	ion:	
LET DATE	PROJECT NAME	Fund Cat	Federal	State	Local	Total
14294	ISLAND TRANSIT CITY OF GALVESTON	5307	\$240,000		\$60,000	\$300,000
10/1/2010	CAPITAL EXPENDITURES FOR PUBLIC	YOE Cost:	\$240,000		\$60,000	\$300,000
.020.0	TRANSPORTATION FOR CITY OF GALVESTON (FY 2011)			Total Projec	ct Cost:	\$300,000
14297	ISLAND TRANSIT	5307	\$1,162,551	\$458,596	\$703,955	\$2,325,102
40/4/2040	CITY OF GALVESTON OPERATING EXPENDITURES FOR PUBLIC	YOE Cost:	\$1,162,551	\$458,596	\$703,955	\$2,325,102
10/1/2010	TRANSPORTATION FOR CITY OF GALVESTON (FY 2011)			Total Projec	ct Cost:	\$2,325,102
14301	ISLAND TRANSIT	5307	\$232,000		\$58,000	\$290,000
40/4/0040	CITY OF GALVESTON	YOE Cost:	\$232,000		\$58,000	\$290,000
10/1/2010	PLANNING EXPENDITURES FOR PUBLIC TRANSPORTATION FOR CITY OF GALVESTON (FY 2011)		<del></del>	Total Projec	· · · · · · · · · · · · · · · · · · ·	\$290,000
HOUSTON	I UZA					
MPO ID CSJ NUMBER		•	diture (YOE) Projec			
LET DATE	PROJECT NAME	Fund Cat	Federal	State	Local	Total
14271	FORT BEND COUNTY FORT BEND COUNTY	5307	\$1,027,459		\$256,865	\$1,284,324
10/1/2010	CAPITAL EXPENDITURES FOR PUBLIC	YOE Cost:	\$1,027,459		\$256,865	\$1,284,324
10/1/2010	TRANSPORTATION FOR FORT BEND COUNTY METRO TRANSFER (FY 2011)			Total Projec	ct Cost:	\$1,284,324
14275	FORT BEND COUNTY	5307	\$1,149,769		\$1,149,769	\$2,299,538
10/1/2010	FORT BEND COUNTY OPERATING EXPENDITURES FOR PUBLIC	YOE Cost:	\$1,149,769		\$1,149,769	\$2,299,538
10/1/2010	TRANSPORTATION FOR FORT BEND COUNTY (FY 2011)			Total Projec	ct Cost:	\$2,299,538
14278	FORT BEND COUNTY	5307	\$700,000		\$175,000	\$875,000
40/4/2040	FORT BEND COUNTY	YOE Cost:	\$700,000		\$175,000	\$875,000
10/1/2010	PLANNING EXPENDITURES FOR PUBLIC TRANSPORTATION FOR FORT BEND COUNTY METRO TRANSFER (FY 2011)			Total Projec	et Cost:	\$875,000
14313	HARRIS COUNTY	5307	\$4,664,411		\$2,175,346	\$6,839,757
101110010	HARRIS COUNTY	YOE Cost:	\$4,664,411		\$2,175,346	\$6,839,757
10/1/2010	CAPITAL EXPENDITURES FOR PUBLIC TRANSPORTATION FOR HARRIS COUNTY METRO TRANSFER (FY 2011)		¥ ,,~~ ,,	Total Projec		\$6,839,757
11509	METRO	5307	\$13,643,200		\$3,410,800	\$17,054,000
10/1/2010	METRO SERVICE AREA 40-FOOT BUS ACQUISITIONS (FY 2011)	YOE Cost:	\$13,643,200		\$3,410,800	\$17,054,000
10/1/2010	40-FOOT BUS ACQUISITIONS (FT 2011)			Total Project	ct Cost:	\$17,054,000
14327	METRO	5307	\$2,144,000		\$439,000	\$2,583,000
10/1/2010	METRO SERVICE AREA 40-FT BUSES-CLEAN FUELS(FY 2011 \$) (1)	YOE Cost:	\$2,144,000		\$439,000	\$2,583,000
10/1/2010	70-1 1 BOSEO-CLEAN 1 OLES(1 1 2011 \$) (1)			Total Project	ct Cost:	\$2,583,000
11510	METRO SERVICE AREA	5307	\$9,958,400		\$2,489,600	\$12,448,000
10/1/2010	METRO SERVICE AREA 45-FOOT BUS ACQUISITIONS (FY 2011)	YOE Cost:	\$9,958,400		\$2,489,600	\$12,448,000
10/1/2010	-01 001 B00 A0Q0IOTHONO (FT 2011)	·		Total Project	ct Cost:	\$12,448,000

#### **FUNDING CATEGORY: 5307**

HC	וור	CT	OI	J I	IZA
	u			w c.	

MPO ID CSJ NUMBER	SPONSOR LOCATION	Year of Expenditure (YOE) Project Cost Information:					
LET DATE	PROJECT NAME	Fund Cat	Federal	State	Local	Total	
14333	METRO SERVICE AREA	5307	\$6,311,200		\$1,577,800	\$7,889,000	
10/1/2010	METRO SERVICE AREA ADA PARATRANSIT EXPENSE (FY 2011)	YOE Cost:	\$6,311,200		\$1,577,800	\$7,889,000	
10/1/2010	ABATTAGATTAGAT EM ENGE (T 2011)			Total Projec	t Cost:	\$7,889,000	
14356	METRO	5307	\$24,000,000		\$6,000,000	\$30,000,000	
METRO SERVICE AREA  10/1/2010 CAPITALIZED PREVENTATIVE	CAPITALIZED PREVENTATIVE	YOE Cost:	\$24,000,000		\$6,000,000	\$30,000,000	
10/1/2010	MAINTENANCE (BUS & RAIL) (FY 2011)			Total Projec	t Cost:	\$30,000,000	
14923	METRO	5307	\$3,360,000		\$840,000	\$4,200,000	
10/1/2010	METRO SERVICE AREA METROLIFT VAN ACQUISITION (FY 2011)	YOE Cost:	\$3,360,000		\$840,000	\$4,200,000	
10/1/2010	WETTOLIT VAN ACQUISITION (1 1 2011)			Total Project Cost:		\$4,200,000	
14408	METRO	5307	\$680,000		\$170,000	\$850,000	
10/1/2010	METRO SERVICE AREA PASSENGER SHELTERS & LIGHTING (FY	YOE Cost:	\$680,000		\$170,000	\$850,000	
10/1/2010	2011)			Total Projec	t Cost:	\$850,000	
14411	METRO	5307	\$1,000,000		\$250,000	\$1,250,000	
10/1/2010	METRO SERVICE AREA RADIO REPLACEMENT	YOE Cost:	\$1,000,000		\$250,000	\$1,250,000	
10/1/2010	TADIO NEI LAGEMENT	<del></del>		Total Projec	t Cost:	\$1,250,000	
LAKE JAC	CKSON/ANGLETON UZA						

MPO ID CSJ NUMBER	SPONSOR LOCATION	Year of Expenditure (YOE) Project Cost Information:					
LET DATE	PROJECT NAME	Fund Cat	Federal	State	Local	Total	
14319	GULF COAST CENTER	5307	\$60,000	\$23,140	\$1,860	\$85,000	
	LAKE JACKSON/ANGLETON CAPITAL EXPENDITURES FOR PUBLIC	YOE Cost:	\$60,000	\$23,140	\$1,860	\$85,000	
.02010	TRANSPORTATION FOR LAKE JACKSON/ANGLETON (FY 2011)			Total Project	t Cost:	\$85,000	
14320	GULF COAST CENTER	5307	\$835,145	\$193,061	\$642,084	\$1,670,290	
10/1/2010	LAKE JACKSON/ANGLETON OPERATING EXPENDITURES FOR PUBLIC	YOE Cost:	\$835,145	\$193,061	\$642,084	\$1,670,290	
10/1/2010	TRANSPORTATION FOR LAKE JACKSON/ANGLETON (FY 2011)			Total Project	t Cost:	\$1,670,290	
14321	GULF COAST CENTER LAKE JACKSON/ANGLETON	5307	\$150,000	\$31,300	\$6,200	\$187,500	
10/1/2010	PLANNING EXPENDITURES FOR PUBLIC	YOE Cost:	\$150,000	\$31,300	\$6,200	\$187,500	
10, 1, 2010	TRANSPORTATION FOR LAKE JACKSON/ANGLETON (FY 2011)			Total Project	t Cost:	\$187,500	

#### TEXAS CITY/LAMARQUE UZA

MPO ID CSJ NUMBER	SPONSOR LOCATION PROJECT NAME	Year of Expenditure (YOE) Project Cost Information:				
LET DATE		Fund Cat	Federal	State	Local	Total
14465	GULF COAST CENTER TEXAS CITY/LA MARQUE CAPITAL EXPENDITURES FOR CAPITAL COST OF CONTRACTING IN TEXAS CITY/LA MARQUE (FY 2011)	5307	\$75,000	\$6,140	\$12,610	\$93,750
10/1/2010		YOE Cost:	\$75,000	\$6,140	\$12,610	\$93,750
				Total Project Cost:		

# HOUSTON-GALVESTON MPO 2011-2014 TRANSPORTATION IMPROVEMENT PROGRAM FY 2011 TRANSIT PROJECT LISTING

# **FUNDING CATEGORY: 5307**

TEXAS CITY/LAMARQUE
---------------------

MPO ID CSJ NUMBER	SPONSOR LOCATION	Year of Expenditure (YOE) Project Cost Information:					
LET DATE	PROJECT NAME	Fund Cat	Federal	State	Local	Total	
14466	GULF COAST CENTER	5307	\$1,036,979	\$224,550	\$812,429	\$2,073,958	
10/1/2010	TEXAS CITY/LA MARQUE OPERATING EXPENDITURES FOR PUBLIC	YOE Cost:	\$1,036,979	\$224,550	\$812,429	\$2,073,958	
10/1/2010	TRANSPORTATION IN TEXAS CITY/LA MARQUE (FY 2011)			Total Project	Cost:	\$2,073,958	
14467	GULF COAST CENTER	5307	\$100,000	\$20,600	\$4,400	\$125,000	
10/1/2010	TEXAS CITY/LA MARQUE PLANNING EXPENDITURES FOR PUBLIC	YOE Cost:	\$100,000	\$20,600	\$4,400	\$125,000	
10, 1, 2010	TRANSPORTATION IN TEXAS CITY/LA			Total Project	Cost:	\$125,000	

# THE WOODLANDS UZA

MPO ID CSJ NUMBER	SPONSOR LOCATION	Year of Expenditure (YOE) Project Cost Information:					
LET DATE	PROJECT NAME	Fund Cat	Federal	State	Local	Total	
14470	THE DISTRICT (BRAZOS TRANSIT DISTRICT) THE WOODLANDS UZA	5307	\$1,709,772	\$347,689	\$1,362,083	\$3,419,544	
10/1/2010	OPERATING EXPENDITURES FOR PUBLIC	YOE Cost:	\$1,709,772	\$347,689	\$1,362,083	\$3,419,544	
10/1/2010	TRANSPORTATION IN THE WOODLANDS (FY 2011)			Total Projec	ct Cost:	\$3,419,544	
14473	THE DISTRICT (BRAZOS TRANSIT DISTRICT) THE WOODLANDS UZA	5307		\$70,000		\$70,000	
10/1/2010	PLANNING EXPENDITURES FOR PUBLIC	YOE Cost:		\$70,000		\$70,000	
10, 1, 2010	TRANSPORTATION IN THE WOODLANDS (FY 2011)			Total Projec	ct Cost:	\$70,000	

# **FUNDING CATEGORY: 5309**

MPO ID CSJ NUMBER	SPONSOR LOCATION	Year of Expenditure (YOE) Project Cost Information:						
LET DATE	PROJECT NAME	Fund Cat	Federal	State	Local	Total		
14369	METRO	5309	\$9,600,000		\$2,400,000	\$12,000,000		
10/1/2010	METRO SERVICE AREA	YOE Cost:	\$9,600,000		\$2,400,000	\$12,000,000		
10/1/2010 FIXED GUIDEWAY MODERNIZATION (FY 2011)	-		Total Project	ct Cost:	\$12,000,000			
14502	METRO	5309	\$12,500,000			\$12,500,000		
10/1/2010	METRO SERVICE AREA HIGH OCCUPANCY TOLL (HOT) LANE	YOE Cost:	\$12,500,000			\$12,500,000		
10/1/2010	IMPLEMENTATION (FY 2011)	-		Total Project	ct Cost:	\$12,500,000		
14389	METRO	5309	\$100,000,000		\$43,001,778	\$143,001,778		
10/1/2010	NORTH CORRIDOR  METRO SOLUTIONS - NORTH CORRIDOR	YOE Cost:	\$100,000,000		\$43,001,778	\$143,001,778		
10/1/2010	METRO SOLUTIONS - NORTH CORRIDOR	<del></del>		Total Project Cost:		\$143,001,778		
14393	METRO	5309	\$100,000,000		\$82,870,889	\$182,870,889		
10/1/2010	SOUTHEAST CORRIDOR METRO SOLUTIONS - SOUTHEAST	YOE Cost:	\$100,000,000		\$82,870,889	\$182,870,889		
10/1/2010	CORRIDOR			Total Project	ct Cost:	\$182,870,889		
14396	METRO	5309	\$40,000,000		\$10,000,000	\$50,000,000		
10/1/2010	UNIVERSITY CORRIDOR METRO SOLUTIONS - UNIVERSITY	YOE Cost:	\$40,000,000		\$10,000,000	\$50,000,000		
10/1/2010	CORRIDOR (FY 2011)		·	Total Project	ct Cost:	\$50,000,000		

# HOUSTON-GALVESTON MPO 2011-2014 TRANSPORTATION IMPROVEMENT PROGRAM FY 2011 TRANSIT PROJECT LISTING

# **FUNDING CATEGORY: 5309**

# **HOUSTON UZA**

MPO ID CSJ NUMBER	SPONSOR R LOCATION	Year of Expenditure (YOE) Project Cost Information:					
LET DATE	PROJECT NAME	Fund Cat	Federal	State	Local	Total	
14416	METRO METRO SERVICE AREA	5309	\$1,320,000		\$330,000	\$1,650,000	
10/1/2010	SIGNATURE BUS RAPID TRANSIT (FY 2011)	YOE Cost:	\$1,320,000	 Total Projec	\$330,000 t Cost:	\$1,650,000 <b>\$1,650,000</b>	
14361	METRO US 90A CORRIDOR	5309	\$4,000,000		\$1,000,000	\$5,000,000	
10/1/2010	SOUTHWEST CORRIDOR HIGH CAPACITY TRANSIT - AA/ENVIRONMENTAL	YOE Cost:	\$4,000,000	 Total Projec	\$1,000,000 t Cost:	\$5,000,000 <b>\$5,000,000</b>	

# **FUNDING CATEGORY: 5310**

# **REGIONWIDE**

MPO ID CSJ NUMBER	SPONSOR R LOCATION	Year of Expend	Year of Expenditure (YOE) Project Cost Information:				
LET DATE	PROJECT NAME	Fund Cat	Federal	State	Local	Total	
14459	TXDOT HOUSTON DISTRICT N/A	5310	\$1,296,823			\$1,296,823	
10/1/2010	CAPITAL PROJECTS FOR THE ELDERLY	YOE Cost:	\$1,296,823			\$1,296,823	
10/1/2010	AND DISABLED PROGRAM (FY 2011)			Total Project 0	Cost:	\$1,296,823	

#### **FUNDING CATEGORY: 5311**

# RURAL

MPO ID CSJ NUMBER	SPONSOR LOCATION	Year of Expenditure (YOE) Project Cost Information:					
LET DATE	PROJECT NAME	Fund Cat	Federal	State	Local	Total	
14267	COLORADO VALLEY TRANSIT	5311	\$105,379	\$99,346	\$99,392	\$304,117	
	WALLER COUNTY	YOE Cost:	\$105,379	\$99,346	\$99,392	\$304,117	
10/1/2010	OPERATING EXPENDITURES FOR PUBLIC TRANSPORTATION IN WALLER COUNTY (FY 2011)	TOE COSt.	φ105,579	Total Project		\$304,117	
14282	FORT BEND COUNTY	5311	\$95,445	\$7,712	\$99,340	\$202,497	
	FORT BEND COUNTY  ADMINISTRATIVE EXPENDITURES FOR RURAL/NON-URBANIZED PUBLIC TRANSPORTATION IN FORT BEND COUNTY (FY 2011)	YOE Cost:	\$95,445	\$7,712	\$99,340	\$202,497	
10/1/2010		102 0001	ψου, 110	Total Project Cost:		\$202,497	
14286	FORT BEND COUNTY	5311	\$119,870	\$37,662	\$124,763	\$282,295	
10/1/0010	FORT BEND COUNTY	YOE Cost:	\$119,870	\$37,662	\$124,763	\$282,295	
10/1/2010	CAPITAL EXPENDITURES FOR RURAL/NON- URBANIZED PUBLIC TRANSPORTATION IN FORT BEND COUNTY (FY 2011)		,	Total Project	Cost:	\$282,295	
14290	FORT BEND COUNTY	5311	\$81,242	\$57,430	\$328,649	\$467,321	
10/1/2010	FORT BEND COUNTY	YOE Cost:	\$81,242	\$57,430	\$328,649	\$467,321	
10/1/2010	OPERATING EXPENDITURES FOR RURAL/NON-URBANIZED PUBLIC TRANSPORTATION IN FORT BEND COUNTY (FY 2011)			Total Project	Cost:	\$467,321	
14309	GULF COAST CENTER	5311	\$140,420	\$56,976	\$113,683	\$311,079	
	GALVESTON/BRAZORIA COUNTIES	YOE Cost:	\$140,420	\$56,976	\$113,683	\$311,079	
10/1/2010	ADMINISTRATIVE EXPENDITURES FOR RURAL/NON-URBANIZED PUBLIC TRANSPORTATION IN BRAZORIA & GALVESTON COUNTIES (FY 2011)	102 0031.	ψ170,72 <b>0</b>	Total Project		\$311,079	

# HOUSTON-GALVESTON MPO 2011-2014 TRANSPORTATION IMPROVEMENT PROGRAM FY 2011 TRANSIT PROJECT LISTING

#### **FUNDING CATEGORY: 5311**

#### RURAL

MPO ID CSJ NUMBER	SPONSOR LOCATION	Year of Expenditure (YOE) Project Cost Information:					
LET DATE	PROJECT NAME	Fund Cat	Federal	State	Local	Total	
14308	GULF COAST CENTER	5311	\$34,000	\$34,707	\$50,000	\$118,707	
9/1/2010	GALVESTON/BRAZORIA COUNTIES CAPITAL EXPENDITURES FOR RURAL/NON-	YOE Cost:	\$34,000	\$34,707	\$50,000	\$118,707	
S. 11.20.10	URBANIZED PUBLIC TRANSPORTATION IN GALVESTON/BRAZORIA COUNTIES (FY 2011)			Total Project	Cost:	\$118,707	
14310	GULF COAST CENTER	5311	\$103,360	\$165,803	\$64,044	\$333,207	
10/1/2010	GALVESTON/BRAZORIA COUNTIES OPERATING EXPENDITURES FOR	YOE Cost:	\$103,360	\$165,803	\$64,044	\$333,207	
10/1/2010	RURAL/NON-URBANIZED PUBLIC TRANSPORTATION IN GALVESTON/BRAZORIA COUNTIES (FY 2011)			Total Project	Cost:	\$333,207	
14783	THE DISTRICT (BRAZOS TRANSIT DISTRICT)	5311	\$45,452	\$11,362		\$56,814	
10/1/2010	MONTOGMERY COUNTY  Admin expenditures for public transportation in	YOE Cost:	\$45,452	\$11,362		\$56,814	
10/1/2010	Mongtomery County (FY 2011)			Total Project	Cost:	\$56,814	
14787	THE DISTRICT (BRAZOS TRANSIT DISTRICT) MONTOGMERY COUNTY	5311	\$162,716	\$162,716		\$325,432	
10/1/2010	OPERATING EXPENDITURES FOR PUBLIC	YOE Cost:	\$162,716	\$162,716		\$325,432	
13/1/2010	TRANSPORTATION IN MONGTOMERY COUNTY (FY 2011)			Total Project	Cost:	\$325,433	

# **FUNDING CATEGORY: 5316**

# **HOUSTON UZA**

MPO ID CSJ NUMBER	SPONSOR LOCATION	Year of Expenditure (YOE) Project Cost Information:					
LET DATE	PROJECT NAME	Fund Cat	Federal	State	Local	Total	
14475	UNSPONSORED (TBD)	5316	\$1,165,738		\$291,435	\$1,457,173	
	HOUSTON-GALVESTON TRANSPORTATION				0004.405		
8/1/2009	JOB ACCESS AND REVERSE COMMUTE	YOE Cost:	\$1,165,738		\$291,435	\$1,457,173	
	(JARC) FY 2009			Total Project	Cost:	\$1,457,173	
14476	UNSPONSORED (TBD)	5316	\$2.983.501		\$745.875	\$3,729,376	
	HOUSTON-GALVESTON TRANSPORTATION						
10/1/2010	JOB ACCESS AND REVERSE COMMUTE	YOE Cost:	\$2,983,501		\$745,875	\$3,729,376	
10/1/2010	(JARC) FY 2010			Total Project	Cost:	\$3,729,376	
14477	UNSPONSORED (TBD)	5316	\$2,983,501		\$745,875	\$3,729,376	
10/1/2010	HOUSTON-GALVESTON TRANSPORTATION JOB ACCESS AND REVERSE COMMUTE	YOE Cost:	\$2,983,501		\$745,875	\$3,729,376	
10/1/2010	(JARC) FY 2011			Total Project	Cost:	\$3,729,376	

#### **FUNDING CATEGORY: 5317**

# **HOUSTON UZA**

MPO ID CSJ NUMBER	SPONSOR LOCATION	Year of Expenditure (YOE) Project Cost Information:					
LET DATE	PROJECT NAME	Fund Cat	Federal	State	Local	Total	
14478	UNSPONSORED (TBD) HOUSTON-GALVESTON TRANSPORTATION	5317	\$596,583		\$149,146	\$745,729	
9/1/2010	NEW FREEDOM PROGRAM (FY 2008)	YOE Cost:	\$596,583		\$149,146	\$745,729	
	, ,			Total Project	Cost:	\$745,729	
14479	UNSPONSORED (TBD) HOUSTON-GALVESTON TRANSPORTATION	5317	\$1,317,996		\$329,499	\$1,647,495	
9/1/2010	NEW FREEDOM PROGRAM FY 2009	YOE Cost:	\$1,317,996		\$329,499	\$1,647,495	
0/1/2010	NEW PREEDOM PROGRAM 1 2000			Total Project	Cost:	\$1,647,495	

# HOUSTON-GALVESTON MPO 2011-2014 TRANSPORTATION IMPROVEMENT PROGRAM FY 2011 TRANSIT PROJECT LISTING

# **FUNDING CATEGORY: 5317**

# **HOUSTON UZA**

MPO ID CSJ NUMBER	SPONSOR R LOCATION	Year of Expenditure (YOE) Project Cost Information:					
LET DATE	PROJECT NAME	Fund Cat	Federal	State	Local	Total	
14480	UNSPONSORED (TBD) HOUSTON-GALVESTON TRANSPORTATION	5317	\$1,317,996		\$329,499	\$1,647,495	
10/1/2010	NEW FREEDOM PROGRAM FY 2010	YOE Cost:	\$1,317,996		\$329,499	\$1,647,495	
				Total Project	Cost:	\$1,647,495	
14481	UNSPONSORED (TBD) HOUSTON-GALVESTON TRANSPORTATION	5317	\$1,317,996		\$329,499	\$1,647,495	
10/1/2010	NEW FREEDOM PROGRAM FY 2011	YOE Cost:	\$1,317,996		\$329,499	\$1,647,495	
				Total Project	Cost:	\$1,647,495	

#### **FUNDING CATEGORY: LOCAL TRANSIT**

MPO ID CSJ NUMBER	SPONSOR LOCATION	Year of Expendit	ure (YOE) Projec	t Cost Informat	ion:	
LET DATE	PROJECT NAME	Fund Cat	Federal	State	Local	Total
11704	DOWNTOWN MANAGEMENT DISTRICT	LOCAL			\$25,000,000	\$25,000,000
1/1/2008	UNION PACIFIC PASSENGER LINE ENGINEERING OF NEW ALIGNMENT AND	YOE Cost:			\$25,000,000	\$25,000,000
17172000	CONSTRUCTION OF NEW ALIGNMENT AND CONSTRUCTION OF NEW TRACK PARALLEL TO EXISTING UP TRUNK LINE AT HARDY YARD TRANSFER EXISTING ROW TO HCFCD AND CITY FOR RUNNELS STREET EXT			Total Projec	ct Cost:	\$25,000,000
14455	METRO	LOCAL	<b></b>		\$20,000,000	\$20,000,000
10/1/2010	METRO SERVICE AREA ALLOWANCE FOR CAPITAL	YOE Cost:			\$20,000,000	\$20,000,000
10/1/2010	CONTINGENCIES (FY 2011)			Total Projec	ct Cost:	\$20,000,000
14352	METRO	LOCAL			\$5,000,000	\$5,000,000
10/1/2010	METRO SERVICE AREA BUS IMPROVEMENT CAMPAIGNS (FY 2011)	YOE Cost:			\$5,000,000	\$5,000,000
10/1/2010	0/1/2010 BOS IMPROVEMENT CAMPAIGNS (FT 2011)			Total Project Cost:		\$5,000,000
14847	METRO	LOCAL			\$500,000	\$500,000
10/1/2010	METRO SERVICE AREA BUS PADS / BUS LANE PROGRAM (FY 2011)	YOE Cost:			\$500,000	\$500,000
10/1/2010	BOST ADST BOS EARL I ROCKAW (I I 2011)			Total Project	ct Cost:	\$500,000
14903	METRO METRO SERVICE AREA	LOCAL			\$300,000	\$300,000
10/1/2010	CURB CUTS / INTERSECTION	YOE Cost:			\$300,000	\$300,000
	IMPROVEMENTS (FY 2011)			Total Projec	ct Cost:	\$300,000
11435	METRO	LOCAL			\$750,000	\$750,000
10/1/2010	METRO SERVICE AREA CURB/INTERSECTION IMPROVEMENTS (FY	YOE Cost:			\$750,000	\$750,000
10/1/2010	2011)			Total Projec	ct Cost:	\$750,000
14437	METRO	LOCAL			\$200,000	\$200,000
10/1/2010	METRO SERVICE AREA FURNITURE & EQUIPMENT (FY 2011)	YOE Cost:			\$200,000	\$200,000
10/1/2010	TORNITORE & EQUIPMENT (LT 2011)			Total Projec	ct Cost:	\$200,000
14434	METRO METRO SERVICE AREA	LOCAL			\$3,000,000	\$3,000,000
10/1/2010	FUTURE PROJECTS (FACILITY UPGRADES)	YOE Cost:			\$3,000,000	\$3,000,000
	(FY 2011)			Total Projec	ct Cost:	\$3,000,000

# HOUSTON-GALVESTON MPO 2011-2014 TRANSPORTATION IMPROVEMENT PROGRAM FY 2011 TRANSIT PROJECT LISTING

# **FUNDING CATEGORY: LOCAL TRANSIT**

# **HOUSTON UZA**

MPO ID CSJ NUMBER	SPONSOR LOCATION	Year of Expenditure (YOE) Project Cost Information:					
LET DATE	PROJECT NAME	Fund Cat	Federal	State	Local	Total	
14913	METRO	LOCAL			\$30,000,000	\$30,000,000	
40/4/0040	METRO SERVICE AREA	YOE Cost:			\$30,000,000	\$30,000,000	
10/1/2010	INFORMATION TECHNOLOGY SYSTEMS (FY 2011)			Total Proje		\$30,000,000	
14451	METRO	LOCAL			\$1,503,000	\$1,503,000	
10/1/2010	METRO SERVICE AREA ISD DEVELOPMENT PROJECTS (FY 2011)	YOE Cost:			\$1,503,000	\$1,503,000	
10/1/2010	TOD DEVELOT MENT I ROBEOTO (TT 2011)			Total Proje	ct Cost:	\$1,503,000	
14431	METRO	LOCAL			\$7,000,000	\$7,000,000	
10/1/2010	METRO SERVICE AREA MAJOR FACILITIES REHABILITATION	YOE Cost:			\$7,000,000	\$7,000,000	
10/1/2010	INITIATIVE (FY 2011)			Total Proje	ct Cost:	\$7,000,000	
14365	METRO	LOCAL			\$100,000,000	\$100,000,000	
10/1/2010	EAST END CORRIDOR METRO SOLUTIONS EAST END CORRIDOR	YOE Cost:			\$100,000,000	\$100,000,000	
10/1/2010	(FY 2011)			Total Proje	ct Cost:	\$100,000,000	
14428	METRO	LOCAL			\$25,000,000	\$25,000,000	
10/1/2010	UPTOWN CORRIDOR	YOE Cost:			\$25,000,000	\$25,000,000	
10/1/2010	10/1/2010 METRO SOLUTIONS UPTOWN CORRIDOR (FY 2011)			Total Proje	ct Cost:	\$25,000,000	
14404	METRO	LOCAL			\$583,000	\$583,000	
10/1/2010	METRO SERVICE AREA MISCELLANEOUS CORRIDOR PLANNING (FY	YOE Cost:			\$583,000	\$583,000	
10/1/2010	2011)			Total Proje	ct Cost:	\$583,000	
14929	METRO	LOCAL			\$3,000,000	\$3,000,000	
10/1/2010	METRO SERVICE AREA RAIL SYSTEM UPGRADES (FY 2011)	YOE Cost:			\$3,000,000	\$3,000,000	
10/1/2010	TAIL STOTEM OF GIADLS (FT 2011)			Total Proje	ct Cost:	\$3,000,000	
14933	METRO	LOCAL			\$2,006,000	\$2,006,000	
10/1/2010	METRO SERVICE AREA SUPPORT VEHICLES (FY 2011)	YOE Cost:			\$2,006,000	\$2,006,000	
10/1/2010	SOFFORT VEHICLES (FT 2011)			Total Proje	ct Cost:	\$2,006,000	
14447	METRO	LOCAL			\$150,000	\$150,000	
10/1/2010	METRO SERVICE AREA	YOE Cost:			\$150,000	\$150,000	
10/1/2010	SYSTEM ACCESSIBILITY (FY 2011)			Total Proje	ct Cost:	\$150,000	
14423	METRO METRO SERVICE AREA	LOCAL			\$2,000,000	\$2,000,000	
10/1/2010	TOOLS & EQUIPMENT (FY 2011)	YOE Cost:			\$2,000,000	\$2,000,000	
15/1/2010	. 3023 & E&OII MEITT (1 1 2011)			Total Proje	ct Cost:	\$2,000,000	

# HOUSTON-GALVESTON MPO 2011-2014 TRANSPORTATION IMPROVEMENT PROGRAM FY 2012 TRANSIT PROJECT LISTING

#### **FUNDING CATEGORY: 5307**

$\alpha$	11	IEC.		I UZ	Λ
UA	1 <i>L</i> 1	$v = \infty$	I UN	UZ	-

Note   Name	GALVEST								
14828	MPO ID CSJ NUMBER	SPONSOR LOCATION	Year of Expenditure (YOE) Project Cost Information:						
CITY OF GALVESTON   TOTAL PROPIDITIONS FOR PUBLIC TRANSPORTATION FOR CITY OF GALVESTON   TOTAL Project Cost:   \$300,000			Fund Cat	Federal	State	Local	Total		
1011/2011   CAPITAL EXPENDITURES FOR PUBLIC GRAVESTON (FY 2012)   14831   ISLAND TRANSFORT ATION FOR CITY OF GALVESTON (FY 2012)   15307   \$1,162,551   \$458,596   \$703,955   \$2,235,102   1001/2011   OPERATINS EXPENDITURES FOR PUBLIC TRANSPORTATION FOR CITY OF GALVESTON (FY 2012)   16307   \$1,162,551   \$458,596   \$703,955   \$2,235,102   16308   1	14828		5307	\$240,000		\$60,000	\$300,000		
OTTY OF GALVESTON   S.2.35.102   S.2.35.10	10/1/2011	CAPITAL EXPENDITURES FOR PUBLIC TRANSPORTATION FOR CITY OF	YOE Cost:	\$240,000	 Total Projec	* ,			
1011/2011   OPERATING EXPENDITURES FOR PUBLIC TRANSPORTATION FOR CITY OF GALVESTON (FY 2012)   14834   ISLAND TRANSITI CATTON FOR CITY OF GALVESTON (FY 2012)   5307   \$232,000   \$58,000   \$290,000	14831		5307	\$1,162,551	\$458,596	\$703,955	\$2,325,102		
CITY OF GALVESTON   PLANNING EXPENDITURES FOR PUBLIC TRANSPORTATION FOR CITY OF GALVESTON (FY 2012)   TOTAL Project Cost: \$230,000   \$290,000	10/1/2011	OPERATING EXPENDITURES FOR PUBLIC TRANSPORTATION FOR CITY OF	YOE Cost:	\$1,162,551					
101/2011	14834		5307	\$232,000		\$58,000	\$290,000		
MPO ID CS NUMBR   NO NUMBRIT   NU	10/1/2011	PLANNING EXPENDITURES FOR PUBLIC	YOE Cost:	\$232,000					
NOTICE   NUMBER   LOCATION   PROJECT NAME   Fund Cat   Federal   State   Local   Total					Total Frojec	i Cost.	<b>\$290,000</b>		
CSJ NUMBER LOCATION         Vear of Expenditure (YOE) Project Cost Information - PROJECT NAME         Fund Cat         Federal         State         Local         Total           14809         FORT BEND COUNTY FORT BEND COUNTY FORT BEND COUNTY FORT BEND COUNTY TOTAL EXPENDITURES FOR PUBLIC TRANSPORTATION FOR FORT BEND COUNTY METRO TRANSFER (FY 2012)         YOE Cost:         \$1,027,459									
14809	CSJ NUMBER	LOCATION					Total		
FORT BEND COUNTY					State				
Total Project Cost:   \$1,284,324	14000								
FORT BEND COUNTY	10/1/2011	TRANSPORTATION FOR FORT BEND	YOE Cost:	\$1,027,459	Total Projec				
10/1/2011   OPERATING EXPENDITURES FOR PUBLIC TRANSPORTATION FOR FORT BEND COUNTY (FY 2012)   Total Project Cost: \$2,299,538	14812		5307	\$1,149,769		\$1,149,769	\$2,299,538		
TRANSPORTATION FOR FORT BEND COUNTY (FY 2012)   5307   \$700,000   \$175,000   \$875,000	10/1/2011		YOE Cost:	\$1,149,769		\$1,149,769	\$2,299,538		
FORT BEND COUNTY PLANNING EXPENDITURES FOR PUBLIC TRANSPORTATION FOR FORT BEND COUNTY METRO TRANSFER (FY 2012)  14818 HARRIS COUNTY HARRIS COUNTY 10/1/2011 CAPITALION FOR HARRIS COUNTY METRO SERVICE AREA 10/1/2011 ADA PARATRANSIT EXPENSE (FY 2012)  14838 METRO MET	10/1/2011	TRANSPORTATION FOR FORT BEND			Total Projec	t Cost:	\$2,299,538		
10/1/2011   PLANNING EXPENDITURES FOR PUBLIC TRANSPORTATION FOR FORT BEND COUNTY METRO TRANSFER (FY 2012)   Total Project Cost: \$875,000   \$8	14815		5307	\$700,000		\$175,000	\$875,000		
TRANSPORTATION FOR FORT BEND COUNTY METRO TRANSFER (FY 2012)  14818	10/1/2011		YOE Cost:	\$700,000		\$175,000	\$875,000		
HARRIS COUNTY HARRIS COUNTY CAPITAL, OPERATING & PLANNING EXPENDITURES FOR PUBLIC TRANSPORTATION FOR HARRIS COUNTY METRO TRANSFER (FY 2012)  11437 METRO METRO SERVICE AREA 10/1/2011 ADA BUS STOP ACCESSIBILITY (FY 2012)  14838 METRO METRO SERVICE AREA 10/1/2011 ADA PARATRANSIT EXPENSE (FY 2012)  14895 METRO METR	10/1/2011	TRANSPORTATION FOR FORT BEND			Total Projec	t Cost:	\$875,000		
10/1/2011   CAPITAL, OPERATING & PLANNING EXPENDITURES FOR PUBLIC TRANSPORTATION FOR HARRIS COUNTY METRO TRANSFER (FY 2012)	14818								
EXPENDITURES FOR PUBLIC TRANSPORTATION FOR HARRIS COUNTY METRO TRANSFER (FY 2012)  11437 METRO METRO SERVICE AREA  10/1/2011 ADA BUS STOP ACCESSIBILITY (FY 2012)  14838 METRO METRO SERVICE AREA  10/1/2011 ADA PARATRANSIT EXPENSE (FY 2012)  14895 METRO METRO SERVICE AREA  10/1/2011 CAPITALIZED PREVENTATIVE  Total Project Cost: \$6,823,124  \$6,823,124  \$6,823,124  \$6,823,124  \$1,250,000  \$1,250,000  \$1,250,000  \$1,250,000  \$1,250,000  Total Project Cost: \$1,250,000  \$1,250,000  \$1,250,000  \$1,250,000  Total Project Cost: \$1,250,000  \$1,250,000	10/1/2011		YOE Cost:	\$4,553,854		\$2,269,270	\$6,823,124		
METRO SERVICE AREA ADA BUS STOP ACCESSIBILITY (FY 2012)  14838 METRO METRO SERVICE AREA 10/1/2011 ADA PARATRANSIT EXPENSE (FY 2012)  14895 METRO METRO SERVICE AREA 10/1/2011 CAPITALIZED PREVENTATIVE  10/1/2011 CAPITALIZED PREVENTATIVE  10/1/2011 STORY ST. 100.000 ST. 250,000 ST. 25	10/1/2011	EXPENDITURES FOR PUBLIC TRANSPORTATION FOR HARRIS COUNTY			Total Projec	t Cost:	\$6,823,124		
10/1/2011   ADA BUS STOP ACCESSIBILITY (FY 2012)   YOE Cost:	11437		5307		<b></b>	\$1,250,000	\$1,250,000		
Total Project Cost: \$1,250,000           Total Project Cost: \$1,250,000           14838         METRO METRO SERVICE AREA         5307         \$7,160,000          \$1,790,000         \$8,950,000           10/1/2011         ADA PARATRANSIT EXPENSE (FY 2012)         YOE Cost: \$7,160,000          \$1,790,000         \$8,950,000           14895         METRO METRO METRO SERVICE AREA         5307         \$24,000,000          \$6,000,000         \$30,000,000           10/1/2011         CAPITALIZED PREVENTATIVE         YOE Cost: \$24,000,000          \$6,000,000         \$30,000,000	10/1/2011		YOE Cost:			\$1,250,000	\$1,250,000		
METRO SERVICE AREA  10/1/2011 ADA PARATRANSIT EXPENSE (FY 2012)  Total Project Cost: \$8,950,000  WETRO SERVICE AREA  10/1/2011 CAPITALIZED PREVENTATIVE  S1,790,000 S8,950,000  Total Project Cost: \$8,950,000  **S,950,000 S8,950,000  **Total Project Cost: \$8,950,000  **Total Project Cost: \$8,950,000  **Total Project Cost: \$8,950,000  **S,950,000 S8,950,000  **Total Project Cost: \$8,950,000  **Total Project Cost: \$1,790,000  **Total Project Co	10/1/2011	ADA BUS STOF ACCESSIBILITY (FT 2012)			Total Projec	t Cost:	\$1,250,000		
10/1/2011         ADA PARATRANSIT EXPENSE (FY 2012)         YOE Cost: \$7,160,000	14838		5307	\$7,160,000		\$1,790,000	\$8,950,000		
14895         METRO METRO SERVICE AREA         5307         \$24,000,000          \$6,000,000         \$30,000,000           10/1/2011         CAPITALIZED PREVENTATIVE         YOE Cost:         \$24,000,000          \$6,000,000         \$30,000,000	10/1/2011		YOE Cost:	\$7,160,000	 Total Project				
METRO SERVICE AREA  10/1/2011 CAPITALIZED PREVENTATIVE  YOE Cost: \$24,000,000 \$6,000,000 \$30,000,000	14895	METRO	5307	\$24.000 000					
10/1/2011 CAPITALIZED PREVENTATIVE									
	10/1/2011		102 0031.	Ψ2π,000,000	Total Project				

# HOUSTON-GALVESTON MPO 2011-2014 TRANSPORTATION IMPROVEMENT PROGRAM FY 2012 TRANSIT PROJECT LISTING

# **FUNDING CATEGORY: 5307**

ப	$\mathbf{a}$	IIC	TC	M	"	ZA
П	U	υJ	<i>1</i> L	/IV	u	ZA

MPO ID CSJ NUMBER	SPONSOR LOCATION	Year of Expend	diture (YOE) Projec	ct Cost Informat	ion:	
LET DATE	PROJECT NAME	Fund Cat	Federal	State	Local	Total
14926	METRO	5307	\$704,000		\$176,000	\$880,000
	METRO SERVICE AREA	YOE Cost:	\$704,000		\$176,000	\$880,000
10/1/2011	PASSENGER SHELTERS & LIGHTING (FY 2012)	102 0031.	Ψ104,000	Total Project		\$880,000
11427	METRO	5307	\$28,000,000		\$7,000,000	\$35,000,000
	METRO SERVICE AREA	YOE Cost:	\$28,000,000		\$7,000,000	\$35,000,000
10/1/2011	REPLACEMENT BUSES (FY 2012)		Ψ20,000,000	Total Projec		\$100,000,000
LAKE JAC	KSON/ANGLETON UZA					
MPO ID CSJ NUMBER LET DATE	SPONSOR LOCATION PROJECT NAME		diture (YOE) Projec			Tatal
14765	GULF COAST CENTER	Fund Cat	Federal	State	Local	Total
14705	LAKE JACKSON/ANGLETON	5307	\$60,000	\$23,140	\$1,860	\$85,000
10/1/2011	CAPITAL EXPENDITURES FOR PUBLIC	YOE Cost:	\$60,000	\$23,140	\$1,860	\$85,000
	TRANSPORTATION FOR LAKE JACKSON/ANGLETON (FY 2012)			Total Project Cost:		\$85,000
14768	GULF COAST CENTER	5307	\$835,145	\$193,061	\$642,084	\$1,670,290
	LAKE JACKSON/ANGLETON	YOE Cost:	\$835,145	\$193,061	\$642.084	\$1,670,290
10/1/2011	OPERATING EXPENDITURES FOR PUBLIC TRANSPORTATION FOR LAKE JACKSON/ANGLETON (FY 2012)	TOE COSt.	φ030,140	\$193,061 \$642,084  Total Project Cost:		\$1,670,290
14771	GULF COAST CENTER	5307	\$150,000	\$31,300	\$6,200	\$187,500
	LAKE JACKSON/ANGLETON	YOE Cost:	\$150,000	\$31,300	\$6,200	\$187,500
10/1/2011	PLANNING EXPENDITURES FOR PUBLIC TRANSPORTATION FOR LAKE JACKSON/ANGLETON (FY 2012)	102 0031.	Ψ100,000	Total Projec		\$187,500
TEXAS CIT	TY/LAMARQUE UZA					
MPO ID CSJ NUMBER		Year of Expend	diture (YOE) Projec	ct Cost Informat	ion:	
LET DATE	PROJECT NAME	Fund Cat	Federal	State	Local	Total
14774	GULF COAST CENTER	5307	\$75,000	\$6,140	\$12,610	\$93,750
10/1/0011	TEXAS CITY/LA MARQUE	YOE Cost:	\$75,000	\$6,140	\$12,610	\$93,750
10/1/2011	CAPITAL EXPENDITURES FOR CAPITAL COST OF CONTRACTING IN TEXAS CITY/LA MARQUE (FY 2012)		V 1)111	Total Projec		\$93,750
14777	GULF COAST CENTER	5307	\$1,036,979	\$224,550	\$812,429	\$2,073,958
	TEXAS CITY/LA MARQUE	YOE Cost:	\$1,036,979			\$2,073,958
10/1/2011	OPERATING EXPENDITURES FOR PUBLIC TRANSPORTATION IN TEXAS CITY/LA MARQUE (FY 2012)	TOE COSt.	φ1,030,9 <i>1</i> 9	\$224,550 \$812,429  Total Project Cost:		\$2,073,958
14780	GULF COAST CENTER	5307	\$100,000	\$20,600	\$4,400	\$125,000
40/4/2044	TEXAS CITY/LA MARQUE	YOE Cost:	\$100,000	\$20,600	\$4,400	\$125,000
10/1/2011	PLANNING EXPENDITURES FOR PUBLIC TRANSPORTATION IN TEXAS CITY/LA MARQUE (FY 2012)		, 3-,	Total Projec	· ,	\$125,000

# HOUSTON-GALVESTON MPO 2011-2014 TRANSPORTATION IMPROVEMENT PROGRAM FY 2012 TRANSIT PROJECT LISTING

#### **FUNDING CATEGORY: 5307**

# THE WOODLANDS UZA

MPO ID CSJ NUMBER	SPONSOR LOCATION	Year of Expenditure (YOE) Project Cost Information:					
LET DATE	PROJECT NAME	Fund Cat	Federal	State	Local	Total	
14791	THE DISTRICT (BRAZOS TRANSIT DISTRICT) THE WOODLANDS	5307	\$1,709,772	\$317,689	\$1,362,083	\$3,389,544	
10/1/2011	OPERATING EXPENDITURES FOR PUBLIC TRANSPORTATION IN THE WOODLANDS (FY 2012)	YOE Cost:	\$1,709,772	\$317,689	\$1,362,083	\$3,389,544	
10/1/2011				Total Projec	ct Cost:	\$3,419,544	
14794	THE DISTRICT (BRAZOS TRANSIT DISTRICT) THE WOODLANDS	5307		\$70,000		\$70,000	
10/1/2011	PLANNING EXPENDITURES FOR PUBLIC TRANSPORTATION IN THE WOODLANDS (FY 2012)	YOE Cost:		\$70,000		\$70,000	
10, 1, 2011				Total Projec	ct Cost:	\$70,000	

# **FUNDING CATEGORY: 5309**

MPO ID CSJ NUMBER	SPONSOR LOCATION	Year of Expenditure (YOE) Project Cost Information:					
LET DATE	PROJECT NAME	Fund Cat	Federal	State	Local	Total	
14898	METRO	5309				\$9,800,000	
	CLEAR LAKE PARK AND RIDE	YOE Cost:	\$7,840,000		\$1,960,000	\$9,800,000	
10/1/2011	CLEAR LAKE PARK AND RIDE (FY 2012)	102 0001.	ψ1,040,000	Total Proje		\$9,800,000	
14904	METRO	5309	\$12,000,000		\$3,000,000	\$15,000,000	
	METRO SERVICE AREA	YOE Cost:	\$12,000,000		\$3,000,000		
10/1/2011	FIXED GUIDEWAY MODERNIZATION (FY 2012)	TOE Cost:	\$12,000,000	Total Proje	. , ,	\$15,000,000 <b>\$15,000,000</b>	
11485	METRO	5309	\$3,800,000		\$950,000	\$4,750,000	
40/4/0044	METRO SERVICE AREA	YOE Cost:	\$3,800,000		\$950,000	\$4,750,000	
10/1/2011 FUTURE SIGNATURE BUS SERVICE ROUTES (FY 2012)				Total Project Cost:		\$4,750,000	
11446	METRO	5309	\$8,000,000		\$2,000,000	\$10,000,000	
10/1/2011	GRAND PARKWAY P&R GRAND PARKWAY P&R	YOE Cost:	\$8,000,000		\$2,000,000	\$10,000,000	
10/1/2011	GRAND PARKWAT PAR			Total Project Cost:		\$10,000,000	
11471	METRO UNIVERSITY CORRIDOR	5309	\$100,000,000		\$200,000,000	\$300,000,000	
10/1/2011	METRO SOLUTIONS - UNIVERSITY	YOE Cost:	\$100,000,000		\$200,000,000	\$300,000,000	
10/1/2011	CORRIDOR			Total Project Cost:		\$300,000,000	
11461	METRO	5309	\$100,000,000		\$68,001,778	\$168,001,778	
10/1/2011	NORTH CORRIDOR	YOE Cost:	\$100,000,000		\$68,001,778	\$168,001,778	
10/1/2011	METRO SOLUTIONS NORTH CORRIDOR			Total Proje	ct Cost:	\$168,001,778	
11463	METRO	5309	\$100,000,000		\$82,870,889	\$182,870,889	
10/1/2011	SOUTHEAST CORRIDOR SOUTHEAST CORRIDOR	YOE Cost:	\$100,000,000		\$82,870,889	\$182,870,889	
10/1/2011	300THEAST CORRIDOR			Total Proje	ct Cost:	\$182,870,889	

# HOUSTON-GALVESTON MPO 2011-2014 TRANSPORTATION IMPROVEMENT PROGRAM FY 2012 TRANSIT PROJECT LISTING

# **FUNDING CATEGORY: 5310**

# **REGIONWIDE**

MPO ID CSJ NUMBER	SPONSOR LOCATION	Year of Expenditure (YOE) Project Cost Information:					
LET DATE	PROJECT NAME	Fund Cat	Federal	State	Local	Total	
15217	UNSPONSORED (TBD) HOUSTON-GALVESTON TRANSPORTATION	5310	\$1,296,823			\$1,296,823	
10/1/2011	CAPITAL PROJECTS FOR THE ELDERLY	YOE Cost:	\$1,296,823			\$1,296,823	
10/1/2011	AND DISABLED PROGRAM (FY 2012)			Total Project C	ost:	\$1,296,823	

# **FUNDING CATEGORY: 5311**

# RURAL

MPO ID CSJ NUMBER	SPONSOR LOCATION	Year of Expenditure (YOE) Project Cost Information:					
LET DATE	PROJECT NAME	Fund Cat	Federal	State	Local	Total	
14797	COLORADO VALLEY TRANSIT	5311	\$105,379	\$99,346	\$99,392	\$304,117	
	WALLER COUNTY	YOE Cost:	\$105,379	\$99,346	\$99,392	\$304,117	
10/1/2011	OPERATING EXPENDITURES FOR PUBLIC TRANSPORTATION IN WALLER COUNTY (FY 2012)	TOE COSt.	Ψ100,079	Total Project		\$304,117	
14800	FORT BEND COUNTY	5311	\$95,445	\$7,712	\$99,340	\$202,497	
	FORT BEND COUNTY	YOE Cost:	\$95,445	\$7,712	\$99,340	\$202,497	
10/1/2011	ADMINISTRATIVE EXPENDITURES FOR RURAL/NON-URBANIZED PUBLIC TRANSPORTATION IN FORT BEND COUNTY (FY 2012)	TOE COST.	ψ90,440	Total Project Cost:		\$202,497	
14803	FORT BEND COUNTY	5311	\$119,870	\$37,662	\$124,763	\$282,295	
	FORT BEND COUNTY	YOE Cost:	\$119,870	\$37,662	\$124,763	\$282,295	
URBANIZED PUBLIC TRA	CAPITAL EXPENDITURES FOR RURAL/NON- URBANIZED PUBLIC TRANSPORTATION IN FORT BEND COUNTY (FY 2012)	N			Total Project Cost:		
14806	FORT BEND COUNTY	5311	\$81,242	\$57,430	\$328,649	\$467,321	
10/1/2011	FORT BEND COUNTY	YOE Cost:	\$81,242	\$57,430	\$328,649	\$467,321	
10/1/2011	0/1/2011 OPERATING EXPENDITURES FOR RURAL/NON-URBANIZED PUBLIC TRANSPORTATION IN FORT BEND COUNTY (FY 2012)			Total Project Cost:		\$467,321	
14759	GULF COAST CENTER	5311	\$140,420	\$56,976	\$113,683	\$311,079	
10/1/0011	GALVESTON/BRAZORIA COUNTIES	YOE Cost:	\$140,420	\$56,976	\$113,683	\$311,079	
10/1/2011	ADMINISTRATIVE EXPENDITURES FOR RURAL/NON-URBANIZED PUBLIC TRANSPORTATION IN BRAZORIA & GALVESTON COUNTIES (FY 2012)			Total Project		\$311,079	
14756	GULF COAST CENTER	5311	\$34,000	\$34,707	\$50,000	\$118,707	
10/1/2011	GALVESTON/BRAZORIA COUNTIES	YOE Cost:	\$34,000	\$34,707	\$50,000	\$118,707	
10/1/2011	CAPITAL EXPENDITURES FOR RURAL/NON- URBANIZED PUBLIC TRANSPORTATION IN GALVESTON/BRAZORIA COUNTIES (FY 2012)	_		Total Project	Cost:	\$118,707	
14762	GULF COAST CENTER	5311	\$103,360	\$165,803	\$64,044	\$333,207	
10/1/00/1	GALVESTON/BRAZORIA COUNTIES	YOE Cost:	\$103,360	\$165,803	\$64,044	\$333,207	
10/1/2011	OPERATING EXPENDITURES FOR RURAL/NON-URBANIZED PUBLIC TRANSPORTATION IN GALVESTON/BRAZORIA COUNTIES (FY 2012)	_	7.13,000	Total Project		\$333,207	

# HOUSTON-GALVESTON MPO 2011-2014 TRANSPORTATION IMPROVEMENT PROGRAM FY 2012 TRANSIT PROJECT LISTING

#### **FUNDING CATEGORY: 5311**

# RURAL

MPO ID CSJ NUMBER	SPONSOR R LOCATION	Year of Expenditure (YOE) Project Cost Information:					
LET DATE	PROJECT NAME	Fund Cat	Federal	State	Local	Total	
14784	THE DISTRICT (BRAZOS TRANSIT DISTRICT) MONTOGMERY COUNTY	5311	\$45,452	\$11,362		\$56,814	
10/1/2011	Admin expenditures for public transportation in Mongtomery County (FY 2012)	YOE Cost:	\$45,452	\$11,362		\$56,814	
				Total Project C	\$56,814		
14788	THE DISTRICT (BRAZOS TRANSIT DISTRICT) MONTOGMERY COUNTY	5311	\$162,716	\$162,716		\$325,432	
10/1/2011	OPERATING EXPENDITURES FOR PUBLIC	YOE Cost:	\$162,716	\$162,716		\$325,432	
10/1/2011	TRANSPORTATION IN MONGTOMERY COUNTY (FY 2012)			Total Project C	cost:	\$325,433	

#### **FUNDING CATEGORY: 5316**

#### **HOUSTON UZA**

MPO ID CSJ NUMBER	SPONSOR LOCATION	Year of Expenditure (YOE) Project Cost Information:					
LET DATE	PROJECT NAME	Fund Cat	Federal	State	Local	Total	
14972	UNSPONSORED (TBD) N/A	5316	\$2,983,501		\$745,875	\$3,729,376	
10/1/2011	JOB ACCESS AND REVERSE COMMUTE	YOE Cost:	\$2,983,501		\$745,875	\$3,729,376	
10/1/2011	PROGRAM (JARC) FY 2012			Total Project	Cost:	\$3,729,376	

#### **FUNDING CATEGORY: 5317**

#### **HOUSTON UZA**

MPO ID CSJ NUMBER	SPONSOR LOCATION PROJECT NAME	Year of Expenditure (YOE) Project Cost Information:					
LET DATE		Fund Cat	Federal	State	Local	Total	
14975	UNSPONSORED (TBD) N/A	5317	\$1,317,996		\$329,499	\$1,647,495	
10/1/2011	NEW FREEDOM PROGRAM FY 2012	YOE Cost:	\$1,317,996		\$329,499	\$1,647,495	
10/1/2011	NEW TREEDOWT ROOKAWT 1 2012			Total Project	\$1,647,495		

#### **FUNDING CATEGORY: LOCAL TRANSIT**

MPO ID CSJ NUMBER	SPONSOR LOCATION	Year of Expenditure (YOE) Project Cost Information:				
LET DATE	PROJECT NAME	Fund Cat	Federal	State	Local	Total
14841	METRO	LOCAL			\$40,000,000	\$40,000,000
METRO SERVICE AREA 10/1/2011 ALLOWANCE FOR CAPITAL	YOE Cost:			\$40,000,000	\$40,000,000	
	CONTINGENCIES (FY 2012)			Total Proje	ct Cost:	\$40,000,000
15201	METRO SERVICE AREA	LOCAL			\$18,224,500	\$18,224,500
10/1/2011		YOE Cost:			\$18,224,500	\$18,224,500
10/1/2011	Boo Addolomono (FF 2012) - EOOAE			Total Proje	ct Cost:	\$18,224,500
14844	METRO	LOCAL			\$10,000,000	\$10,000,000
10/1/2011	METRO SERVICE AREA BUS IMPROVEMENT CAMPAIGNS (FY 2012)	YOE Cost:			\$10,000,000	\$10,000,000
10/1/2011	BOO IIVII NOVEIVIENT OAIVII AIGINO (1 1 2012)			Total Proje	ct Cost:	\$10,000,000
14848	METRO	LOCAL			\$500,000	\$500,000
	METRO SERVICE AREA BUS PADS / BUS LANE PROGRAM (FY 2012)	YOE Cost:			\$500,000	\$500,000
10/1/2011	BOOT ADOT BOO LANE I NOOMANI (I I 2012)			Total Proje	ct Cost:	\$500,000

# HOUSTON-GALVESTON MPO 2011-2014 TRANSPORTATION IMPROVEMENT PROGRAM FY 2012 TRANSIT PROJECT LISTING

# **FUNDING CATEGORY: LOCAL TRANSIT**

MPO ID CSJ NUMBER	SPONSOR LOCATION	Year of Expendi	ture (YOE) Projec	ct Cost Informat	tion:	
LET DATE	PROJECT NAME	Fund Cat	Federal	State	Local	Total
11722	METRO	LOCAL			\$1,000,000	\$1,000,000
10/1/2011	METRO SERVICE AREA BUS PADS/BUS LANE IMPROVEMENTS (FY	YOE Cost:			\$1,000,000	\$1,000,000
10/1/2011	2012)			Total Proje	Total Project Cost:	
14949	METRO	LOCAL			\$750,000	\$750,000
10/1/2011	METRO SERVICE AREA CURB/INTERSECTION IMPROVEMENTS (FY	YOE Cost:			\$750,000	\$750,000
10/1/2011	2012)			Total Proje	ct Cost:	\$750,000
14907	METRO	LOCAL			\$200,000	\$200,000
10/1/2011	METRO SERVICE AREA FURNITURE & EQUIPMENT (FY 2012)	YOE Cost:			\$200,000	\$200,000
10/1/2011	FORNITORE & EQUIPMENT (FT 2012)			Total Proje	ct Cost:	\$200,000
14910	METRO	LOCAL			\$3,000,000	\$3,000,000
10/1/2011	METRO SERVICE AREA FUTURE PROJECTS (FACILITY UPGRADES)	YOE Cost:			\$3,000,000	\$3,000,000
10/1/2011	(FY 2012)			Total Proje	ct Cost:	\$3,000,000
11482	METRO	LOCAL			\$1,000,000	\$1,000,000
10/1/2011	NORTHWEST TRANSIT CENTER IH-610/NORTHWEST TRANSIT CENTER	YOE Cost:			\$1,000,000	\$1,000,000
10/1/2011	RAMP PROVISIONS			Total Project Cost:		\$1,000,000
14914	METRO	LOCAL			\$30,000,000	\$30,000,000
10/1/2011	METRO SERVICE AREA	YOE Cost:			\$30,000,000	\$30,000,000
10/1/2011	1/2011 INFORMATION TECHNOLOGY SYSTEMS (FY 2012)			Total Proje	ct Cost:	\$30,000,000
14917	METRO	LOCAL			\$1,500,000	\$1,500,000
40/4/2044	METRO SERVICE AREA	YOE Cost:			\$1,500,000	\$1,500,000
10/1/2011	ISD DEVELOPMENT PROJECTS (FY 2012)	-		Total Proje	ct Cost:	\$1,500,000
14920	METRO METRO SERVICE AREA	LOCAL			\$7,000,000	\$7,000,000
10/1/2011	MAJOR FACILITIES REHABILITATION	YOE Cost:			\$7,000,000	\$7,000,000
	INITIATIVE (FY 2012)			Total Proje	ct Cost:	\$7,000,000
11462	METRO	LOCAL			\$100,000,000	
10/1/2011	EAST END CORRIDOR METRO SOLUTIONS EAST END CORRIDOR	YOE Cost:			\$100,000,000	\$100,000,000
10/1/2011	(FY 2012)			Total Proje	ct Cost:	\$100,000,000
11472	METRO	LOCAL			\$200,000,000	\$200,000,000
10/1/2011	UPTOWN CORRIDOR	YOE Cost:			\$200,000,000	\$200,000,000
10/1/2011	METRO SOLUTIONS UPTOWN CORRIDOR (FY 2012)			Total Proje	ct Cost:	\$200,000,000
14959	METRO	LOCAL			\$600,000	\$600,000
10/1/0011	METRO SERVICE AREA	YOE Cost:			\$600,000	\$600,000
10/1/2011	MISCELLANEOUS CORRIDOR PLANNING (FY 2012)			Total Proje		\$600,000
11796	METRO	LOCAL			\$1,250,000	\$1,250,000
40/4/0044	METRO SERVICE AREA	YOE Cost:			\$1,250,000	\$1,250,000
10/1/2011	PARK AND RIDE MODIFICATIONS (FY 2012)			Total Proje		\$1,250,000

# HOUSTON-GALVESTON MPO 2011-2014 TRANSPORTATION IMPROVEMENT PROGRAM FY 2012 TRANSIT PROJECT LISTING

# **FUNDING CATEGORY: LOCAL TRANSIT**

MPO ID CSJ NUMBER	SPONSOR LOCATION	Year of Expendi	ture (YOE) Projec	t Cost Informati	on:					
LET DATE	PROJECT NAME	Fund Cat	Federal	State	Local	Total				
14930	METRO	LOCAL		<b></b>	\$3,000,000	\$3,000,000				
10/1/2011	METRO SERVICE AREA 0/1/2011 RAIL SYSTEM UPGRADES (FY 2012)	YOE Cost:			\$3,000,000	\$3,000,000				
10/1/2011 RAIL SYSTEM OPGRADES (FY 2012)			Total Project	t Cost:	\$3,000,000					
14934	METRO	LOCAL			\$2,500,000	\$2,500,000				
	METRO SERVICE AREA	YOE Cost:			\$2.500.000	\$2.500.000				
10/1/2011 SUPPORT VEHICLES (FY 2012)		102 0031.		Total Project	, ,,	\$2,500,000				
14937	METRO	LOCAL			\$150,000	\$150,000				
	METRO SERVICE AREA 10/1/2011 SYSTEM ACCESSIBILITY (FY 2012)	YOE Cost:			\$150,000	\$150,000				
10/1/2011		102 0001		Total Project Cost:		\$150,000				
11524	METRO	LOCAL			\$7,000,000	\$7,000,000				
	METRO SERVICE AREA	YOE Cost:			\$7.000.000	\$7.000.000				
10/1/2011	SYSTEM WIDE IT IMPROVEMENTS (FY 2012)	TOE COSt.		Total Project	, ,,	\$7,000,000				
14940	METRO	LOCAL			\$2,000,000	£2,000,000				
	METRO SERVICE AREA					\$2,000,000				
10/1/2011	TOOLS & EQUIPMENT (FY 2012)	YOE Cost:			\$2,000,000	\$2,000,000				
	, ,			Total Projec	t Cost:	\$2,000,000				
11432	METRO	LOCAL			\$1,800,000	\$1,800,000				
10/1/2011	METRO SERVICE AREA TRANSIT CENTER MODIFICATIONS (FY 2012)	YOE Cost:			\$1,800,000	\$1,800,000				
10/1/2011	TRANSPICENTER MODII TOATIONS (FT 2012)			Total Projec	t Cost:	\$1,800,000				

# HOUSTON-GALVESTON MPO 2011-2014 TRANSPORTATION IMPROVEMENT PROGRAM FY 2013 TRANSIT PROJECT LISTING

#### **FUNDING CATEGORY: CMAQ**

П	$\boldsymbol{\cap}$	119	T	<b>^</b>	N	11	ZΑ
П	u	UJ	3 I	u	ľ	U.	

MPO ID CSJ NUMBER	SPONSOR R LOCATION	Year of Expend	liture (YOE) Projec	ct Cost Information	on:	
LET DATE	PROJECT NAME	Fund Cat	Federal	State	Local	Total
11537	FORT BEND COUNTY	5	\$2,504,175		\$626,044	\$3,130,219
0912-34-147 9/1/2012	WESTPARK TOLLWAY P&R WESTPARK TOLLROAD PARK & RIDE	YOE Cost:	\$2,504,175		\$626,044	\$3,130,219
0, 1, 2012	WEST / INC TOLERONS I / INC G TUBE			Total Project	Cost:	\$3,130,219

#### **FUNDING CATEGORY: 5307**

# **GALVESTON UZA**

MPO ID CSJ NUMBER	SPONSOR LOCATION	Year of Expenditure (YOE) Project Cost Information:					
LET DATE	PROJECT NAME	Fund Cat	Federal	State	Local	Total	
14829	ISLAND TRANSIT	5307	\$240,000		\$60,000	\$300,000	
10/1/2012		YOE Cost:	\$240,000	 Total Project	\$60,000	\$300,000 <b>\$300,000</b>	
TRANSPORTATION FOR CITY OF GALVESTON (FY 2013)			Total Project	Cost.	<b>\$300,000</b>		
14832	ISLAND TRANSIT	5307	\$1,162,551	\$458,596	\$703,955	\$2,325,102	
10/1/2012	CITY OF GALVESTON OPERATING EXPENDITURES FOR PUBLIC	YOE Cost:	\$1,162,551	\$458,596	\$703,955	\$2,325,102	
10/1/2012	TRANSPORTATION FOR CITY OF GALVESTON (FY 2013)			Total Project	: Cost:	\$2,325,102	
14835	ISLAND TRANSIT	5307	\$232,000		\$58,000	\$290,000	
10/1/2012	CITY OF GALVESTON PLANNING EXPENDITURES FOR PUBLIC	YOE Cost:	\$232,000		\$58,000	\$290,000	
10/1/2012	TRANSPORTATION FOR CITY OF GALVESTON (FY 2013)			Total Project	Cost:	\$290,000	

# **HOUSTON UZA**

MPO ID CSJ NUMBER	SPONSOR LOCATION	Year of Expend	liture (YOE) Projec	ct Cost Informat	ion:					
LET DATE	PROJECT NAME	Fund Cat	Federal	State	Local	Total				
14810	FORT BEND COUNTY	5307	\$1,027,459		\$256,865	\$1,284,324				
	FORT BEND COUNTY  2012 CAPITAL EXPENDITURES FOR PUBLIC TRANSPORTATION FOR FORT BEND COUNTY METRO TRANSFER (FY 2013)	YOE Cost:	\$1,027,459		\$256.865	\$1,284,324				
10/1/2012		102 0031.	Ψ1,021,400	Total Projec	*,	\$1,284,324				
14813	FORT BEND COUNTY	5307	\$1,149,769		\$1,149,769	\$2,299,538				
10/1/0010	FORT BEND COUNTY  1/2012 OPERATING EXPENDITURES FOR PUBLIC TRANSPORTATION FOR FORT BEND COUNTY (FY 2013)	YOE Cost:	\$1,149,769		\$1,149,769	\$2,299,538				
10/1/2012			<b>,</b> , , , , , , , , , , , , , , , , , ,	Total Projec		\$2,299,538				
14816	FORT BEND COUNTY	5307	\$700,000		\$175,000	\$875,000				
10/1/2012	FORT BEND COUNTY PLANNING EXPENDITURES FOR PUBLIC	YOE Cost:	\$700,000		\$175,000	\$875,000				
10/1/2012	TRANSPORTATION FOR FORT BEND COUNTY METRO TRANSFER (FY 2013)			Total Projec	ct Cost:	\$875,000				
14819	HARRIS COUNTY	5307	\$5,358,781		\$2,541,493	\$7,900,274				
10/1/2012	HARRIS COUNTY CAPITAL. OPERATING & PLANNING	YOE Cost:	\$5,358,781		\$2,541,493	\$7,900,274				
10/1/2012	EXPENDITURES FOR PUBLIC TRANSPORTATION FOR HARRIS COUNTY METRO TRANSFER (FY 2013)			Total Projec	ct Cost:	\$7,900,274				

# HOUSTON-GALVESTON MPO 2011-2014 TRANSPORTATION IMPROVEMENT PROGRAM FY 2013 TRANSIT PROJECT LISTING

#### **FUNDING CATEGORY: 5307**

HC	וור	CT	OI	J I	IZA
	u			w c.	

MPO ID CSJ NUMBER	SPONSOR LOCATION	Year of Expenditure (YOE) Project Cost Information:					
LET DATE	PROJECT NAME	Fund Cat	Federal	State	Local	Total	
14839	METRO	5307	\$7,304,000		\$1,826,000	\$9,130,000	
10/1/2012	METRO SERVICE AREA ADA PARATRANSIT EXPENSE (FY 2011)	YOE Cost:	\$7,304,000		\$1,826,000	\$9,130,000	
10/1/2012 ADATANAMAMON EXIENSE (I	ABATATOTTO WOLLD ENGLY (T 2011)			Total Projec	t Cost:	\$9,130,000	
14896	METRO	5307	\$24,000,000		\$6,000,000	\$30,000,000	
10/1/2012	METRO SERVICE AREA 10/1/2012 CAPITALIZED PREVENTATIVE	YOE Cost:	\$24,000,000		\$6,000,000	\$30,000,000	
	MAINTENANCE (BUS & RAIL) (FY 2013)			Total Projec	t Cost:	\$30,000,000	
14924	METRO	5307	\$3,360,000		\$840,000	\$4,200,000	
10/1/2012	METRO SERVICE AREA METROLIFT VAN ACQUISITION (FY 2013)	YOE Cost:	\$3,360,000		\$840,000	\$4,200,000	
10/1/2012	METROEII I VAN ACQUISTITON (I I 2013)			Total Projec	t Cost:	\$7,400,000	
14927	METRO	5307	\$718,400		\$179,600	\$898,000	
10/1/2012	METRO SERVICE AREA PASSENGER SHELTERS & LIGHTING (FY	YOE Cost:	\$718,400		\$179,600	\$898,000	
10/1/2012	2013)			Total Projec	t Cost:	\$898,000	
14966	METRO	5307	\$21,500,000		\$5,375,000	\$26,875,000	
10/1/2012	VARIOUS REPLACEMENT BUSES (FY 2013)	YOE Cost:	\$21,500,000		\$5,375,000	\$26,875,000	
10/1/2012	NEFEAGLINIENT BUSES (FT 2013)			Total Projec		\$100,000,000	
LAKE JAC	CKSON/ANGLETON UZA						

MPO ID CSJ NUMBER	SPONSOR LOCATION	Year of Expenditure (YOE) Project Cost Information:						
LET DATE	PROJECT NAME	Fund Cat	Federal	State	Local	Total		
14766	GULF COAST CENTER	5307	\$60,000	\$23,140	\$1,860	\$85,000		
10/1/2012	LAKE JACKSON/ANGLETON  10/1/2012 CAPITAL EXPENDITURES FOR PUBLIC TRANSPORTATION FOR LAKE JACKSON/ANGLETON (FY 2013)	YOE Cost:	\$60,000	\$23,140	\$1,860	\$85,000		
				Total Project	t Cost:	\$85,000		
14769	GULF COAST CENTER	5307	\$835,145	\$193,061	\$642,084	\$1,670,290		
10/1/2012	LAKE JACKSON/ANGLETON OPERATING EXPENDITURES FOR PUBLIC	YOE Cost:	\$835,145	\$193,061	\$642,084	\$1,670,290		
10/1/2012	TRANSPORTATION FOR LAKE JACKSON/ANGLETON (FY 2013)			Total Project	t Cost:	\$1,670,290		
14772	GULF COAST CENTER LAKE JACKSON/ANGLETON	5307	\$150,000	\$31,300	\$6,200	\$187,500		
10/1/2012	PLANNING EXPENDITURES FOR PUBLIC	YOE Cost:	\$150,000	\$31,300	\$6,200	\$187,500		
10/1/2012	TRANSPORTATION FOR LAKE JACKSON/ANGLETON (FY 2013)			Total Project	t Cost:	\$187,500		

# TEXAS CITY/LAMARQUE UZA

MPO ID CSJ NUMBER	SPONSOR LOCATION	Year of Expenditure (YOE) Project Cost Information:					
LET DATE	PROJECT NAME	Fund Cat	Federal	State	Local	Total	
14775	GULF COAST CENTER	5307	\$75,000	\$6,140	\$12,610	\$93,750	
10/1/2012	TEXAS CITY/LA MARQUE CAPITAL EXPENDITURES FOR CAPITAL	YOE Cost:	\$75,000	\$6,140	\$12,610	\$93,750	
	COST OF CONTRACTING IN TEXAS CITY/LA MARQUE (FY 2013)			Total Project	Cost:	\$93,750	

# HOUSTON-GALVESTON MPO 2011-2014 TRANSPORTATION IMPROVEMENT PROGRAM FY 2013 TRANSIT PROJECT LISTING

# **FUNDING CATEGORY: 5307**

TFYAS	CITY/I	ΔΜΔΡ(	QUE UZA
ILAAS		AMAN	YUL ULA

MPO ID CSJ NUMBER	SPONSOR LOCATION	Year of Expenditure (YOE) Project Cost Information:					
LET DATE	PROJECT NAME	Fund Cat	Federal	State	Local	Total	
14778	GULF COAST CENTER	5307	\$1,036,979	\$224,550	\$812,429	\$2,073,958	
10/1/2012	TEXAS CITY/LA MARQUE OPERATING EXPENDITURES FOR PUBLIC	YOE Cost:	\$1,036,979	\$224,550	\$812,429	\$2,073,958	
10/1/2012	TRANSPORTATION IN TEXAS CITY/LA MARQUE (FY 2013)			Total Project	Cost:	\$2,073,958	
14781	GULF COAST CENTER	5307	\$100,000	\$20,600	\$4,400	\$125,000	
10/1/2012	TEXAS CITY/LA MARQUE PLANNING EXPENDITURES FOR PUBLIC	YOE Cost:	\$100,000	\$20,600	\$4,400	\$125,000	
10, 1, 2012	TRANSPORTATION IN TEXAS CITY/LA			Total Project	Cost:	\$125,000	

# THE WOODLANDS UZA

MPO ID CSJ NUMBER	SPONSOR LOCATION	Year of Expenditure (YOE) Project Cost Information:				
LET DATE	PROJECT NAME	Fund Cat	Federal	State	Local	Total
14792	THE DISTRICT (BRAZOS TRANSIT DISTRICT) THE WOODLANDS	5307	\$1,709,772	\$347,689	\$1,362,083	\$3,419,544
10/1/2012	OPERATING EXPENDITURES FOR PUBLIC	YOE Cost:	\$1,709,772	\$347,689	\$1,362,083	\$3,419,544
10/1/2012	TRANSPORTATION IN THE WOODLANDS (FY 2013)			Total Projec	ct Cost:	\$3,419,544
14795	THE DISTRICT (BRAZOS TRANSIT DISTRICT) THE WOODLANDS	5307		\$70,000		\$70,000
10/1/2012	PLANNING EXPENDITURES FOR PUBLIC	YOE Cost:		\$70,000		\$70,000
10/1/2012	TRANSPORTATION IN THE WOODLANDS (FY 2013)			Total Projec	ct Cost:	\$70,000

# **FUNDING CATEGORY: 5309**

# **HOUSTON UZA**

MPO ID CSJ NUMBER	SPONSOR R LOCATION	Year of Expenditure (YOE) Project Cost Information:					
LET DATE	PROJECT NAME	Fund Cat	Federal	State	Local	Total	
14899	METRO	5309	\$4,000,000		\$1,000,000	\$5,000,000	
10/1/2012	CLEAR LAKE PARK AND RIDE CLEAR LAKE PARK AND RIDE (FY 2013)	YOE Cost:	\$4,000,000		\$1,000,000	\$5,000,000	
	,			Total Project	ct Cost:	\$5,000,000	
14905	METRO	5309	\$12,000,000		\$3,000,000	\$15,000,000	
10/1/2012	METRO SERVICE AREA FIXED GUIDEWAY MODERNIZATION (FY	YOE Cost:	\$12,000,000		\$3,000,000	\$15,000,000	
10/1/2012	2013)			Total Project Cost:		\$15,000,000	
14952	METRO	5309	\$3,800,000		\$950,000	\$4,750,000	
10/1/2012	METRO SERVICE AREA FUTURE SIGNATURE BUS SERVICE	YOE Cost:	\$3,800,000		\$950,000	\$4,750,000	
10/1/2012	ROUTES (FY 2013)			Total Project Cost:		\$4,750,000	
14495	METRO	5309	\$1,478,900		\$369,725	\$1,848,625	
10/1/2012	GRAND PARKWAY TRANSIT CENTER GRAND PARKWAY TRANSIT CENTER	YOE Cost:	\$1,478,900		\$369,725	\$1,848,625	
10/1/2012	GRAND PARKWAY TRANSIT CENTER			Total Project	ct Cost:	\$1,848,625	
11451	METRO	5309	\$7,159,069		\$1,789,767	\$8,948,836	
10/1/2012	HILLCROFT TRANSIT CENTER HILLCROFT TRANSIT CENTER AND	YOE Cost:	\$7,159,069		\$1,789,767	\$8,948,836	
10/1/2012	MODIFICATIONS			Total Projec	t Cost:	\$8,948,836	

# HOUSTON-GALVESTON MPO 2011-2014 TRANSPORTATION IMPROVEMENT PROGRAM FY 2013 TRANSIT PROJECT LISTING

#### **FUNDING CATEGORY: 5309**

# **HOUSTON UZA**

MPO ID CSJ NUMBER	SPONSOR LOCATION	Year of Expen	Year of Expenditure (YOE) Project Cost Information:					
LET DATE	PROJECT NAME	Fund Cat	Federal	State	Local	Total		
14397	METRO UNIVERSITY CORRIDOR	5309	\$100,000,000		\$200,000,000	\$300,000,000		
10/1/2012	METRO SOLUTIONS - UNIVERSITY	YOE Cost:	\$100,000,000		\$200,000,000	\$300,000,000		
10/1/2012	CORRIDOR			Total Proje	Total Project Cost:			
11460	METRO	5309	\$100,000,000		\$68,001,778	\$168,001,778		
10/1/2012	NORTH CORRIDOR METRO SOLUTIONS NORTH CORRIDOR	YOE Cost:	\$100,000,000		\$68,001,778	\$168,001,778		
10/1/2012	WILLING GOLD HONG NORTH CORRIDOR			Total Project Cost:		\$168,001,778		
11515	METRO	5309	\$12,000,000		\$3,000,000	\$15,000,000		
10/1/2012	METRO SERVICE AREA SIGNATURE BUS EXPRESS SERVICE	YOE Cost:	\$12,000,000		\$3,000,000	\$15,000,000		
ROUTES: TMC TRANSIT CENTER TO MAGNOLIA TO DENVER-HARBOR	ROUTES: TMC TRANSIT CENTER TO			Total Proje	ct Cost:	\$15,000,000		
11464	METRO	5309	\$100,000,000		\$82,870,889	\$182,870,889		
10/1/2012	SOUTHEAST CORRIDOR SOUTHEAST CORRIDOR	YOE Cost:	\$100,000,000		\$82,870,889	\$182,870,889		
10/1/2012	300 HEAST CONTIDOR			Total Proje	ct Cost:	\$182,870,889		

#### **FUNDING CATEGORY: 5310**

#### **REGIONWIDE**

MPO ID CSJ NUMBER	SPONSOR R LOCATION	Year of Expenditure (YOE) Project Cost Information:					
LET DATE	PROJECT NAME	Fund Cat	Federal	State	Local	Total	
15218	UNSPONSORED (TBD) HOUSTON-GALVESTON TRANSPORTATION	5310	\$1,296,823			\$1,296,823	
	CAPITAL PROJECTS FOR THE ELDERLY	YOE Cost:	\$1,296,823			\$1,296,823	
10/1/2012	AND DISABLED PROGRAM (FY 2013)			Total Project 0	Cost:	\$1,296,823	

# **FUNDING CATEGORY: 5311**

### **FRINGE**

MPO ID CSJ NUMBER	SPONSOR LOCATION	Year of Expenditure (YOE) Project Cost Information:					
LET DATE	PROJECT NAME	Fund Cat	Federal	State	Local	Total	
14804	FORT BEND COUNTY	5311	\$119,870	\$37,662	\$124,763	\$282,295	
10/1/2012	FORT BEND COUNTY  CAPITAL EXPENDITURES FOR RURAL/NON-	YOE Cost:	\$119,870	\$37,662	\$124,763	\$282,295	
10/1/2012	URBANIZED PUBLIC TRANSPORTATION IN FORT BEND COUNTY (FY 2013)			Total Project	Cost:	\$282,295	

#### RURAL

MPO ID CSJ NUMBER	SPONSOR LOCATION	Year of Expenditure (YOE) Project Cost Information:					
LET DATE	PROJECT NAME	Fund Cat	Federal	State	Local	Total	
14798	COLORADO VALLEY TRANSIT	5311	\$105,379	\$99,346	\$99,392	\$304,117	
10/1/2012	WALLER COUNTY OPERATING EXPENDITURES FOR PUBLIC	YOE Cost:	\$105,379	\$99,346	\$99,392	\$304,117	
	TRANSPORTATION IN WALLER COUNTY (FY 2013)			Total Project	Cost:	\$304,117	

# HOUSTON-GALVESTON MPO 2011-2014 TRANSPORTATION IMPROVEMENT PROGRAM FY 2013 TRANSIT PROJECT LISTING

# **FUNDING CATEGORY: 5311**

# RURAL

MPO ID CSJ NUMBER	SPONSOR BER LOCATION Year of Expenditure (YOE) Project Cost Information:					
LET DATE	PROJECT NAME	Fund Cat	Federal	State	Local	Total
14801	FORT BEND COUNTY	5311	\$95,445	\$7,712	\$99,340	\$202,497
10/1/2012	FORT BEND COUNTY ADMINISTRATIVE EXPENDITURES FOR	YOE Cost:	\$95,445	\$7,712	\$99,340	\$202,497
10/1/2012	RURAL/NON-URBANIZED PUBLIC TRANSPORTATION IN FORT BEND COUNTY (FY 2013)			Total Project	Cost:	\$202,497
14807	FORT BEND COUNTY	5311	\$81,242	\$57,430	\$328,649	\$467,321
10/1/2012	FORT BEND COUNTY	YOE Cost:	\$81,242	\$57,430	\$328,649	\$467,321
10/1/2012	OPERATING EXPENDITURES FOR RURAL/NON-URBANIZED PUBLIC TRANSPORTATION IN FORT BEND COUNTY (FY 2013)			Total Project	Cost:	\$467,321
14760	GULF COAST CENTER	5311	\$140,420	\$56,976	\$113,683	\$311,079
10/1/0010	GALVESTON/BRAZORIA COUNTIES	YOE Cost:	\$140,420	\$56,976	\$113,683	\$311,079
10/1/2012 ADMINISTRATIVE EXPENDITURES FOR RURAL/NON-URBANIZED PUBLIC TRANSPORTATION IN BRAZORIA & GALVESTON COUNTIES (FY 2013)			Total Project	Cost:	\$311,079	
14757	GULF COAST CENTER	5311	\$34,000	\$34,707	\$50,000	\$118,707
	GALVESTON/BRAZORIA COUNTIES	YOE Cost:	\$34,000	\$34,707	\$50,000	\$118,707
10/1/2012	CAPITAL EXPENDITURES FOR RURAL/NON- URBANIZED PUBLIC TRANSPORTATION IN GALVESTON/BRAZORIA COUNTIES (FY 2013)	102 000	<del>\</del> \ \ \ \ \ \ \ \ \ \ \ \ \ \ \ \ \ \	Total Project		\$118,707
14763	GULF COAST CENTER	5311	\$103,360	\$165,803	\$64,044	\$333,207
	GALVESTON/BRAZORIA COUNTIES	YOE Cost:	\$103,360	\$165,803	\$64,044	\$333,207
10/1/2012	OPERATING EXPENDITURES FOR RURAL/NON-URBANIZED PUBLIC TRANSPORTATION IN GALVESTON/BRAZORIA COUNTIES (FY 2013)		¥ 100,000	Total Project		\$333,207
14785	THE DISTRICT (BRAZOS TRANSIT DISTRICT)	5311	\$45,452	\$11,362		\$56,814
	MONTOGMERY COUNTY	YOE Cost:	\$45,452	\$11,362		\$56,814
10/1/2012	Admin expenditures for public transportation in Mongtomery County (FY 2013)		ψ .e, .e <u>=</u>	Total Project	Cost:	\$56,814
14789	THE DISTRICT (BRAZOS TRANSIT DISTRICT)	5311	\$162,716	\$162,716		\$325,432
	MONTOGMERY COUNTY	YOE Cost:	\$162,716	\$162,716		\$325,432
10/1/2012	OPERATING EXPENDITURES FOR PUBLIC TRANSPORTATION IN MONGTOMERY COUNTY (FY 2013)	102 0031.	ψ102,110	Total Project	Cost:	\$325,433

# **FUNDING CATEGORY: 5316**

# **HOUSTON UZA**

MPO ID CSJ NUMBER	SPONSOR LOCATION	Year of Expenditure (YOE) Project Cost Information:					
LET DATE	PROJECT NAME	Fund Cat	Federal	State	Local	Total	
14973	UNSPONSORED (TBD) N/A	5316	\$2,983,501		\$745,875	\$3,729,376	
10/1/2012	JOB ACCESS AND REVERSE COMMUTE	YOE Cost:	\$2,983,501		\$745,875	\$3,729,376	
10/1/2012	(JARC) FY 2013			Total Project	Cost:	\$3,729,376	

# HOUSTON-GALVESTON MPO 2011-2014 TRANSPORTATION IMPROVEMENT PROGRAM FY 2013 TRANSIT PROJECT LISTING

#### **FUNDING CATEGORY: 5317**

# **HOUSTON UZA**

MPO ID CSJ NUMBER	SPONSOR LOCATION PROJECT NAME	Year of Expenditure (YOE) Project Cost Information:					
LET DATE		Fund Cat	Federal	State	Local	Total	
14976	UNSPONSORED (TBD) N/A	5317	\$1,317,996		\$329,499	\$1,647,495	
10/1/2012	NEW FREEDOM PROGRAM FY 2013	YOE Cost:	\$1,317,996		\$329,499	\$1,647,495	
10/1/2012	NEW TREEDOM TROOKAWIT 1 2010			Total Project	Cost:	\$1,647,495	

#### **FUNDING CATEGORY: LOCAL TRANSIT**

MPO ID CSJ NUMBER	SPONSOR LOCATION	Year of Expenditure (YOE) Project Cost Information:						
LET DATE	PROJECT NAME	Fund Cat	Federal	State	Local	Total		
14945	METRO	LOCAL			\$1,250,000	\$1,250,000		
	METRO SERVICE AREA	YOE Cost:			\$1,250,000	\$1,250,000		
10/1/2012	ADA BUS STOP ACCESSIBILITY (FY 2013)	102 0001.		Total Proje		\$1,250,000		
14337	METRO	LOCAL			\$1,500,000	\$1,500,000		
	NORTHWEST TRANSIT CENTER	YOE Cost:						
10/1/2012	ADVANCED HIGH CAPACITY TRANSIT IH 610 / NORTH WEST TRANSIT CENTER RAMP PROVISIONS (FY 2013)	TOE COST.		Total Proje	\$1,500,000 ct Cost:	\$1,500,000 <b>\$1,500,000</b>		
14842	METRO	LOCAL			\$40,000,000	\$40,000,000		
	METRO SERVICE AREA	YOE Cost:			\$40,000,000	\$40,000,000		
10/1/2012	ALLOWANCE FOR CAPITAL CONTINGENCIES (FY 2013)	TOE COSt.		Total Project Cost:		\$40,000,000		
15202	METRO	LOCAL			\$27,610,921	\$27,610,921		
	METRO SERVICE AREA	YOE Cost:			\$27,610,921	\$27,610,921		
10/1/2012	BUS ACQUISITIONS (FY 2013) - LOCAL	102 000		Total Proje	Total Project Cost:			
14845	METRO	LOCAL			\$10,000,000	\$10,000,000		
	METRO SERVICE AREA	YOE Cost:			\$10.000.000	\$10,000,000		
10/1/2012	BUS IMPROVEMENT CAMPAIGNS (FY 2013)			Total Proje	, -,,	\$10,000,000		
14849	METRO	LOCAL			\$500,000	\$500,000		
101110010	METRO SERVICE AREA	YOE Cost:			\$500,000	\$500,000		
10/1/2012	BUS PADS / BUS LANE PROGRAM (FY 2013)			Total Proje		\$500,000		
14947	METRO	LOCAL			\$1,000,000	\$1,000,000		
	METRO SERVICE AREA	YOE Cost:			\$1,000,000	\$1,000,000		
10/1/2012	BUS PADS/BUS LANE IMPROVEMENTS (FY 2013)	102 0001.		Total Proje		\$1,000,000		
14950	METRO	LOCAL			\$750,000	\$750,000		
10/1/0010	METRO SERVICE AREA	YOE Cost:			\$750,000	\$750,000		
10/1/2012	CURB/INTERSECTION IMPROVEMENTS (FY 2013)			Total Proje		\$750,000		
14908	METRO	LOCAL			\$200,000	\$200,000		
	METRO SERVICE AREA	YOE Cost:			\$200,000	\$200,000		
10/1/2012	FURNITURE & EQUIPMENT (FY 2013)	102 0031.		Total Proje		\$200,000		
14911	METRO	LOCAL			\$3,000,000	\$3,000,000		
40/4/00/10	METRO SERVICE AREA	YOE Cost:			\$3,000,000	\$3,000,000		
10/1/2012	FUTURE PROJECTS (FACILITY UPGRADES) (FY 2013)			Total Proje		\$3,000,000		

# HOUSTON-GALVESTON MPO 2011-2014 TRANSPORTATION IMPROVEMENT PROGRAM FY 2013 TRANSIT PROJECT LISTING

# **FUNDING CATEGORY: LOCAL TRANSIT**

MPO ID CSJ NUMBER	SPONSOR LOCATION	Year of Expenditure (YOE) Project Cost Information:				
LET DATE	PROJECT NAME	Fund Cat	Federal	State	Local	Total
14915	METRO	LOCAL			\$30,000,000	\$30,000,000
10/1/2012	METRO SERVICE AREA INFORMATION TECHNOLOGY SYSTEMS (FY	YOE Cost:			\$30,000,000	\$30,000,000
10/1/2012	2013)			Total Proje	ct Cost:	\$30,000,000
14918	METRO	LOCAL			\$1.500.000	\$1,500,000
10/1/2012	METRO SERVICE AREA ISD DEVELOPMENT PROJECTS (FY 2013)	YOE Cost:			\$1,500,000	\$1,500,000
10/1/2012	ISD DEVELOPMENT PROJECTS (FT 2013)			Total Proje		\$1,500,000
14921	METRO SERVICE AREA	LOCAL			\$7,000,000	\$7,000,000
10/1/2012	METRO SERVICE AREA MAJOR FACILITIES REHABILITATION	YOE Cost:			\$7,000,000	\$7,000,000
10/1/2012	INITIATIVE (FY 2013)			Total Proje	ct Cost:	\$7,000,000
14960	METRO	LOCAL			\$600,000	\$600,000
40/4/2042	METRO MISCELLANEOUS CORRIDOR	YOE Cost:			\$600,000	\$600,000
10/1/2012	METRO MISCELLANEOUS CORRIDOR PLANNING (FY 2013)			Total Proje	ct Cost:	\$600,000
14955	METRO	LOCAL			\$100,000,000	\$100,000,000
10/1/2012	EAST END CORRIDOR METRO SOLUTIONS EAST END CORRIDOR	YOE Cost:			\$100,000,000	\$100,000,000
10/1/2012	(FY 2013)			Total Project Cost:		\$100,000,000
11766	METRO	LOCAL			\$200,000,000	\$200,000,000
10/1/2012	UPTOWN CORRIDOR METRO SOLUTIONS UPTOWN CORRIDOR	YOE Cost:			\$200,000,000	\$200,000,000
10/1/2012	(FY 2013)			Total Project Cost:		\$200,000,000
11792	METRO	LOCAL			\$20,000,000	\$20,000,000
9/1/2013	MIDTOWN P&R MIDTOWN P&R JOINT DEVELOPMENT	YOE Cost:			\$20,000,000	\$20,000,000
9/1/2013	PROJECT LOCATION TO BE DETERMINED (TBD)			Total Proje	ct Cost:	\$20,000,000
14964	METRO	LOCAL			\$1 250 000	\$1,250,000
10/1/2012	METRO SERVICE AREA PARK AND RIDE MODIFICATIONS (FY 2013)	YOE Cost:			\$1,250,000	\$1,250,000
10/1/2012	Tradrad table mobilities (i + 2010)			Total Proje	ct Cost:	\$1,250,000
14931	METRO METRO SERVICE AREA	LOCAL			\$3,000,000	\$3,000,000
10/1/2012	RAIL SYSTEM UPGRADES (FY 2013)	YOE Cost:			\$3,000,000	\$3,000,000
				Total Proje		\$3,000,000
11803	METRO	LOCAL			\$10,000,000	\$10,000,000
10/1/2012	SH 288 SOUTH FREEWAY TRANSIT CENTER	YOE Cost:			\$10,000,000	\$10,000,000
				Total Proje	ct Cost:	\$10,000,000
14935	METRO METRO SERVICE AREA	LOCAL			\$2,500,000	\$2,500,000
10/1/2012	SUPPORT VEHICLES (FY 2013)	YOE Cost:			\$2,500,000	\$2,500,000
	<u> </u>			Total Proje	ct Cost:	\$2,500,000
14938	METRO METRO SERVICE AREA	LOCAL	 		\$150,000	\$150,000
10/1/2012	SYSTEM ACCESSIBILITY (FY 2013)	YOE Cost:			\$150,000	\$150,000
	,,			Total Proje	ct Cost:	\$150,000

# HOUSTON-GALVESTON MPO 2011-2014 TRANSPORTATION IMPROVEMENT PROGRAM FY 2013 TRANSIT PROJECT LISTING

# **FUNDING CATEGORY: LOCAL TRANSIT**

MPO ID CSJ NUMBER	SPONSOR R LOCATION	Year of Expenditure (YOE) Project Cost Information:					
LET DATE	PROJECT NAME	Fund Cat	Federal	State	Local	Total	
14968	METRO	LOCAL		<b></b>	\$7,000,000	\$7,000,000	
10/1/2012	VARIOUS SYSTEM-WIDE ITS IMPROVEMENTS (FY	YOE Cost:			\$7,000,000	\$7,000,000	
10/1/2012	2013)			Total Projec	t Cost:	\$7,000,000	
14941	METRO	LOCAL			\$2,000,000	\$2,000,000	
10/1/2012	METRO SERVICE AREA TOOLS & EQUIPMENT (FY 2013)	YOE Cost:			\$2,000,000	\$2,000,000	
10/1/2012	TOOLS & EQUIFINENT (FT 2013)			Total Projec	t Cost:	\$2,000,000	
14970	METRO	LOCAL			\$1,800,000	\$1,800,000	
10/1/2012	METRO SERVICE AREA TRANSIT CENTER MODIFICATIONS (FY 2013)	YOE Cost:			\$1,800,000	\$1,800,000	
10/1/2012	TRANSIT SENTER MODII TOATIONS (ET 2013)			Total Projec	t Cost:	\$1,800,000	

# HOUSTON-GALVESTON MPO 2011-2014 TRANSPORTATION IMPROVEMENT PROGRAM FY 2014 TRANSIT PROJECT LISTING

#### **FUNDING CATEGORY: CMAQ**

# THE WOODLANDS UZA

MPO ID CSJ NUMBER	SPONSOR LOCATION	Year of Expenditure (YOE) Project Cost Information:					
LET DATE	PROJECT NAME	Fund Cat	Federal	State	Local	Total	
13671	THE DISTRICT (BRAZOS TRANSIT DISTRICT)	5	\$2,070,639		\$517,660	\$2,588,299	
0912-37-190 10/1/2013	WOODLANDS TOWN CENTER TRANSIT TER CONSTRUCT 250 SPACE INTERMODAL	OCAL CONT			\$1,351,972	\$1,351,972	
10/1/2013	TERMINAL/P&R TO SERVE EXPRESS BUS	YOE Cost:	\$2,070,639		\$1,869,632	\$3,940,271	
	FROM WOODLANDS TOWN CENTER TRANSIT CORRIDOR AND INTERFACE OF OTHER FUTURE TRANSIT MODES (BRT, LIGHT RAIL, ETC), AS WELL AS SERVE THE WOODLANDS TOWN CENTER TRANSIT CORRIDOR.			Total Projec	t Cost:	\$4,231,850	

# **FUNDING CATEGORY: STP-MM**

#### **HOUSTON UZA**

MPO ID SPONSOR CSJ NUMBER LOCATION		Year of Expenditure (YOE) Project Cost Information:						
LET DATE PROJECT NAME	Fund Cat	Federal	State	Local	Total			
13517	METRO	7	\$13,993,932		\$3,498,483	\$17,492,415		
0912-71-044 9/1/2013	INTERMODAL TERMINAL CONSTRUCT INTERMODAL TRANSIT	YOE Cost:	\$13,993,932		\$3,498,483	\$17,492,415		
3, 1, 23 10	TERMINAL			Total Projec	t Cost:	\$17,492,415		

#### **FUNDING CATEGORY: 5307**

#### **GALVESTON UZA**

MPO ID CSJ NUMBER	SPONSOR LOCATION	Year of Expenditure (YOE) Project Cost Information:					
LET DATE	PROJECT NAME	Fund Cat	Federal	State	Local	Total	
14830	ISLAND TRANSIT CITY OF GALVESTON	5307	\$240,000		\$60,000	\$300,000	
10/1/2013	CAPITAL EXPENDITURES FOR PUBLIC	YOE Cost:	\$240,000		\$60,000	\$300,000	
TRANSPORTATION FOR CITY OF GALVESTON (FY 2014)			Total Project	Cost:	\$300,000		
14833	ISLAND TRANSIT	5307	\$1,162,551	\$458,596	\$703,955	\$2,325,102	
10/1/2013	CITY OF GALVESTON OPERATING EXPENDITURES FOR PUBLIC	YOE Cost:	\$1,162,551	\$458,596	\$703,955	\$2,325,102	
.020.0	TRANSPORTATION FOR CITY OF GALVESTON (FY 2014)			Total Project	Cost:	\$2,325,102	
14836	ISLAND TRANSIT	5307	\$232,000		\$58,000	\$290,000	
10/1/2013	CITY OF GALVESTON PLANNING EXPENDITURES FOR PUBLIC	YOE Cost:	\$232,000		\$58,000	\$290,000	
10/1/2010	TRANSPORTATION FOR CITY OF GALVESTON (FY 2014)			Total Project	Cost:	\$290,000	

#### **HOUSTON UZA**

MPO ID CSJ NUMBER	SPONSOR R LOCATION	Year of Expenditure (YOE) Project Cost Information:						
LET DATE	PROJECT NAME	Fund Cat	Federal	State	Local	Total		
14811	FORT BEND COUNTY FORT BEND COUNTY	5307	\$1,027,459		\$256,865	\$1,284,324		
10/1/2013	CAPITAL EXPENDITURES FOR PUBLIC	YOE Cost:	\$1,027,459		\$256,865	\$1,284,324		
	TRANSPORTATION FOR FORT BEND COUNTY METRO TRANSFER (FY 2014)			Total Project	Cost:	\$1,284,324		

# HOUSTON-GALVESTON MPO 2011-2014 TRANSPORTATION IMPROVEMENT PROGRAM FY 2014 TRANSIT PROJECT LISTING

#### **FUNDING CATEGORY: 5307**

HO	110	$\Gamma \cap I$	V I	JZA
пU	ua	ı OI	vι	JZM

MPO ID CSJ NUMBER	SPONSOR LOCATION	Year of Expend	Year of Expenditure (YOE) Project Cost Information:					
LET DATE	PROJECT NAME	Fund Cat	Federal	State	Local	Total		
14814	FORT BEND COUNTY	5307	\$1,149,769		\$1,149,769	\$2,299,538		
	FORT BEND COUNTY	YOE Cost:	\$1,149,769		\$1,149,769	\$2,299,538		
10/1/2013	OPERATING EXPENDITURES FOR PUBLIC TRANSPORTATION FOR FORT BEND COUNTY (FY 2014)	102 0000	ψ1,110,100	Total Projec		\$2,299,538		
14817	FORT BEND COUNTY	5307	\$700,000		\$175,000	\$875,000		
	FORT BEND COUNTY	YOE Cost:	\$700,000		\$175,000	\$875,000		
10/1/2013	PLANNING EXPENDITURES FOR PUBLIC TRANSPORTATION FOR FORT BEND COUNTY METRO TRANSFER (FY 2014)	102 0001.	ψ, σσ,σσσ	Total Projec	. ,	\$875,000		
14820	HARRIS COUNTY	5307	\$5,488,793		\$2,814,814	\$8,303,607		
101110010	HARRIS COUNTY	YOE Cost:	\$5,488,793		\$2,814,814	\$8,303,607		
10/1/2013	EXPENDITURES FOR PUBLIC TRANSPORTATION FOR HARRIS COUNTY METRO TRANSFER (FY 2014)		43,733,	Total Projec		\$8,303,607		
14840	METRO	5307	\$7,448,000		\$1,862,000	\$9,310,000		
10/1/2013	METRO SERVICE AREA	YOE Cost:	\$7,448,000		\$1,862,000	\$9,310,000		
10/1/2013	ADA PARATRANSIT EXPENSE (FY 2014)			Total Project	ct Cost:	\$9,310,000		
14897	METRO	5307	\$24,000,000		\$6,000,000	\$30,000,000		
10/1/2013	METRO SERVICE AREA CAPITALIZED PREVENTATIVE	YOE Cost:	\$24,000,000		\$6,000,000	\$30,000,000		
10/1/2013	MAINTENANCE (BUS & RAIL) (FY 2014)			Total Project	ct Cost:	\$30,000,000		
14925	METRO	5307	\$3,360,000		\$840,000	\$4,200,000		
10/1/2013	METRO SERVICE AREA	YOE Cost:	\$3,360,000		\$840,000	\$4,200,000		
10/1/2013	METROLIFT VAN ACQUISITION (FY 2014)			Total Project	ct Cost:	\$4,200,000		
14928	METRO	5307	\$732,800		\$183,200	\$916,000		
10/1/2013	METRO SERVICE AREA PASSENGER SHELTERS & LIGHTING (FY	YOE Cost:	\$732,800		\$183,200	\$916,000		
10/1/2013	2014)			Total Project	ct Cost:	\$916,000		
14967	METRO	5307	\$24,000,000		\$6,000,000	\$30,000,000		
10/1/2012	VARIOUS	YOE Cost:	\$24,000,000		\$6,000,000	\$30,000,000		
10/1/2013	REPLACEMENT BUSES (FY 2014)			Total Project		\$100,000,000		

# LAKE JACKSON/ANGLETON UZA

MPO ID CSJ NUMBER	SPONSOR LOCATION	Year of Expenditure (YOE) Project Cost Information:					
LET DATE	PROJECT NAME	Fund Cat	Federal	State	Local	Total	
14767	GULF COAST CENTER	5307	\$60,000	\$23,140	\$1,860	\$85,000	
10/1/2013	LAKE JACKSON/ANGLETON CAPITAL EXPENDITURES FOR PUBLIC	YOE Cost:	\$60,000	\$23,140	\$1,860	\$85,000	
10/1/2010	TRANSPORTATION FOR LAKE JACKSON/ANGLETON (FY 2014)			Total Project	Cost:	\$85,000	
14770	GULF COAST CENTER	5307	\$835,145	\$193,061	\$642,084	\$1,670,290	
10/1/2013	LAKE JACKSON/ANGLETON OPERATING EXPENDITURES FOR PUBLIC	YOE Cost:	\$835,145	\$193,061	\$642,084	\$1,670,290	
10, 1, 2010	TRANSPORTATION FOR LAKE JACKSON/ANGLETON (FY 2014)			Total Project	Cost:	\$1,670,290	

# HOUSTON-GALVESTON MPO 2011-2014 TRANSPORTATION IMPROVEMENT PROGRAM FY 2014 TRANSIT PROJECT LISTING

# **FUNDING CATEGORY: 5307** *LAKE JACKSON/ANGLETON UZA*

MPO ID CSJ NUMBER	SPONSOR LOCATION	Year of Expenditure (YOE) Project Cost Information:					
LET DATE	PROJECT NAME	Fund Cat	Federal	State	Local	Total	
14773	GULF COAST CENTER	5307	\$150,000	\$31,300	\$6,200	\$187,500	
10/1/2013	LAKE JACKSON/ANGLETON PLANNING EXPENDITURES FOR PUBLIC	YOE Cost:	\$150,000	\$31,300	\$6,200	\$187,500	
	TRANSPORTATION FOR LAKE JACKSON/ANGLETON (FY 2014)			Total Project	Cost:	\$187,500	

IEXAS CIT	Y/LAMARQUE UZA
MPO ID	SPONSOR
001111110000	LOCATION

MPO ID CSJ NUMBER	SPONSOR LOCATION	Year of Expenditure (YOE) Project Cost Information:						
LET DATE	PROJECT NAME	Fund Cat	Federal	State	Local	Total		
14776	GULF COAST CENTER	5307	\$75,000	\$6,140	\$12,610	\$93,750		
10/1/2013	TEXAS CITY/LA MARQUE CAPITAL EXPENDITURES FOR CAPITAL	YOE Cost:	\$75,000	\$6,140	\$12,610	\$93,750		
10/1/2013	COST OF CONTRACTING IN TEXAS CITY/LA MARQUE (FY 2014)			Total Project	Cost:	\$93,750		
14779	GULF COAST CENTER	5307	\$1,036,979	\$224,550	\$812,429	\$2,073,958		
10/1/2013	TEXAS CITY/LA MARQUE OPERATING EXPENDITURES FOR PUBLIC	YOE Cost:	\$1,036,979	\$224,550	\$812,429	\$2,073,958		
10/1/2010	TRANSPORTATION IN TEXAS CITY/LA MARQUE (FY 2014)			Total Project	Cost:	\$2,073,958		
14782	GULF COAST CENTER	5307	\$100,000	\$20,600	\$4,400	\$125,000		
10/1/2013	TEXAS CITY/LA MARQUE PLANNING EXPENDITURES FOR PUBLIC	YOE Cost:	\$100,000	\$20,600	\$4,400	\$125,000		
10/1/2013	TRANSPORTATION IN TEXAS CITY/LA MARQUE (FY 2014)			Total Project	Cost:	\$125,000		

#### THE WOODLANDS UZA

MPO ID CSJ NUMBER	SPONSOR LOCATION	Year of Expenditure (YOE) Project Cost Information:					
LET DATE	PROJECT NAME	Fund Cat	Federal	State	Local	Total	
14793	THE DISTRICT (BRAZOS TRANSIT DISTRICT) THE WOODLANDS	5307	\$1,709,772	\$347,689	\$1,362,083	\$3,419,544	
10/1/2013	OPERATING EXPENDITURES FOR PUBLIC	YOE Cost:	\$1,709,772	\$347,689	\$1,362,083	\$3,419,544	
10/1/2013	TRANSPORTATION IN THE WOODLANDS (FY 2014)			Total Projec	ct Cost:	\$3,419,544	
14796	THE DISTRICT (BRAZOS TRANSIT DISTRICT) THE WOODLANDS	5307		\$70,000		\$70,000	
10/1/2013	PLANNING EXPENDITURES FOR PUBLIC	YOE Cost:		\$70,000		\$70,000	
10, 1,2310	TRANSPORTATION IN THE WOODLANDS (FY 2014)			Total Projec	ct Cost:	\$70,000	

#### **FUNDING CATEGORY: 5309**

MPO ID CSJ NUMBER	SPONSOR LOCATION	Year of Expenditure (YOE) Project Cost Information:						
LET DATE	PROJECT NAME	Fund Cat	Federal	State	Local	Total		
14906	METRO METRO SERVICE AREA	5309	\$12,000,000		\$3,000,000	\$15,000,000		
10/1/2013	FIXED GUIDEWAY MODERNIZATION (FY	YOE Cost:	\$12,000,000		\$3,000,000	\$15,000,000		
	2014)			Total Projec	t Cost:	\$15,000,000		

# HOUSTON-GALVESTON MPO 2011-2014 TRANSPORTATION IMPROVEMENT PROGRAM FY 2014 TRANSIT PROJECT LISTING

#### **FUNDING CATEGORY: 5309**

# **HOUSTON UZA**

MPO ID CSJ NUMBER	SPONSOR R LOCATION	Year of Expen	diture (YOE) Projec	ct Cost Informat	ion:	
LET DATE	PROJECT NAME	Fund Cat	Federal	State	Local	Total
11445	METRO	5309	\$9,528,986		\$2,382,246	\$11,911,232
10/1/2013	FUQUA P&R	YOE Cost:	\$9,528,986		\$2,382,246	\$11,911,232
10/1/2013	FUQUA & SOUTH POINT P&R RAMP MODIFICATION			Total Project	ct Cost:	\$11,911,232
14953	METRO	5309	\$3,800,000		\$950,000	\$4,750,000
10/1/0010	METRO SERVICE AREA	YOE Cost:	\$3,800,000		\$950,000	\$4,750,000
10/1/2013	FUTURE SIGNATURE BUS SERVICE ROUTES (FY 2014)		<b>*</b> • • • • • • • • • • • • • • • • • • •	Total Projec	<u> </u>	\$4,750,000
14496	METRO	5309	\$1,042,400		\$260,600	\$1,303,000
10/1/2013	GRAND PARKWAY TRANSIT CENTER GRAND PARKWAY TRANSIT CENTER (FY	YOE Cost:	\$1,042,400		\$260,600	\$1,303,000
10/1/2013	2014)			Total Project	ct Cost:	\$1,303,000
14954	METRO	5309	\$100,000,000		\$200,000,000	\$300,000,000
	UNIVERSITY CORRIDOR	YOE Cost:	\$100,000,000		\$200,000,000	\$300,000,000
10/1/2013	METRO SOLUTIONS - UNIVERSITY CORRIDOR (FY 2014)	102 000.	Ψ100,000,000	Total Project		\$300,000,000
14956	METRO	5309	\$100,000,000		\$22,063,027	\$122,063,027
10/1/0010	NORTH CORRIDOR	YOE Cost:	\$100,000,000		\$22,063,027	\$122,063,027
10/1/2013	METRO SOLUTIONS NORTH CORRIDOR (FY 2014)		,,,	Total Project		\$122,063,027
14957	METRO	5309	\$100,000,000		\$30,653,656	\$130,653,656
	SOUTHEAST CORRIDOR	YOE Cost:	\$100,000,000		\$30,653,656	\$130,653,656
10/1/2013	METRO SOLUTIONS SOUTHEAST CORRIDOR (FY 2014)	102 0031.	ψ100,000,000	Total Project		\$130,653,656
11801	METRO	5309	\$96,000,000		\$24,000,000	\$120,000,000
0050-08-089	US 290	YOE Cost:	\$96,000,000		\$24,000,000	\$120,000,000
10/1/2013	NORTHWEST HOV LANE EXTENSION	102 0000	Ψου,σου,σου	Total Projec		\$120,000,000
11720	METRO	5309	\$12,000,000		\$3,000,000	\$15,000,000
10/1/2013	UPTOWN ROUTE	YOE Cost:	\$12,000,000		\$3,000,000	\$15,000,000
10/1/2013	SIGNATURE BUS EXPRESS SERVICE ROUTES: UPTOWN INCLUDING SHELTERS AND SIGNAGE			Total Projec	ct Cost:	\$15,000,000
14943	METRO	5309	\$20,000,000		\$5,000,000	\$25,000,000
10/1/2012	WHEELER INTERMODAL TERMINAL	YOE Cost:	\$20,000,000		\$5,000,000	\$25,000,000
10/1/2013	WHEELER INTERMODAL TERMINAL			Total Project	ct Cost:	\$25,000,000

# **FUNDING CATEGORY: 5310**

# REGIONWIDE

MPO ID CSJ NUMBER	SPONSOR LOCATION	Year of Expend	liture (YOE) Projec	ct Cost Information	:	
LET DATE	PROJECT NAME	Fund Cat	Federal	State	Local	Total
15219	UNSPONSORED (TBD) HOUSTON-GALVESTON TRANSPORTATION	5310	\$1,296,823			\$1,296,823
10/1/2013	CAPITAL PROJECTS FOR THE ELDERLY	YOE Cost:	\$1,296,823			\$1,296,823
10/1/2010	AND DISABLED PROGRAM (FY 2014)			Total Project C	ost:	\$1,296,823

# HOUSTON-GALVESTON MPO 2011-2014 TRANSPORTATION IMPROVEMENT PROGRAM FY 2014 TRANSIT PROJECT LISTING

# **FUNDING CATEGORY: 5311**

# RURAL

MPO ID CSJ NUMBER	SPONSOR LOCATION	Year of Expendi	ture (YOE) Projec	ct Cost Information	on:	
LET DATE	PROJECT NAME	Fund Cat	Federal	State	Local	Total
14799	COLORADO VALLEY TRANSIT	5311	\$105,379	\$99,346	\$99,392	\$304,117
10/1/2013	WALLER COUNTY OPERATING EXPENDITURES FOR PUBLIC	YOE Cost:	\$105,379	\$99,346	\$99,392	\$304,117
10/1/2013	TRANSPORTATION IN WALLER COUNTY (FY 2014)			Total Project	Cost:	\$304,117
14802	FORT BEND COUNTY	5311	\$95,445	\$7,712	\$99,340	\$202,497
10/1/2013	FORT BEND COUNTY  ADMINISTRATIVE EXPENDITURES FOR	YOE Cost:	\$95,445	\$7,712	\$99,340	\$202,497
10/1/2013	RURAL/NON-URBANIZED PUBLIC TRANSPORTATION IN FORT BEND COUNTY (FY 2014)			Total Project	Cost:	\$202,497
14805	FORT BEND COUNTY	5311	\$119,870	\$37,662	\$124,763	\$282,295
	FORT BEND COUNTY	YOE Cost:	\$119,870	\$37,662	\$124,763	\$282,295
10/1/2013	CAPITAL EXPENDITURES FOR RURAL/NON- URBANIZED PUBLIC TRANSPORTATION IN FORT BEND COUNTY (FY 2014)	102 000.	ψιιο,σισ	Total Project		\$282,295
14808	FORT BEND COUNTY	5311	\$81,242	\$57,430	\$328,649	\$467,321
10/1/0010	FORT BEND COUNTY	YOE Cost:	\$81,242	\$57,430	\$328,649	\$467,321
10/1/2013	OPERATING EXPENDITURES FOR RURAL/NON-URBANIZED PUBLIC TRANSPORTATION IN FORT BEND COUNTY (FY 2014)		****	Total Project		\$467,321
14761	GULF COAST CENTER	5311	\$140,420	\$56,976	\$113,683	\$311,079
10/1/0010	GALVESTON/BRAZORIA COUNTIES	YOE Cost:	\$140,420	\$56,976	\$113,683	\$311,079
10/1/2013	ADMINISTRATIVE EXPENDITURES FOR RURAL/NON-URBANIZED PUBLIC TRANSPORTATION IN BRAZORIA & GALVESTON COUNTIES (FY 2014)			Total Project		\$311,079
14758	GULF COAST CENTER	5311	\$34,000	\$34,707	\$50,000	\$118,707
	GALVESTON/BRAZORIA COUNTIES	YOE Cost:	\$34,000	\$34,707	\$50,000	\$118,707
10/1/2013	CAPITAL EXPENDITURES FOR RURAL/NON- URBANIZED PUBLIC TRANSPORTATION IN GALVESTON/BRAZORIA COUNTIES (FY 2014)	102 000.	<b>40</b> 1,000	Total Project		\$118,707
14764	GULF COAST CENTER	5311	\$103,360	\$165,803	\$64,044	\$333,207
10/1/2012	GALVESTON/BRAZORIA COUNTIES	YOE Cost:	\$103,360	\$165,803	\$64,044	\$333,207
10/1/2013	OPERATING EXPENDITURES FOR RURAL/NON-URBANIZED PUBLIC TRANSPORTATION IN GALVESTON/BRAZORIA COUNTIES (FY 2014)			Total Project		\$333,207
14786	THE DISTRICT (BRAZOS TRANSIT DISTRICT) MONTOGMERY COUNTY	5311	\$45,452	\$11,362		\$56,814
10/1/2013	Admin expenditures for public transportation in	YOE Cost:	\$45,452	\$11,362		\$56,814
10/1/2013	Mongtomery County (FY 2014)			Total Project	Cost:	\$56,814
14790	THE DISTRICT (BRAZOS TRANSIT DISTRICT)	5311	\$162,716	\$162,716		\$325,432
10/1/00/10	MONTOGMERY COUNTY	YOE Cost:	\$162,716	\$162,716		\$325,432
10/1/2013	OPERATING EXPENDITURES FOR PUBLIC TRANSPORTATION IN MONGTOMERY COUNTY (FY 2014)		, -=,	Total Project	Cost:	\$325,433

# HOUSTON-GALVESTON MPO 2011-2014 TRANSPORTATION IMPROVEMENT PROGRAM FY 2014 TRANSIT PROJECT LISTING

#### **FUNDING CATEGORY: 5316**

# **HOUSTON UZA**

MPO ID CSJ NUMBER	SPONSOR R LOCATION	Year of Expend	liture (YOE) Projec	t Cost Information	on:	
LET DATE	PROJECT NAME	Fund Cat	Federal	State	Local	Total
14974	UNSPONSORED (TBD) N/A	5316	\$2,983,501		\$745,875	\$3,729,376
10/1/2013	JOB ACCESS AND REVERSE COMMUTE	YOE Cost:	\$2,983,501		\$745,875	\$3,729,376
	(JARC) FY 2014			Total Project	Cost:	\$3,729,376

# **FUNDING CATEGORY: 5317**

#### **HOUSTON UZA**

MPO ID CSJ NUMBER	SPONSOR R LOCATION	Year of Expend	iture (YOE) Projec	ct Cost Information	on:	
LET DATE	PROJECT NAME	Fund Cat	Federal	State	Local	Total
14977	UNSPONSORED (TBD) N/A	5317	\$1,317,996		\$329,499	\$1,647,495
10/1/2013	NEW FREEDOM PROGRAM FY 2014	YOE Cost:	\$1,317,996		\$329,499	\$1,647,495
10/1/2013	NEW TREEDOWT ROOKAWT 1 2014	<del></del>		Total Project	Cost:	\$1,647,495

#### **FUNDING CATEGORY: LOCAL TRANSIT**

14946   METRO   METRO SERVICE AREA   LOCAL   \$1,250,000 \$1,250,000	MPO ID CSJ NUMBER	SPONSOR LOCATION	Year of Expendi	ture (YOE) Project	Cost Informati	ion:	
ADDITION   METRO SERVICE AREA   LOCAL	LET DATE	PROJECT NAME	Fund Cat				Total
10/1/2013   ADA BUS STOP ACCESSIBILITY (FY 2014)   YOE Cost:	14946		LOCAL				\$1,250,000
Total Project Cost: \$1,250,000	10/1/0010		YOE Cost:			\$1.250.000	\$1,250,000
14456   METRO   NORTHWEST TRANSIT CENTER   ADVANCED HIGH CAPACITY TRANSIT IH 610/NORTH WEST TRANSIT CENTER RAMP PROVISIONS (FY 2014)   Total Project Cost: \$1,500,000   \$1,5	10/1/2013	ADA BUS STOP ACCESSIBILITY (FY 2014)			Total Project	t Cost:	\$1,250,000
ADVANCED HIGH CAPACITY TRANSIT IH 610/NORTH WEST TRANSIT CENTER RAMP PROVISIONS (FY 2014)   Total Project Cost: \$1,500,000	14456		LOCAL				\$1,500,000
ADVANCE HIGH CAPACHTY TRANSIT CENTER RAMP PROVISIONS (FY 2014)   Total Project Cost: \$1,500,000	10/1/0010		YOE Cost:			\$1.500.000	\$1,500,000
METRO SERVICE AREA  10/1/2013 ALLOWANCE FOR CAPITAL CONTINGENCIES (FY 2014)  15203 METRO METRO SERVICE AREA  10/1/2013 BUS ACQUISITIONS (FY 2014) - LOCAL  164846 METRO METRO SERVICE AREA  10/1/2013 BUS IMPROVEMENT CAMPAIGNS (FY 2014)  1650 METRO METRO SERVICE AREA  1660 METRO METRO SERVICE AREA  1661 METRO METRO SERVICE AREA  1661 METRO METRO SERVICE AREA  1661 METRO METRO SERVICE AREA  1662 METRO METRO SERVICE AREA  1663 METRO METRO SERVICE AREA  1664 METRO METRO SERVICE AREA  1665 METRO METRO SERVICE AREA  1666 METRO METRO SERVICE AREA  1666 METRO METRO SERVICE AREA  1666 METRO METRO SERVICE AREA  1667 METRO METRO SERVICE AREA  1667 METRO METRO SERVICE AREA  1667 METRO METRO SERVICE AREA  1668 METRO METRO SERVICE AREA  1668 METRO METRO SERVICE AREA  1669 METRO METRO SERVICE AREA  1669 METRO METRO SERVICE AREA  1660 METRO METRO SERVICE AREA  1670 METRO METRO SERVICE AREA  1700 METRO METRO SERVICE AREA  1700 METRO METRO SERVICE AREA  1700 METRO ME	10/1/2013	610/NORTH WEST TRANSIT CENTER RAMP			Total Projec		\$1,500,000
10/1/2013   ALLOWANCE FOR CAPITAL CONTINGENCIES (FY 2014)   Total Project Cost: \$40,000,000   \$40,000,000     15203   METRO	14843		LOCAL			\$40,000,000	\$40,000,000
Total Project Cost: \$40,000,000	101110010	ALLOWANCE FOR CAPITAL	YOE Cost:			\$40.000.000	\$40,000,000
METRO SERVICE AREA  10/1/2013 BUS ACQUISITIONS (FY 2014) - LOCAL  Total Project Cost: \$25,826,274    \$25,826,274   \$26,826   \$26,826   \$26,826   \$26,826   \$26,826   \$26,826   \$26,826   \$26,826   \$26,826   \$26,826   \$26,826   \$26,826   \$26,826   \$26,826   \$26,826   \$26,826   \$26,826   \$26,826   \$26,826   \$26,8	10/1/2013				Total Projec		\$40,000,000
10/1/2013   BUS ACQUISITIONS (FY 2014) - LOCAL   YOE Cost:	15203		LOCAL			\$25,826,274	\$25,826,274
Total Project Cost: \$25,826,274	40/4/0040		YOE Cost:			\$25,826,274	\$25,826,274
14846   METRO   METRO   SERVICE AREA	10/1/2013	BUS ACQUISITIONS (FY 2014) - LOCAL			Total Project	t Cost:	\$25,826,274
10/1/2013   BUS IMPROVEMENT CAMPAIGNS (FY 2014)   YOE Cost:	14846					\$10,000,000	\$10,000,000
Total Project Cost: \$10,000,000	10/1/2012		YOE Cost:			\$10,000,000	\$10,000,000
14850   METRO   METRO   SERVICE AREA     METRO   SERVICE AREA     METRO   SERVICE AREA     METRO   SERVICE AREA   METRO	10/1/2013	BUS IMPROVEMENT CAMPAIGNS (FT 2014)			Total Project	t Cost:	\$10,000,000
10/1/2013         BUS PADS / BUS LANE PROGRAM (FY 2014)         YOE Cost:          \$500,000         \$500,000           14948         METRO         LOCAL          \$1,000,000         \$1	14850					\$500,000	\$500,000
14948 METRO LOCAL \$1,000,000 \$1,000,000 METRO SERVICE AREA  10/1/2013 BUS PADS/BUS LANE IMPROVEMENTS (FY YOE Cost: \$1,000,000	10/1/2013		YOE Cost:			\$500,000	\$500,000
METRO SERVICE AREA  10/1/2013 BUS PADS/BUS LANE IMPROVEMENTS (FY  YOE Cost: \$1,000,000 \$1,000,0	10/1/2013	BOST ADS / BOS EARL I ROSINAW (I I 2014)			Total Projec	t Cost:	\$500,000
10/1/2013 BUS PADS/BUS LANE IMPROVEMENTS (FY YOE Cost: \$1,000,000 \$1,000,000	14948		LOCAL			\$1,000,000	\$1,000,000
	10/1/2013						\$1,000,000
	10/1/2013				Total Projec	t Cost:	\$1,000,000

# HOUSTON-GALVESTON MPO 2011-2014 TRANSPORTATION IMPROVEMENT PROGRAM FY 2014 TRANSIT PROJECT LISTING

# **FUNDING CATEGORY: LOCAL TRANSIT**

MPO ID CSJ NUMBER		Year of Expenditure (YOE) Project Cost Information:				
LET DATE	PROJECT NAME	Fund Cat	Federal	State	Local	Total
11455	METRO	LOCAL			\$20,000,000	\$20,000,000
10/1/2013	CINCO RANCH PARK & RIDE CINCO RANCH PARK & RIDE	YOE Cost:			\$20,000,000	\$20,000,000
10/1/2010	ON OCH WHOM PARKET OF THE PARK			Total Proje	ct Cost:	\$20,000,000
14951	METRO	LOCAL			\$750,000	\$750,000
10/1/2013	METRO SERVICE AREA CURB/INTERSECTION IMPROVEMENTS (FY	YOE Cost:			\$750,000	\$750,000
10/1/2013	2014)	-		Total Proje	ct Cost:	\$750,000
11505	METRO	LOCAL			\$20,000,000	\$20,000,000
10/1/0010	DICKINSON P&R	YOE Cost:			\$20,000,000	\$20,000,000
10/1/2013	DICKINSON PARK & RIDE OUTSIDE SERVICE AREA			Total Proje		\$20,000,000
14909	METRO	LOCAL			\$200,000	\$200,000
10/1/2012	METRO SERVICE AREA	YOE Cost:			\$200,000	\$200,000
10/1/2013	FURNITURE & EQUIPMENT (FY 2014)			Total Proje	ct Cost:	\$20,000
14912	METRO SERVICE AREA	LOCAL			\$3,000,000	\$3,000,000
10/1/2013	METRO SERVICE AREA FUTURE PROJECTS (FACILITY UPGRADES)	YOE Cost:			\$3,000,000	\$3,000,000
10/1/2013	(FY 2014)			Total Proje	ct Cost:	\$3,000,000
14916	METRO	LOCAL			\$30,000,000	\$30,000,000
10/1/2012	METRO SERVICE AREA	YOE Cost:			\$30,000,000	\$30,000,000
10/1/2013	INFORMATION TECHNOLOGY SYSTEMS (FY 2014)	-		Total Proje	ct Cost:	\$30,000,000
14919	METRO	LOCAL			\$1,500,000	\$1,500,000
40/4/0040	METRO SERVICE AREA	YOE Cost:			\$1,500,000	\$1,500,000
10/1/2013	ISD DEVELOPMENT PROJECTS (FY 2014)	-		Total Proje	ct Cost:	\$1,500,000
14922	METRO	LOCAL			\$7,000,000	\$7,000,000
10/1/2013	METRO SERVICE AREA MAJOR FACILITIES REHABILITATION	YOE Cost:			\$7,000,000	\$7,000,000
10/1/2013	INITIATIVE (FY 2014)			Total Proje	ct Cost:	\$7,000,000
14961	METRO	LOCAL			\$600,000	\$600,000
10/1/2012	METRO MISCELLANICOUS CORRIDOR	YOE Cost:			\$600,000	\$600,000
10/1/2013	METRO MISCELLANEOUS CORRIDOR PLANNING (FY 2014)			Total Proje	ct Cost:	\$600,000
11468	METRO	LOCAL			\$100,000,000	\$100,000,000
10/1/0010	EAST END CORRIDOR	YOE Cost:			\$100,000,000	\$100,000,000
10/1/2013	METRO SOLUTIONS EAST END CORRIDOR (FY 2014)			Total Proje		\$100,000,000
14958	METRO	LOCAL			\$200,000,000	\$200,000,000
10/1/0010	UPTOWN CORRIDOR	YOE Cost:			\$200,000,000	\$200,000,000
10/1/2013	METRO SOLUTIONS UPTOWN CORRIDOR (FY 2014)			Total Proje		\$200,000,000
14965	METRO	LOCAL			\$1,250,000	\$1,250,000
	METRO SERVICE AREA	YOE Cost:			\$1,250,000	\$1,250,000
10/1/2013	PARK AND RIDE MODIFICATIONS (FY 2014)	. 02 0000		Total Project		\$1,250,000

# HOUSTON-GALVESTON MPO 2011-2014 TRANSPORTATION IMPROVEMENT PROGRAM FY 2014 TRANSIT PROJECT LISTING

# **FUNDING CATEGORY: LOCAL TRANSIT**

MPO ID CSJ NUMBER	SPONSOR LOCATION	Year of Expendi	ture (YOE) Projec	t Cost Informat	tion:	
LET DATE	PROJECT NAME	Fund Cat	Federal	State	Local	Total
14932	METRO	LOCAL			\$3,000,000	\$3,000,000
10/1/0010	METRO SERVICE AREA	YOE Cost:			\$3,000,000	\$3,000,000
10/1/2013	RAIL SYSTEM UPGRADES (FY 2014)			Total Proje		\$3,000,000
11458	METRO	LOCAL			\$100,000,000	\$100,000,000
10/1/2013	SOUTH RICE TRANSIT CENTER SOUTH RICE TRANSIT CENTER AND	YOE Cost:			\$100,000,000	\$100,000,000
10/1/2013	GARAGE			Total Proje	ct Cost:	\$100,000,000
14936	METRO	LOCAL			\$2,500,000	\$2,500,000
10/1/2013	METRO SERVICE AREA	YOE Cost:			\$2,500,000	\$2,500,000
10/1/2013	SUPPORT VEHICLES (FY 2014)			Total Proje	ct Cost:	\$2,500,000
14939	METRO	LOCAL			\$150,000	\$150,000
10/1/2013	METRO SERVICE AREA	YOE Cost:			\$150,000	\$150,000
10/1/2013	SYSTEM ACCESSIBILITY (FY 2014)			Total Proje	ct Cost:	\$150,000
14969	METRO	LOCAL			\$7,000,000	\$7,000,000
10/1/2013	VARIOUS	YOE Cost:			\$7,000,000	\$7,000,000
10/1/2013	SYSTEM-WIDE ITS IMPROVEMENTS (FY 2014)			Total Proje	ct Cost:	\$7,000,000
14942	METRO	LOCAL			\$2,000,000	\$2,000,000
10/1/2013	METRO SERVICE AREA TOOLS & EQUIPMENT (FY 2014)	YOE Cost:			\$2,000,000	\$2,000,000
10/1/2013	TOOLS & EQUIPMENT (FT 2014)			Total Proje	ct Cost:	\$2,000,000
11429	METRO	LOCAL			\$11,617,314	\$11,617,314
10/1/2013	BW 8 TOWN & COUNTRY TRANSIT CENTER	YOE Cost:			\$11,617,314	\$11,617,314
10/1/2013	TOWN & COUNTRY TRANSIT CENTER			Total Proje	ct Cost:	\$11,617,314
14971	METRO	LOCAL			\$1,800,000	\$1,800,000
10/1/2013	METRO SERVICE AREA TRANSIT CENTER MODIFICATIONS (FY 2014)	YOE Cost:			\$1,800,000	\$1,800,000
10/1/2013	TRANSTI CENTER MODIFICATIONS (FY 2014)			Total Proje	ct Cost:	\$1,800,000

# Chapter 4 Locally Funded Regionally Significant Projects

This page left blank intentionally.

# Chapter 4 — Locally Funded Regionally Significant Projects

Regionally significant roads are identified as: interstate/tollroads, other urban freeways or expressways, rural principal arterials, and minor arterial roads or streets. Regionally significant projects are defined as:

- 1. The project must be a non-exempt roadway project which meets the following criteria:
  - a. Proposed roads that will likely meet federal criteria for all arterial or higher functional classification.
  - b. Upgrade to arterial or higher functional classification.
  - c. An adding capacity project being constructed on new alignments as a bypass to a principal arterial/interstate.
  - d. Addition of thru traffic lanes of 1 mile or more on roads that are functionally classified as an arterial or higher as defined in the travel model.
  - e. New interchanges on roads that are functionally classified as an arterial or higher, that represent new connections.
  - f. Adding or extending freeway auxiliary/weaving lanes from one interchange to a point beyond the next interchange.
- 2. As traffic conditions change in the future, the MPO in consultation with the interagency consultation group, will consider regional significant all future roadways facilities that carry an average of 11,000 vehicles per day for a two-lane facility and 20,000 vehicles per day for a four-lane or greater facility between logical termini.
- 3. Any fixed-guideway transit service including light rail, commuter rail, or portions of bus rapid transit that involve exclusive right-of-way (including barrier separated HOV lanes) shall be considered regionally significant.
- 4. Non-exempt projects not addressed in the above statements will be decided on a case-by-case basis through the interagency consultation process. The consultation will occur before taking the plan to TPC (either plan or TIP revision), and previous to the environmental determination.

# **Organization of this Chapter**

Chapter 4 of the 2011-2014 TIP contains the locally funded regionally significant projects. This project listing is sorted by fiscal year, then by the street name, and project limits. See **Table 4-1** for project details

TABLE 4-1 2011-2014 TRANSPORTATION IMPROVEMENT PROGRAM CHAPTER 4 ORGANIZATION

County	County were the project is located
MPO ID	Sequential number given to all projects used for identification by H-GAC
	that corresponds to the GIS and modeling networks and RTP
CSJ Number	The Control Section Job Number is TxDOT's statewide system for
	identifying a highway project on the state system with the control being
	the most general and section and job breakdown being more specific as to
	location. The CSJ is a unique identifying nine-digit number for a project.
Sponsor ID	Number sponsor assigns their projects such as a Capital Improvement
	Program (CIP) number
Let Date	Estimated date for project to be let to contract
Sponsor	Sponsor Agency, usually the agency submitting project and providing
	matching funds
Street	Street/Highway where project is located. If project is not located on a
	specific facility then VA or N/A is listed for street.
From Limit	Beginning limit of the project.
To Limit	Ending limit of the project
Project Description	Scope of work or description of project as submitted by the sponsor
Phases	A code to indicate the project's phase in the TIP/STIP. Valid codes are
	"C" = Construction, "E" = Preliminary Engineering, "R" = Right-of-Way
	and "T" = Transfer of funds
Funding	The source of funds: See Appendix C for detailed descriptions of funding
	categories
Local	Local funds programmed for that funding category (match)
Total	Amount programmed for that funding category
Project Totals:	
Local	Total Local funds programmed for the project
Total	Total programmed for the project
	1 2 2

COUNTY **SPONSOR CSJ NUMBER** STREET MPO ID FROM LIMIT

SPONSOR ID

PHASE

Grouped Fiscal Year and Sorted by Street and Limits

PROJECT DESCRIPTION

**GALVESTON** CITY OF TEXAS CITY

16TH AVE

TO LIMIT

LET DATE

CONSTRUCT 2-LANE CONCRETE RDWY W/ CURB & GUTTER

ON NEW LOCATION

10611 SH 146

29TH ST

C,E,R 4/1/2009 **Total Project Cost Information:** 

Year of Expenditure (YOE) Project Cost Information:

\$87,628 Preliminary Engineering **ROW Purchase:** \$447,079 Construction Engineering: \$107,299 Construction Cost: \$1,788,316 Contingencies: \$178,832 \$90,846 Indirect Costs: \$2,700,000 **Total Project Cost** 

Fund Cat Federal Local Total LOCAL \$2,700,000 \$2,700,000 \$2,700,000 \$2,700,000 YOE Cost:

**GALVESTON** PORT OF GALVESTON

41ST ST

13712 AT HARBORSIDE DR CONSTRUCT FOUR LANE ACCESS ENTRANCE FROM HARBORSIDE DRIVE DIRECTLY TO THE NEW SECURITY GATE ENABLING THE CLOSING OF 37TH STREET NORTH FROM

**HARBORSIDE** 

C,E,R 1/1/2008

**Total Project Cost Information:** 

Year of Expenditure (YOE) Project Cost Information:

Preliminary Engineering \$38,895 **ROW Purchase:** \$0 Construction Engineering: \$47,627 Construction Cost: \$793,777 Contingencies: \$79,378 Indirect Costs: \$40,324 \$1,000,000 **Total Project Cost** 

-	Fund Cat	Federal	State	Local	Total
-	LOCAL			\$1,000,000	\$1,000,000
-	YOE Cost:			\$1,000,000	\$1,000,000

**HARRIS** CITY OF HOUSTON

AIRLINE DR

7535 N MAIN ST

N-000697 IH 610 N C,E,R 6/1/2011

REHABILITATION OF A MULTI-LANE UNDIVIDED ROADWAY WITH CURBS, SIDEWALKS, STREET LIGHTING & UNDERGROUND UTILITIES. OVERLAY FROM N. MAIN TO

CAVALCADE.

**Total Project Cost Information:** 

Year of Expenditure (YOE) Project Cost Information:

Preliminary Engineering	\$289,923
ROW Purchase:	\$1,479,197
Construction Engineering:	\$295,839
Construction Cost:	\$5,916,789
Contingencies:	\$591,679
Indirect Costs:	\$300,573
Total Project Cost	\$8.874.000

\$8,874,000	\$8,874,000
\$8,874,000	\$8,874,000

**FORT BEND** CITY OF ROSENBERG

AIRPORT AVE

12785 **GRAEBER ST** 711 FM 2218 1/1/2011

RECONSTRUCT EXISTING 2-LANE ROADWAY TO 3-LANE CURB & GUTTER WITH STORM SEWER

**Total Project Cost Information:** 

Year of Expenditure (YOE) Project Cost Information:

Preliminary Engineering	\$79,514
ROW Purchase:	\$405,683
Construction Engineering:	\$97,364
Construction Cost:	\$1,622,731
Contingencies:	\$162,273
Indirect Costs:	\$82,435
Total Project Cost	\$2,450,000

Fund Cat	Federal	State Local		Total
LOCAL			\$2,450,000	
YOE Cost:		\$2,450,000		\$2,450,000

COUNTY SPONSOR **CSJ NUMBER** STREET MPO ID FROM LIMIT SPONSOR ID TO LIMIT

Grouped Fiscal Year and Sorted by Street and Limits

PROJECT DESCRIPTION

PHASE LET DATE

UPTOWN HOUSTON DISTRICT **HARRIS** 

ALABAMA W

RECONFIGURE AND RECONSTRUCT ROADWAY INCLUDING PAVEMENT, SIGNALIZATION AND SIDEWALK IMPROVEMENTS

11007 SAGE ST UPT-9 IH 610 C,E,R 10/1/2009

**Total Project Cost Information:** 

Year of Expenditure (YOE) Project Cost Information:

Total Project Cost	\$7 200 000
Indirect Costs:	\$243,873
Contingencies:	\$480,064
Construction Cost:	\$4,800,640
Construction Engineering:	\$240,032
ROW Purchase:	\$1,200,160
Preliminary Engineering	\$235,231

Fund Cat Federal Local Total LOCAL \$7,200,000 \$7,200,000 \$7,200,000 \$7,200,000 YOE Cost:

WIDEN FROM 2 TO 4-LANES DIVIDED WITH RAISED MEDIAN

**BRAZORIA** CITY OF PEARLAND

**BAILEY RD** 

668 FM 1128 T08002 VETERANS DR

C,E,R 7/1/2010 **Total Project Cost Information:** 

Year of Expenditure (YOE) Project Cost Information:

Preliminary Engineering	\$829,724
ROW Purchase:	\$4,233,286
Construction Engineering:	\$677,326
Construction Cost:	\$16,933,145
Contingencies:	\$1,693,315
Indirect Costs:	\$860,204
Total Project Cost	\$25,227,000

Fund Cat	Federal	State	Local	Total
LOCAL			\$25,227,000	\$25,227,000
YOE Cost:			\$25,227,000	\$25,227,000

**HARRIS** CITY OF BAYTOWN

BAKER RD

10795 N MAIN ST

SJOLANDER RD

C,E,R 1/1/2011 CONSTRUCT 5-LANE REINFORCED CONCRETE PAVEMENT

WITH CURB, GUTTER & STORM SEWERS W/ CLTL

**Total Project Cost Information:** 

Year of Expenditure (YOE) Project Cost Information:

Preliminary Engineering	\$277,704
ROW Purchase:	\$1,416,856
Construction Engineering:	\$283,371
Construction Cost:	\$5,667,422
Contingencies:	\$566,742
Indirect Costs:	\$287,905
Total Project Cost	\$8,500,000

	YOE Cost:			\$8,500,000	\$8,500,000
_					
-	LOCAL			\$8,500,000	\$8,500,000
-	Fund Cat	Federal	State	Local	Total

**HARRIS** 

HARRIS COUNTY BECKER RD

CONSTRUCT 4-LANE CONCRETE BLVD SECTION W/ STORM

**SEWER** 

13813 PALO DURA B30518 **UPRR** 6/1/2010 C,E,R

**Total Project Cost Information:** 

Year of Expenditure (YOE) Project Cost Information:

rotar rojout Goot milorinatio	•••	rour or Exponente	(. ==,,			
Preliminary Engineering	\$112,231	Fund Cat	Federal	State	Local	Total
ROW Purchase:	\$114,521	LOCAL			\$3.000.000	\$3,000,000
Construction Engineering:	\$137,426	LOOAL			Ψο,οοο,οοο	Ψ5,000,000
Construction Cost:	\$2,290,426	YOE Cost:			\$3,000,000	\$3,000,000
Contingencies:	\$229,043					
Indirect Costs:	\$116,354					
Total Project Cost	\$3,000,000					

COUNTY **SPONSOR CSJ NUMBER** STREET MPO ID FROM LIMIT

Grouped Fiscal Year and Sorted by Street and Limits

PROJECT DESCRIPTION

PHASE LET DATE

SPONSOR ID

SOUTHWEST HOUSTON REDEVELOPMENT AUTHORITY BELLAIRE BLVD ACCESS MANAGEMENT AND TURN LANES **HARRIS** 

**BELLAIRE BLVD** 

12239 BW 8

US 59

TO LIMIT

С 8/1/2010

**Total Project Cost Information:** 

#### Year of Expenditure (YOE) Project Cost Information:

Preliminary Engineering	\$275,791
ROW Purchase:	\$281,420
Construction Engineering:	\$281,420
Construction Cost:	\$5,628,393
Contingencies:	\$562,839
Indirect Costs:	\$285,922
Total Project Cost	\$7,315,785

Fund Cat Federal Local Total LOCAL \$5,628,393 \$5,628,393 \$5,628,393 \$5,628,393 YOE Cost:

FORT BEND CITY OF ROSENBERG

**BENTON RD** 

13747 FM 762 FB14 MEYER RD 1/1/2010 C,E,R

**Total Project Cost Information:** Year of Expenditure (YOE) Project Cost Information:

Preliminary Engineering	\$42,597
ROW Purchase:	\$217,330
Construction Engineering:	\$52,159
Construction Cost:	\$869,320
Contingencies:	\$86,932
Indirect Costs:	\$44,161
Total Project Cost	\$1 312 500

Fund Cat	Federal	State	Local	Total
LOCAL			\$1,312,500	\$1,312,500
YOE Cost:			\$1,312,500	\$1,312,500

**HARRIS** CITY OF PINEY POINT VILLAGE

**BLALOCK** 

MEMORIAL DR

9087 **TAYLORCREST** 

12/1/2009

CREATE AN ACCESSIBLE ROUTE TO INCREASE PEDESTRIAN SAFETY. RECONSTRUCT & REPAVE 2-LANE OPEN DITCH ASPHALT ROADWAY TO ALLOW FOR THE CONSTRUCTION OF THE SIDEWALKS.

RECONSTRUCT EXISTING 2-LANE RURAL ROADWAY TO 4-

LANE CURB & GUTTER BOULEVARD WITH STORM SEWER

**Total Project Cost Information:** 

C,E,R

#### Year of Expenditure (YOE) Project Cost Information:

Preliminary Engineering	\$52,374
ROW Purchase:	\$53,443
Construction Engineering:	\$64,132
Construction Cost:	\$1,068,865
Contingencies:	\$106,887
Indirect Costs:	\$54,298
Total Project Cost	\$1,400,000

Fund Cat	Federal	State	Local	Total
LOCAL			\$1,400,000	\$1,400,000
YOE Cost:			\$1,400,000	\$1,400,000

**HARRIS** CITY OF HOUSTON WIDEN TO 4-LANE DIVIDED

0912-71-635 BRITTMOORE RD 57 HAMMERLY BLVD

N-000597 **CLAY RD** 9/1/2010 C,E,R

Year of Expenditure (YOE) Project Cost Information: **Total Project Cost Information:** 

Preliminary Engineering	\$303,841
ROW Purchase:	\$1,550,207
Construction Engineering:	\$310,041
Construction Cost:	\$6,200,827
Contingencies:	\$620,083
Indirect Costs:	\$315,002
Total Project Cost	\$9,300,000

Local	State	Federal	Fund Cat
\$9,300,000			LOCAL
\$9,300,000			YOE Cost:
_	\$9,300,000	\$9,300,000	\$9,300,000

COUNTY **SPONSOR CSJ NUMBER** STREET MPO ID FROM LIMIT

Grouped Fiscal Year and Sorted by Street and Limits

PROJECT DESCRIPTION

PHASE LET DATE

SPONSOR ID

13748

C,E,R

715

FORT BEND CITY OF ROSENBERG

TO LIMIT

**BRYAN RD** 

FM 2218 SPACEK ST

1/1/2011

RECONSTRUCT EXISTING 2-LANE RURAL ROADWAY TO 3-

LANE CURB & GUTTER WITH STORM SEWER

**Total Project Cost Information:** 

Year of Expenditure (YOE) Project Cost Information:

Total Project Cost	\$1,612,500
Indirect Costs:	\$54,256
Contingencies:	\$106,802
Construction Cost:	\$1,068,022
Construction Engineering:	\$64,081
ROW Purchase:	\$267,006
Preliminary Engineering	\$52,333

Fund Cat Federal Local Total LOCAL \$1,612,500 \$1,612,500 \$1,612,500 YOE Cost: \$1,612,500

**HARRIS** CITY OF HOUSTON

**BUFFALO SPWY** 

7537 HOLMES RD AIRPORT BLVD N-000784 8/24/2011 C,E,R

CONSTRUCT 4-LANE DIVIDED, CONCRETE ROADWAY ON NEW

ALIGNMENT W/ CURBS, SIDEWALKS, LIGHTING,

**UNDERGROUND UTILITIES** 

**Total Project Cost Information:** 

Year of Expenditure (YOE) Project Cost Information:

Preliminary Engineering	\$532,538
ROW Purchase:	\$2,717,029
Construction Engineering:	\$543,406
Construction Cost:	\$10,868,116
Contingencies:	\$1,086,812
Indirect Costs:	\$552,100
Total Project Cost	\$16.300.000

Fund Cat	Federal	State	Local	Total
LOCAL			\$16,300,000	\$16,300,000
YOE Cost:			\$16,300,000	\$16,300,000

RECONSTRUCT FROM 2-LANE TO 4-LANE DIVIDED CONCRETE SECTION WITH STORM SEWER

FORT BEND FORT BEND COUNTY

**BURNEY RD** 

OLD RICHMOND RD

W AIRPORT 11 C,E,R 9/1/2010 **Total Project Cost Information:** 

9

11001

Year of Expenditure (YOE) Project Cost Information:

Preliminary Engineering	\$139,555
ROW Purchase:	\$712,015
Construction Engineering:	\$170,884
Construction Cost:	\$2,848,059
Contingencies:	\$284,806
Indirect Costs:	\$144,681
Total Project Cost	\$4,300,000

Fund Cat	Federal	State	Local	Total
LOCAL			\$4,300,000	\$4,300,000
YOE Cost:			\$4,300,000	\$4,300,000

**HARRIS UPTOWN HOUSTON DISTRICT** 

CHIMNEY ROCK RD

**WESTHEIMER** 

UPT-3 US 59 7/1/2009 C,E,R

WIDEN FROM 4 TO 6-LANES INCLUDING ROW ACQUISITION. NEW MEDIANS, SIDEWALKS AND CURBS AND GUTTERS

**Total Project Cost Information:** 

Year of Expenditure (YOE) Project Cost Information:

Preliminary Engineering	\$294,039
ROW Purchase:	\$1,500,200
Construction Engineering:	\$300,040
Construction Cost:	\$6,000,800
Contingencies:	\$600,080
Indirect Costs:	\$304,841
Total Project Cost	\$9,000,000

Fund Cat	Federal	State	Local	Total
LOCAL			\$9,000,000	\$9,000,000
YOE Cost:			\$9,000,000	\$9,000,000

COUNTY **SPONSOR CSJ NUMBER** STREET

Grouped Fiscal Year and Sorted by Street and Limits

FROM LIMIT PROJECT DESCRIPTION TO LIMIT

PHASE LET DATE

MPO ID

14944

SPONSOR ID

MONTGOMERY CITY OF CONROE

IMPROVEMENTS TO ENHANCE THE PEDESTRIAN/TRANSIT **ENVIRONMENT** 

CITY OF CONROE

SH 75, SH 105, WILSON, PLANTATION, TROLLEYWAY

С 9/1/2010

**Total Project Cost Information:** 

Year of Expenditure (YOE) Project Cost Information:

Total Project Cost	\$16,171,765
Indirect Costs:	\$632,040
Contingencies:	\$1,244,173
Construction Cost:	\$12,441,733
Construction Engineering:	\$622,087
ROW Purchase:	\$622,087
Preliminary Engineering	\$609,645

Fund Cat Federal Local Total LOCAL \$12,441,733 \$12,441,733 \$12,441,733 \$12,441,733 YOE Cost:

**HARRIS** CITY OF HOUSTON

CITY OF HOUSTON

13669 **VARIOUS**  CITY OF HOUSTON EDUCATION AND AWARENESS CAMPAIGN TO INCREASE SAFE USE OF THE BICYCLE TRANSPORTATION NETWORK BY USERS AND MOTORISTS

C,E,R 12/1/2007

**Total Project Cost Information:** 

Year of Expenditure (YOE) Project Cost Information:

Total Project Cost	\$124,976
Indirect Costs:	\$0
Contingencies:	\$0
Construction Cost:	\$124,976
Construction Engineering:	\$0
ROW Purchase:	\$0
Preliminary Engineering	\$0

	Fund Cat	Federal	State	Local	Total
	LOCAL			\$124,976	\$124,976
-	YOE Cost:			\$124,976	\$124,976

**HARRIS** CITY OF LA PORTE COMPREHENSIVE BIKE/PED TRAIL SYSTEM FOR CITY OF LA

7632

VARIOUS LOCATIONS

CITY OF LA PORTE BIKE TRAIL

PORTE (PHASE I): PASADENA CONNECTOR

C,E,R 1/1/2009

**Total Project Cost Information:** 

Year of Expenditure (YOE) Project Cost Information:

Total Project Cost	\$1.825.200
Indirect Costs:	\$70,790
Contingencies:	\$139,350
Construction Cost:	\$1,393,495
Construction Engineering:	\$83,610
ROW Purchase:	\$69,675
Preliminary Engineering	\$68,281

Fund Cat	Federal	State	Local	Total
LOCAL			\$1,825,200	\$1,825,200
YOE Cost:			\$1,825,200	\$1,825,200

MIDTOWN MANAGEMENT DISTRICT CITY STREETS IN MIDTOWN HOUSTON PEDESTRIAN/TRANSIT ACCESS IMPROVEMENTS (SIDEWALKS, SIGNAGE LIGHTING, BUS STOPS, PAVERS, RAMPS, FURNITURE & LANDSCAPE)

13502

**HARRIS** 

0912-72-115

5/1/2011

**Total Project Cost Information:** 

Total Project Cost	\$2,438,839
Indirect Costs:	\$0
Contingencies:	\$0
Construction Cost:	\$2,438,839
Construction Engineering:	\$0
ROW Purchase:	\$0
Preliminary Engineering	\$0

	Year of Expenditur	e (YOE) Project Cost	Information:		
_	Fund Cat	Federal	State	Local	Total
_	10			\$2,254,844	\$2,254,844
-	LOCAL CONT			\$183,995	\$183,995
_	YOE Cost:			\$2,438,839	\$2,438,839
)					

SPONSOR ID

# HOUSTON-GALVESTON MPO 2011-2014 TRANSPORTATION IMPROVEMENT PROGRAM LOCALLY FUNDED REGIONALLY SIGNIFICANT FY 2011 PROJECTS

COUNTY SPONSOR
CSJ NUMBER STREET
MPO ID FROM LIMIT

Grouped Fiscal Year and Sorted by Street and Limits

PROJECT DESCRIPTION

PHASE LET DATE

HARRIS CITY OF PINEY POINT VILLAGE

TO LIMIT

CLAYMORE RD

13655 N PINEY POINT RD

06-011-02 HEDWIG RD C,E,R 5/1/2008 REMOVE THE EXISTING ASPHALT ROAD AND CONSTRUCT A CONCRETE CURB AND GUTTER ROADWAY. CONSTRUCT AN UNDERGROUND STORM SEWER SYSTEM REMOVE THE

ROADSIDE DITCHES AND INSTALL SIDEWALK.

**Total Project Cost Information:** 

Year of Expenditure (YOE) Project Cost Information:

Preliminary Engineering	\$81,137
ROW Purchase:	\$413,962
Construction Engineering:	\$99,351
Construction Cost:	\$1,655,848
Contingencies:	\$165,585
Indirect Costs:	\$84,117
Total Project Cost	\$2,500,000

 Fund Cat
 Federal
 State
 Local
 Total

 LOCAL
 -- -- \$2,500,000
 \$2,500,000

 YOE Cost:
 -- -- \$2,500,000
 \$2,500,000

17

HARRIS DOWNTOWN MANAGEMENT DISTRICT

COMMERCE ST

11813 US 59 2025-5 NAVIGATION

C,E,R 1/1/2010

ENGINEERING AND ROW ACQUISITION OF NEW ALIGNMENT AND CONSTRUCTION AND NEW ONE-WAY ST W/ TUNNEL UNDER RAILROAD TRACKS AND CONNECTIONS TO JENSEN

AND NAVIGATION ALSO INCLUDED CONVERSION OF

FRANKLIN TUNNEL TO ONE-WAY EASTBOUND

**Total Project Cost Information:** 

Year of Expenditure (YOE) Project Cost Information:

Total Project Cost	\$5,000,000
Indirect Costs:	\$169,356
Contingencies:	\$333,378
Construction Cost:	\$3,333,778
Construction Engineering:	\$166,689
ROW Purchase:	\$833,444
Preliminary Engineering	\$163,355

	Fund Cat	Federal	State	Local	Total
-	LOCAL			\$5,000,000	\$5,000,000
-	YOE Cost:			\$5,000,000	\$5,000,000

BRAZORIA BRAZORIA COUNTY WIDEN FROM 2 LANES TO A

CR 48 13583 FM 518 CR48N CR 894 C.E.R 9/1/2010

**Total Project Cost Information:** 

WIDEN FROM 2 LANES TO A 4 LANE DIVIDED RURAL SECTION

WITH 10-FOOT OUTSIDE SHOULDERS.

Year of Expenditure (YOE) Project Cost Information:

Preliminary Engineering	\$490,065
ROW Purchase:	\$2,500,333
Construction Engineering:	\$500,067
Construction Cost:	\$10,001,334
Contingencies:	\$1,000,133
Indirect Costs:	\$508,068
Total Drainet Cont	#4E 000 000

_	Fund Cat	Federal	State	Local	Total
-	LOCAL			\$15,000,000	\$15,000,000
-	YOE Cost:			\$15,000,000	\$15,000,000
- 1					

Total Project Cost \$15,000,000

CYPRESS ROSEHILL RD

HARRIS HARRIS COUNTY

CONSTRUCT 4-LANE CONCRETE BLVD SECTION W/ STORM

SEWERS

13819 GRANT RD

B30510 LAKE CYPRESS HILL RD

C,E,R 3/1/2010

**Total Project Cost Information:** 

<b>Total Project Cost</b>	\$3,200,000
Indirect Costs:	\$107,670
Contingencies:	\$211,949
Construction Cost:	\$2,119,486
Construction Engineering:	\$127,169
ROW Purchase:	\$529,872
Preliminary Engineering	\$103,855

Fund Cat	Federal	State	Local	Total
LOCAL			\$3,200,000	\$3,200,000
YOE Cost:			\$3,200,000	\$3,200,000

COUNTY **SPONSOR CSJ NUMBER** STREET MPO ID FROM LIMIT

Grouped Fiscal Year and Sorted by Street and Limits

PROJECT DESCRIPTION

SPONSOR ID TO LIMIT PHASE LET DATE

HARRIS COUNTY **HARRIS** 

CYPRESS ROSEHILL RD

11627 **GRANT RD** 

B30511 LITTLE CYPRESS CREEK

C,E,R 6/1/2010

Year of Expenditure (YOE) Project Cost Information: **Total Project Cost Information:** 

Preliminary Engineering	\$129,819
ROW Purchase:	\$662,339
Construction Engineering:	\$158,961
Construction Cost:	\$2,649,358
Contingencies:	\$264,936
Indirect Costs:	\$134,587
Total Project Cost	\$4,000,000

Fund Cat Federal Local Total LOCAL \$4,000,000 \$4,000,000 YOE Cost: \$4,000,000 \$4,000,000

CONSTRUCT 4-LANE ASPHALT BLVD SECTION W/ BRIDGE

CONSTRUCT 4-LANE CONCRETE BLVD W/ BRIDGE

**HARRIS** HARRIS COUNTY

CYPRESS ROSEHILL RD

13820 JUERGEN RD

B30512 LAKE CYPRESS HILL RD

12/1/2009 C,E,R

Year of Expenditure (YOE) Project Cost Information: **Total Project Cost Information:** 

Preliminary Engineering	\$81,137
ROW Purchase:	\$413,962
Construction Engineering:	\$99,351
Construction Cost:	\$1,655,848
Contingencies:	\$165,585
Indirect Costs:	\$84,117
Total Ducinet Cont	¢2 500 000

Fund Cat	Federal	State	Local	Total
LOCAL			\$2,500,000	\$2,500,000
YOE Cost:			\$2,500,000	\$2,500,000

\$2,500,000 Total Project Cost

WIDEN FROM 4 TO 6-LANES

FORT BEND CITY OF SUGAR LAND

DAIRY ASHFORD RD JULIE RIVERS DR

721 US 59 C,E,R 8/1/2011

12624

Year of Expenditure (YOE) Project Cost Information: **Total Project Cost Information:** 

Preliminary Engineering	\$53,875
ROW Purchase:	\$274,871
Construction Engineering:	\$65,969
Construction Cost:	\$1,099,483
Contingencies:	\$109,948
Indirect Costs:	\$55,854
Total Project Cost	\$1,660,000

Fund Cat	Federal	State	Local	Total
LOCAL			\$1,660,000	\$1,660,000
YOE Cost:			\$1,660,000	\$1,660,000

**FORT BEND** CITY OF SUGAR LAND

1/1/2011

0912-34-149 **DULLES AVE** 11184 **US 90A** ST0401 SH<sub>6</sub>

INTERSECTION IMPROVEMENTS INCLUDING TURN LANES FROM SH 6 TO LEXINGTON AND FULL RECONSTRUCTION AT 4 LANES FROM AVENUE E TO JUST SOUTH OF US 90

**Total Project Cost Information:** 

Year of Expenditure (YOE) Project Cost Information:

Preliminary Engineering	\$686,000
ROW Purchase:	\$700,000
Construction Engineering:	\$700,000
Construction Cost:	\$14,000,000
Contingencies:	\$1,400,000
Indirect Costs:	\$711,200
Total Project Cost	\$18,197,200

Fund Cat	Federal	State	Local	Total
LOCAL			\$14,000,000	\$14,000,000
YOE Cost:			\$14,000,000	\$14,000,000

Houston-Galveston Area Council June 30, 2010

COUNTY SPONSOR **CSJ NUMBER** STREET MPO ID FROM LIMIT

Grouped Fiscal Year and Sorted by Street and Limits

RECONSTRUCT TO 4-LANE DIVIDED CONCRETE BLVD

CONSTRUCT 2-LANE CONCRETE CURB & GUTTER TO

COMPLETE 4-LANE CONCRETE BLVD SECTION

PROJECT DESCRIPTION

PHASE LET DATE

SPONSOR ID

2979

FORT BEND CITY OF SUGAR LAND

TO LIMIT

**DULLES AVE** 

**US 90A** 

THE AMERICAN CANAL

C,E,R 9/1/2008

**Total Project Cost Information:** 

Year of Expenditure (YOE) Project Cost Information:

Preliminary Engineering	\$202,560
ROW Purchase:	\$1,033,471
Construction Engineering:	\$206,694
Construction Cost:	\$4,133,885
Contingencies:	\$413,388
Indirect Costs:	\$210,001
Total Business On as	<b>CC 200 000</b>

Fund Cat Federal Local Total LOCAL \$6,200,000 \$6,200,000 \$6,200,000 \$6,200,000 YOE Cost:

Total Project Cost \$6.200.000

HARRIS COUNTY **HARRIS** 

ELDRIDGE PKWY N

13860 **GRANT RD** B30402 CYPRESS CREEK

C,E,R 12/1/2009 **Total Project Cost Information:** 

Year of Expenditure (YOE) Project Cost Information:

Preliminary Engineering	\$97,364
ROW Purchase:	\$496,755
Construction Engineering:	\$119,221
Construction Cost:	\$1,987,018
Contingencies:	\$198,702
Indirect Costs:	\$100,941
Total Project Cost	\$3,000,000

	Fund Cat	Federal	State	Local	Total
-	LOCAL			\$3,000,000	\$3,000,000
	YOE Cost:			\$3,000,000	\$3,000,000

FORT BEND CITY OF SUGAR LAND

AT US 90A

**ELDRIDGE RD** 

UNDERPASS AT US 90A AND ELDRIDGE RD

C,E,R 10/1/2010

13590

**Total Project Cost Information:** 

Year of Expenditure (YOE) Project Cost Information:

Preliminary Engineering	\$653,420
ROW Purchase:	\$3,333,778
Construction Engineering:	\$666,756
Construction Cost:	\$13,335,111
Contingencies:	\$1,333,511
Indirect Costs:	\$677,424
Total Project Cost	\$20,000,000

Fund Cat	Federal	State	Local	Total
LOCAL			\$20,000,000	\$20,000,000
YOE Cost:			\$20,000,000	\$20,000,000

FORT BEND FORT BEND COUNTY

FALCON LANDING BLVD

NEW LOCATION 4-LANE CURB & GUTTER BOULEVARD WITH STORM SEWER

13751 **GREENBUSCH RD** 703 SPRING GREEN BLVD

C,E,R 8/1/2011 **Total Project Cost Information:** 

Preliminary Engineering	\$212,362
ROW Purchase:	\$1,083,478
Construction Engineering:	\$216,696
Construction Cost:	\$4,333,911
Contingencies:	\$433,391
Indirect Costs:	\$220,163
Total Project Cost	\$6,500,000

			` '	•
Total	Local	State	Federal	Fund Cat
\$6,500,000	\$6,500,000			LOCAL
\$6,500,000	\$6,500,000			YOE Cost:

COUNTY SPONSOR
CSJ NUMBER STREET
MPO ID FROM LIMIT

Grouped Fiscal Year and Sorted by Street and Limits

CONSTRUCT PEDESTRIAN SIDEWALK ALONG FM 518

CONSTRUCT 4-LANE DIVIDED HIGHWAY BYPASS AROUND

THE INTERSECTION OF FM 518, FM 270 and FM 2094

PROJECT DESCRIPTION

PHASE LET DATE

SPONSOR ID

GALVESTON CITY OF LEAGUE CITY

FM 518

TO LIMIT

5057 PERKINS ST

**Total Project Cost Information:** 

ILLINOIS ST

C,E,R 1/1/2008

Year of Expenditure (YOE) Project Cost Information:

Total Project Cost	\$425,000
Indirect Costs:	\$16,114
Contingencies:	\$31,721
Construction Cost:	\$317,212
Construction Engineering:	\$28,549
ROW Purchase:	\$15,861
Preliminary Engineering	\$15,543

 Fund Cat
 Federal
 State
 Local
 Total

 LOCAL
 -- -- \$425,000
 \$425,000

 YOE Cost:
 -- -- \$425,000
 \$425,000

GALVESTON CITY OF LEAGUE CITY

0912-73-139 FM 518 BYPASS

392 FM 270 ST0601 FM 518 C,E,R 9/1/2010

Total Project Cost Information: Year of Expenditure (YOE) Project Cost Information:

Preliminary Engineering	\$470,463
ROW Purchase:	\$2,400,320
Construction Engineering:	\$480,064
Construction Cost:	\$9,601,280
Contingencies:	\$960,128
Indirect Costs:	\$487,745
Total Project Cost	\$14,400,000

_					
	Fund Cat	Federal	State	Local	Total
	LOCAL			\$14,400,000	\$14,400,000
	YOE Cost:			\$14,400,000	\$14,400,000

REALIGNMENT OF FM 524

1004-01-040 FM 524 9648 SH 35

**BRAZORIA** 

N OF CR 360

**BRAZORIA COUNTY** 

C 5/1/2010

Total Project Cost Information: Year of Expenditure (YOE) Project Cost Information:

Construction Cost: Contingencies:	\$7,128,011 \$712.801
Indirect Costs:	\$362,103
Total Project Cost	\$10,690,591

TOE COSt.			φ7,120,011	φ1,120,011
YOE Cost:			\$7.128.011	\$7.128.011
LOCAL			\$7,128,011	\$7,128,011
Fund Cat	Federal	State	Local	Total

CONSTRUCT GRADE SEPARATION OVER MYKAWA & SANTA

HARRIS CITY OF HOUSTON

FUQUA ST

AT MYKAWA RD

JA ST FE RAILROAD

N-000530B-02-2

9150

C,E,R 6/1/2011

Total Project Cost Information: Year of Expenditure (YOE) Project Cost Information:

-	
Preliminary Engineering	\$326,710
ROW Purchase:	\$1,666,889
Construction Engineering:	\$333,378
Construction Cost:	\$6,667,556
Contingencies:	\$666,756
Indirect Costs:	\$338,712
Total Project Cost	\$10,000,000

Fund Cat	Federal	State	Local	Total
LOCAL			\$10,000,000	\$10,000,000
YOE Cost:			\$10,000,000	\$10,000,000

Local

\$12,159,000

\$12,159,000

Total

\$12,159,000

\$12,159,000

SPONSOR ID

PHASE

# HOUSTON-GALVESTON MPO 2011-2014 TRANSPORTATION IMPROVEMENT PROGRAM LOCALLY FUNDED REGIONALLY SIGNIFICANT FY 2011 PROJECTS

Fund Cat

LOCAL

YOE Cost:

COUNTY SPONSOR
CSJ NUMBER STREET
MPO ID FROM LIMIT

Grouped Fiscal Year and Sorted by Street and Limits

PROJECT DESCRIPTION

HARRIS CITY OF HOUSTON

FUQUA ST

TO LIMIT

LET DATE

ROW ACQUISITION, ENGINEERING & CONSTRUCTION OF TWO 24' CONCRETE ROADWAYS WI CURBS, SIDEWALKS &

4097 COTTINGHAM ST N-000530A MYKAWA RD C,E,R 9/1/2010 UNDERGROUND UTILITIES

**Total Project Cost Information:** 

Preliminary Engineering	\$397,247
ROW Purchase:	\$2,026,770
Construction Engineering:	\$405,354
Construction Cost:	\$8,107,081
Contingencies:	\$810,708
Indirect Costs:	\$411,840
<b>Total Project Cost</b>	\$12,159,000

Year of Expenditure (YOE) Project Cost Information:

Federal

ROW, ENGINEER & CONSTRUCT TWO 24' CONCRETE ROAD

W/ CURBS, SIDEWALKS, LIGHTING & UTILITIES

HARRIS CITY OF HOUSTON

FUQUA ST

9143 MYKAWA RD N-000490 TELEPHONE RD

C,E,R 6/1/2008

**Total Project Cost Information:** 

Year of Expenditure (YOE) Project Cost Information:

Preliminary Engineering	\$197,660
ROW Purchase:	\$1,008,468
Construction Engineering:	\$201,694
Construction Cost:	\$4,033,871
Contingencies:	\$403,387
Indirect Costs:	\$204,921
Total Project Cost	\$6,050,000

Fund Cat	Federal	State	Local	Total
LOCAL			\$6,050,000	\$6,050,000
YOE Cost:			\$6,050,000	\$6,050,000

Total Project Cost \$6,050,000

9/1/2010

GARNER RD JUDY RD PASADENA BLVD

CITY OF PASADENA

RECONSTRUCT 3800 LF OF 4-LANE STREET CONNECTING SHAVER AT ALLENDALE TO PASADENA BLVD Project will have ITS components, improves evacuation opportunities, added sidewalks improving pedestrian safety, encourages area development by improving mobility, is an implementation project since the City of Pasadena is acquiring the right of way and

**Total Project Cost Information:** 

**HARRIS** 

13644

S024

C,E,R

Year of Expenditure (YOE) Project Cost Information:

Preliminary Engineering	\$116,908
ROW Purchase:	\$596,471
Construction Engineering:	\$143,153
Construction Cost:	\$2,385,882
Contingencies:	\$238,588
Indirect Costs:	\$121,203
Total Project Cost	\$3,602,205

Fund Cat	Federal	State	Local	Total
LOCAL			\$3,602,205	\$3,602,205
YOE Cost:			\$3,602,205	\$3,602,205

HARRIS CITY OF BAYTOWN

GARTH RD

WIDENING AND REDESIGN OF THE GARTH RD AND BAKER AREA TO REDUCE CONGESTION AND IMPROVE AIR QUALITY

14581 AT BAKER RD

C,E,R 4/1/2011

Total Project Cost Information: Year of Expenditure (YOE) Project Cost Information:

Preliminary Engineering	\$163,355	Fund Cat	Federal	State	Local	Total
ROW Purchase:	\$833,444	LOCAL			\$5.000.000	\$5,000,000
Construction Engineering:	\$166,689	LOOAL			ψ5,000,000	Ψ5,000,000
Construction Cost:	\$3,333,778	YOE Cost:			\$5,000,000	\$5,000,000
Contingencies:	\$333,378					
Indirect Costs:	\$169,356					
Total Project Cost	\$5,000,000					

TO LIMIT

Total

\$14,200,000

\$14,200,000

# **HOUSTON-GALVESTON MPO** 2011-2014 TRANSPORTATION IMPROVEMENT PROGRAM **LOCALLY FUNDED REGIONALLY SIGNIFICANT FY 2011 PROJECTS**

Fund Cat

LOCAL

YOE Cost:

COUNTY **SPONSOR CSJ NUMBER** STREET MPO ID FROM LIMIT

Grouped Fiscal Year and Sorted by Street and Limits

Local

\$14,200,000

\$14,200,000

PROJECT DESCRIPTION

PHASE LET DATE

SPONSOR ID

FORT BEND

HARRIS COUNTY **HARRIS** 

GENOA RED BLUFF RD

7974 **BAYWOOD DR** B20008 RED BLUFF RD 12/1/2010 C,E,R

WIDEN TO 5-LANE CONCRETE PAVEMENT W/ STORM SEWER

**Total Project Cost Information:** 

Preliminary Engineering \$463,929 **ROW Purchase:** \$2,366,982 Construction Engineering: \$473,396 Construction Cost: \$9,467,929 Contingencies: \$946,793 Indirect Costs: \$480,971 \$14,200,000 **Total Project Cost** 

CITY OF RICHMOND

Year of Expenditure (YOE) Project Cost Information:

Federal

RECONSTRUCT EXISTING 2-LANE ROADWAY TO 3-LANE CURB

& GUTTER WITH STORM SEWER

**GOLFVIEW RD** 10335 FM 762 FB9 RANSOM RD C,E,R 4/1/2011

**Total Project Cost Information:** 

Year of Expenditure (YOE) Project Cost Information:

Preliminary Engineering	\$98,597
ROW Purchase:	\$503,047
Construction Engineering:	\$120,731
Construction Cost:	\$2,012,187
Contingencies:	\$201,219
Indirect Costs:	\$102,219
Total Project Cost	\$3.038.000

Fund C	at Fede	ral State	Local	Total
LOCA	AL		\$3,038,000	\$3,038,000
YOE Cos	st:		\$3,038,000	\$3,038,000

WIDEN TO 4-LANE DIVIDED

**HARRIS** CITY OF HOUSTON

**GREENS RD** 

5030 JOHN F KENNEDY BLVD

N-000664 LEE RD C,E,R 12/3/2010 **Total Project Cost Information:** 

Year of Expenditure (YOE) Project Cost Information:

Total Project Cost	\$11 400 000
Indirect Costs:	\$386,131
Contingencies:	\$760,101
Construction Cost:	\$7,601,013
Construction Engineering:	\$380,051
ROW Purchase:	\$1,900,253
Preliminary Engineering	\$372,450

_	Fund Cat	Federal	State	Local	Total
	LOCAL			\$11,400,000	\$11,400,000
-	YOE Cost:			\$11,400,000	\$11,400,000

**HARRIS** HARRIS COUNTY

GREENS RD W

10104 **CUTTEN RD** B40054 HOLLISTER DR C,E,R 11/1/2009

CONSTRUCT 4-LANE CONCRETE BLVD SECTION W/ STORM **SEWER** 

**Total Project Cost Information:** 

Year of Expenditure (YOE) Project Cost Information:

Preliminary Engineering	\$434,525	Fund Cat	Federal	State	Local	Total
ROW Purchase:	\$2,216,962	LOCAL			\$13.300.000	\$13,300,000
Construction Engineering:	\$443,392	LOCAL			ψ13,300,000	ψ13,300,000
Construction Cost:	\$8,867,849	YOE Cost:			\$13,300,000	\$13,300,000
Contingencies:	\$886,785					
Indirect Costs:	\$450,487					
Total Project Cost	\$13,300,000					

Houston-Galveston Area Council June 30, 2010 SPONSOR ID

## **HOUSTON-GALVESTON MPO** 2011-2014 TRANSPORTATION IMPROVEMENT PROGRAM **LOCALLY FUNDED REGIONALLY SIGNIFICANT FY 2011 PROJECTS**

COUNTY SPONSOR **CSJ NUMBER** STREET MPO ID FROM LIMIT

Grouped Fiscal Year and Sorted by Street and Limits

PROJECT DESCRIPTION

PHASE LET DATE

GALVESTON CITY OF GALVESTON

TO LIMIT

HARBORSIDE DR

11208 IH 45 SH 87 **GAL-FLOOD** C,E,R 10/1/2008 FLOOD MITIGATION STUDY

**Total Project Cost Information:** Year of Expenditure (YOE) Project Cost Information:

Preliminary Engineering \$6,364 **ROW Purchase:** \$32,472 Construction Engineering: \$11,690 Construction Cost: \$129,887 Contingencies: \$12,989 \$6,598 Indirect Costs: Total Project Cost \$200,000

Fund Cat Federal Local Total LOCAL \$200,000 \$200,000 \$200,000 \$200,000 YOE Cost:

**HARRIS HCTRA** 

HARDY TOLL RD

15210 AT LORRAINE ST CONSTRUCT RAILROAD GRADE SEPARATION AT EXISTING **CROSSING** 

Local

Total

С 1/1/2011

**Total Project Cost Information:** 

Year of Expenditure (YOE) Project Cost Information:

Federal

Fund Cat

Preliminary Engineering	\$980,000
ROW Purchase:	\$5,000,000
Construction Engineering:	\$1,000,000
Construction Cost:	\$20,000,000
Contingencies:	\$2,000,000
Indirect Costs:	\$1,016,000
Total Project Cost	\$29,996,000

**HCTRA** 

TOLL	 	\$20,000,000	\$20,000,000
YOE Cost:	 	\$20,000,000	\$20,000,000

State

RELOCATE PASSENGER RAIL LINE INTO ADJACENT RAIL ROW

WIDEN FROM 2-LANE TO 4-LANE RURAL ROADWAY

HARDY TOLL RD 15209 IH 610/SP 548

**BURNETT ST** 

С 1/1/2011 **Total Project Cost Information:** 

**HARRIS** 

Year of Expenditure (YOE) Project Cost Information:

Total Project Cost	\$64,490,000
Indirect Costs:	\$2,540,000
Contingencies:	\$5,000,000
Construction Cost:	\$50,000,000
Construction Engineering:	\$2,000,000
ROW Purchase:	\$2,500,000
Preliminary Engineering	\$2,450,000

_	Fund Cat	Federal	State	Local	Total
- _	TOLL			\$50,000,000	\$50,000,000
- - -	YOE Cost:			\$50,000,000	\$50,000,000

FORT BEND COUNTY HARLEM RD

11659 PLANTATION DR

725 **US 90A** C,E,R 9/1/2010

**Total Project Cost Information:** 

FORT BEND

Year of Expenditure (YOE) Project Cost Information:

Preliminary Engineering	\$340,850
ROW Purchase:	\$1,739,032
Construction Engineering:	\$347,806
Construction Cost:	\$6,956,127
Contingencies:	\$695,613
Indirect Costs:	\$353,371
Total Project Cost	\$10.432.800

· · · · · · · · · · · · · · · · · · ·					
	Fund Cat	Federal	State	Local	Total
	LOCAL			\$10,432,800	\$10,432,800
	YOE Cost:			\$10,432,800	\$10,432,800

June 30, 2010 Houston-Galveston Area Council

COUNTY **SPONSOR CSJ NUMBER** STREET MPO ID FROM LIMIT

Grouped Fiscal Year and Sorted by Street and Limits

PROJECT DESCRIPTION

PHASE LET DATE

SPONSOR ID

14753

FORT BEND FORT BEND COUNTY

HARLEM RD

SH 99

TO LIMIT

726 PLANTATION DR

4/1/2011 С

**Total Project Cost Information:** 

Reconstruct existing 2-lane to 4-lane curb & gutter with open ditch

REMOVE THE EXISTING ASPHALT RD AND CONSTRUCT A

UNDERGROUND STORM SEWER SYSTEM, REMOVE THE

ROADSIDE DITCHES AND INSTALL SIDEWALK.

CONCRETE CURB AND GUTTER ROADWAY, CONSTRUCT AN

drainage.

Year of Expenditure (YOE) Project Cost Information:

Preliminary Engineering \$269,500 **ROW Purchase:** \$1,375,000 Construction Engineering: \$275,000 Construction Cost: \$5,500,000 Contingencies: \$550,000 Indirect Costs: \$279,400

Fund Cat Federal Local Total LOCAL \$5,500,000 \$5,500,000 YOE Cost: \$5,500,000 \$5,500,000

\$8.248.900

**HARRIS** CITY OF PINEY POINT VILLAGE

HEDWIG RD

13654 **BEINHORN** 

06-011-03 SOLDIERS CREEK (N OF SMITHDALE)

5/1/2011 C,E,R **Total Project Cost Information:** 

**Total Project Cost** 

Year of Expenditure (YOE) Project Cost Information:

Preliminary Engineering \$71,400 **ROW Purchase:** \$364,287 Construction Engineering: \$87,429 Construction Cost: \$1,457,147 Contingencies: \$145,715 Indirect Costs: \$74,023

0	Fund Cat	Federal	State	Local	Total
7	LOCAL			\$2,200,000	\$2,200,000
7	YOE Cost:			\$2,200,000	\$2,200,000

\$2,200,000 **Total Project Cost** 

**HARRIS** CITY OF HOUSTON WIDEN TO 4-LANE DIVIDED

HIRSCH RD

5016 **CROSSTIMBERS** 

N-000617 **KELLEY** C,E,R 1/11/2011

**Total Project Cost Information:** Year of Expenditure (YOE) Project Cost Information:

Preliminary Engineering \$479,937 **ROW Purchase:** \$2,448,660 Construction Engineering: \$489,732 Construction Cost: \$9,794,639 Contingencies: \$979,464 Indirect Costs: \$497,568 \$14,690,000

-	LOCAL	 	\$14,690,000	\$14,690,000
-	YOE Cost:	 	\$14,690,000	\$14,690,000

**Total Project Cost HARRIS** HARRIS COUNTY

HOLLISTER/DUNCAN

CONSTRUCT 4-LANE BLVD W/ SEWERS, SIGNALS AND TURN

**LANES** 

7668 FM 1960

B40401 **BOURGEOIS RD** 6/1/2010 C,E,R

Year of Expenditure (YOE) Project Cost Information: **Total Project Cost Information:** 

Preliminary Engineering	\$220,529
ROW Purchase:	\$1,125,150
Construction Engineering:	\$225,030
Construction Cost:	\$4,500,600
Contingencies:	\$450,060
Indirect Costs:	\$228,630
Total Project Cost	\$6,750,000

Total
6,750,000
6,750,000

Houston-Galveston Area Council

COUNTY SPONSOR **CSJ NUMBER** STREET MPO ID FROM LIMIT

Grouped Fiscal Year and Sorted by Street and Limits

PROJECT DESCRIPTION

SPONSOR ID TO LIMIT PHASE LET DATE

CITY OF HOUSTON **HARRIS** HOMESTEAD RD

ENGINEER, DESIGN, ROW, EA & CONSTRUCT GRADE

SEPARATION OVER UNION PACIFIC RR

10028 LEY RD

N-000713 LAURA KOPPE RD

C,E,R 1/1/2011

**Total Project Cost Information:** 

Year of Expenditure (YOE) Project Cost Information:

Preliminary Engineering	\$442,039
ROW Purchase:	\$2,255,301
Construction Engineering:	\$451,060
Construction Cost:	\$9,021,203
Contingencies:	\$902,120
Indirect Costs:	\$458,277
Total Project Cost	\$13,530,000

Fund Cat Federal Local Total LOCAL \$13,530,000 \$13,530,000 \$13,530,000 \$13,530,000 YOE Cost:

**INTERIM ENTRANCE (20%)** 

**HARRIS** CITY OF KATY

0271-04-085 IH 10 W

14743 AT CANE ISLAND PARKWAY

9/1/2010

Year of Expenditure (YOE) Project Cost Information: **Total Project Cost Information:** 

Total Project Cost	\$535 920
Indirect Costs:	\$20,320
Contingencies:	\$40,000
Construction Cost:	\$400,000
Construction Engineering:	\$36,000
ROW Purchase:	\$20,000
Preliminary Engineering	\$19,600

-	Fund Cat	Federal	State	Local	Total
-	LOCAL			\$400,000	\$400,000
-	YOE Cost:			\$400,000	\$400,000

FORT BEND CITY OF KATY

INTERIM EXIT RAMP AND INTERSECTION

0271-05-034 IH 10 W

14752 AT CANE ISLAND PARKWAY

С 9/1/2010

Year of Expenditure (YOE) Project Cost Information: **Total Project Cost Information:** 

Preliminary Engineering	\$78,400
ROW Purchase:	\$80,000
Construction Engineering:	\$96,000
Construction Cost:	\$1,600,000
Contingencies:	\$160,000
Indirect Costs:	\$81,280
Total Project Cost	\$2,095,680

-	Fund Cat	Federal	State	Local	Total
-	LOCAL			\$1,600,000	\$1,600,000
0 0	YOE Cost:			\$1,600,000	\$1,600,000

CONSTRUCT NEW 4-LANE RDWY (IN SECTIONS)

**FORT BEND** CITY OF MISSOURI CITY

INDEPENDENCE BLVD

400 320' E OF GCWA CANAL 749 STAFFORDSHIRE RD

9/1/2010 C,E,R

**Total Project Cost Information:** Year of Expenditure (YOE) Project Cost Information:

Total Project Cost	\$5,334,000
Indirect Costs:	\$180,669
Contingencies:	\$355,647
Construction Cost:	\$3,556,474
Construction Engineering:	\$177,824
ROW Purchase:	\$889,119
Preliminary Engineering	\$174,267

Fund Cat	Federal	State	Local	Total
LOCAL			\$5,334,000	\$5,334,000
YOE Cost:			\$5,334,000	\$5,334,000

June 30, 2010 Houston-Galveston Area Council

COUNTY SPONSOR
CSJ NUMBER STREET
MPO ID FROM LIMIT

Grouped Fiscal Year and Sorted by Street and Limits

PROJECT DESCRIPTION

SPONSOR ID TO LIMIT
PHASE LET DATE

HARRIS HARRIS COUNTY

JACINTO PORT BLVD

SHELDON RD

PENISULA BLVD

C,E 5/1/2011

10619

B20901

TRAFFIC SIGNALIZATION AND RELATED WORK

Year of Expenditure (YOE) Project Cost Information:

 Total Project Cost Information:

 Preliminary Engineering
 \$44,100

 ROW Purchase:
 \$0

 Construction Engineering:
 \$81,000

 Construction Cost:
 \$900,000

 Contingencies:
 \$90,000

 Indirect Costs:
 \$45,720

 Total Project Cost
 \$1,160,820

 Fund Cat
 Federal
 State
 Local
 Total

 LOCAL
 -- -- \$900,000
 \$900,000

 YOE Cost:
 -- -- \$900,000
 \$900,000

**CONSTRUCT 4-LANE DIVIDED** 

HARRIS CITY OF HOUSTON

KIRBY DR

5011 HOLMES RD N-000594 REED RD C,E,R 1/1/2011

**Total Project Cost Information:** 

Year of Expenditure (YOE) Project Cost Information:

Preliminary Engineering	\$282,670
ROW Purchase:	\$1,442,192
Construction Engineering:	\$288,438
Construction Cost:	\$5,768,769
Contingencies:	\$576,877
Indirect Costs:	\$293,053
Total Project Cost	\$8.652.000

 Fund Cat
 Federal
 State
 Local
 Total

 LOCAL
 -- -- \$8,652,000
 \$8,652,000

 YOE Cost:
 -- -- \$8,652,000
 \$8,652,000

**RECONSTRUCT 2-LANE RDWY** 

otal Project Cost \$8,652,000

HARRIS CITY OF HOUSTON

LAKESHORE DR

9178 NASA RD 1

**TALLOWOOD** 

C,E,R 9/1/2010 **Total Project Cost Information:** 

Year of Expenditure (YOE) Project Cost Information:

Preliminary Engineering	\$68,155
ROW Purchase:	\$347,728
Construction Engineering:	\$83,455
Construction Cost:	\$1,390,913
Contingencies:	\$139,091
Indirect Costs:	\$70,658
Total Project Cost	\$2,100,000

Fund Cat	Federal	State	Local	Total
LOCAL			\$2,100,000	\$2,100,000
YOE Cost:			\$2,100,000	\$2,100,000

**CONSTRUCT HIKE & BIKE** 

GALVESTON CITY OF LEAGUE CITY

LEACHE CITY DRWY

LEAGUE CITY PKWY

2221 IH 45

**BAY AREA BLVD** 

C,E,R 1/1/2010

**Total Project Cost Information:** 

Year of Expenditure (YOE) Project Cost Information:

-	
Preliminary Engineering	\$11,850
ROW Purchase:	\$12,091
Construction Engineering:	\$21,764
Construction Cost:	\$241,827
Contingencies:	\$24,183
Indirect Costs:	\$12,285
Total Project Cost	\$324,000

)	Fund Cat	Federal	State	Local	Total
	LOCAL			\$324,000	\$324,000
-	YOE Cost:			\$324,000	\$324,000
_					

Houston-Galveston Area Council

Local

Total

SPONSOR ID

## **HOUSTON-GALVESTON MPO** 2011-2014 TRANSPORTATION IMPROVEMENT PROGRAM **LOCALLY FUNDED REGIONALLY SIGNIFICANT FY 2011 PROJECTS**

COUNTY SPONSOR **CSJ NUMBER** STREET MPO ID FROM LIMIT

Grouped Fiscal Year and Sorted by Street and Limits

PROJECT DESCRIPTION

PHASE LET DATE

FORT BEND CITY OF SUGAR LAND

TO LIMIT

LEXINGTON BLVD

437 UNIVERSITY BLVD

ST0207 OXBOW DR C,E,R 4/1/2011

CONSTRUCT THE 1/2 BRIDGE OVER DITCH H

**Total Project Cost Information:** 

Preliminary Engineering	\$73,656
ROW Purchase:	\$375,798
Construction Engineering:	\$90,192
Construction Cost:	\$1,503,192
Contingencies:	\$150,319
Indirect Costs:	\$76,362
Total Project Cost	\$2,269,520

Year of Expenditure (YOE) Project Cost Information:

Federal

LOCAL \$2,269,520 \$2,269,520 YOE Cost: \$2,269,520 \$2,269,520

CONCRETE RD WITH CURBS, SIDEWALKS AND

ROW, ENGINEER AND CONSTRUCT 4-LANE UNDIVIDED

Fund Cat

**HARRIS** CITY OF HOUSTON

LITTLE YORK RD W

14519 ALABONSON RD N-000687-01-3 T C JESTER BLVD

12/1/2008 C,E,R **Total Project Cost Information:** 

Year of Expenditure (YOE) Project Cost Information:

Preliminary Engineering	\$196,026
ROW Purchase:	\$1,000,133
Construction Engineering:	\$200,027
Construction Cost:	\$4,000,533
Contingencies:	\$400,053
Indirect Costs:	\$203,227
Total Project Cost	000 000 92

YOE Cost:			\$6,000,000	\$6,000,000
LOCAL			\$6,000,000	\$6,000,000
Fund Cat	Federal	State	Local	Total

**UNDERGROUND UTILITIES** 

CITY OF HOUSTON

MAIN STREET CORRIDOR

MAIN STREET CORRIDOR REVITALIZATION: PHASE 3 -

PEDESTRIAN & TRANSIT IMPROVEMENTS IMPLEMENTATION

AT BLODGETT ST 11997

C,E,R 12/1/2007 **Total Project Cost Information:** 

**HARRIS** 

Year of Expenditure (YOE) Project Cost Information:

Preliminary Engineering	\$67,339	
ROW Purchase:	\$68,713	
Construction Engineering:	\$82,455	
Construction Cost:	\$1,374,256	
Contingencies:	\$137,426	
Indirect Costs:	\$69,812	
Total Project Cost	\$1,800,000	

.	Fund Cat	Federal	State	Local	Total
-	LOCAL			\$1,800,000	\$1,800,000
	YOE Cost:			\$1,800,000	\$1,800,000

**HARRIS** CITY OF HOUSTON

MARKET ST

11859 **LOCKWOOD** N-000773 WAYSIDE DR 1/1/2009 C,E,R

ENGINEERING AND CONSTRUCTION OF FOUR LANE BUSINESS/COLLECTOR CONCRETE ROADWAY WITH CURBS, SIDEWALKS STREET LIGHTING, UTILITIES ON EXISTING ROW

**Total Project Cost Information:** 

rotar i rojoot ooot iinormationi		Tour of Exponential (ToE) Troject Coot information				
Preliminary Engineering	\$196,026	Fund Cat	Federal	State	Local	Total
ROW Purchase:	\$1,000,133	LOCAL			\$6.000.000	\$6,000,000
Construction Engineering:	\$200,027	LOOAL			ΨΟ,ΟΟΟ,ΟΟΟ	ψ0,000,000
Construction Cost:	\$4,000,533	YOE Cost:			\$6,000,000	\$6,000,000
Contingencies:	\$400,053					
Indirect Costs:	\$203,227					
Total Project Cost	\$6,000,000					

TO LIMIT

Total

\$2,231,000

\$2,231,000

# **HOUSTON-GALVESTON MPO** 2011-2014 TRANSPORTATION IMPROVEMENT PROGRAM **LOCALLY FUNDED REGIONALLY SIGNIFICANT FY 2011 PROJECTS**

Fund Cat

LOCAL

YOE Cost:

COUNTY **SPONSOR CSJ NUMBER** STREET MPO ID FROM LIMIT

Grouped Fiscal Year and Sorted by Street and Limits

Local

\$2,231,000

\$2,231,000

PROJECT DESCRIPTION

PHASE LET DATE

SPONSOR ID

13636

CITY OF HOUSTON **HARRIS** MASON PARK

TIPS ST @ EVERGREEN DR

F-0616 75TH ST C,E,R 2/28/2010

CONSTRUCT PEDESTRIAN BRIDGE OVER BRAYS BAYOU AND CONNECT TO EXISTING OFF-ROAD SHARED USE PATHS ON BAYOU GREENWAY LINKING THREE OF THE TOP 12 DISTRICT AREAS OF THE H-GAC PEDESTRIAN AND BICYCLE SPECIAL

DISTRICTS STUDY

**Total Project Cost Information:** 

Preliminary Engineering	\$0
ROW Purchase:	\$0
Construction Engineering:	\$0
Construction Cost:	\$1,938,651
Contingencies:	\$193,865
Indirect Costs:	\$98,483
Total Project Cost	\$2,231,000

Year of Expenditure (YOE) Project Cost Information:

Federal

WIDEN TO 4-LANE CONCRETE BLVD SECTION W/ STORM

**HARRIS** HARRIS COUNTY

MASON RD

13859 SCHIEL RD

B30420 3000' N OF SCHIEL RD

6/1/2010 C,E,R **Total Project Cost Information:** 

Year of Expenditure (YOE) Project Cost Information:

**SEWER** 

Preliminary Engineering	\$116,837
ROW Purchase:	\$596,105
Construction Engineering:	\$143,065
Construction Cost:	\$2,384,422
Contingencies:	\$238,442
Indirect Costs:	\$121,129
Total Project Cost	\$3 600 000

Fund Cat	Federal	State	Local	Total
LOCAL			\$3,600,000	\$3,600,000
YOE Cost:			\$3,600,000	\$3,600,000

CONSTRUCT 4-LANE CONCRETE CURB&GUTTER ROADWAY PARTIALLY IN NEW LOCATION

FORT BEND FORT BEND COUNTY

MASON RD

11658 SH 99 735 FM 359 C,E,R 1/1/2011

**Total Project Cost Information:** 

Year of Expenditure (YOE) Project Cost Information:

Preliminary Engineering	\$311,691
ROW Purchase:	\$1,590,262
Construction Engineering:	\$318,052
Construction Cost:	\$6,361,048
Contingencies:	\$636,105
Indirect Costs:	\$323,141
Total Project Cost	\$9,540,300

	YOE Cost:			\$9,540,300	\$9,540,300
	LOCAL			\$9,540,300	\$9,540,300
.	Fund Cat	Federal	State	Local	Total

**HARRIS** CITY OF HOUSTON

MEMORIAL PARK SHARED-USE PATH

S SIDE OF MEMORIAL PARK N SIDE OF MEMORIAL PARK

3/31/2010 C.E.R

13638

CONSTRUCT NEW 300 FT BRIDGE AND 500 FT OF SHARED USE PATH CROSSING MEMORIAL DRIVE

**Total Project Cost Information:** 

Year of Expenditure (YOE) Project Cost Information:

Preliminary Engineering	\$67,189	Fund Cat	Federal	State	Local	Total
ROW Purchase:	\$68,560	LOCAL			\$1.796.000	\$1,796,000
Construction Engineering:	\$82,272	LOCAL			Ψ1,790,000	Ψ1,790,000
Construction Cost:	\$1,371,202	YOE Cost:			\$1,796,000	\$1,796,000
Contingencies:	\$137,120					
Indirect Costs:	\$69,657					
Total Project Cost	\$1,796,000					

Houston-Galveston Area Council

13667

## **HOUSTON-GALVESTON MPO** 2011-2014 TRANSPORTATION IMPROVEMENT PROGRAM **LOCALLY FUNDED REGIONALLY SIGNIFICANT FY 2011 PROJECTS**

COUNTY **SPONSOR** CSJ NUMBER STREET MPO ID FROM LIMIT

Grouped Fiscal Year and Sorted by Street and Limits

PROJECT DESCRIPTION

SPONSOR ID TO LIMIT PHASE LET DATE

**HARRIS** CITY OF HOUSTON

MKT/SP SPUR

ACQUISITON OF ABANDONED MKT/SP RAILWAY SPUR CURRENTLY OWNED BY TXDOT CONNECTS TO EXISTING BIKEWAYS AND PRESERVES THE CORRIDOR FOR IH 610 ALONG 7TH ST PEDESTRIAN AND CYCLISTS USE

IH 45 ALONG SPRING ST

C,E,R 6/30/2008

Year of Expenditure (YOE) Project Cost Information: **Total Project Cost Information:** 

Preliminary Engineering	\$103,855
ROW Purchase:	\$105,974
Construction Engineering:	\$127,169
Construction Cost:	\$2,119,484
Contingencies:	\$211,948
Indirect Costs:	\$107,670
Total Project Cost	\$2 776 100

Fund Cat Federal Local Total LOCAL \$2,776,100 \$2,776,100 \$2,776,100 YOE Cost: \$2,776,100

EXPAND EXISTING 2 LANE ASPHALT TO 4 LANE CONCRETE

BLVD WITH CURB AND GUTTER AND STORM SEWERS

**HARRIS** HARRIS COUNTY

MORTON RANCH RD

7478 WILLIAMETTE DR B30312 MASON RD 3/1/2010 C,E,R

**Total Project Cost Information:** Year of Expenditure (YOE) Project Cost Information:

Preliminary Engineering	\$186,225
ROW Purchase:	\$950,127
Construction Engineering:	\$190,025
Construction Cost:	\$3,800,507
Contingencies:	\$380,051
Indirect Costs:	\$193,066
Total Project Cost	\$5,700,000

Fund Cat	Federal	State	Local	Total
LOCAL			\$5,700,000	\$5,700,000
YOE Cost:			\$5,700,000	\$5,700,000
	LOCAL	LOCAL	LOCAL	LOCAL \$5,700,000

CONSTRUCT 4-LANE BLVD SECTION W/ STORM SEWER **DRAINAGE** 

**HARRIS** HARRIS COUNTY

MORTON RD

239 MASON RD

RAINTREE VILLAGE DR B30031

C,E,R 6/1/2009

Year of Expenditure (YOE) Project Cost Information: **Total Project Cost Information:** 

Preliminary Engineering	\$152,537
ROW Purchase:	\$778,249
Construction Engineering:	\$186,780
Construction Cost:	\$3,112,995
Contingencies:	\$311,300
Indirect Costs:	\$158,140
Total Project Cost	\$4,700,000

Total	Local	State	Federal	Fund Cat
\$4,700,000	\$4,700,000			LOCAL
\$4,700,000	\$4,700,000			YOE Cost:

**HARRIS** HARRIS COUNTY

MUESCHKE RD

LITTLE CYPRESS CREEK SANDY HILL CIRCLE

6/1/2010 C,E,R

13869

B30507

Reconstruct 2-lane asphalt w/ 4-lane concrete, CURB & GUTTER w/STORM SEWER, INCLUDING 2 BRIDGES - 5,300'

**Total Project Cost Information:** 

-		-	• , ,			
Preliminary Engineering	\$245,033	Fund Cat	Federal	State	Local	Total
ROW Purchase:	\$1,250,167	LOCAL			\$7.500.000	\$7,500,000
Construction Engineering:	\$250,033	EOOAL			Ψ1,500,000	Ψ1,300,000
Construction Cost:	\$5,000,667	YOE Cost:			\$7,500,000	\$7,500,000
Contingencies:	\$500,067					
Indirect Costs:	\$254,034					
Total Project Cost	\$7,500,000					

COUNTY **SPONSOR CSJ NUMBER** STREET MPO ID FROM LIMIT

Grouped Fiscal Year and Sorted by Street and Limits

PROJECT DESCRIPTION

PHASE LET DATE

SPONSOR ID

**HARRIS** HARRIS COUNTY

MUESCHKE RD

RECONSTRUCT 2-LANE ASPHALT W/ 4-LANE CONCRETE, CURB & GUTTER W/STORM SEWER, BRIDGES - 4,500'

13870 WILKS DR

B30520 LITTLE CYPRESS CREEK

TO LIMIT

C,E,R 6/1/2010

**Total Project Cost Information:** 

Year of Expenditure (YOE) Project Cost Information:

**SHOULDERS** 

Preliminary Engineering	\$152,537
ROW Purchase:	\$778,249
Construction Engineering:	\$186,780
Construction Cost:	\$3,112,995
Contingencies:	\$311,300
Indirect Costs:	\$158,140
Total Project Cost	\$4.700.000

Fund Cat	Federal	State	Local	Total
LOCAL			\$4,700,000	\$4,700,000
YOE Cost:			\$4,700,000	\$4,700,000

REHAB EXISTING 2-LANE RURAL ROADWAY AND ADD

FORT BEND FORT BEND COUNTY

OLD RICHMOND RD

13757 FM 1464 SH<sub>6</sub> 728,729,730 4/1/2011

**Total Project Cost Information:** Year of Expenditure (YOE) Project Cost Information:

Preliminary Engineering	\$0
ROW Purchase:	\$0
Construction Engineering:	\$0
Construction Cost:	\$21,500,000
Contingencies:	\$0
Indirect Costs:	\$0
Total Business Const	#04 F00 000

Fund Cat	Federal	State	Local	Total
LOCAL			\$21,500,000	\$21,500,000
YOE Cost:			\$21,500,000	\$21,500,000

Total Project Cost \$21.500.000

**HARRIS** CITY OF HOUSTON WIDEN TO 4-LANE DIVIDED

PARKER RD

5040 HARDY TOLL RD

N-000708 US 59 C,E,R 9/1/2010

**Total Project Cost Information:** Year of Expenditure (YOE) Project Cost Information:

Preliminary Engineering	\$362,093
ROW Purchase:	\$1,847,413
Construction Engineering:	\$369,483
Construction Cost:	\$7,389,652
Contingencies:	\$738,965
Indirect Costs:	\$375,394
Total Project Cost	\$11 083 000

_	Fund Cat	Federal	State	Local	Total
-	LOCAL			\$11,083,000	\$11,083,000
-	YOE Cost:			\$11,083,000	\$11,083,000

Total Project Cost **HARRIS** CITY OF PASADENA

PASADENA BLVD/STRAWBERRY RD

DESIGN, ACQUIRE ROW & WIDEN TO 6-LANE DIVIDED ROADWAY INCLUDING DRAINAGE AND SIGNALS AT SH 225

AND JACKSON

10537 SH 225 S043 JACKSON ST 9/12/2009 C,E,R

**Total Project Cost Information:** Year of Expenditure (YOE) Project Cost Information:

Preliminary Engineering	\$166,622	Fund Cat	Federal	State	Local	Total
ROW Purchase:	\$850,113	LOCAL			\$5.100.000	¢5 100 000
Construction Engineering:	\$170,023	LUCAL	<b></b>		\$5,100,000	\$5,100,000
Construction Cost:	\$3,400,453	YOE Cost:			\$5,100,000	\$5,100,000
Contingencies:	\$340,045					
Indirect Costs:	\$172,743					
Total Project Cost	\$5,100,000					

Houston-Galveston Area Council

PHASE

8000

B40503

C,E,R

## **HOUSTON-GALVESTON MPO** 2011-2014 TRANSPORTATION IMPROVEMENT PROGRAM **LOCALLY FUNDED REGIONALLY SIGNIFICANT FY 2011 PROJECTS**

COUNTY SPONSOR **CSJ NUMBER STREET** MPO ID FROM LIMIT SPONSOR ID TO LIMIT

Grouped Fiscal Year and Sorted by Street and Limits

PROJECT DESCRIPTION

HARRIS COUNTY **HARRIS** 

> PERRY RD SH 249 MILLS RD

6/1/2010

LET DATE

WIDEN TO 4-LANE UNDIVIDED PAVEMENT

**Total Project Cost Information:** 

Year of Expenditure (YOE) Project Cost Information:

Preliminary Engineering	\$129,819
ROW Purchase:	\$662,339
Construction Engineering:	\$158,961
Construction Cost:	\$2,649,358
Contingencies:	\$264,936
Indirect Costs:	\$134,587
Total Project Cost	\$4,000,000

Fund Cat Federal Local Total LOCAL \$4,000,000 \$4,000,000 \$4,000,000 \$4,000,000 YOE Cost:

FORT BEND FORT BEND COUNTY

PITTS RD

AT US 90A

13758 FB43

11005

C,E,R 1/1/2011

**APPROACHES** 

**Total Project Cost Information:** 

Year of Expenditure (YOE) Project Cost Information:

Total Project Cost	\$250,000
Indirect Costs:	\$9,479
Contingencies:	\$18,660
Construction Cost:	\$186,595
Construction Engineering:	\$16,794
ROW Purchase:	\$9,330
Preliminary Engineering	\$9,143

Fund Cat	Federal	State	Local	Total
LOCAL			\$250,000	\$250,000
YOE Cost:			\$250,000	\$250,000

**HARRIS** UPTOWN HOUSTON DISTRICT

POST OAK BLVD

IH 610

UPT-7 RICHMOND AVE

4/1/2011 C,E,R

RECONSTRUCT ROADWAY IN CONJUNCTION WITH

CONSTRUCT TURN LANES ON BOTH US 90A AND PITTS ROAD

IMPLEMENTATION OF LRT

**Total Project Cost Information:** 

Year of Expenditure (YOE) Project Cost Information:

Preliminary Engineering	\$986,710
ROW Purchase:	\$5,034,233
Construction Engineering:	\$805,477
Construction Cost:	\$20,136,931
Contingencies:	\$2,013,693
Indirect Costs:	\$1,022,956
Total Project Cost	\$30,000,000

-	LOCAL	 	\$30,000,000	\$30,000,000
_	YOE Cost:	 	\$30,000,000	\$30,000,000

FORT BEND CITY OF MISSOURI CITY

QUAIL VALLEY DR E

10785 CARTWRIGHT RD

HILTON HEAD DR

C,E,R 2/1/2011 PAVEMENT RECONSTRUCTION

**Total Project Cost Information:** 

<b>Total Project Cost</b>	\$1,740,000
Indirect Costs:	\$58,546
Contingencies:	\$115,247
Construction Cost:	\$1,152,471
Construction Engineering:	\$69,148
ROW Purchase:	\$288,118
Preliminary Engineering	\$56,471

Fund Cat	Federal	State	Local	Total
LOCAL			\$1,740,000	\$1,740,000
YOE Cost:			\$1,740,000	\$1,740,000

TO LIMIT

# HOUSTON-GALVESTON MPO 2011-2014 TRANSPORTATION IMPROVEMENT PROGRAM LOCALLY FUNDED REGIONALLY SIGNIFICANT FY 2011 PROJECTS

COUNTY SPONSOR
CSJ NUMBER STREET
MPO ID FROM LIMIT

Grouped Fiscal Year and Sorted by Street and Limits

PROJECT DESCRIPTION

PHASE LET DATE

SPONSOR ID

**HARRIS** 

14253

HARRIS COUNTY

REPSDORPH RD

RECONSTRUCT 4-LANE CONCRETE UNDIVIDED BLVD W/C&G AND STORM SEWER

14230 E. NASA PKWY B20213 1.2 MILES NORTH

C,E,R 12/1/2009 **Total Project Cost Information:** 

Year of Expenditure (YOE) Project Cost Information:

Preliminary Engineering	\$277,704
ROW Purchase:	\$1,416,856
Construction Engineering:	\$283,371
Construction Cost:	\$5,667,422
Contingencies:	\$566,742
Indirect Costs:	\$287,905
Total Project Cost	\$8.500.000

 Fund Cat
 Federal
 State
 Local
 Total

 LOCAL
 -- -- \$8,500,000
 \$8,500,000

 YOE Cost:
 -- -- \$8,500,000
 \$8,500,000

RECONSTRUCT CONCRETE BLVD (PARTIALLY ON NEW LOCATION)

REPSDORPH RD

REPSDORPH RD CIRCLE

HARRIS COUNTY

B20214 SH 146 C,E,R 12/1/2009

**Total Project Cost Information:** 

Year of Expenditure (YOE) Project Cost Information:

Preliminary Engineering	\$84,382
ROW Purchase:	\$430,521
Construction Engineering:	\$103,325
Construction Cost:	\$1,722,082
Contingencies:	\$172,208
Indirect Costs:	\$87,482
Total Project Cost	\$2,600,000

Fund Cat	Federal	State	Local	Total
LOCAL			\$2,600,000	\$2,600,000
YOE Cost:			\$2,600,000	\$2,600,000

WIDEN FROM 4 TO 6 LANES

MONTGOMERY MONTGOMERY COUNTY

RESEARCH FOREST DR

12589 GOSLING RD 136 KUYKENDAHL RD

C,E,R 1/1/2009 **Total Project Cost Information:** 

Year of Expenditure (YOE) Project Cost Information:

Preliminary Engineering	\$149,551
ROW Purchase:	\$763,015
Construction Engineering:	\$183,124
Construction Cost:	\$3,052,060
Contingencies:	\$305,206
Indirect Costs:	\$155,045
Total Project Cost	\$4,608,000

Fund Cat	Federal	State	Local	Total
LOCAL			\$4,608,000	\$4,608,000
YOE Cost:			\$4,608,000	\$4,608,000

HARRIS DOWNTOWN MANAGEMENT DISTRICT

RUNNELS ST

11705 MCKEE ST 2025-4 WASHINGTON C,E,R 1/1/2009 ENGINEERING AND ROW ACQUISITION AND CONSTRUCTION OF NEW COLLECTOR ROADWAY WITH TWO LANES IN EACH DIRECTION AND SIGNALIZED INTERSECTIONS

Total Project Cost Information:

Preliminary Engineering	\$163,355	
ROW Purchase:	\$833,444	-
Construction Engineering:	\$166,689	=
Construction Cost:	\$3,333,778	
Contingencies:	\$333,378	
Indirect Costs:	\$169,356	
Total Project Cost	\$5,000,000	

Fund Cat	Federal	State	Local	Total
LOCAL			\$5,000,000	\$5,000,000
YOE Cost:			\$5,000,000	\$5,000,000

SPONSOR ID

PHASE

## **HOUSTON-GALVESTON MPO** 2011-2014 TRANSPORTATION IMPROVEMENT PROGRAM **LOCALLY FUNDED REGIONALLY SIGNIFICANT FY 2011 PROJECTS**

COUNTY **SPONSOR CSJ NUMBER** STREET MPO ID FROM LIMIT

Grouped Fiscal Year and Sorted by Street and Limits

PROJECT DESCRIPTION

CITY OF HOUSTON **HARRIS** 

SAMPSON ST

RECONSTRUCT EXISTING CONCRETE RDWY, INCL. ACQUISITION & ENGR OF 3 CONCRETE RDWY W/ PARKING CURBS, SIDEWALKS, STREET LIGHTING & UNDERGROUND

UTILITIES

10025 NAVIGATION BLVD N-000717 POLK ST

TO LIMIT

LET DATE

C,E,R 1/1/2011

**Total Project Cost Information:** 

Year of Expenditure (YOE) Project Cost Information:

Preliminary Engineering	\$129,819
ROW Purchase:	\$662,339
Construction Engineering:	\$158,961
Construction Cost:	\$2,649,358
Contingencies:	\$264,936
Indirect Costs:	\$134,587
Total Project Cost	\$4,000,000

Fund Cat Federal Local Total LOCAL \$4,000,000 \$4,000,000 YOE Cost: \$4,000,000 \$4,000,000

**HARRIS** HARRIS COUNTY

SAUMS RD

WIDEN TO 5-LANE ASPHALT PAVEMENT SECTION W/ STORM

**SEWER** 

7649 W OF HCFD UNIT U101-02-00 (W OF GREENHOUSE)

B30503 COH C/L 9/14/2010 C,E,R

**Total Project Cost Information:** 

Year of Expenditure (YOE) Project Cost Information:

Preliminary Engineering	\$42,191
ROW Purchase:	\$215,260
Construction Engineering:	\$51,662
Construction Cost:	\$861,041
Contingencies:	\$86,104
Indirect Costs:	\$43,741
Total Project Cost	\$1,300,000

-	Fund Cat	Federal	State	Local	Total
-	LOCAL			\$1,300,000	\$1,300,000
-	YOE Cost:			\$1,300,000	\$1,300,000

WIDEN TO 5-LANE CONCRETE PAVEMENT W/STORM SEWER **DRAINAGE** 

**HARRIS** CITY OF LA PORTE

> SENS RD NHST

B20211 SPENCER HWY

C,E,R 9/1/2008 **Total Project Cost Information:** 

4000

**HARRIS** 

Year of Expenditure (YOE) Project Cost Information:

Preliminary Engineering	\$271,169
ROW Purchase:	\$1,383,518
Construction Engineering:	\$276,704
Construction Cost:	\$5,534,071
Contingencies:	\$553,407
Indirect Costs:	\$281,131
Total Project Cost	\$8,300,000

	Fund Cat	Federal	State	Local	Total
_	LOCAL			\$8,300,000	\$8,300,000
_	YOE Cost:			\$8,300,000	\$8,300,000

HARRIS COUNTY

SENS RD

WIDEN TO 5-LANE CONCRETE PAVEMENT W/STORM SEWER **DRAINAGE** 

13873 SH 225 B20212 NHST 12/1/2009 C,E,R

**Total Project Cost Information:** 

Preliminary Engineering	\$87,628	Fund Cat	Federal	State	Local	Total
ROW Purchase:	\$447,079	LOCAL			\$2,700,000	\$2,700,000
Construction Engineering:	\$107,299	LOCAL			Ψ2,700,000	Ψ2,700,000
Construction Cost:	\$1,788,316	YOE Cost:			\$2,700,000	\$2,700,000
Contingencies:	\$178,832					
Indirect Costs:	\$90,846					
Total Project Cost	\$2,700,000					

COUNTY **SPONSOR CSJ NUMBER** STREET MPO ID FROM LIMIT

Grouped Fiscal Year and Sorted by Street and Limits

PROJECT DESCRIPTION

PHASE LET DATE

SPONSOR ID

PORT OF HOUSTON AUTHORITY **HARRIS** 

CONSTRUCT EB EXIT

SH 146

TO LIMIT

10456 PORT RD

3.9 OPT 1 ACCESS RD & OLD SH 146

C,E,R 10/1/2009

Year of Expenditure (YOE) Project Cost Information: **Total Project Cost Information:** 

Preliminary Engineering	\$93,169
ROW Purchase:	\$475,351
Construction Engineering:	\$114,084
Construction Cost:	\$1,901,404
Contingencies:	\$190,140
Indirect Costs:	\$96,591
Total Project Cost	\$2,870,740

Fund Cat Federal Local Total LOCAL \$2,870,740 \$2,870,740

\$2,870,740 \$2,870,740 YOE Cost:

MONTGOMERY TXDOT HOUSTON DISTRICT

3538-01-030 SH 242

13513 AT IH 45 CONSTRUCT ELECTRONICALLY TOLLED DIRECT

CONNECTORS FROM WB SH

242 TO SB IH 45 & NB IH 45 TO WB SH 242 (PTF)

С 8/1/2011

Year of Expenditure (YOE) Project Cost Information: **Total Project Cost Information:** 

<b>Total Project Cost</b>	\$36,499,133
Indirect Costs:	\$1,236,269
Contingencies:	\$2,433,600
Construction Cost:	\$24,336,000
Construction Engineering:	\$1,216,800
ROW Purchase:	\$6,084,000
Preliminary Engineering	\$1,192,464

Total
\$22,900,000
\$1,436,000
\$24,336,000

MONTGOMERY MONTGOMERY COUNTY

3538-01-038 SH 242 14714 AT IH 45 CONSTRUCT DIRECT CONNECTOR NB IH 45 TO EB SH 242

С 8/1/2011

**Total Project Cost Information:** Year of Expenditure (YOE) Project Cost Information:

Preliminary Engineering	\$416,500
ROW Purchase:	\$2,125,000
Construction Engineering:	\$425,000
Construction Cost:	\$8,500,000
Contingencies:	\$850,000
Indirect Costs:	\$431,800
Total Project Cost	\$12,748,300

Fund Cat	Federal	State	Local	Total
LOCAL			\$8,500,000	\$8,500,000
YOE Cost:			\$8,500,000	\$8,500,000

**MULTIPLE BRAZORIA COUNTY** 

SH 288

15216 BW 8

SH 99

Ε 1/1/2011 **DESIGN 4 TOLL LANES WITH GRADE SEPARATIONS** 

**Total Project Cost Information:** Year of Expenditure (YOE) Project Cost Information:

Preliminary Engineering	\$50,000,000
ROW Purchase:	\$0
Construction Engineering:	\$0
Construction Cost:	\$0
Contingencies:	\$5,000,000
Indirect Costs:	\$2,540,000
Total Project Cost	\$57.540.000

Fund Cat	Federal	State	Local	Total
TOLL			\$50,000,000	\$50,000,000
YOE Cost:			\$50,000,000	\$50,000,000

Houston-Galveston Area Council

SPONSOR ID

0188-04-046

## **HOUSTON-GALVESTON MPO** 2011-2014 TRANSPORTATION IMPROVEMENT PROGRAM **LOCALLY FUNDED REGIONALLY SIGNIFICANT FY 2011 PROJECTS**

COUNTY SPONSOR **CSJ NUMBER** STREET MPO ID FROM LIMIT

Grouped Fiscal Year and Sorted by Street and Limits

PROJECT DESCRIPTION

PHASE LET DATE

**BRAZORIA BRAZORIA COUNTY** 

TO LIMIT

OVERLAY AND WIDEN FROM 2 TO 4-LANES SH 36

14713 N OF CR 348

S OF CR 310 IN CITY OF BRAZORIA

С 12/1/2010

#### **Total Project Cost Information:**

## Year of Expenditure (YOE) Project Cost Information:

Preliminary Engineering	\$199,332
ROW Purchase:	\$1,017,000
Construction Engineering:	\$244,080
Construction Cost:	\$4,068,000
Contingencies:	\$406,800
Indirect Costs:	\$206,654
Total Project Cost	\$6,141,866

Fund Cat Federal Local Total **PTF** \$4,068,000 \$4,068,000 \$4,068,000 \$4,068,000 YOE Cost:

SEG F-2: DESIGN 4-LANE TOLLWAY WITH NON-CONTINUOUS

SEG F-1: DESIGN 4-LANE TOLLWAY WITH NONCONTINUOUS TWO 2-LANE FRONTAGE ROADS AND INTERCHANGES

TWO 2-LANE FRONTAGE ROADS AND INTERCHANGES

**HARRIS HCTRA** 

SH 99

15206 SH 249 IH 45 N

Е 9/1/2010

**Total Project Cost Information:** 

Year of Expenditure (YOE) Project Cost Information:

Preliminary Engineering	\$30,000,000
ROW Purchase:	\$0
Construction Engineering:	\$0
Construction Cost:	\$0
Contingencies:	\$3,000,000
Indirect Costs:	\$1,524,000
Total Project Cost	\$34 524 000

	Fund Cat	Federal	State	Local	Total
_	TOLL			\$30,000,000	\$30,000,000
_	YOE Cost:			\$30,000,000	\$30,000,000

**HARRIS HCTRA** 

15205

SH 99 US 290

SH 249

Ε 9/1/2010 **Total Project Cost Information:** 

Year of Expenditure (YOE) Project Cost Information:

Preliminary Engineering	\$30,000,000
ROW Purchase:	\$0
Construction Engineering:	\$0
Construction Cost:	\$0
Contingencies:	\$3,000,000
Indirect Costs:	\$1,524,000
Total Project Cost	\$34,524,000

	Fund Cat	Federal	State	Local	Total
-	TOLL			\$30,000,000	\$30,000,000
	YOE Cost:			\$30,000,000	\$30,000,000
_	TOE COST			φ30,000,000	φ30,000,00

CONSTRUCT NEW 4-LANE PRINCIPAL ARTERIAL

CITY OF TEXAS CITY

SHOAL POINT ACCESS RD

7615 LP 197

**GALVESTON** 

SOUTHERN END TERMINAL SITE

C,E,R 3/1/2009

**Total Project Cost Information:** 

Year of Expenditure (YOE) Project Cost Information:

Preliminary Engineering	\$822,258
ROW Purchase:	\$4,195,194
Construction Engineering:	\$671,231
Construction Cost:	\$16,780,776
Contingencies:	\$1,678,078
Indirect Costs:	\$852,463
Total Project Cost	\$25,000,000

•	, , ,			
Fund Cat	Federal	State	Local	Total
LOCAL			\$25,000,000	\$25,000,000
YOE Cost:			\$25,000,000	\$25,000,000

June 30, 2010

COUNTY **SPONSOR CSJ NUMBER** STREET MPO ID FROM LIMIT

Grouped Fiscal Year and Sorted by Street and Limits

PROJECT DESCRIPTION

PHASE LET DATE

**FORT BEND** CITY OF MISSOURI CITY

TO LIMIT

SIENNA PKWY

AT SIENNA RANCH

ADDITION OF NB DUAL LEFT TURN LANE AND CHANNELIZED EB RIGHT TURN LANE WITH ACCELERATION LANE ON SIENNA

RANCH ROAD

13738 I-18

SPONSOR ID

C,E,R 9/1/2010

**Total Project Cost Information:** 

Year of Expenditure (YOE) Project Cost Information:

Preliminary Engineering	\$22,675
ROW Purchase:	\$23,138
Construction Engineering:	\$41,648
Construction Cost:	\$462,756
Contingencies:	\$46,276
Indirect Costs:	\$23,508
Total Project Cost	\$620,000

Fund Cat Federal Local Total \$620,000 LOCAL \$620,000 \$620,000 \$620,000 YOE Cost:

**EXTEND 4-LANE ROADWAY** 

FORT BEND CITY OF MISSOURI CITY

SIENNA PKWY

12380 WATERS LAKE BLVD

I-17 FM 521 C,E,R 9/1/2010 **Total Project Cost Information:** 

Year of Expenditure (YOE) Project Cost Information:

Preliminary Engineering	\$501,043
ROW Purchase:	\$2,556,341
Construction Engineering:	\$511,268
Construction Cost:	\$10,225,363
Contingencies:	\$1,022,536
Indirect Costs:	\$519,448
Total Project Cost	\$15,336,000

Fund Cat	Federal	State	Local	Total
LOCAL			\$15,336,000	\$15,336,000
YOE Cost:			\$15,336,000	\$15,336,000

HARRIS COUNTY

SOUTHMORE ST

RECONSTRUCT AND WIDEN 4-LANE ROADWAY TO 5-LANE INCLUDING DRAINAGE, WATER, SEWER, TRAFFIC SIGNAL

500' E OF JOHNSON RD 13574 B20506/S055 STRAWBERRY RD

UPGRADES, 2-WAY LEFT TURN LANE, SIDEWALKS

C,E,R 6/1/2010

**HARRIS** 

**Total Project Cost Information:** Year of Expenditure (YOE) Project Cost Information:

Preliminary Engineering	\$173,156
ROW Purchase:	\$883,451
Construction Engineering:	\$176,690
Construction Cost:	\$3,533,805
Contingencies:	\$353,380
Indirect Costs:	\$179,517
Total Project Cost	\$5,300,000

_	Fund Cat	Federal	State	Local	Total
-	LOCAL			\$5,300,000	\$5,300,000
-	YOE Cost:			\$5,300,000	\$5,300,000

**HARRIS** CITY OF HOUSTON SPRING BRANCH CREEK TRAIL CONSTRUCT SPRING BRANCH CREEK TRAIL

13668 CAMPBELL

WESTVIEW

C,E,R 6/1/2008 **Total Project Cost Information:** 

Total Project Cost	\$1,592,749
Indirect Costs:	\$61,774
Contingencies:	\$121,602
Construction Cost:	\$1,216,025
Construction Engineering:	\$72,961
ROW Purchase:	\$60,801
Preliminary Engineering	\$59,585

	· • • · • · • · • · • · • · • · • · • ·				
Total	Local	State	Federal	Fund Cat	
\$1,592,749	\$1,592,749			LOCAL	
\$1,592,749	\$1,592,749			YOE Cost:	

SPONSOR ID

## **HOUSTON-GALVESTON MPO** 2011-2014 TRANSPORTATION IMPROVEMENT PROGRAM **LOCALLY FUNDED REGIONALLY SIGNIFICANT FY 2011 PROJECTS**

COUNTY SPONSOR **CSJ NUMBER** STREET MPO ID FROM LIMIT

Grouped Fiscal Year and Sorted by Street and Limits

PROJECT DESCRIPTION

SEWER DRAINAGE

PHASE LET DATE

HARRIS COUNTY **HARRIS** 

TO LIMIT

STUEBNER AIRLINE RD

WIDEN TO 4-LANE CONCRETE BLVD SECTION W/ STORM SEWER DRAINAGE

13821 FM 2920 B40302 THORA LN C,E,R 9/1/2010

**Total Project Cost Information:** 

Year of Expenditure (YOE) Project Cost Information:

Preliminary Engineering	\$156,107
ROW Purchase:	\$796,463
Construction Engineering:	\$191,151
Construction Cost:	\$3,185,852
Contingencies:	\$318,585
Indirect Costs:	\$161,841
Total Project Cost	\$4,910,000

Fund Cat Federal Local Total LOCAL \$4,810,000 \$4,810,000 \$4,810,000 \$4,810,000 YOE Cost:

WIDEN TO 4-LANE CONCRETE BLVD SECTION W/ STORM

HARRIS COUNTY **HARRIS** 

STUEBNER AIRLINE RD

THORA LN

B40301 SPRING CYPRESS RD

9/1/2010 C,E,R

8075

**HARRIS** 

11864

C,E,R

N-000589

Year of Expenditure (YOE) Project Cost Information: **Total Project Cost Information:** 

Total Project Cost	\$4,300,000
Indirect Costs:	\$144,681
Contingencies:	\$284,806
Construction Cost:	\$2,848,059
Construction Engineering:	\$170,884
ROW Purchase:	\$712,015
Preliminary Engineering	\$139,555

Fund Cat	Federal	State	Local	Total
LOCAL			\$4,300,000	\$4,300,000
YOE Cost:			\$4,300,000	\$4,300,000

HARRIS COUNTY

CONSTRUCT 4-LANE BLVD SECTION W/ OFF-SITE DETENTION

T C JESTER BLVD 13665 FM 1960

N OF SPEARS RD B40306

C,E,R 6/1/2010

Year of Expenditure (YOE) Project Cost Information: **Total Project Cost Information:** 

Preliminary Engineering	\$173,156
ROW Purchase:	\$883,451
Construction Engineering:	\$176,690
Construction Cost:	\$3,533,805
Contingencies:	\$353,380
Indirect Costs:	\$179,517
Total Project Cost	\$5,300,000

Fund Cat	Federal	State	Local	Total
LOCAL			\$5,300,000	\$5,300,000
YOE Cost:			\$5,300,000	\$5,300,000

**HARRIS** CITY OF HOUSTON

TANNER RD

**BW 8** TRIWAY LN

9/1/2010

CONSTRUCT TWO 24'CONCRETE RD WITH CURBS AND SIDEWALKS AND NECESSARY UNDERGROUND UTILITIES

**Total Project Cost Information:** 

<b>Total Project Cost</b>	\$19,100,000
Indirect Costs:	\$646,940
Contingencies:	\$1,273,503
Construction Cost:	\$12,735,031
Construction Engineering:	\$636,752
ROW Purchase:	\$3,183,758
Preliminary Engineering	\$624,017

Fund Cat	Federal	State	Local	Total
LOCAL			\$19,100,000	\$19,100,000
YOE Cost:			\$19,100,000	\$19,100,000

COUNTY **SPONSOR CSJ NUMBER** STREET

Grouped Fiscal Year and Sorted by Street and Limits

FROM LIMIT PROJECT DESCRIPTION TO LIMIT

PHASE LET DATE

**FORT BEND** CITY OF MISSOURI CITY

TEXAS PKWY/FM 2234

RESTRIPE WB BUFFALO RUN LANES TO INCLUDE 2 LEFT TURN ONLY LANES AND ONE SHARED THROUGH RIGHT LANE

13737 AT BUFFALO RUN

I-2

MPO ID

SPONSOR ID

9/1/2010 C,E,R

**Total Project Cost Information:** 

Year of Expenditure (YOE) Project Cost Information:

Preliminary Engineering	\$12,069
ROW Purchase:	\$12,315
Construction Engineering:	\$22,167
Construction Cost:	\$246,305
Contingencies:	\$24,631
Indirect Costs:	\$12,512
Total Project Cost	\$330 000

Fund Cat Federal Local Total LOCAL \$330,000 \$330,000 \$330,000 \$330,000 YOE Cost:

ADDITION OF ON SB THROUGH LANE

Total Project Cost

FORT BEND CITY OF MISSOURI CITY

TEXAS PKWY/FM 2234

13736 AT CARTWRIGHT

I-5

C,E,R 9/1/2010

**Total Project Cost Information:** Year of Expenditure (YOE) Project Cost Information:

Total Project Cost	\$290,000
Indirect Costs:	\$10,996
Contingencies:	\$21,645
Construction Cost:	\$216,450
Construction Engineering:	\$19,481
ROW Purchase:	\$10,823
Preliminary Engineering	\$10,606

			<u> </u>	•	
Total	Local	State	Federal	Fund Cat	_
\$290,000	\$290,000			LOCAL	_
\$290,000	\$290,000			YOE Cost:	-

ADDITION OF ONE EB LEFT TURN LANE

FORT BEND CITY OF MISSOURI CITY

TEXAS PKWY/FM 2234

AT COURT RD

13735 I-4 C,E,R

9/1/2010

**Total Project Cost Information:** Year of Expenditure (YOE) Project Cost Information:

Preliminary Engineering	\$10,606
ROW Purchase:	\$10,823
Construction Engineering:	\$19,481
Construction Cost:	\$216,450
Contingencies:	\$21,645
Indirect Costs:	\$10,996
Total Project Cost	\$290,000

-				,,	,,
-	YOE Cost:			\$290.000	\$290,000
-	LOCAL			\$290,000	\$290,000
-	Fund Cat	Federal	State	Local	Total

**HARRIS** CITY OF PASADENA THOMAS AVE W

RECONSTRUCT 2800 LF 3-LANES INCLUDING WATER, SEWER AND DRAINAGE

13663 SCARBOROUGH LN

S040 **RICHEY** 1/1/2010 C,E,R

**Total Project Cost Information:** 

Preliminary Engineering	\$72,471
ROW Purchase:	\$369,751
Construction Engineering:	\$88,740
Construction Cost:	\$1,479,004
Contingencies:	\$147,900
Indirect Costs:	\$75,133
Total Project Cost	\$2.233.000

Fund Cat	Federal	State	Local	Total
LOCAL			\$2,233,000	\$2,233,000
YOE Cost:			\$2,233,000	\$2,233,000

COUNTY SPONSOR CSJ NUMBER STREET MPO ID FROM LIMIT

Grouped Fiscal Year and Sorted by Street and Limits

PROJECT DESCRIPTION

PHASE LET DATE

SPONSOR ID

**BRAZORIA** CITY OF ALVIN

TO LIMIT

CONSTRUCT TOM BLAKELY JR. HIKE & BIKE TRAIL EXTENSION

0912-31-230 TOM BLAKELY JR HIKE & BIKE TRAIL EXT TRAIN DEPOT & DOWNTOWN DISTRICT 13854

NATIONAL OAK PARK

С 4/6/2011

**Total Project Cost Information:** 

## Year of Expenditure (YOE) Project Cost Information:

Preliminary Engineering	\$10,992
ROW Purchase:	\$11,217
Construction Engineering:	\$20,190
Construction Cost:	\$224,335
Contingencies:	\$22,434
Indirect Costs:	\$11,396
Total Project Cost	\$300,564

Fund Cat Federal Local Total \$224,335 LOCAL \$224,335 \$224,335 \$224,335 YOE Cost:

CONSTRUCT NEW 4-LANE CURB & GUTTER SECTION

FORT BEND CITY OF SUGAR LAND

UNIVERSITY BLVD

7052 COMMONWEALTH BLVD

ST-0106 SE CORNER OF BRAZOS LANDING SUBDIVISON

C,E,R 1/1/2008

## **Total Project Cost Information:**

## Year of Expenditure (YOE) Project Cost Information:

Total Project Cost	\$20,000,000
Indirect Costs:	\$677,424
Contingencies:	\$1,333,511
Construction Cost:	\$13,335,111
Construction Engineering:	\$666,756
ROW Purchase:	\$3,333,778
Preliminary Engineering	\$653,420

Fund Cat	Federal	State	Local	Total
LOCAL			\$20,000,000	\$20,000,000
YOE Cost:			\$20,000,000	\$20,000,000

CITY OF SUGAR LAND

UNIVERSITY BLVD

PH 2: WIDEN TO 6 & 8-LANE DIVIDED RDWY (IN SECTIONS)

7051 US 59

FORT BEND

ST9813 COMMONWEALTH BLVD

C,E,R 1/1/2008

**Total Project Cost Information:** 

Voor of	Evnanditura	/VOE	Drainat	Cast	Information:

Preliminary Engineering	\$81,137
ROW Purchase:	\$413,962
Construction Engineering:	\$99,351
Construction Cost:	\$1,655,848
Contingencies:	\$165,585
Indirect Costs:	\$84,117
Total Project Cost	\$2,500,000

	LOCAL			\$2,500,000	\$2,500,000
-	Fund Cat	Federal	State	Local	Total

CONSTRUCT DIAMOND LANE FACILITY ON US 290 MEDIAN

0050-06-078 US 290

**HARRIS** 

15220 W OF BARKER CYPRESS

**METRO** 

W OF TELGE RD

С 12/1/2010 **Total Project Cost Information:** 

## Year of Expenditure (YOE) Project Cost Information:

Preliminary Engineering	\$11,760
ROW Purchase:	\$60,000
Construction Engineering:	\$21,600
Construction Cost:	\$240,000
Contingencies:	\$24,000
Indirect Costs:	\$12,192
Total Project Cost	\$369 552

Fund Cat	Federal	State	Local	Total
LOCAL			\$240,000	\$240,000
YOE Cost:			\$240,000	\$240,000

June 30, 2010

COUNTY SPONSOR
CSJ NUMBER STREET
MPO ID FROM LIMIT
SPONSOR ID TO LIMIT

Grouped Fiscal Year and Sorted by Street and Limits

PROJECT DESCRIPTION

PHASE LET DATE

HARRIS METRO 0050-08-089 US 290

15221

9718

**HARRIS** 

W OF TELGE RD

E OF ELDRIDGE PKWY N

C 12/1/2010

Total Project Cost Information:

## Year of Expenditure (YOE) Project Cost Information:

Preliminary Engineering	\$1,764
ROW Purchase:	\$9,000
Construction Engineering:	\$3,240
Construction Cost:	\$36,000
Contingencies:	\$3,600
Indirect Costs:	\$1,829
Total Project Cost	\$55 433

 Fund Cat
 Federal
 State
 Local
 Total

 LOCAL
 -- -- \$36,000
 \$36,000

 YOE Cost:
 -- -- \$36,000
 \$36,000

HARRIS CITY OF HOUSTON VA

VARIOUS

INSTALL ADVANCED SIGNAL CONTROL EQUIPMENT, UPGRADE SIGNAL INFRASTRUCTURE, PEDESTRIAN CONTROL DEVICES AND OPTIMIZE TRAFFIC SIGNAL TIMING PATTERNS

CONSTRUCT DIAMOND LANE FACILITY ON US 290 MEDIAN

IN 11 CORRIDORS

C,E,R 9/1/2008

## **Total Project Cost Information:**

Year of Expenditure (	YOE) Proj	ject Cost Inf	ormation:
-----------------------	-----------	---------------	-----------

Total Project Cost	\$30,000,000
Indirect Costs:	\$1,181,579
Contingencies:	\$2,325,942
Construction Cost:	\$23,259,420
Construction Engineering:	\$930,377
ROW Purchase:	\$1,162,971
Preliminary Engineering	\$1,139,712

CITY OF HOUSTON

Fund Cat	Federal	State	Local	Iotai
LOCAL			\$30,000,000	\$30,000,000
YOE Cost:			\$30,000,000	\$30,000,000

DIGITAL RADIO INFRASTRUCTURE PROJECT

VA

10094 VARIOUS

C,E,R 1/1/2010

## Total Project Cost Information:

## Year of Expenditure (YOE) Project Cost Information:

Preliminary Engineering	\$38,895
ROW Purchase:	\$0
Construction Engineering:	\$47,627
Construction Cost:	\$793,777
Contingencies:	\$79,378
Indirect Costs:	\$40,324
Total Project Cost	\$1,000,000

Total	Local	State	Federal	Fund Cat
\$1,000,000	\$1,000,000			LOCAL
\$1,000,000	\$1,000,000			YOE Cost:

TRAFFIC SIGNAL TIMING OPTIMIZATION (FY 2009-FY 2025)

HARRIS CITY OF HOUSTON

VA

11693 VARIOUS

C,E,R 9/1/2008

## **Total Project Cost Information:**

### Year of Expenditure (YOE) Project Cost Information:

			···(··-/··· <b>/</b>			
Preliminary Engineering	\$1,291,673	Fund Cat	Federal	State	Local	Total
ROW Purchase:	\$1,318,034	LOCAL			\$34.000.000	\$34,000,000
Construction Engineering:	\$1,054,427	LOOAL			Ψ34,000,000	Ψ54,000,000
Construction Cost:	\$26,360,676	YOE Cost:			\$34,000,000	\$34,000,000
Contingencies:	\$2,636,068					
Indirect Costs:	\$1,339,122					
Total Project Cost	\$34,000,000					

Houston-Galveston Area Council June 30, 2010

Local

Total

PHASE

13639

## **HOUSTON-GALVESTON MPO** 2011-2014 TRANSPORTATION IMPROVEMENT PROGRAM **LOCALLY FUNDED REGIONALLY SIGNIFICANT FY 2011 PROJECTS**

COUNTY SPONSOR **CSJ NUMBER** STREET MPO ID FROM LIMIT SPONSOR ID TO LIMIT

Grouped Fiscal Year and Sorted by Street and Limits

PROJECT DESCRIPTION

**HARRIS** 

CITY OF HOUSTON VA

**VARIOUS** 

LET DATE

PLANTING OF ESPLANADES WITH NATIVE TREES SHURBS AND GRASSES TO BEAUTIFY THE ROADWAYS AND REDUCE

MAINTENANCE AND WATER CONSUMPTION (THE

NATURALIZED ESPLANADES WILL NOT REQUIRE MOWING

THERBY REDUCING HARMFUL EMISSIONS

C,E,R 3/31/2009

**Total Project Cost Information:** 

Year of Expenditure (YOE) Project Cost Information:

Federal

-		•	
Preliminary Engineering	\$104,809	Fund Cat	_
ROW Purchase:	\$106,948	LOCAL	-
Construction Engineering:	\$128,337	LUCAL	
Construction Cost:	\$2,138,953	YOE Cost:	
Contingencies:	\$213,895		
Indirect Costs:	\$108,659		
Total Project Cost	\$2.801.600		

\$2,801,600 \$2,801,600 \$2,801,600 \$2,801,600

CITY TRAVEL DEMAND MODEL AND TRANSPORTATION PLAN

CONSTRUCT TWO 24' CONCRETE RD WITH CURBS, LIGHTING, SIDEWALKS AND NECESSARY UNDERGROUND UTILITIES

**HARRIS** CITY OF HOUSTON

VA

13689 **VARIOUS** 

C,E,R 12/1/2008

Year of Expenditure (YOE) Project Cost Information: **Total Project Cost Information:** 

Preliminary Engineering	\$0
ROW Purchase:	\$0
Construction Engineering:	\$0
Construction Cost:	\$4,000,000
Contingencies:	\$0
Indirect Costs:	\$0
Total Project Cost	\$4,000,000

	- ( · · – , · · · <b>,</b> · · · · . · · ·		
Fund Cat	Federal	State	Local

Fund Cat	Federal	State	Local	Total
LOCAL			\$4,000,000	\$4,000,000
YOE Cost:			\$4,000,000	\$4,000,000

**HARRIS** CITY OF HOUSTON

WALLISVILLE RD

LOCKWOOD DR

5048 N-000626 IH 610 E

C,E,R 6/1/2011 **Total Project Cost Information:** 

Year of Expenditure (YOE) Project Cost Information:

Preliminary Engineering	\$263,002	
ROW Purchase:	\$1,341,846	-
Construction Engineering:	\$268,369	=
Construction Cost:	\$5,367,382	
Contingencies:	\$536,738	
Indirect Costs:	\$272,663	
Total Project Cost	\$8,050,000	

Fund Cat	Federal	State	Local	Total
LOCAL			\$8,050,000	\$8,050,000
YOE Cost:			\$8,050,000	\$8,050,000

**HARRIS** CITY OF PASADENA

WASHINGTON ST

SOUTH ST BW 8 1/1/2009

WIDEN FROM 3-LANES TO 4-LANES, INCLUDING DRAINAGE, WATER AND SEWER

**Total Project Cost Information:** 

Year of Expenditure (YOE) Project Cost Information:

Total I Tojout Godt IIII offination	•••	rour or Exponente				
Preliminary Engineering	\$139,555	Fund Cat	Federal	State	Local	Total
ROW Purchase:	\$712,015	LOCAL			\$4.300.000	\$4,300,000
Construction Engineering:	\$170,884	LOUAL			Ψ4,300,000	ψ+,500,000
Construction Cost:	\$2,848,059	YOE Cost:			\$4,300,000	\$4,300,000
Contingencies:	\$284,806					
Indirect Costs:	\$144,681					
Total Project Cost	\$4,300,000					

11056

S047

C,E,R

TO LIMIT

# **HOUSTON-GALVESTON MPO** 2011-2014 TRANSPORTATION IMPROVEMENT PROGRAM **LOCALLY FUNDED REGIONALLY SIGNIFICANT FY 2011 PROJECTS**

COUNTY **SPONSOR CSJ NUMBER** STREET MPO ID FROM LIMIT

Grouped Fiscal Year and Sorted by Street and Limits

PROJECT DESCRIPTION

PHASE LET DATE

SPONSOR ID

CITY OF HOUSTON **HARRIS** 

WESLAYAN

9259 **BELLAIRE BISSONNET** 

C,E,R 9/1/2009 **Total Project Cost Information:**  COMPLETE RECONSTRUCT 2-LANE CONCRETE CURB &

**GUTTER RDWY** 

Year of Expenditure (YOE) Project Cost Information:

Preliminary Engineering \$42,516 **ROW Purchase:** \$216,916 Construction Engineering: \$52,060 Construction Cost: \$867,665 Contingencies: \$86,766 Indirect Costs: \$44,077 \$1,310,000 **Total Project Cost** 

Fund Cat Federal Local Total LOCAL \$1,310,000 \$1,310,000 \$1,310,000 \$1,310,000 YOE Cost:

TRAIL ALONG WHITE OAK BAYOU CONNECTING MKT/SP RAIL

TO TRAIL VIA AN EXISTING ABANDONED RAIL BRIDGE

**HARRIS** CITY OF HOUSTON

WHITE OAK BAYOU

13670 T C JESTER

I-10

C,E,R 6/1/2008

Year of Expenditure (YOE) Project Cost Information: **Total Project Cost Information:** 

Preliminary Engineering	\$158,514
ROW Purchase:	\$161,749
Construction Engineering:	\$194,099
Construction Cost:	\$3,234,979
Contingencies:	\$323,498
Indirect Costs:	\$164,337
Total Project Cost	\$4 237 176

Fund Cat	Federal	State	Local	Total
LOCAL			\$4,237,176	\$4,237,176
YOE Cost:			\$4,237,176	\$4,237,176

FORT BEND COUNTY

WIDEN FROM 2-LANE TO 4-LANE DIVIDED URBAN SECTION

WILLIAMS WAY BLVD 7740 HILLCREST DR

34 RANSOM RD C,E,R 1/1/2010

FORT BEND

Year of Expenditure (YOE) Project Cost Information: **Total Project Cost Information:** 

Preliminary Engineering	\$251,730
ROW Purchase:	\$1,284,338
Construction Engineering:	\$256,868
Construction Cost:	\$5,137,352
Contingencies:	\$513,735
Indirect Costs:	\$260,977
Total Project Cost	\$7,705,000

Fund Cat	Federal	State	Local	Total
LOCAL			\$7,705,000	\$7,705,000
YOE Cost:			\$7,705,000	\$7,705,000

WIDEN TO 4-LANE DIVIDED

**HARRIS** CITY OF HOUSTON

YALE ST

5010 **PARKER** N-000592 **TIDWELL** C,E,R 6/1/2011

**Total Project Cost Information:** 

Year of Expenditure (YOE) Project Cost Information:

Preliminary Engineering	\$284,695
ROW Purchase:	\$1,452,527
Construction Engineering:	\$290,505
Construction Cost:	\$5,810,108
Contingencies:	\$581,011
Indirect Costs:	\$295,153
Total Project Cost	\$8 714 000

Local	Loca	State	Federal	Fund Cat
714,000 \$8,7	\$8,714,00			LOCAL
714,000 \$8,7	\$8,714,00			YOE Cost:

Houston-Galveston Area Council June 30, 2010 SPONSOR ID

10033

## **HOUSTON-GALVESTON MPO** 2011-2014 TRANSPORTATION IMPROVEMENT PROGRAM **LOCALLY FUNDED REGIONALLY SIGNIFICANT FY 2011 PROJECTS**

SPONSOR COUNTY **CSJ NUMBER** STREET MPO ID FROM LIMIT

Grouped Fiscal Year and Sorted by Street and Limits

RECONSTRUCT EXISTING CONCRETE RDWY: INCL ENGR &

PROJECT DESCRIPTION

PHASE **LET DATE** 

CITY OF HOUSTON **HARRIS** 

YORK ST

TO LIMIT

CONSTRUCT FOR 3 LANE CONCRETE RDWY W/PARKING, CURBS, SIDEWALKS, STREET LIGHTING & NECESSARY NAVIGATION BLVD

**UNDERGROUND UTILITIES** 

N-000698 POLK ST C,E,R 1/1/2009

**Total Project Cost Information:** 

Preliminary Engineering	\$155,782	Fund Cat	Federal	State	Local	Total
ROW Purchase:	\$794,807	LOCAL			\$4.800.000	\$4,800,000
Construction Engineering:	\$190,754	LOCAL			ψ+,000,000	Ψ4,000,000
Construction Cost:	\$3,179,229	YOE Cost:			\$4,800,000	\$4,800,000
Contingencies:	\$317,923					
Indirect Costs:	\$161,505					
Total Project Cost	\$4,800,000					

COUNTY **SPONSOR CSJ NUMBER** STREET MPO ID FROM LIMIT SPONSOR ID TO LIMIT

PHASE

10056

C,E,R

N-000764

Grouped Fiscal Year and Sorted by Street and Limits

PROJECT DESCRIPTION

CITY OF HOUSTON **HARRIS** 

**Total Project Cost Information:** 

**BELLFORT W** 

**KIRKWOOD** WILCREST 1/1/2012

LET DATE

ENGR, ROW ACQ & RECONSTRUCT EXISTING DIVIDED RDWY W/ CONCRETE PAVING CURBS SIDEWALKS, STREET LIGHTING & UNDERGROUND UTILITIES AS NEEDED

Year of Expenditure (YOE) Project Cost Information:

Preliminary Engineering \$185,735 **ROW Purchase:** \$947,626 Construction Engineering: \$189,525 Construction Cost: \$3,790,505 \$379,051 Contingencies: Indirect Costs: \$192,558 \$5.685.000

Fund Cat Federal Local Total LOCAL \$5,685,000 \$5,685,000 \$5,685,000 \$5,685,000 YOE Cost:

**HARRIS** CITY OF HOUSTON

**BROADWAY BLVD** 

11814 IH 45

**Total Project Cost** 

N-000573 AIRPORT BLVD 6/1/2012 C,E,R

ENGINEERING FOR THE REMOVAL AND RECONSTRUCTION OF THE EXISTING 4-LANE, DIVIDED ROADWAY WITH CONCRETE PAVING, CURBS, SIDEWALKS, STREET LIGHTING

AND NECESSARY UNDERGROUND UTILITIES.

Year of Expenditure (YOE) Project Cost Information: **Total Project Cost Information:** 

Preliminary Engineering \$46,410 **ROW Purchase:** \$236,786 \$56,829 Construction Engineering: Construction Cost: \$947,145 Contingencies: \$94,715 Indirect Costs: \$48,115 \$1,430,000 **Total Project Cost** 

	Fund Cat	Federal	State	Local	Total
_	LOCAL			\$1,430,000	\$1,430,000
_	YOE Cost:			\$1,430,000	\$1,430,000

RECONSTRUCT ROADWAY INCLUDING DRAINAGE, WATER, **SEWER & SIDEWALKS** 

**HARRIS** CITY OF PASADENA

**BURKE RD** 

11029 SOUTHMORE PASADENA BLVD S015 C,E,R 1/1/2012

**Total Project Cost Information:** 

Year of Expenditure (YOE) Project Cost Information:

Preliminary Engineering	\$48,682
ROW Purchase:	\$248,377
Construction Engineering:	\$59,611
Construction Cost:	\$993,509
Contingencies:	\$99,351
Indirect Costs:	\$50,470
Total Project Cost	\$1,500,000

	Fund Cat	Federal	State	Local	Total
	LOCAL			\$1,500,000	\$1,500,000
Y	OE Cost:			\$1,500,000	\$1,500,000

**HARRIS HCTRA** 

COLLINGSWORTH ST

CONSTRUCT RAILROAD GRADE SEPARATION AT EXISTING **CROSSING** 

10044 **ELYSIAN ST** B10703 JENSEN DR C,E,R 12/1/2011

**Total Project Cost Information:** 

Year of Expenditure (YOE) Project Cost Information:

Preliminary Engineering	\$490,065	Fund Cat	Federal	State	Local	
ROW Purchase:	\$2,500,333	TOLL			\$15.000.000	
Construction Engineering:	\$500,067	TOLL			\$15,000,000	
Construction Cost:	\$10,001,334	YOE Cost:			\$15,000,000	
Contingencies:	\$1,000,133					
Indirect Costs:	\$508,068					
Total Project Cost	\$15,000,000					

Houston-Galveston Area Council

Total \$15,000,000 \$15,000,000

PHASE

# **HOUSTON-GALVESTON MPO** 2011-2014 TRANSPORTATION IMPROVEMENT PROGRAM **LOCALLY FUNDED REGIONALLY SIGNIFICANT FY 2012 PROJECTS**

COUNTY SPONSOR **CSJ NUMBER** STREET MPO ID FROM LIMIT SPONSOR ID TO LIMIT

Grouped Fiscal Year and Sorted by Street and Limits

PROJECT DESCRIPTION

**BRAZORIA BRAZORIA COUNTY** 

FM 523

LET DATE

SH 35 12421

SH 332

C,E,R 9/1/2011

**Total Project Cost Information:** 

Year of Expenditure (YOE) Project Cost Information:

Preliminary Engineering	\$442,199
ROW Purchase:	\$451,223
Construction Engineering:	\$451,223
Construction Cost:	\$9,024,465
Contingencies:	\$902,447
Indirect Costs:	\$458,443
Total Project Cost	¢11 730 000

Fund Cat	Federal	State	Local	Total
LOCAL			\$11,730,000	\$11,730,000
YOE Cost:			\$11,730,000	\$11,730,000

WIDEN TO 4-LANE DIVIDED

SMART STREET IMPROVEMENTS

Total Project Cost

**HARRIS** CITY OF HOUSTON

**GULF BANK RD** 

7939 VOGEL CREEK W MONTGOMERY N-000690

6/1/2012 C,E,R **Total Project Cost Information:** 

Year of Expenditure (YOE) Project Cost Information:

Preliminary Engineering	\$48,682
ROW Purchase:	\$248,377
Construction Engineering:	\$59,611
Construction Cost:	\$993,509
Contingencies:	\$99,351
Indirect Costs:	\$50,470
Total Project Cost	\$1,500,000

	Fund Cat	Federal	State	Local	Total
-	LOCAL			\$1,500,000	\$1,500,000
-	YOE Cost:			\$1,500,000	\$1,500,000

**HARRIS** 

CITY OF HOUSTON ROW ACQUISITION, ENG AND CONSTRUCTION OF 4-LANE DIVIDED CONCRETE ROAD, CURBS, SIDEWALKS AND HOLLISTER DR

11879 W. GULF BANK N-000704 WHITE OAK BAYOU

C,E,R 9/1/2011 **Total Project Cost Information:** 

Year of Expenditure (YOE) Project Cost Information:

•	
Preliminary Engineering	\$14,320
ROW Purchase:	\$73,061
Construction Engineering:	\$26,302
Construction Cost:	\$292,246
Contingencies:	\$29,225
Indirect Costs:	\$14,846
Total Project Cost	\$450,000

_	Fund Cat	Federal	State	Local	Total
_	LOCAL			\$450,000	\$450,000
_	YOE Cost:			\$450,000	\$450,000

WIDEN TO 4-LANE DIVIDED

NECESSARY UNDERGROUND UTILITIES.

**HARRIS** CITY OF HOUSTON

LEY RD

5006 N WAYSIDE N-000689 **MESA** 6/1/2012 C,E,R

**Total Project Cost Information:** 

Preliminary Engineering	\$227,554	Fund Cat	Federal	State	Local	Total
ROW Purchase:	\$1,160,988	LOCAL			\$6.965.000	\$6.965.000
Construction Engineering:	\$232,198	LOCAL	<b></b>		φ0,905,000	\$6,965,000
Construction Cost:	\$4,643,953	YOE Cost:			\$6,965,000	\$6,965,000
Contingencies:	\$464,395					
Indirect Costs:	\$235,913					
Total Project Cost	\$6.965.000					

TO LIMIT

# **HOUSTON-GALVESTON MPO** 2011-2014 TRANSPORTATION IMPROVEMENT PROGRAM **LOCALLY FUNDED REGIONALLY SIGNIFICANT FY 2012 PROJECTS**

COUNTY **SPONSOR CSJ NUMBER** STREET MPO ID FROM LIMIT

Grouped Fiscal Year and Sorted by Street and Limits

PROJECT DESCRIPTION

PHASE LET DATE

SPONSOR ID

**HARRIS** CITY OF HOUSTON

ROW ACQUISITION, ENGINEERING AND CONSTRUCTION OF 4-LANE UNDIVIDED CONCRETE ROADS WITH CURBS, LITTLE YORK RD W

SIDEWALKS AND UNDERGROUND UTILITIES

14515 ALBONSON ST N-000687 N. SHEPHERD DR

C,E,R 6/1/2012 **Total Project Cost Information:** 

## Year of Expenditure (YOE) Project Cost Information:

Total Project Cost	000 000 02
Indirect Costs:	\$304,841
Contingencies:	\$600,080
Construction Cost:	\$6,000,800
Construction Engineering:	\$300,040
ROW Purchase:	\$1,500,200
Preliminary Engineering	\$294,039

Fund Cat Federal Local Total \$9,000,000 LOCAL \$9,000,000 \$9,000,000 \$9,000,000 YOE Cost:

**BRAZORIA BRAZORIA COUNTY** 

0188-03-022 SH 36 GRADE SEPARATION OVER NEW SH 35, OVERLAY AND

RESTRIPE PAVEMENT FROM 2 TO 4-LANES

14712 N CITY LIMITS OF WEST COLUMBIA

S OF NEW SH 35

12/1/2011 **Total Project Cost Information:** 

#### Year of Expenditure (YOE) Project Cost Information:

Indirect Costs:  Total Project Cost	\$614,912 \$18,154,419
Contingencies:	\$1,210,456
Construction Cost:	\$12,104,560
Construction Engineering:	\$605,228
ROW Purchase:	\$3,026,140
Preliminary Engineering	\$593,123

Total	Local	State	Federal	Fund Cat	
\$11,539,000	\$11,539,000			PTF	_
\$565,560	\$565,560			LOCAL CONT	-
\$12,104,560	\$12,104,560			YOE Cost:	1

FORT BEND **FBCTRA** 

15224

SH 99

US 59 S IH 10 W

С 1/1/2012 SEG D: CONSTRUCT OVERPASSES AND APPROACHES AT

MAJOR AT-GRADE INTERSECTIONS

## **Total Project Cost Information:**

## Year of Expenditure (YOE) Project Cost Information:

Preliminary Engineering	\$7,105,000
ROW Purchase:	\$36,250,000
Construction Engineering:	\$5,800,000
Construction Cost:	\$145,000,000
Contingencies:	\$14,500,000
Indirect Costs:	\$7,366,000
Total Project Cost	\$216,021,000

Fund Cat	Federal	State	Local	Total
LOCAL			\$145,000,000	\$145,000,000
YOE Cost:			\$145,000,000	\$145,000,000

**HARRIS** 

CITY OF HOUSTON

TELEPHONE RD

11824 **LOCKWOOD** N-000768 **LAWNDALE** 1/1/2012 C,E,R

ENGINEERING, ROW ACQUISITION AND RECONSTRUCTION OF EXISTING DIVIDED ROADWAY WITH CONCRETE PAVING, CURBS, SIDEWALKS, STREET LIGHTING, UTILITIES

#### **Total Project Cost Information:**

### Year of Expenditure (YOE) Project Cost Information:

Total Project Cost	\$3,000,000
Indirect Costs:	\$100,941
Contingencies:	\$198,702
Construction Cost:	\$1,987,018
Construction Engineering:	\$119,221
ROW Purchase:	\$496,755
Preliminary Engineering	\$97,364

Fund Cat	Federal	State	Local	Total
LOCAL			\$3,000,000	\$3,000,000
YOE Cost:			\$3,000,000	\$3,000,000

Houston-Galveston Area Council

10052

N-000751

# **HOUSTON-GALVESTON MPO** 2011-2014 TRANSPORTATION IMPROVEMENT PROGRAM **LOCALLY FUNDED REGIONALLY SIGNIFICANT FY 2012 PROJECTS**

SPONSOR COUNTY **CSJ NUMBER** STREET MPO ID FROM LIMIT

Grouped Fiscal Year and Sorted by Street and Limits

PROJECT DESCRIPTION

SPONSOR ID TO LIMIT PHASE **LET DATE** 

**HARRIS** CITY OF HOUSTON

W ALABAMA

WESLAYAN **SHEPHERD** 

ENGR & ROW ACQ OF EXISTING RDWY W/ CONCRETE PAVING, CURBS, SIDEWALKS, STREET LIGHTING & UNDERGROUND UTILITIES AS NEEDED

C,E,R 1/1/2012 **Total Project Cost Information:** 

\$81,137	Fund Cat	Federal	State	Local	Total
\$413,962	LOCAL			\$2,500,000	\$2,500,000
\$99,351	LOCAL			\$2,500,000	\$2,500,000
\$1,655,848	YOE Cost:			\$2,500,000	\$2,500,000
\$165,585					
\$84,117					
\$2,500,000					
	\$413,962 \$99,351 \$1,655,848 \$165,585 \$84,117	\$413,962 \$99,351 \$1,655,848 \$165,585 \$84,117	\$413,962 \$99,351 \$1,655,848 \$165,585 \$84,117	\$413,962 \$99,351 \$1,655,848 \$165,585 \$84,117	\$413,962 \$99,351 \$1,655,848 \$165,585 \$84,117

COUNTY SPONSOR
CSJ NUMBER STREET
MPO ID FROM LIMIT

Grouped Fiscal Year and Sorted by Street and Limits

PROJECT DESCRIPTION

PHASE LET DATE

SPONSOR ID

HARRIS CITY OF HOUSTON

TO LIMIT

ALDINE WESTFIELD RD

5004 LITTLE YORK N-000577 TIDWELL C,E,R 6/1/2013

**Total Project Cost Information:** 

WIDEN TO 4-LANE DIVIDED

Year of Expenditure (YOE) Project Cost Information:

Preliminary Engineering	\$269,863
ROW Purchase:	\$1,376,850
Construction Engineering:	\$275,370
Construction Cost:	\$5,507,401
Contingencies:	\$550,740
Indirect Costs:	\$279,776
Total Project Cost	\$8 260 000

 Fund Cat
 Federal
 State
 Local
 Total

 LOCAL
 -- -- \$8,260,000
 \$8,260,000

 YOE Cost:
 -- -- \$8,260,000
 \$8,260,000

CONSTRUCT NEW 4-LANE CONCRETE BLVD FROM EXISTING

TERMINI AT TRINITY RD TO KIRKWOOD. INCLUDES

INTERSECTION MODIFICATIONS ON KIRKWOOD.

FORT BEND CITY OF STAFFORD

CASH RD TRINITY RD

KIRKWOOD RD AT WRIGHT RD

C,E,R 9/1/2012

13586

Total Project Cost Information: Year of Expenditure (YOE) Project Cost Information:

Preliminary Engineering	\$30,231
ROW Purchase:	\$154,241
Construction Engineering:	\$55,527
Construction Cost:	\$616,963
Contingencies:	\$61,696
Indirect Costs:	\$31,342
Total Project Cost	\$950.000

	Fund Cat	Federal	State	Local	Total
_	LOCAL			\$950,000	\$950,000
_	YOE Cost:			\$950,000	\$950,000

WIDEN TO 4 MAIN LANES (EXTEND WEST PARK, NON-TOLL, PHASE 3 PTF)

PTF)

FORT BEND COUNTY

1258-02-034 FM 1093 14738 JAMES LN FM 1093/FM 359

C 1/1/2013

Total Project Cost Information: Year of Expenditure (YOE) Project Cost Information:

Preliminary Engineering	\$137,796
ROW Purchase:	\$703,040
Construction Engineering:	\$168,730
Construction Cost:	\$2,812,160
Contingencies:	\$281,216
Indirect Costs:	\$142,858
Total Project Cost	\$4 245 799

	Fund Cat	Federal	State	Local	Total
-	PTF			\$2,500,000	\$2,500,000
-	LOCAL CONT			\$312,160	\$312,160
-	YOE Cost:			\$2,812,160	\$2,812,160

ONE-WAY FRONTAGE LANES (EXTEND WEST PARK PHASE 1

FORT BEND FORT BEND COUNTY

1258-03-042 FM 1093 14739 SH 99

FM 1463/FM 359

C 10/1/2012

Total Project Cost Information: Year of Expenditure (YOE) Project Cost Information:

Total Project Cost	\$33,741,376
Indirect Costs:	\$1,142,860
Contingencies:	\$2,249,725
Construction Cost:	\$22,497,250
Construction Engineering:	\$1,124,863
ROW Purchase:	\$5,624,313
Preliminary Engineering	\$1,102,365

	rear or Experiantal	e (TOE) Troject Oost	illiorillation.		
_	Fund Cat	Federal	State	Local	Total
_	PTF			\$20,000,000	\$20,000,000
-	LOCAL CONT			\$2,497,250	\$2,497,250
-	YOE Cost:			\$22,497,250	\$22,497,250

SPONSOR ID

# **HOUSTON-GALVESTON MPO** 2011-2014 TRANSPORTATION IMPROVEMENT PROGRAM **LOCALLY FUNDED REGIONALLY SIGNIFICANT FY 2013 PROJECTS**

COUNTY SPONSOR CSJ NUMBER STREET MPO ID FROM LIMIT

Grouped Fiscal Year and Sorted by Street and Limits

PROJECT DESCRIPTION

PHASE LET DATE

FORT BEND FORT BEND COUNTY 0543-02-065 FM 359

WIDEN TO 4 MAIN LANES (EXTEND WEST PARK, NON-TOLL

PHASE 3 PTF)

14737 EAST CITY LIMITS OF FULSHEAR

TO LIMIT

FM 1093/FM 359

С 1/1/2013

**Total Project Cost Information:** 

## Year of Expenditure (YOE) Project Cost Information:

Total Project Cost	\$12,653,033	
Indirect Costs:	\$428,573	
Contingencies:	\$843,648	
Construction Cost:	\$8,436,480	=
Construction Engineering:	\$421,824	-
ROW Purchase:	\$2,109,120	-
Preliminary Engineering	\$413,388	

-	Fund Cat	Federal	State	Local	Total
-	PTF			\$7,500,000	\$7,500,000
-	LOCAL CONT			\$936,480	\$936,480
-	YOE Cost:			\$8,436,480	\$8,436,480

ONE-WAY FRONTAGE LANES (EXTEND WEST PARK PHASE 1

FORT BEND FORT BEND COUNTY

0543-02-063 FM 359

FM 1463/FM 359

EAST CITY LIMITS OF FULSHEAR

С 10/1/2012

14736

**HARRIS** 

## **Total Project Cost Information:**

## Year of Expenditure (YOE) Project Cost Information:

PTF)

Total Project Cost	\$15,521,052	
Indirect Costs:	\$525,716	
Contingencies:	\$1,034,875	
Construction Cost:	\$10,348,748	=
Construction Engineering:	\$517,437	
ROW Purchase:	\$2,587,187	-
Preliminary Engineering	\$507,089	

· · · · · · · · · · · · · · · · · · ·					
	Fund Cat	Federal	State	Local	Total
_	PTF			\$9,200,000	\$9,200,000
_	LOCAL CONT			\$1,148,748	\$1,148,748
1	YOE Cost:			\$10,348,748	\$10,348,748

HEMPSTEAD HWY

DESIGN 4 MANAGED LANES WITH 2-LANE FRONTAGE ROADS

& DC TO BW 8

15214 JONES RD

**GESSNER** 

**HCTRA** 

Ε 9/1/2012 **Total Project Cost Information:** 

## Year of Expenditure (YOE) Project Cost Information:

Preliminary Engineering	\$25,000,000
ROW Purchase:	\$0
Construction Engineering:	\$0
Construction Cost:	\$0
Contingencies:	\$2,500,000
Indirect Costs:	\$1,270,000
Total Project Cost	\$28,770,000

_	Fund Cat	Federal	State	Local	Total
_	TOLL			\$25,000,000	\$25,000,000
	YOE Cost:			\$25,000,000	\$25,000,000

**HARRIS HCTRA** 

HEMPSTEAD RD

15212 43RD ST/CLAY RD

MANGUM RD

9/1/2012

DESIGN 4 MANAGED LANES WITH 2-LANE FRONTAGE ROADS

**Total Project Cost Information:** 

<b>Total Project Cost</b>	\$18,412,800
Indirect Costs:	\$812,800
Contingencies:	\$1,600,000
Construction Cost:	\$0
Construction Engineering:	\$0
ROW Purchase:	\$0
Preliminary Engineering	\$16,000,000

Fund Cat	Federal	State	Local	Total
TOLL		-	\$16,000,000	\$16,000,000
YOE Cost:			\$16,000,000	\$16,000,000

TO LIMIT

LET DATE

# **HOUSTON-GALVESTON MPO** 2011-2014 TRANSPORTATION IMPROVEMENT PROGRAM **LOCALLY FUNDED REGIONALLY SIGNIFICANT FY 2013 PROJECTS**

COUNTY **SPONSOR CSJ NUMBER** STREET MPO ID FROM LIMIT

Grouped Fiscal Year and Sorted by Street and Limits

PROJECT DESCRIPTION

**HARRIS HCTRA** 

SPONSOR ID

PHASE

15213

HEMPSTEAD RD

**GESSNER** 

43RD/CLAY

Ε 9/1/2012 **Total Project Cost Information:**  DESIGN 4 MANAGED LANES WITH 2-LANE FRONTAGE ROADS

Year of Expenditure (YOE) Project Cost Information:

Preliminary Engineering \$16,000,000 **ROW Purchase:** \$0 Construction Engineering: \$0 Construction Cost: \$0 Contingencies: \$1,600,000 \$812,800 Indirect Costs: \$18,412,800 **Total Project Cost** 

Fund Cat Federal Local Total **TOLL** \$16,000,000 \$16,000,000 \$16,000,000 \$16,000,000 YOE Cost:

**HARRIS** CITY OF HOUSTON

NORTHLINE DR

10023 CANINO E N-000696 PARKER E C,E,R 1/1/2013

R-O-W ACQ, ENGR & CONSTRUCT OF 4-LANE CONCRETE STREET W/ CURBS, SIDEWALKS, STREET LIGHTING &

**UNDERGROUND UTILITIES** 

**Total Project Cost Information:** 

Year of Expenditure (YOE) Project Cost Information:

Preliminary Engineering	\$475,265
ROW Purchase:	\$2,424,823
Construction Engineering:	\$484,965
Construction Cost:	\$9,699,293
Contingencies:	\$969,929
Indirect Costs:	\$492,724
Total Project Cost	\$14 547 000

	Fund Cat	Federal	State	Local	Total
	LOCAL			\$14,547,000	\$14,547,000
•	YOE Cost:			\$14,547,000	\$14,547,000

PORT OF HOUSTON AUTHORITY

WIDEN TO 6-LANE DIVIDED

0912-72-179 PORT RD SH 146 10452 3.11B **TODVILLE RD** C,E,R 3/1/2013

**HARRIS** 

C,E,R

**Total Project Cost Information:** 

Year of Expenditure (YOE) Project Cost Information:

Preliminary Engineering	\$405,088
ROW Purchase:	\$2,066,776
Construction Engineering:	\$413,355
Construction Cost:	\$8,267,102
Contingencies:	\$826,710
Indirect Costs:	\$419,969
Total Project Cost	\$12.399.000

_	Fund Cat	Federal	State	Local	Total
	LOCAL			\$12,399,000	\$12,399,000
-	YOE Cost:			\$12,399,000	\$12,399,000

ROW, ENGR & CONSTRUCT OF 4-LANE UNDIVIDED

CONCRETE RD W/ CURBS, SIDEWALKS, ST LIGHTING &

**HARRIS** CITY OF HOUSTON

SABO RD

1/1/2013

10036 KINGSPOINT RD N-000688 **FUQUA DR** 

UTILITIES INCLS A SECTION OF KINGSPOINT B/W SABO & **KLECKLEY** 

**Total Project Cost Information:** 

Total Project Cost	\$3,000,000
Indirect Costs:	\$100,941
Contingencies:	\$198,702
Construction Cost:	\$1,987,018
Construction Engineering:	\$119,221
ROW Purchase:	\$496,755
Preliminary Engineering	\$97,364
Droliminary Engineering	¢07.264

· · · · · · · · · · · · · · · · · · ·						
Fund Cat	Fund Cat Federal Stat		Local	Total		
LOCAL			\$3,000,000	\$3,000,000		
YOE Cost:			\$3,000,000	\$3,000,000		

8007

# **HOUSTON-GALVESTON MPO** 2011-2014 TRANSPORTATION IMPROVEMENT PROGRAM **LOCALLY FUNDED REGIONALLY SIGNIFICANT FY 2013 PROJECTS**

COUNTY SPONSOR **CSJ NUMBER** STREET MPO ID FROM LIMIT SPONSOR ID TO LIMIT

Grouped Fiscal Year and Sorted by Street and Limits

PROJECT DESCRIPTION

PHASE LET DATE

**BRAZORIA BRAZORIA COUNTY** 0111-08-118 **SH 36** 

GS OVER T-INTERSECTION OF SH 36/FM 1495 AND FUTURE

**RR TRACKS** 

С 11/1/2012

**Total Project Cost Information:** 

Year of Expenditure (YOE) Project Cost Information:

Preliminary Engineering	\$736,625
ROW Purchase:	\$3,758,290
Construction Engineering:	\$751,658
Construction Cost:	\$15,033,158
Contingencies:	\$1,503,316
Indirect Costs:	\$763,684
Total Project Cost	\$22,546,730

AT FM 1495

Fund Cat	Federal	State	Local	Total
PTF			\$13,799,000	\$13,799,000
LOCAL CONT	LOCAL CONT		\$1,234,158	\$1,234,158
YOE Cost:			\$15,033,158	\$15,033,158

**HARRIS HCTRA**  **CONSTRUCT 2 DIRECT CONNECTORS** 

3510-05-018 SH 99 14665 AT IH 10 W

1/1/2013

**Total Project Cost Information:** 

Year of Expenditure (YOE) Project Cost Information:

Preliminary Engineering	\$1,862,000
ROW Purchase:	\$9,500,000
Construction Engineering:	\$1,520,000
Construction Cost:	\$38,000,000
Contingencies:	\$3,800,000
Indirect Costs:	\$1,930,400
Total Project Cost	\$56,612,400

Fund Cat	Federal	State	Local	Total
TOLL	TOLL		\$38,000,000	\$38,000,000
YOE Cost:			\$38,000,000	\$38,000,000

**HCTRA** 

CONSTRUCT 3 DIRECT CONNECTORS (TOLL) (SEGMENT F-2)

SH 99 3510-06-008 14243 AT IH 45 N

**HARRIS** 

С 1/1/2013

**Total Project Cost Information:** 

Year of Expenditure (YOE) Project Cost Information:

Total Project Cost	\$111 735 000
Indirect Costs:	\$3,810,000
Contingencies:	\$7,500,000
Construction Cost:	\$75,000,000
Construction Engineering:	\$3,000,000
ROW Purchase:	\$18,750,000
Preliminary Engineering	\$3,675,000

	Fund Cat	Federal	State	Local	Total
_	TOLL			\$75,000,000	\$75,000,000
	YOE Cost:			\$75,000,000	\$75,000,000

**FBCTRA** SH 99

BRAZORIA C/L

US 59 S 1/1/2013 SEG C-2: PS&E FOR 4-LANE TOLLWAY WITH NON-CONTINUOUS TWO 2-LANE FRONTAGE ROADS AND

**INTERCHANGES** 

**Total Project Cost Information:** 

Year of Expenditure (YOE) Project Cost Information:

Preliminary Engineering	\$3,675,000	Fund Cat	Federal	State	Local	Total
ROW Purchase:	\$18,750,000	TOLL			\$75.000.000	\$75,000,000
Construction Engineering:	\$3,000,000	TOLL			Ψ73,000,000	Ψ13,000,000
Construction Cost:	\$0	YOE Cost:			\$75,000,000	\$75,000,000
Contingencies:	\$7,500,000					
Indirect Costs:	\$3,810,000					
Total Project Cost	\$36,735,000					

June 30, 2010

**FORT BEND** 

15223

TO LIMIT

IH 45 N

1/1/2013

# HOUSTON-GALVESTON MPO 2011-2014 TRANSPORTATION IMPROVEMENT PROGRAM LOCALLY FUNDED REGIONALLY SIGNIFICANT FY 2013 PROJECTS

COUNTY SPONSOR
CSJ NUMBER STREET
MPO ID FROM LIMIT

Grouped Fiscal Year and Sorted by Street and Limits

PROJECT DESCRIPTION

PHASE LET DATE

SPONSOR ID

С

HARRIS HCTRA 3510-06-003 SH 99 217 SH 249 SEG F-2: CONSTRUCT 4-LANE TOLLWAY W/ NON-CONTINUOUS TWO 2-WAY FRONTAGE RDS AND

INTERCHANGES

**Total Project Cost Information:** 

Year of Expenditure (YOE) Project Cost Information:

Preliminary Engineering	\$21,315,000
ROW Purchase:	\$108,750,000
Construction Engineering:	\$17,400,000
Construction Cost:	\$435,000,000
Contingencies:	\$43,500,000
Indirect Costs:	\$22,098,000
Total Project Cost	\$648.063.000

 Fund Cat
 Federal
 State
 Local
 Total

 TOLL
 -- -- \$435,000,000
 \$435,000,000

 YOE Cost:
 -- -- \$435,000,000
 \$435,000,000

BRAZORIA BRAZORIA COUNTY

SH 99

15222 SH 288

FORT BEND C/L 9/1/2012 SEG C-3: PS&E FOR 4-LANE TOLLWAY WITH NON-CONTINUOUS TWO 2-LANE FRONTAGE ROADS AND

INTERCHANGES

**Total Project Cost Information:** 

Year of Expenditure (YOE) Project Cost Information:

Preliminary Engineering	\$1,225,000
ROW Purchase:	\$6,250,000
Construction Engineering:	\$1,000,000
Construction Cost:	\$0
Contingencies:	\$2,500,000
Indirect Costs:	\$1,270,000
Total Project Cost	\$12 245 000

	Fund Cat	Federal	State	Local	Total
_	TOLL			\$25,000,000	\$25,000,000
_	YOE Cost:			\$25,000,000	\$25,000,000

SEG F: (

HARRIS HCTRA
3510-05-002 SH 99
328 US 290
IH 10
C 9/1/2012

SEG E: CONSTRUCT 4-LANE TOLLWAY WITH NON-CONTINUOUS TWO 2-LANE FRONTAGE ROADS AND

INTERCHANGES

**Total Project Cost Information:** 

Year of Expenditure (YOE) Project Cost Information:

Preliminary Engineering	\$19,453,000
ROW Purchase:	\$99,250,000
Construction Engineering:	\$15,880,000
Construction Cost:	\$397,000,000
Contingencies:	\$39,700,000
Indirect Costs:	\$20,167,600
Total Project Cost	\$591 450 600

_	Fund Cat	Federal	State	Local	Total
_	TOLL			\$397,000,000	\$397,000,000
-	YOE Cost:			\$397,000,000	\$397,000,000
- 1					

 Total Project Cost
 \$591,450,600

 HARRIS
 HCTRA

SH 99

CONSTRUCT 4 DIRECT CONNECTOR RAMPS E, F (TOLL) (SEGMENT E)

14241 US 290

3510-05-019

S OF US 290

C 1/1/2013

Total Project Cost Information:

Year of Expenditure (YOE) Project Cost Information:

<b>Total Project Cost</b>	\$113,235,738
Indirect Costs:	\$3,861,173
Contingencies:	\$7,600,734
Construction Cost:	\$76,007,342
Construction Engineering:	\$3,040,294
ROW Purchase:	\$19,001,836
Preliminary Engineering	\$3,724,360

Tot	Local	State	Federal	Fund Cat
\$76,007,34	\$76,007,342			TOLL
\$76,007,34	\$76,007,342			YOE Cost:

С

#### HOUSTON-GALVESTON MPO 2011-2014 TRANSPORTATION IMPROVEMENT PROGRAM LOCALLY FUNDED REGIONALLY SIGNIFICANT FY 2013 PROJECTS

COUNTY SPONSOR
CSJ NUMBER STREET Grouped Fiscal Year and Sorted by Street and Limits
MPO ID FROM LIMIT
SPONSOR ID TO LIMIT PROJECT DESCRIPTION

PHASE LET DATE

HARRIS HCTRA SEG F-1: CONSTRUCT 4-LANE TOLLWAY WITH

3510-06-002 SH 99 NONCONTINUOUS TWO 2-LANE FRONTAGE ROADS AND

INTERCHANGES

SH 249 1/1/2013

#### Total Project Cost Information: Year of Expenditure (YOE) Project Cost Information:

Preliminary Engineering	\$13,965,000	Fund Cat	Federal	State	Local	Total
ROW Purchase:	\$71,250,000		. 545.4.			
Construction Engineering:	\$11,400,000	TOLL		<b></b>	\$285,000,000	\$285,000,000
Construction Cost:	\$285,000,000	YOE Cost:			\$285,000,000	\$285,000,000
Contingencies:	\$28,500,000					
Indirect Costs:	\$14,478,000					
Total Project Cost	\$424,593,000					

#### **HOUSTON-GALVESTON MPO** 2011-2014 TRANSPORTATION IMPROVEMENT PROGRAM **LOCALLY FUNDED REGIONALLY SIGNIFICANT FY 2014 PROJECTS**

COUNTY **SPONSOR CSJ NUMBER** STREET

Grouped Fiscal Year and Sorted by Street and Limits

PROJECT DESCRIPTION

PHASE LET DATE

MPO ID

384

SPONSOR ID

**GALVESTON** CITY OF FRIENDSWOOD

FROM LIMIT

TO LIMIT

**BRITTANY BAY BLVD** 

FM 2351

ST0017 FM 528 AT FRIENDSWOOD LAKES

C,E,R 4/1/2014

**Total Project Cost Information:** 

Year of Expenditure (YOE) Project Cost Information:

Preliminary Engineering	\$145,137	
ROW Purchase:	\$740,495	-
Construction Engineering:	\$177,719	_
Construction Cost:	\$2,961,982	
Contingencies:	\$296,198	
Indirect Costs:	\$150,469	
Total Project Cost	\$4,472,000	

Fund Cat Federal Local Total LOCAL \$4,472,000 \$4,472,000 \$4,472,000 \$4,472,000 YOE Cost:

CONSTRUCT 4-LANE BLVD W/ CURB & GUTTER

**HARRIS HCTRA** 

**BW 8** 

13657 **US 59** 510,520,530,540, SH 288 1/1/2014 C,E,R

**Total Project Cost Information:** 

Year of Expenditure (YOE) Project Cost Information:

Preliminary Engineering	\$3,946,839
ROW Purchase:	\$20,136,931
Construction Engineering:	\$3,221,909
Construction Cost:	\$80,547,725
Contingencies:	\$8,054,772
Indirect Costs:	\$4,091,824
Total Project Cost	\$120,000,000

-	Fund Cat	Federal	State	Local	Total
-	TOLL			\$120,000,000	\$120,000,000
-	YOE Cost:			\$120,000,000	\$120,000,000

**HARRIS** CITY OF HOUSTON

**FULTON ST** 

10024 TIDWELL E N-000542 PARKER E

C,E,R 1/1/2014 ENGINEERING & DESIGN OF TWO 24' WIDE CONCRETE ROADS W/ CURBS, SIDEWALKS & UNDERGROUND UTILITIES INCLUDING DRAINAGE DIVERSION AND OUTFALL IMPROVEMENT TO SUPPORT GLEN OAKS.

WIDEN EXISTING FOUR-LANE TOLLWAY TO EIGHT-LANES

**Total Project Cost Information:** 

Year of Expenditure (YOE) Project Cost Information:

Preliminary Engineering	\$1,859,773	
ROW Purchase:	\$0	-
Construction Engineering:	\$0	1
Construction Cost:	\$1,859,773	
Contingencies:	\$185,977	
Indirect Costs:	\$94,476	
Total Project Cost	\$4,000,000	Ì

Fund Cat Total Federal State Local LOCAL \$4,000,000 \$4,000,000 \$4,000,000 \$4,000,000 YOE Cost:

**HARRIS HCTRA** 

HARDY TOLL RD

AT QUITMAN ST

CONSTRUCT RAILROAD GRADE SEPARATION AT EXISTING **CROSSING** 

1/1/2014 **Total Project Cost Information:** 

15211

Year of Expenditure (YOE) Project Cost Information:

Total Project Cost	\$22,497,000
Indirect Costs:	\$762,000
Contingencies:	\$1,500,000
Construction Cost:	\$15,000,000
Construction Engineering:	\$750,000
ROW Purchase:	\$3,750,000
Preliminary Engineering	\$735,000

Fund Cat	Federal	State	Local	Total
TOLL		_	\$15,000,000	\$15,000,000
YOE Cost:			\$15,000,000	\$15,000,000

Local

Total

SPONSOR ID

#### **HOUSTON-GALVESTON MPO** 2011-2014 TRANSPORTATION IMPROVEMENT PROGRAM **LOCALLY FUNDED REGIONALLY SIGNIFICANT FY 2014 PROJECTS**

COUNTY SPONSOR **CSJ NUMBER** STREET MPO ID FROM LIMIT

Grouped Fiscal Year and Sorted by Street and Limits

PROJECT DESCRIPTION

PHASE LET DATE

**HARRIS HCTRA** 

CONSTRUCT 4-LANE TOLL ROAD TO COMPLETE HARDY HARDY TOLL RD

"TOLL" ROAD

15208 IH 610/SP 548

US 59

TO LIMIT

С 1/1/2014

**Total Project Cost Information:** 

#### Year of Expenditure (YOE) Project Cost Information:

Preliminary Engineering	\$12,250,000
ROW Purchase:	\$62,500,000
Construction Engineering:	\$10,000,000
Construction Cost:	\$250,000,000
Contingencies:	\$25,000,000
Indirect Costs:	\$12,700,000
Total Project Cost	\$372 450 000

Fund Cat Federal Local Total **TOLL** \$250,000,000 \$250,000,000 \$250,000,000 \$250,000,000 YOE Cost:

CONSTRUCT 4 MANAGED LANES WITH TWO 2-LANE

**HARRIS HCTRA** 

0912-72-923 HEMPSTEAD RD 11372

**GESSNER** 43RD/CLAY

1/1/2014

FRONTAGE ROADS

#### **Total Project Cost Information:**

#### Year of Expenditure (YOE) Project Cost Information:

Federal

**Fund Cat** 

Total Project Cost	\$417,144,000
Indirect Costs:	\$14,224,000
Contingencies:	\$28,000,000
Construction Cost:	\$280,000,000
Construction Engineering:	\$11,200,000
ROW Purchase:	\$70,000,000
Preliminary Engineering	\$13,720,000

**TOLL** \$280,000,000 \$280,000,000 YOE Cost: \$280,000,000 \$280,000,000

CONSTRUCT 4 MANAGED LANES WITH TWO 2-LANE

**HARRIS HCTRA** 0912-72-924 HEMPSTEAD RD

11547 JONES RD **GESSNER** 

С 1/1/2014 FRONTAGE ROADS & DC to BW 8

State

#### **Total Project Cost Information:**

#### Year of Expenditure (YOE) Project Cost Information:

Preliminary Engineering	\$17,640,000
ROW Purchase:	\$90,000,000
Construction Engineering:	\$14,400,000
Construction Cost:	\$360,000,000
Contingencies:	\$36,000,000
Indirect Costs:	\$18,288,000
Total Project Cost	\$536.328.000

_	Fund Cat	Federal	State	Local	Total
_	TOLL			\$360,000,000	\$360,000,000
_	YOE Cost:			\$360,000,000	\$360,000,000

**MANGUM** 

**HARRIS HCTRA** 0912-72-922 HEMPSTEAD RD

43RD ST/CLAY RD

CONSTRUCT 4 MANAGED LANES WITH TWO 2-LANE FRONTAGE ROADS

9/1/2010

11565

#### Year of Expenditure (YOE) Project Cost Information: **Total Project Cost Information:**

Total Project Cost	\$372,450,000
Indirect Costs:	\$12,700,000
Contingencies:	\$25,000,000
Construction Cost:	\$250,000,000
Construction Engineering:	\$10,000,000
ROW Purchase:	\$62,500,000
Preliminary Engineering	\$12,250,000

Fund Cat	Federal	State	Local	Total
TOLL			\$250,000,000	\$250,000,000
YOE Cost:			\$250,000,000	\$250,000,000

June 30, 2010 Houston-Galveston Area Council LET DATE

#### **HOUSTON-GALVESTON MPO** 2011-2014 TRANSPORTATION IMPROVEMENT PROGRAM **LOCALLY FUNDED REGIONALLY SIGNIFICANT FY 2014 PROJECTS**

COUNTY **SPONSOR CSJ NUMBER** STREET MPO ID FROM LIMIT SPONSOR ID TO LIMIT

Grouped Fiscal Year and Sorted by Street and Limits

PROJECT DESCRIPTION

**HCTRA HARRIS** 

PHASE

15215

HEMPSTEAD RD

**DESIGN 4 MANAGED LANES** 

W OF HUFFMEISTER JONES RD

Ε 1/1/2014

**Total Project Cost Information:** 

Year of Expenditure (YOE) Project Cost Information:

Contingencies: Indirect Costs:	\$2,500,000 \$1.270.000
Construction Cost:	\$0
Construction Engineering:	\$0
ROW Purchase:	\$0
Preliminary Engineering	\$25,000,000

Fund Cat Federal Local Total **TOLL** \$25,000,000 \$25,000,000 \$25,000,000 \$25,000,000 YOE Cost:

**HARRIS** CITY OF HOUSTON

**HUGHES RD** 

11815 BW 8 N-000705 CITYLIMIT 6/1/2014 C,E,R

REHABILITATION OF EXISTING CONCRETE 4-LANE BLVD INCLUDED SECTION & POINT RECONSTRUCTION OF CONCRETE ROADWAYS & CURBS, BRIDGE IMPROVEMENTS, SIDEWALKS, STREET LIGHTING AND UNDERGROUND

UTILITIES

**Total Project Cost Information:** 

Year of Expenditure (YOE) Project Cost Information:

Preliminary Engineering	\$286,362
ROW Purchase:	\$1,461,028
Construction Engineering:	\$292,206
Construction Cost:	\$5,844,113
Contingencies:	\$584,411
Indirect Costs:	\$296,881
Total Project Cost	\$8 765 000

Fund Cat	Federal	State	Local	Total
LOCAL			\$8,765,000	\$8,765,000
YOE Cost:			\$8,765,000	\$8,765,000

CONSTRUCT NEW 4-LANE DIVIDED ROADWAY W/RAISED **MEDIANS** 

**BRAZORIA** CITY OF PEARLAND

> PEARLAND PKWY S OF OILER DR

TR1302 DIXIE FARM RD C,E,R 7/1/2014 **Total Project Cost Information:** 

7622

C,E,R

Year of Expenditure (YOE) Project Cost Information:

Preliminary Engineering	\$291,328
ROW Purchase:	\$1,486,365
Construction Engineering:	\$297,273
Construction Cost:	\$5,945,459
Contingencies:	\$594,546
Indirect Costs:	\$302,029
Total Drainet Cont	£0.047.000

Fund Cat	Federal	State	Local	Total
LOCAL			\$8,917,000	\$8,917,000
YOE Cost:			\$8,917,000	\$8,917,000

Total Project Cost \$8,917,000 **HARRIS** CITY OF HOUSTON

6/1/2014

PINEMONT DR

**ELLA BLVD** 7736 N-000475 N. SHEPHERD PHASE II: ROW ACQUISITION, ENGINEERING & CONSTRUCTION OF TWO 24' CONCRETE ROADWAYS W/ CURBS, SIDEWALKS, STREET LIGHTING & UNDERGROUND

UTILITIES

**Total Project Cost Information:** 

Year of Expenditure (YOE) Project Cost Information:

Preliminary Engineering	\$196,026	Fund Cat	Federal	State	Local	Total
ROW Purchase:	\$1,000,133	LOCAL			\$6.000.000	\$6,000,000
Construction Engineering:	\$200,027	LOOAL			Ψ0,000,000	Ψ0,000,000
Construction Cost:	\$4,000,533	YOE Cost:			\$6,000,000	\$6,000,000
Contingencies:	\$400,053					
Indirect Costs:	\$203,227					
Total Project Cost	\$6,000,000					

Houston-Galveston Area Council

SPONSOR ID

#### **HOUSTON-GALVESTON MPO** 2011-2014 TRANSPORTATION IMPROVEMENT PROGRAM **LOCALLY FUNDED REGIONALLY SIGNIFICANT FY 2014 PROJECTS**

COUNTY SPONSOR **CSJ NUMBER** STREET MPO ID FROM LIMIT

Grouped Fiscal Year and Sorted by Street and Limits

PROJECT DESCRIPTION

PHASE LET DATE

**MONTGOMERY** MONTGOMERY COUNTY

TO LIMIT

SH 99

SEG G-2: DESIGN 4-LANE TOLLWAY WITH NON-CONTINUOUS

TWO 2-LANE FRONTAGE ROADS AND INTERCHANGES

15225 HARRIS C/L AT W END SPRING CREEK BR

US 59 N

Ε 9/1/2013

**Total Project Cost Information:** 

Year of Expenditure (YOE) Project Cost Information:

Preliminary Engineering	\$30,000,000	
ROW Purchase:	\$0	-
Construction Engineering:	\$0	=
Construction Cost:	\$0	
Contingencies:	\$3,000,000	
Indirect Costs:	\$1,524,000	
Total Project Cost	\$34,524,000	

Fund Cat Federal Local Total **TOLL** \$30,000,000 \$30,000,000 \$30,000,000 \$30,000,000 YOE Cost:

**HARRIS HCTRA** 

SH 99

SEG G-1: DESIGN 4-LANE TOLLWAY WITH NON-CONTINUOUS

2-LANE FRONTAGE ROADS

15207 IH 45 N

MONTGOMERY C/L @ W END SPRING CRK BRDG

Е 9/1/2013

Year of Expenditure (YOE) Project Cost Information: **Total Project Cost Information:** 

Preliminary Engineering	\$15,000,000
ROW Purchase:	\$0
Construction Engineering:	\$0
Construction Cost:	\$0
Contingencies:	\$1,500,000
Indirect Costs:	\$762,000
Total Project Cost	\$17 262 000

	Fund Cat	Federal	State	Local	Total
_	TOLL			\$15,000,000	\$15,000,000
_	YOE Cost:			\$15,000,000	\$15,000,000

CONSTRUCT DC'S WITH HEMPSTEAD MANAGED LANES

**HARRIS HCTRA** 0050-08-905 US 290 11374 S OF TELGE


S OF SH 6

С 9/1/2013


Year of Expenditure (YOE) Project Cost Information: **Total Project Cost Information:** 

Preliminary Engineering	\$2,303,000
ROW Purchase:	\$11,750,000
Construction Engineering:	\$1,880,000
Construction Cost:	\$47,000,000
Contingencies:	\$4,700,000
Indirect Costs:	\$2,387,600
Total Project Cost	\$70,020,600

	•	<u> </u>			
)	Fund Cat	Federal	State	Local	Total
)	TOLL			\$47,000,000	\$47,000,000
)	YOE Cost:			\$47,000,000	\$47,000,000
)					
)					



# **Chapter 5 Financial Plan**



Financial Plan Chapter 5 5–3

## Chapter 5 — Financial Plan

The TIP contains cost estimates for all capital projects, roadway, transit, bike/pedestrian, air quality improvements, etc., to be implemented in the Houston-Galveston TMA over a four-year period. Projects include those from TxDOT's Unified Transportation Plan (UTP) for the years covered by the TIP, as well as those submitted by transit agencies based on their anticipated 2011-2014 grant applications. Like the UTP, the TIP contains only aggregate costs.

Current law requires that the MPO identify all sources of funding that can be reasonably assumed to be available for programming. Projected transportation apportionment totals were obtained from TxDOT federal and state apportionment estimates and updates for the region for FY 2011-2014 and from FTA estimated apportionments published in the *Federal Register*. However, apportionments remain uncertain until Congress approves a reauthorization bill for transportation.

Apportionment and programmed totals for the 2011-2014 TIP are shown for all eight counties of the TMA on the following pages. This includes Liberty and Chambers counties, which are in TxDOT's Beaumont District. These results indicate that the 2011-2014 TIP is financially constrained.

# **Highway and Air Quality Programs**

Funding Category  1-PREV-M  2-METRO-TMA	FY 2011 Programmed \$	011 Authorized* \$	FY 2012 Programmed , \$ \$22,935,466	012 Authorized* \$ \$27,694,506	FY 2013 Programmed / \$	2013 Auti	Authorized*
4-ST-WIDE	\$	\$	\$	\$		\$	
5-CMAQ	\$49,593,025	\$50,703,688	\$49,145,548	\$48,905,233		\$50,029,167	\$50,029,167 \$51,039,864
6-BRIDGE	\$	\$	\$	\$		\$	
7-STP-MM	\$41,801,306	\$44,813,254	\$33,706,957	\$56,013,541		\$29,607,389	\$29,607,389 \$58,458,437
8-SAFE	\$	\$	\$	\$		\$	
9-STP-ENH	\$5,461,390	\$5,461,390	\$3,761,261	\$3,761,261		\$12,281,578	\$12,281,578 \$12,281,578
10-MISC	\$1,161,711	\$1,161,711	\$40,071,769	\$40,071,769		\$13,859,703	\$13,859,703 \$13,859,703
11-ST DIST DISC	\$1,460,000	\$2,500,000	\$2,500,000	\$2,500,000		\$2,126,544	\$2,126,544 \$2,500,000
12-STRATEGIC	\$	\$	\$6,500,000	\$7,300,000		\$	
10-ARRA	\$	\$	\$	\$		\$	
PROP-14	\$	\$	\$	\$		\$	
PROP-12	\$279,339,000	\$279,339,000	\$	\$		\$	\$
PTF	\$26,968,000	\$26,968,000	\$11,539,000	\$11,539,000		\$52,999,000	\$52,999,000 \$52,999,000
SUBTOTAL	\$405,784,432	\$410,947,043	\$170,160,001	\$197,785,310	44	\$160,903,381	3160,903,381 \$191,138,582
LOCAL CONTRIBUTION	\$2,974,624	\$2,974,624	\$30,847,262	\$30,847,262		\$50,013,582	\$50,013,582 \$50,013,582
TOTAL (FED/STATE)	\$408,759,056	\$413,921,667	\$201,007,263	\$228,632,572	<del>\$</del>	210,916,963	\$210,916,963 \$241,152,164

\$3,134,682,390	\$3,134,682,390	\$3,018,122,529	\$2,987,887,328	\$1,658,935,563	\$1,631,310,254	\$2,121,644,736	GRAND TOTAL \$2,116,482,125	GRAND TOTAL
\$592,443,588	\$592,443,588	\$472,610,921	\$472,610,921	\$431,474,500	\$431,474,500	\$225,992,000	\$225,992,000	LOCAL TRANSIT
\$850,183,222	\$850,183,222	\$802,196,102	\$802,196,102	\$795,068,491	\$795,068,491	\$521,136,392	\$521,136,392	TRANSIT
\$1,424,154,000	\$1,424,154,000	\$1,502,163,342	\$1,502,163,342	\$203,760,000	\$203,760,000	\$960,594,677	\$960,594,677	LOCAL (INC TOLL)

<sup>\*</sup> Authorized amounts are either program letting caps (5-CMAQ, 7-STP-MM, 11-ST DIST DISC) or amounts programmed for specific projects in the 2010 UTP.



Chapter 5 **5-5** 

# **Highway and Air Quality Programs, Continued**

Funding Category		Grand Total (20	11-2014)	
	Programmed	Authorized*	Net Balance Under/(Over)	Percentage
1-PREV-M	\$	\$	\$	N/A
2-METRO-TMA	\$104,240,636	\$108,999,676	\$4,759,040	4.57%
4-ST-WIDE	\$	\$	\$	N/A
5-CMAQ	\$176,949,583**	\$202,030,851	\$25,081,268**	14.17%
6-BRIDGE	\$	\$	\$	N/A
7-STP-MM	\$161,242,320**	\$218,135,609	\$56,893,289**	35.28%
8-SAFE	\$	\$	\$	N/A
9-STP-ENH	\$21,504,229	\$21,504,229	\$	0.00%
10-MISC	\$58,639,813	\$58,639,813	\$	0.00%
11-ST DIST DISC	\$8,586,544	\$10,000,000	\$1,413,456	16.46%
12-STRATEGIC	\$38,847,000	\$39,647,000	\$800,000	2.06%
10-ARRA	\$	\$	\$	N/A
PROP-14	\$	\$	\$	N/A
PROP-12	\$279,339,000	\$279,339,000	\$	0.00%
PTF	\$91,506,000	\$91,506,000	\$	0.00%
SUBTOTAL	\$940,855,125	\$1,029,802,178	\$88,947,053	9.45%
LOCAL CONTRIBUTION	\$147,729,737	\$147,729,737	\$	0.00%
TOTAL (FED/STATE)	\$1,088,584,862	\$1,177,531,915	\$88,947,053	8.17%

LOCAL (INC TOLL)	\$4,090,672,019	\$4,090,672,019
TRANSIT	\$2,968,584,207	\$2,968,584,207
LOCAL TRANSIT	\$1,722,521,009	\$1,722,521,009
GRAND TOTAL	\$9,870,362,097	\$9,959,309,150

<sup>\*</sup> Authorized amounts are either program letting caps (CMAQ, STP-MM) or amounts programmed for specific projects in the 2010 UTP.

<sup>\*\*</sup> Does not reflect local contributions charged against CMAQ and STP-MM UTP letting caps (\$1,748,811 and \$34,923,646, respectively).

# **Transit Programs**

#### **Federal Dollars**

Federal Transit					
Program	FY 2011	FY 2012	FY 2013	FY 2014	TOTAL
Section 5307 (>200k)	\$68,638,439	\$67,295,082	\$65,118,409	\$67,906,821	\$268,958,751
Section 5307 (<200k)	\$5,601,447	\$5,601,447	\$5,601,447	\$5,601,447	\$22,405,788
Section 5308	\$	\$	\$	\$	\$
Section 5309	\$267,420,000	\$331,640,000	\$340,437,969	\$454,371,386	\$1,393,869,355
Section 5310	\$1,296,823	\$1,296,823	\$1,296,823	\$1,296,823	\$5,187,292
Section 5316	\$7,132,740	\$2,983,501	\$2,983,501	\$2,983,501	\$16,083,243
Section 5317	\$4,550,571	\$1,317,996	\$1,317,996	\$1,317,996	\$8,504,559
TOTAL	\$354,640,020	\$410,134,849	\$416,756,145	\$533,477,974	\$1,715,008,988

#### **Total Dollars**

Transit Programs	Federal	State	Local	TOTAL
Section 5307 (>200k)	\$268,958,751	\$	\$76,626,459	\$345,585,210
Section 5307 (<200k)	\$22,405,788	\$5,470,304	\$14,654,484	\$42,530,576
Section 5308	\$	\$	\$	\$
Section 5309	\$1,393,869,355	\$	\$1,150,677,022	\$2,544,546,377
Section 5310	\$5,187,292	\$	\$	\$5,187,292
Section 5316	\$16,083,243	\$	\$4,020,810	\$20,104,053
Section 5317	\$8,504,559	\$	\$2,126,140	\$10,630,699
Local Transit	\$	\$	\$1,722,521,009	\$1,722,521,009
TOTAL	\$1,715,008,988	\$5,470,304	\$2,970,625,924	\$4,691,105,216

# Section 5311 Transit Program\*

Federal Dollars	FY 2011	FY 2012	FY 2013	FY 2014	TOTAL
Section 5311	\$887,884	\$887,884	\$887,884	\$887,884	\$3,551,536

<b>Total Dollars</b>	Federal	State	Local	TOTAL
Section 5311	\$3,551,536	\$2,534,856	\$3,519,484	\$9,605,876

<sup>\* 5311</sup> funding is programmed in the Statewide Transportation Improvement Program (STIP) by the Texas Department of Transportation. This summary is provided for information purposes only.



**Houston-Galveston Area Council** 

Chapter 5 **5-7** 

# **TIP Project by Funding Category and Funding Source**

Funding Category	Total Federal	<b>Total State</b>	Total Local	Grand Total
1-PREV-M	\$	\$	\$	\$
2-METRO-TMA	\$83,734,078	\$20,506,558	\$	\$104,240,636
4-ST-WIDE	\$	\$	\$	\$
5-CMAQ	\$143,611,165	\$6,706,846	\$26,631,572	\$176,949,583
6-BRIDGE	\$	\$	\$	\$
7-STP-MM	\$128,993,856	\$9,865,278	\$22,383,186	\$161,242,320
8-SAFE	\$	\$	\$	\$
9-STP-ENH	\$17,690,334	\$696,190	\$3,117,705	\$21,504,229
10-MISC	\$44,483,082	\$7,370,259	\$6,786,472	\$58,639,813
11-ST DIST DISC	\$6,869,235	\$1,717,309	\$	\$8,586,544
12-STRATEGIC	\$31,077,600	\$7,769,400	\$	\$38,847,000
10-ARRA	\$	\$	\$	\$
PROP-14	\$	\$	\$	\$
PROP-12	\$	\$279,339,000	\$	\$279,339,000
PTF	\$	\$	\$91,506,000	\$91,506,000
SUBTOTAL	\$456,459,350	\$333,970,840	\$150,424,935	\$940,855,125
LOCAL CONTRIBUTION	\$	\$	\$147,729,737	\$147,729,737
TOTAL (FED/STATE)	\$456,459,350	\$333,970,840	\$298,154,672	\$1,088,584,862
LOCAL (INC TOLL)	\$	\$	\$4,090,672,019	\$4,090,672,019
TRANSIT	\$1,715,008,988	\$5,470,304	\$1,248,104,915	\$2,968,584,207
LOCAL TRANSIT	\$	\$	\$1,722,521,009	\$1,722,521,009
GRAND TOTAL	\$2,171,468,338	\$339,441,144	\$7,359,452,615	\$9,870,362,097

# **TIP Projects by Coordinated Development Program**

	FY 2011	FY 2012	FY 2013	FY 2014	<b>Grand Total</b>
Program 1	\$900,696,620	\$150,514,039	\$1,440,554,925	\$1,631,396,844	\$4,123,162,428
Program 2	\$47,171,702	\$30,431,374	\$39,074,558	\$19,303,501	\$135,981,135
Program 3	\$411,060,972	\$213,745,980	\$207,433,330	\$12,198,244	\$844,438,526
Program 4	\$757,552,831	\$1,236,618,861	\$1,300,824,515	\$1,471,783,801	\$4,766,780,008
<b>Grand Total</b>	\$2,116,482,125	\$1,631,310,254	\$2,987,887,328	\$3,134,682,390	\$9,870,362,097

# **TIP Projects by County and Fiscal Year**

County Name	FY 2011	FY 2012	FY 2013	FY 2014	Grand Total
Brazoria	\$54,346,136	\$38,025,271	\$41,975,948	\$10,859,790	\$145,207,145
Fort Bend	\$176,133,728	\$153,557,100	\$127,633,719	\$22,357,698	\$479,682,245
Galveston	\$51,986,810	\$39,819,010	\$23,736,463	\$18,214,416	\$133,756,699
Harris	\$1,704,795,462	\$1,355,336,564	\$2,753,840,231	\$3,027,133,171	\$8,841,105,428
Liberty	\$	\$	\$16,085,556	\$	\$16,085,556
Montgomery	\$53,375,277	\$19,670,441	\$3,489,544	\$37,429,815	\$113,965,077
Multiple	\$75,844,712	\$24,901,868	\$21,125,867	\$18,687,500	\$140,559,947
<b>Grand Total</b>	\$2,116,482,125	\$1,631,310,254	\$2,987,887,328	\$3,134,682,390	\$9,870,362,097




Financial Plan Chapter 5 5–9

**TIP Projects by Sponsor and Fiscal Year** 

Sponsor	FY 2011	FY 2012	FY 2013	FY 2014	Grand Total
AIRLINE IMPROVEMENT DISTRICT	\$	\$3,181,754	\$	\$	\$3,181,754
BRAZORIA COUNTY	\$76,196,011	\$36,082,481	\$40,033,158	\$	\$152,311,650
CITY OF ALVIN	\$980,335	\$	\$	\$	\$980,335
CITY OF BAYTOWN	\$13,500,000	\$	\$	\$	\$13,500,000
CITY OF CONROE	\$12,441,733	\$	\$	\$	\$12,441,733
CITY OF FRIENDSWOOD	\$	\$	\$	\$4,472,000	\$4,472,000
CITY OF GALVESTON	\$2,930,000	\$	\$	\$	\$2,930,000
CITY OF HOUSTON	\$274,963,035	\$58,734,629	\$59,500,458	\$29,830,412	\$423,028,534
CITY OF KATY	\$2,000,000	\$	\$	\$	\$2,000,000
CITY OF LA PORTE	\$10,125,200	\$	\$	\$	\$10,125,200
CITY OF LEAGUE CITY	\$15,149,000	\$	\$	\$	\$15,149,000
CITY OF MISSOURI CITY	\$23,940,000	\$	\$	\$	\$23,940,000
CITY OF PASADENA	\$18,981,072	\$1,500,000	\$	\$2,536,832	\$23,017,904
CITY OF PEARLAND	\$25,227,000	\$	\$	\$8,917,000	\$34,144,000
CITY OF PINEY POINT VILLAGE	\$6,100,000	\$	\$	\$	\$6,100,000
CITY OF RICHMOND	\$3,038,000	\$	\$	\$	\$3,038,000
CITY OF ROSENBERG	\$5,375,000	\$	\$	\$	\$5,375,000
CITY OF SOUTHSIDE PLACE	\$884,000	\$	\$	\$	\$884,000
CITY OF STAFFORD	\$	\$215,779	\$950,000	\$	\$1,165,779
CITY OF SUGAR LAND	\$70,993,766	\$2,800,859	\$	\$	\$73,794,625
CITY OF TEXAS CITY	\$27,700,000	\$	\$	\$	\$27,700,000
DOWNTOWN MANAGEMENT DISTRICT	\$35,000,000	\$	\$	\$	\$35,000,000
FBCTRA	\$	\$145,000,000	\$75,000,000	\$	\$220,000,000
FORT BEND COUNTY	\$70,186,962	\$4,458,862	\$51,683,719	\$22,357,698	\$148,687,241
GREATER GREENSPOINT MANAGEMENT					
DISTRICT	\$	\$	\$3,333,027	\$	\$3,333,027
GULF COAST CENTER	\$4,235,498	\$4,235,498	\$4,235,498	\$4,235,498	\$16,941,992
HARRIS COUNTY	\$125,136,990	\$34,002,590	\$26,639,068	\$25,695,445	\$211,474,093
HCTRA	\$130,000,000	\$15,000,000	\$1,363,007,342	\$1,362,000,000	\$2,870,007,342
H-GAC	\$4,421,250	\$12,937,500	\$11,952,500	\$10,437,500	\$39,748,750
ISLAND TRANSIT	\$2,915,102	\$2,915,102	\$2,915,102	\$10,639,407	\$19,384,713
METRO	\$688,627,167	\$1,203,727,167	\$1,250,884,049	\$1,435,792,918	\$4,579,031,301
MIDTOWN MANAGEMENT DISTRICT	\$4,938,839	\$	\$	\$	\$4,938,839
MONTGOMERY COUNTY	\$13,108,000	\$6,511,858	\$	\$30,000,000	\$49,619,858
PORT OF GALVESTON	\$1,000,000	\$	\$	\$	\$1,000,000
PORT OF HOUSTON AUTHORITY	\$2,870,740	\$	\$12,399,000	\$	\$15,269,740
SOUTHWEST HOUSTON	<b>ዕር ፈ</b> ንስ ንስን	rh.	φ	φ <b>Ε1 Γ</b> Ω1	¢E 470 004
REDEVELOPMENT AUTHORITY	\$5,628,393	\$ \$4.11E.000	\$	\$51,591	\$5,679,984
TEXAS PARKS & WILDLIFE THE DISTRICT (BRAZOS TRANSIT	\$	\$4,115,000	\$3,915,595	\$	\$8,030,595
DISTRICT (BRAZOS TRANSIT	\$3,489,544	\$3,459,544	\$3,489,544	\$7,429,815	\$17,868,447
TIMBER LANE UTILITY DISTRICT	\$	\$	\$4,284,141	\$	\$4,284,141
TXDOT BEAUMONT DISTRICT	\$	\$	\$16,085,556	\$	\$16,085,556
TXDOT HOUSTON DISTRICT	\$373,595,349	\$48,677,132	\$32,366,839	\$173,612,580	\$628,251,900
UNSPONSORED (TBD)	\$14,604,139	\$6,673,694	\$6,673,694	\$6,673,694	\$34,625,221
UPPER KIRBY DISTRICT	\$	\$2,469,605	\$	\$	\$2,469,605
UPTOWN HOUSTON DISTRICT	\$46,200,000	\$	\$18,539,038	\$	\$64,739,038
US COAST GUARD	\$	\$34,611,200	\$	\$	\$34,611,200
Grand Total	\$2,116,482,125	\$1,631,310,254	\$2,987,887,328	\$3,134,682,390	\$9,870,362,097
Orana rotai	72/110/102/120	¥ 1/00 1/0 10/207	72170710071020	70110110021070	77101010021071



# Chapter 6 Self Certification and Compliance







#### NO. 1002-UPWP

#### MPO SELF-CERTIFICATION

WHEREAS, In accordance with Title 43, Part 1, Chapter 15, Subchapter A, Rule §15.5 of the Texas Administrative Code, the Texas Department of Transportation, and the Houston-Galveston Area Council Metropolitan Planning Organization for the Houston, Galveston, Texas City, La Marque, Lake Jackson, and Woodlands urbanized areas hereby certify that the transportation planning process is addressing the major issues in the metropolitan planning area and is being conducted in accordance with all applicable requirements of:

- (1) 23 U.S.C. 134, 49 U.S.C. 5303, and this subpart; (compliance with Metropolitan Planning)
- (2) In non-attainment and maintenance areas, sections 174 and 176 (c) and (d) of the Clean Air Act, as amended (42 U.S.C. 7504, 7506 (c) and (d)) and 40 CFR part 93;
- (3) Title VI of the Civil Rights Act of 1964, as amended (42 U.S.C. 2000d-1) and 49 CFR part 21;
- (4) 49 U.S.C. 5332, prohibiting discrimination on the basis of race, color, creed, national origin, sex, or age in employment or business opportunity;
- (5) Section 1101(b) of the SAFETEA-LU (Public Law 109-59) and 49 CFR part 26 regarding the involvement of disadvantaged business enterprises in USDOT funded projects;
- (6) 23 CFR part 230, regarding the implementation of an equal employment opportunity program on Federal and Federal-aid highway construction contracts;
- (7) The provisions of the Americans with Disabilities Act of 1990 (42 U.S.C. 12101 et seq.) and 49 CFR parts 27, 37, and 38;
- (8) The Older Americans Act, as amended (42 U.S.C. 6101), prohibiting discrimination on the basis of age in programs or activities receiving Federal financial assistance;
- (9) Section 324 of title 23 U.S.C. regarding the prohibition of discrimination based on gender; and

(10) Section 504 of the Rehabilitation Act of 1973 (29 U.S.C. 794) and 49 CFR part 27 regarding discrimination against individuals with disabilities.

1 2 1 )\_\_\_\_\_

signatures this 25th day of June, 2010

Delvin Dennis, P.E. District Engineer Texas Department of Transportation

Houston District

Witness these

Date

James Patterson, Chairman

Transportation Policy Council for the Houston-Galveston Transportation Management Area

6-25-2016

Date

# **Chapter 6 —Self Certification and Compliance**

#### MPO Self Certification

The State and the MPO must annually certify to FHWA and FTA that the planning process is being conducted in accordance with all applicable transportation planning requirements. The planning process will undergo joint review and evaluation by FHWA, FTA and TxDOT to determine if the process meets requirements. The Federal administrators will take the appropriate action for each TMA to either issue certification action, or deny certification if the TMA planning process fails to substantially meet requirements. If FHWA and FTA jointly determine that the transportation planning process in a TMA does not substantially meet the requirements, they may withhold, in whole or in part, the apportionment attributed to the relevant metropolitan planning area or withhold approval of all or certain categories of projects. Upon full, joint certification by FHWA and FTA, all funds withheld will be restored to the metropolitan area, unless they have lapsed. For non-TMA areas TxDOT will determine whether a MPOs transportation planning process substantially meets requirements and act accordingly. (23 CFR 450.334; 49 CFR 613; USC Title 23, Sec. 134; and USC Title 49, Ch. 53, Sec's 5303 – 5306)

#### Title VI, Civil Rights Act of 1964

Title VI prohibits exclusion from participation in, denial of benefits of, and discrimination under federally assisted programs on grounds of race, color, or national origin. Title VI assurance regulations were also executed by each State prohibiting discrimination on the basis of sex or disability. (USC Title 23, Sec. 324 and USC Title 29, Sec. 794)

Sections 2.05 Equal Employment Opportunity, 2.06 Affirmative Action, and 2.07 Sexual Harassment of the H-GAC Personnel Policies, adopted March 15, 2004, cite the MPO's compliance with the Title IV, Civil Rights Act of 1964.

#### Environmental Justice

In support of Title VI regulations, each Federal agency must identify and address, as appropriate, disproportionately high and adverse human health or environmental effects of its programs, policies, and activities on minority and low-income populations. State Highway agency responsibilities are to develop procedures for the collection of statistical data (race, color, religion, sex, and national origin) of participants in, and beneficiaries of State highway programs, i.e., relocatees, affected citizens and affected communities. Recipients of federally assisted programs shall keep documentation, for federal review, demonstrating extent to which members of target populations are beneficiaries of such programs. (EO 12898, 23 CFR 200.9 (b)(4), and 49 CFR 21.9 (b))

In conjunction with the 2035 RTP development, regional and sub regional environmental and socioeconomic analyses were conducted, including Title VI & environmental Justice Accessibility. 1.) Summary of average travel times to jobs and other trip purposes by mode for low-income and minority travelers compared to others; 2.) Assessment of the social impacts of transportation projects in low-income and minority areas; and 3) the development of a Transit Need Index to identify transit need in the region. (See 2010-11 UPWP Subtask 4.1: Development/Maintenance of the RTP). Staff has completed



Chapter 6 6-5

and begun implementing the methodology for the Title VI Environmental Justice element of the 2035 RTP.

#### Disadvantaged Business Enterprises in Planning Projects

The Disadvantaged Business Enterprise (DBE) program ensures equal opportunity in transportation contracting markets, addresses the effects of discrimination in transportation contracting, and promotes increased participation in federally funded contracts by small, socially and economically disadvantaged businesses, including minority and women owned enterprises. The statute provides that at least 10% of the amounts made available for any Federal-aid highways, mass transit, and transportation research and technology program be expended with certified DBEs. (SAFETEA-LU, Pub. L. 105-178, Sec. 1101(b); CFR 49, Subtitle A, Part 26)

Pursuant to Section 49 Code of Federal Regulations Part 26, the Houston-Galveston Area Council has proposed an overall goal of 22% for the participation of DBEs in its Transportation Department contracts funded by the U.S. Department of Transportation (DOT), through the Federal Aviation Administration, Federal Highway Administration and Federal Transit Administration, effective October 1, 2010 through September 30, 2013.

#### Americans with Disabilities Act of 1990

Programs and activities funded with federal dollars are prohibited from discrimination based on disability. Compliance with the applicable regulations is a condition of receiving federal financial assistance from the Department of Transportation. (Pub. L. 101-336, 104 Stat. 327 as amended; 49 CFR Parts 27, 37 and 38)

Section 2.08 of the H-GAC Personnel Policies, adopted May 16, 2001, cites the MPO's compliance with the American Disabilities Act of 1990. In addition, the H-GAC was instrumental in assuring its place of business, 3555 Timmons Lane, complies with all ADA requirements. Accessibility Consultants Incorporated performed a building property evaluation in March 1992. As of December 31, 2000, all noted discrepancies were corrected. As of December 31, 2001, ten additional handicapped spaces were added to the level 5 covered area of the parking garage. The most recent inspection was conducted in April 2007. All meetings, funded with federal dollars or as part of doing business, are held only in ADA compliant facilities.

#### Restrictions On Influencing Certain Federal Activities

No appropriated funds may be expended by the recipient of a federal contract, grant, loan, or cooperative agreement to pay any person for influencing a federal employee regarding the award of Federal contracts, grants, loans or cooperative agreements. (49 CFR, Part 20)

Sections 3.04 Outside Activities, 3.05 Gifts and Gratuities, 3.06 Conflict of Interest, and 3.07 Political Activity of the H-GAC Personnel Policies, adopted March 15, 2004, cites the MPO's compliance with the Restrictions on Influencing certain Federal Activities.

#### Clean Air Act: Air Pollution Prevention & Control

All State and local transportation officials will take part in a 3-C planning process in non-attainment areas to determine which planning elements will be developed, adopted and implemented to maintain or improve the air quality for said area. In non-attainment areas that include more than one state, the affected states may jointly undertake and implement air quality planning procedures. Activities not




conforming to approved plans will not be financially supported by the federal government. Priority of funding will be given to those projects or programs that achieve and maintain national primary ambient air quality standards. (42 USC, Ch. 85, Sec's. 7408, 7410, 7504, 7505a 7511, 7512, 7506 (c) and (d) and 7604; 49 USC, Ch. 53, 23 USC, Sec. 134)

UPWP Subtasks 1.3, 1.4, 2.1, 3.3, 4.1, 4.2, 4.3, 4.4, 5.1, 5.2, 5.3, 6.1, 6.2, and 6.3 address various aspects of the CAA requirements, including public outreach, SIP development, air quality conformity attainment, financial constraints, alternative modes of travel, and contributions to maintaining national primary ambient air quality standards.



# Appendix A Progress From 2008-2011 Transportation Improvement Program




# Appendix A — Progress from 2008-2011 TIP

## **Organization of this Table**

Appendix A of the 2011-2014 TIP contains the projects that have been that have been implemented or let for contract in the Houston-Galveston TMA during the timeframe of the previous Transportation Improvement Program (2008-2011 TIP). Projects expected to let in the remainder of the current fiscal year (FY 2010) are also listed in this appendix. This project listing is sorted by county, street name, and unique project identifiers (CSJ Number, MPOID).

TABLE A-1 2008-2011 TRANSPORTATION IMPROVEMENT PROGRAM FOR PROJECTS LET TO CONTRACT ORGANIZATION

County	County were the project is located.
MPO ID	Sequential number given to all projects used for identification by H-GAC that
	corresponds to the GIS and modeling networks and RTP.
CSJ Number	The Control Section Job Number is TxDOT's statewide system for identifying a
	highway project on the state system with the control being the most general and
	section and job breakdown being more specific as to location. The CSJ is a unique
	identifying nine-digit number for a project.
Sponsor ID	Number sponsor assigns their projects such as a Capital Improvement Program (CIP) number.
Let Date	Estimated date for project to be let to contract.
Sponsor	Sponsor Agency usually the agency submitting project and providing matching
	funds.
Street	Street/Highway where project is located. If project is not located on a specific
	facility then VA or N/A is listed for street.
From Limit	Beginning limit of the project.
To Limit	Ending limit of the project.
Project Description	Scope of work or description of project as submitted by the sponsor.
Funding	The source of funds: See Appendix C for detailed descriptions of funding
	categories.
Federal	Federal funds programmed for that funding category
State	State funds programmed for that funding category
Local	Local funds programmed for that funding category (match)
Total	Amount programmed for that funding category
Project Totals:	
Federal	Total Federal funds programmed for the project
State	Total State funds programmed for the project
Local	Total Local funds programmed for the project
Total	Total programmed for the project



T-4-1

#### **HOUSTON-GALVESTON MPO**

# 2011-2014 TRANSPORTATION IMPROVEMENT PROGRAM PROGRESS FROM 2008-2011 TRANSPORTATION IMPROVEMENT PROGRAM

COUNTY SPONSOR
CSJ NUMBER STREET
MPO ID FROM LIMIT
SPONSOR ID TO LIMIT
FISCAL YEAR LET DATE

**BRAZORIA COUNTY PROJECTS** 

Grouped by County and Sorted by Street, CSJ Number and MPOID

PROJECT DESCRIPTION

BRAZORIA TXDOT HOUSTON DISTRICT

0912-31-212 BISSELL RD

13955 AT E FORK CHOCOLATE BAYOU

FY2009 7/1/2009

#### Year of Expenditure (YOE) Project Cost Information:

_	Fund Cat	Federal	State	Local	Total
	6	\$284,365	\$71,091		\$355,457
	LOCAL CONT			\$85,133	\$85,133
-	YOE Cost:	\$284,365	\$71,091	\$85,133	\$440,590

WIDEN FROM 2 TO 4-LANE DIVIDED URBAN SECTION

REPLACE BRIDGE (NBI# 12020W00010001)

BRAZORIA CITY OF PEARLAND

**BROADWAY ST** 

ALMEDA SCHOOL RD

TR0810 SH 288 FY2008 6/1/2008

7620

#### Year of Expenditure (YOE) Project Cost Information:

	Fund Cat	Federal	State	Local	Total
	LOCAL			\$9,168,904	\$9,168,904
_	YOE Cost:			\$9,168,904	\$9,168,904

BRAZORIA CITY OF FREEPORT 0912-31-137 CITY OF FREEPORT

10338 N OF DOW BARGE CANAL BRIDGE

2ND ST

FY2008 9/1/2007

#### Year of Expenditure (YOE) Project Cost Information:

**BEAUTIFICATION** 

_	Fund Cat	Federal	State	Local	Total
	9	\$944,515		\$314,839	\$1,259,354
_	YOE Cost:	\$944,515		\$314,839	\$1,259,354

REPLACE BRIDGE (NBI# 12020W00215001)

BRAZORIA TXDOT HOUSTON DISTRICT

0912-31-216 CLARK RD

13959 AT CHOCOLATE BAYOU

FY2010 11/1/2009

#### Year of Expenditure (YOE) Project Cost Information:

F..... d C-4

YOE Cost:	\$290,664	\$72,666	\$136,176	\$499,507
LOCAL CONT			\$136,176	\$136,176
6	\$290,664	\$72,666		\$363,331
Fund Cat	Federal	State	Local	lotai

REPLACE BRIDGE (NBI# 12020D00277001)

BRAZORIA TXDOT HOUSTON DISTRICT

0912-31-202 CLIFFORD ST

13948 AT DRAINAGE DITCH

FY2009 7/1/2009

#### Year of Expenditure (YOE) Project Cost Information:

Local	State	Federal	Fund Cat
	\$105,996	\$423,987	6
	\$105,996	\$423,987	YOE Cost:
		\$105,996	\$423,987 \$105,996

Houston-Galveston Area Council June 30, 2010

#### **HOUSTON-GALVESTON MPO** 2011-2014 TRANSPORTATION IMPROVEMENT PROGRAM

PROGRESS FROM 2008-2011 TRANSPORTATION IMPROVEMENT PROGRAM

**BRAZORIA COUNTY PROJECTS** 

**SPONSOR** COUNTY **CSJ NUMBER** STREET FROM LIMIT MPO ID SPONSOR ID TO LIMIT **FISCAL YEAR** LET DATE

Grouped by County and Sorted by Street, CSJ Number and MPOID PROJECT DESCRIPTION

TXDOT HOUSTON DISTRICT BRAZORIA

0912-31-168 **CR 100** 

13922 AT BRAZOS RIVER AUTHORITY CANAL

FY2010 10/1/2009

Year of Expenditure (YOE) Project Cost Information:

Total	Local	State	Federal	Fund Cat
\$299,603		\$59,920	\$239,682	6
\$185,173	\$185,173			LOCAL CONT
\$484,776	\$185,173	\$59,920	\$239,682	YOE Cost:

REPLACE BRIDGE AND APPROACHES

REPLACE BRIDGE (NBI# 12020AA0649001)

BRAZORIA **BRAZORIA COUNTY** 0912-31-189 CR 101C (ALLEN RD)

11303 AT BRAZORIA RIVER AUTHORITY CANAL

FY2009 4/1/2009

Year of Expenditure (YOE) Project Cost Information:

Total	Local	State	Federal	Fund Cat
\$390,457		\$78,091	\$312,366	6
\$137,781	\$137,781			LOCAL CONT
\$528.238	\$137.781	\$78.091	\$312.366	YOE Cost:

REPLACE BRIDGE (NBI# 12020M00385001)

**BRAZORIA** TXDOT HOUSTON DISTRICT

0912-31-197 CR 105

13944 AT HICKORY SLOUGH

FY2011 11/1/2010

Year of Expenditure (YOE) Project Cost Information:

Total	Local	State	Federal	Fund Cat
\$348,000		\$69,600	\$278,400	6
\$348,000		\$69,600	\$278,400	YOE Cost:

REPLACE BRIDGE (NBI# 12020AA0638002)

BRAZORIA TXDOT HOUSTON DISTRICT

0912-31-220 CR 115

13961 AT DRAINAGE DITCH

FY2010 11/1/2009

Year of Expenditure (YOE) Project Cost Information:

	Fund Cat	Federal	State	Local	Total
	6	\$359,956	\$44,994	\$44,994	\$449,945
Y	OE Cost:	\$359,956	\$44,994	\$44,994	\$449,945

REPLACE BRIDGE

**BRAZORIA** TXDOT HOUSTON DISTRICT

0912-31-116 CR 121

7150 AT HAYES CREEK

FY2009 11/1/2008

Year of Expenditure (YOE) Project Cost Information:

	Fund Cat	Federal	State	Local	Total
-	6	\$341,120	\$85,280		\$426,400
-	YOE Cost:	\$341,120	\$85,280		\$426,400

June 30, 2010 Houston-Galveston Area Council

#### 2011-2014 TRANSPORTATION IMPROVEMENT PROGRAM PROGRESS FROM 2008-2011 TRANSPORTATION IMPROVEMENT PROGRAM

COUNTY **SPONSOR CSJ NUMBER** STREET MPO ID FROM LIMIT SPONSOR ID TO LIMIT **FISCAL YEAR** LET DATE

**BRAZORIA COUNTY PROJECTS** Grouped by County and Sorted by Street, CSJ Number and MPOID

PROJECT DESCRIPTION

REPLACE BRIDGE

TXDOT HOUSTON DISTRICT BRAZORIA

0912-31-165 CR 121 13919 AT DRAW

FY2010 11/1/2009

Year of Expenditure (YOE) Project Cost Information:

Fund Cat	Federal	State	Local	Total
6	\$237,571	\$59,392		\$296,964
LOCAL CONT			\$195,176	\$195,176
YOE Cost:	\$237,571	\$59,392	\$195,176	\$492,140

REPLACE BRIDGE (NBI# 12020AA0652002)

BRAZORIA TXDOT HOUSTON DISTRICT

CR 128 13923 AT DRAINAGE DITCH

FY2009 7/1/2009

0912-31-169

Year of Expenditure (YOE) Project Cost Information:

Total	Local	State	Federal	Fund Cat
\$439,129		\$87,825	\$351,303	6
\$439,129		\$87,825	\$351,303	YOE Cost:

REPLACE BRIDGE (NBI# 12020AA0920001)

BRAZORIA TXDOT HOUSTON DISTRICT

0912-31-186 CR 155

13940 AT DRAINAGE DITCH

FY2009 7/1/2009

Year of Expenditure (YOE) Project Cost Information:

Total	Local	State	Federal	Fund Cat
\$264,992		\$52,998	\$211,993	6
\$264,992		\$52,998	\$211,993	YOE Cost:

REPLACE BRIDGE (NBI# 12020AA0846001)

**BRAZORIA** TXDOT HOUSTON DISTRICT

0912-31-180 CR 159

13935 AT HALLS BAYOU

FY2009 7/1/2009

Year of Expenditure (YOE) Project Cost Information:

Total	Local	State	Federal	Fund Cat	
\$355,846		\$71,169	\$284,677	6	
\$88,775	\$88,775			LOCAL CONT	
\$444,621	\$88,775	\$71,169	\$284,677	YOE Cost:	

REPLACE BRIDGE (NBI# 12020AA0842001)

**BRAZORIA** TXDOT HOUSTON DISTRICT

0912-31-178 CR 160

13933 AT MUSTANG BAYOU

FY2009 7/1/2009

Year of Expenditure (YOE) Project Cost Information:

Total	Local	State	Federal	Fund Cat
\$802,547		\$160,509	\$642,037	6
\$802,547		\$160,509	\$642,037	YOE Cost:

Houston-Galveston Area Council June 30, 2010

#### **HOUSTON-GALVESTON MPO** 2011-2014 TRANSPORTATION IMPROVEMENT PROGRAM

PROGRESS FROM 2008-2011 TRANSPORTATION IMPROVEMENT PROGRAM

**BRAZORIA COUNTY PROJECTS** 

**SPONSOR** COUNTY **CSJ NUMBER** STREET MPO ID FROM LIMIT SPONSOR ID TO LIMIT **FISCAL YEAR** LET DATE

Grouped by County and Sorted by Street, CSJ Number and MPOID PROJECT DESCRIPTION

TXDOT HOUSTON DISTRICT BRAZORIA

0912-31-182 CR 160

13937 AT DRAINAGE DITCH

FY2009 3/1/2009

Year of Expenditure (YOE) Project Cost Information:

Fund Cat	Federal	State	Local	Total
6	\$435,235	\$108,808		\$544,044
YOE Cost:	\$435,235	\$108,808		\$544,044

REPLACE BRIDGE AND APPROACHES (NBI# 12020AA0853002)

REPLACE BRIDGE (NBI# 12020AA0853001)

BRAZORIA TXDOT HOUSTON DISTRICT

0912-31-183 CR 160

9484 AT BRISCOE CANAL

FY2009 3/1/2009

Year of Expenditure (YOE) Project Cost Information:

Total	Local	State	Federal	Fund Cat
\$369,907		\$73,981	\$295,925	6
\$61,618	\$61,618			LOCAL CONT
\$431,525	\$61,618	\$73,981	\$295,925	YOE Cost:

REPLACE BRIDGE AND APPROACHES

BRAZORIA TXDOT HOUSTON DISTRICT

0912-31-135 CR 162

7160 AT DRAINAGE DITCH

FY2009 11/1/2008

Year of Expenditure (YOE) Project Cost Information:

Total	Local	State	Federal	Fund Cat
\$416,000		\$83,200	\$332,800	6
\$416,000		\$83,200	\$332,800	YOE Cost:

REPLACE BRIDGE AND APPROACHES

**BRAZORIA** TXDOT HOUSTON DISTRICT

0912-31-152 CR 163

11310 AT MUSTANG BAYOU

FY2009 11/1/2008

Year of Expenditure (YOE) Project Cost Information:

Fund Cat	Federal	State	Local	Total
 6	\$665,600	\$166,400		\$832,000
 YOE Cost:	\$665,600	\$166,400		\$832,000

REPLACE BRIDGE (NBI# 12020AA0842002)

**BRAZORIA** TXDOT HOUSTON DISTRICT

0912-31-179 CR 165

AT HALLS BAYOU 13934

FY2009 3/1/2009

Year of Expenditure (YOE) Project Cost Information:

Fund Cat	Federal	State	Local	Total
6	\$352,168	\$88,042		\$440,211
LOCAL CONT			\$45,095	\$45,095
YOE Cost:	\$352,168	\$88,042	\$45,095	\$485,306

June 30, 2010

Total

#### **HOUSTON-GALVESTON MPO**

2011-2014 TRANSPORTATION IMPROVEMENT PROGRAM PROGRESS FROM 2008-2011 TRANSPORTATION IMPROVEMENT PROGRAM

COUNTY **SPONSOR CSJ NUMBER** STREET MPO ID FROM LIMIT SPONSOR ID TO LIMIT **FISCAL YEAR** LET DATE

**BRAZORIA COUNTY PROJECTS** Grouped by County and Sorted by Street, CSJ Number and MPOID

PROJECT DESCRIPTION

TXDOT HOUSTON DISTRICT BRAZORIA

0912-31-181 **CR 168** 

13936 AT MUSTANG BAYOU

FY2009 3/1/2009

Year of Expenditure (YOE) Project Cost Information:

Fund Cat	Federal	State	Local	Total
6	\$647,229	\$161,807		\$809,036
YOE Cost:	\$647,229	\$161,807		\$809,036

REPLACE BRIDGE (NBI# 12020AA0841002)

REPLACE BRIDGE (NBI# 12020AA0848002)

BRAZORIA TXDOT HOUSTON DISTRICT

0912-31-177 CR 169

13932 AT DRAINAGE DITCH

FY2009 5/1/2009

Year of Expenditure (YOE) Project Cost Information:

Fu	nd Cat	Federal	State	Local	Total
	6	\$430,044	\$107,511		\$537,555
YOE	Cost:	\$430,044	\$107,511		\$537,555

REPLACE BRIDGE (NBI# 12020AA0859001)

**BRAZORIA** TXDOT HOUSTON DISTRICT

0912-31-184

13938

13928

CR 170

AT DRAINAGE DITCH

FY2009 3/1/2009

Year of Expenditure (YOE) Project Cost Information:

	Fund Cat	Federal	State	Local	Total
	6	\$423,987	\$105,996		\$529,984
_	YOE Cost:	\$423,987	\$105,996		\$529,984

REPLACE BRIDGE (NBI# 12020AA0787002)

State

Local

**BRAZORIA** TXDOT HOUSTON DISTRICT

0912-31-174

CR 172

AT DRAINAGE DITCH

FY2009 7/1/2009

Year of Expenditure (YOE) Project Cost Information:

Federal

Fund Cat

10101	Local	Otato	i odorai	i dila odi
\$439,129		\$87,825	\$351,303	6
\$41,988	\$41,988			LOCAL CONT
\$481,117	\$41,988	\$87,825	\$351,303	YOE Cost:

REPLACE BRIDGE (NBI# 12020AA0787003)

**BRAZORIA** TXDOT HOUSTON DISTRICT

0912-31-175 CR 172

AT CHOCOLATE BAYOU 13930

FY2009 5/1/2009

Year of Expenditure (YOE) Project Cost Information:

Fund Cat	Federal	State	Local	Total
6	\$865,280	\$216,320		\$1,081,600
YOE Cost:	\$865,280	\$216,320		\$1,081,600

Houston-Galveston Area Council June 30, 2010

2011-2014 TRANSPORTATION IMPROVEMENT PROGRAM PROGRESS FROM 2008-2011 TRANSPORTATION IMPROVEMENT PROGRAM

**BRAZORIA COUNTY PROJECTS** 

**SPONSOR** COUNTY **CSJ NUMBER** STREET MPO ID FROM LIMIT SPONSOR ID TO LIMIT **FISCAL YEAR** LET DATE

Grouped by County and Sorted by Street, CSJ Number and MPOID

PROJECT DESCRIPTION

TXDOT HOUSTON DISTRICT BRAZORIA

0912-31-204 CR 172

13950 AT DRAINAGE DITCH

FY2009 7/1/2009

Year of Expenditure (YOE) Project Cost Information:

Fund Cat	Federal	State	Local	Total
6	\$211,993	\$52,998		\$264,992
LOCAL CONT			\$135,228	\$135,228
YOE Cost:	\$211,993	\$52,998	\$135,228	\$400,220

REPLACE BRIDGE AND APPROACHES

REPLACE BRIDGE (NBI# 12020D00787004)

BRAZORIA TXDOT HOUSTON DISTRICT CR 176C

11312 AT DRAINAGE DITCH

FY2009 11/1/2008

0912-31-154

Year of Expenditure (YOE) Project Cost Information:

Total	Local	State	Federal	Fund Cat
\$335,920		\$67,184	\$268,736	6
\$335,920		\$67,184	\$268,736	YOE Cost:

REPLACE BRIDGE

BRAZORIA TXDOT HOUSTON DISTRICT

0912-31-173 CR 186

13927 AT MUSTANG BAYOU

11/1/2009 FY2010

Year of Expenditure (YOE) Project Cost Information:

YOE Cost:	\$365,355	\$91,338	\$80,456	\$537,150
LOCAL CONT			\$80,456	\$80,456
6	\$365,355	\$91,338		\$456,694
Fund Cat	Federal	State	Local	Total

REHABILITATE BRIDGE AND APPROACHES

BRAZORIA TXDOT HOUSTON DISTRICT

0912-31-219 CR 190

11304 AT DRAINAGE DITCH

FY2010 11/1/2009

Year of Expenditure (YOE) Project Cost Information:

	Fund Cat	Federal	State	Local	Total
	6	\$215,073	\$26,884	\$26,884	\$268,842
_	YOE Cost:	\$215.073	\$26.884	\$26.884	\$268.842

REPLACE BRIDGE (NBI# 12020AA0833001)

**BRAZORIA** TXDOT HOUSTON DISTRICT

0912-31-176 CR 191

13931 AT DRAINAGE DITCH

FY2009 5/1/2009

Year of Expenditure (YOE) Project Cost Information:

	Fund Cat	Federal	State	Local	Total
_	6	\$430,044	\$107,511		\$537,555
_	YOE Cost:	\$430,044	\$107,511		\$537,555

Houston-Galveston Area Council

June 30, 2010

2011-2014 TRANSPORTATION IMPROVEMENT PROGRAM PROGRESS FROM 2008-2011 TRANSPORTATION IMPROVEMENT PROGRAM

**BRAZORIA COUNTY PROJECTS** 

COUNTY SPONSOR
CSJ NUMBER STREET
MPO ID FROM LIMIT
SPONSOR ID TO LIMIT
FISCAL YEAR LET DATE

Grouped by County and Sorted by Street, CSJ Number and MPOID

PROJECT DESCRIPTION

BRAZORIA TXDOT HOUSTON DISTRICT

0912-31-149 CR 192

11307 AT DRAINAGE DITCH

FY2009 11/1/2008

Year of Expenditure (YOE) Project Cost Information:

 Fund Cat
 Federal
 State
 Local
 Total

 6
 \$463,790
 \$115,947
 -- \$579,737

 YOE Cost:
 \$463,790
 \$115,947
 -- \$579,737

REPLACE BRIDGE AND APPROACHES (NBI# 12020AA0862002)

REPALCE BRIDGE AND APPROACHES

BRAZORIA TXDOT HOUSTON DISTRICT

0912-31-185 CR 210

13939 AT BRUSHY BAYOU

FY2009 5/1/2009

Year of Expenditure (YOE) Project Cost Information:

 Fund Cat
 Federal
 State
 Local
 Total

 6
 \$736,353
 \$184,088
 -- \$920,441

 YOE Cost:
 \$736,353
 \$184,088
 -- \$920,441

REPLACE BRIDGE AND APPROACHES

BRAZORIA TXDOT HOUSTON DISTRICT

0912-31-118 CR 221

7170 AT HAYES CREEK

FY2009 11/1/2008

Year of Expenditure (YOE) Project Cost Information:

 Fund Cat
 Federal
 State
 Local
 Total

 6
 \$249,600
 \$62,400
 -- \$312,000

 YOE Cost:
 \$249,600
 \$62,400
 -- \$312,000

REPLACE BRIDGE

BRAZORIA TXDOT HOUSTON DISTRICT

0912-31-151 CR 324

11301 AT LINNVILLE BAYOU NEAR OLD OCEAN

FY2009 11/1/2008

Year of Expenditure (YOE) Project Cost Information:

 Fund Cat
 Federal
 State
 Local
 Total

 6
 \$883,450
 \$220,862
 -- \$1,104,313

 YOE Cost:
 \$883,450
 \$220,862
 -- \$1,104,313

**REVIEW PS&E TO WIDEN TO 4-LANES** 

BRAZORIA BRAZORIA COUNTY

0912-31-196 CR 403 14214 CR 94 FM 865

FY2009 8/1/2009

Year of Expenditure (YOE) Project Cost Information:

 Fund Cat
 Federal
 State
 Local
 Total

 10
 -- -- \$35,000

 YOE Cost:
 -- -- \$35,000

Houston-Galveston Area Council

2011-2014 TRANSPORTATION IMPROVEMENT PROGRAM PROGRESS FROM 2008-2011 TRANSPORTATION IMPROVEMENT PROGRAM

**BRAZORIA COUNTY PROJECTS** 

**SPONSOR** COUNTY STREET **CSJ NUMBER** FROM LIMIT MPO ID SPONSOR ID TO LIMIT **FISCAL YEAR** LET DATE

Grouped by County and Sorted by Street, CSJ Number and MPOID PROJECT DESCRIPTION

TXDOT HOUSTON DISTRICT BRAZORIA

0912-31-132 CR 520

10893 AT DRAINAGE DITCH

FY2009 11/1/2008

Year of Expenditure (YOE) Project Cost Information:

Fund Cat	Federal	State	Local	Total
6	\$294,195	\$73,548		\$367,744
YOE Cost:	\$294,195	\$73,548		\$367,744

REPLACE BRIDGE (NBI# 12020AA2008001)

REPLACE BRIDGE AND APPROACHES

BRAZORIA TXDOT HOUSTON DISTRICT

0912-31-188 CR 522

13942 AT MOUND CREEK

FY2009 4/1/2009

Year of Expenditure (YOE) Project Cost Information:

Fund Cat	Federal	State	Local	Total
6	\$340,055	\$85,013		\$425,068
YOE Cost:	\$340,055	\$85,013		\$425,068

REPLACE BRIDGE (NBI# 12020AA0174001)

**BRAZORIA** TXDOT HOUSTON DISTRICT

0912-31-162 CR 703 13916 AT DRAW

FY2009 4/1/2009

Year of Expenditure (YOE) Project Cost Information:

I	Tota	Local	State	Federal	Fund Cat
l	\$487,80		\$97,560	\$390,241	6
- 	\$487,80		\$97,560	\$390,241	YOE Cost:

REPLACE BRIDGE AND APPROACHES

BRAZORIA TXDOT HOUSTON DISTRICT

0912-31-153 CR 721G 11308 AT CANAL

FY2009 11/1/2008

Year of Expenditure (YOE) Project Cost Information:

Total	Local	State	Federal	Fund Cat	
\$544,044		\$108,808	\$435,235	6	_
\$544 044		\$108.808	\$435 235	YOF Cost	-

REPLACE BRIDGE (NBI# 12020AA0510001)

BRAZORIA TXDOT HOUSTON DISTRICT

0912-31-163

AT WEST FORK CHOCOLATE BAYOU

FY2009 7/1/2009

Year of Expenditure (YOE) Project Cost Information:

Total	Local	State	Federal	Fund Cat
\$432,640		\$86,528	\$346,112	6
\$432,640		\$86,528	\$346,112	YOE Cost:

13917

2011-2014 TRANSPORTATION IMPROVEMENT PROGRAM PROGRESS FROM 2008-2011 TRANSPORTATION IMPROVEMENT PROGRAM

SPONSOR STREET FROM LIMIT **BRAZORIA COUNTY PROJECTS** 

Grouped by County and Sorted by Street, CSJ Number and MPOID PROJECT DESCRIPTION

SPONSOR ID TO LIMIT FISCAL YEAR LET DATE

COUNTY

MPO ID

**CSJ NUMBER** 

BRAZORIA TXDOT HOUSTON DISTRICT

0912-31-190 CR 84

13943 (CROIX PKWY) AT MUSTANG BAYOU

FY2010 1/1/2010

Year of Expenditure (YOE) Project Cost Information:

Total	Local	State	Federal	Fund Cat
\$523,494		\$104,698	\$418,795	6
\$523,494		\$104,698	\$418,795	YOE Cost:

REPLACE BRIDGE AND APPROACHES

REPLACE BRIDGE (NBI# 12020AA0084001)

BRAZORIA TXDOT HOUSTON DISTRICT

0912-31-133 CR 89

11296 AT BRAZOS RIVER AUTHORITY CANAL

FY2009 11/1/2008

Year of Expenditure (YOE) Project Cost Information:

Local T	Local	State	Federal	Fund Cat
\$481,		\$96,304	\$385,216	6
\$481,		\$96,304	\$385,216	YOE Cost:

REPLACE BRIDGE (NBI# 12020AA0691001)

BRAZORIA TXDOT HOUSTON DISTRICT

0912-31-170 CR 95

13924 AT MUSTANG BAYOU

FY2009 7/1/2009

Year of Expenditure (YOE) Project Cost Information:

Total	Local	State	Federal	Fund Cat
\$718,182		\$143,636	\$574,545	6
\$718,182		\$143,636	\$574,545	YOE Cost:

WIDEN TO 4-LANES

BRAZORIA CITY OF PEARLAND

0912-31-108 DIXIE FARM RD

11941 SH 35

1500 FT S OF FM 518

FY2009 2/1/2009

Year of Expenditure (YOE) Project Cost Information:

YOE Cost:	\$5,953,500	\$1,488,375	\$5,070,368	\$12,512,243
LOCAL CONT			\$5,070,368	\$5,070,368
7	\$5,953,500	\$1,488,375		\$7,441,875
Fund Cat	Federal	State	Local	Total

ASPHALT OVERLAY AND PAVEMENT MARKINGS

BRAZORIA TXDOT HOUSTON DISTRICT

1413-01-016 FM 1459 13897 SH 35

FM 1301

FY2009 4/1/2009

Year of Expenditure (YOE) Project Cost Information:

Fund Cat	Federal	State	Local	Total
1	\$876,096	\$219,024		\$1,095,120
YOE Cost:	\$876,096	\$219,024		\$1,095,120

Houston-Galveston Area Council June 30, 2010

2011-2014 TRANSPORTATION IMPROVEMENT PROGRAM PROGRESS FROM 2008-2011 TRANSPORTATION IMPROVEMENT PROGRAM

**BRAZORIA COUNTY PROJECTS** 

COUNTY SPONSOR
CSJ NUMBER STREET
MPO ID FROM LIMIT
SPONSOR ID TO LIMIT
FISCAL YEAR LET DATE

Grouped by County and Sorted by Street, CSJ Number and MPOID

PROJECT DESCRIPTION

LANDSCAPE DEVELOPMENT

BRAZORIA TXDOT HOUSTON DISTRICT

0587-01-056 FM 1495 14025 CR 750

LEVEE RD (NORTH SIDE)

FY2009 4/1/2009

Year of Expenditure (YOE) Project Cost Information:

Total	Local	State	Federal	Fund Cat
\$12,480		\$2,496	\$9,984	10
\$12,480		\$2,496	\$9,984	YOE Cost:

**OVERLAY AND PAVEMENT MARKINGS** 

MILL, ONE-COURSE SURFACE TREATMENT, ASPHALT

BRAZORIA TXDOT HOUSTON DISTRICT

0587-01-057 FM 1495 13894 SH 36

PROTECTION LEVEE

FY2008 12/1/2007

Year of Expenditure (YOE) Project Cost Information:

	Fund Cat	Federal	State	Local	Total
	1	\$1,104,064	\$276,016		\$1,380,080
,	YOE Cost:	\$1,104,064	\$276,016		\$1,380,080

BRAZORIA TXDOT HOUSTON DISTRICT

2523-02-030 FM 2004 1 BS 288 SH 288 FY2009 7/1/2009 WIDEN TO 4-LANE DIVIDED SUBURBAN SECTION

Year of Expenditure (YOE) Project Cost Information:

Total	Local	State	Federal	Fund Cat
\$11,096,808			\$11,096,808	ARRA
\$11,096,808			\$11,096,808	YOE Cost:

BRAZORIA TXDOT HOUSTON DISTRICT

2523-02-058 FM 2004

10146

AT CR 288 & UPRR

FY2009 7/1/2009

CONSTRUCT RAILROAD-HIGHWAY GRADE SEPARATION

Year of Expenditure (YOE) Project Cost Information:

1	Tota	Local	State	Federal	Fund Cat
!	\$10,511,192			\$10,511,192	ARRA
	\$10,511,192			\$10,511,192	YOE Cost:

BRAZORIA TXDOT HOUSTON DISTRICT

2523-02-060 FM 2004 14094 IN ANGLETON FY 2005 RAILROAD GRADE CROSSING REPLANKING PROGRAM (UP DOT# 448 659H)

FY2009 9/1/2008

Year of Expenditure (YOE) Project Cost Information:

 Fund Cat	Federal	State	Local	Total
 10		\$39,041		\$39,041
 YOE Cost:		\$39,041		\$39,041

2011-2014 TRANSPORTATION IMPROVEMENT PROGRAM PROGRESS FROM 2008-2011 TRANSPORTATION IMPROVEMENT PROGRAM

SPONSOR BRAZORIA COUNTY PROJECTS

COUNTY SPONSOR
CSJ NUMBER STREET
MPO ID FROM LIMIT
SPONSOR ID TO LIMIT
FISCAL YEAR LET DATE

Grouped by County and Sorted by Street, CSJ Number and MPOID

PROJECT DESCRIPTION

BRAZORIA TXDOT HOUSTON DISTRICT

2523-02-061 FM 2004

14175 CHOCOLATE BAYOU

NEW BAYOU

FY2009 2/1/2009

WIDENING TO ADD 10 FOOT SHOULDERS, APPROACHING

AND ADJACENT TO CHEMICAL PLANT

Year of Expenditure (YOE) Project Cost Information:

 Fund Cat
 Federal
 State
 Local
 Total

 1
 \$1,081,600
 \$270,400
 -- \$1,352,000

 YOE Cost:
 \$1,081,600
 \$270,400
 -- \$1,352,000

BRAZORIA TXDOT HOUSTON DISTRICT

2105-02-003 933

FY2010

FM 2234

FORT BEND C/L

SH 288 6/1/2010 RECONSTRUCT AND WIDEN FROM 2 TO 4-LANE DIVIDED

RURAL SECTION (RAISED MEDIAN)

Year of Expenditure (YOE) Project Cost Information:

 Fund Cat
 Federal
 State
 Local
 Total

 ARRA
 \$15,200,000
 -- -- \$15,200,000

 YOE Cost:
 \$15,200,000
 -- -- \$15,200,000

BRAZORIA TXDOT HOUSTON DISTRICT

1003-01-087 13895 FM 523 SH 332

DOW WASTE WATER CANAL

FY2009 2/1/2009

MILL, ONE-COURSE SURFACE TREATMENT, ASPHALT

OVERLAY AND PAVEMENT MARKINGS

Year of Expenditure (YOE) Project Cost Information:

 Fund Cat
 Federal
 State
 Local
 Total

 1
 \$437,831
 \$109,457
 -- \$547,289

 YOE Cost:
 \$437,831
 \$109,457
 -- \$547,289

ASPHALT OVERLAY AND PAVEMENT MARKINGS

BRAZORIA TXDOT HOUSTON DISTRICT

1004-02-014 FM 524 13896 SH 35 FM 1301

FY2009 4/1/2009

Year of Expenditure (YOE) Project Cost Information:

 Fund Cat
 Federal
 State
 Local
 Total

 1
 \$787,904
 \$196,976
 -- \$984,880

 YOE Cost:
 \$787,904
 \$196,976
 -- \$984,880

BRAZORIA TXDOT HOUSTON DISTRICT

0976-02-085 FM 865

804

S OF HARRIS C/L (C.R. 106)

FM 518

FY2009 2/1/2009

WIDEN TO 4-LANES DIVIDED ROADWAY AND SHARED USE

PATH

Year of Expenditure (YOE) Project Cost Information:

Fund Cat Federal State Local Total \$730,508 11 \$2.922.034 \$3,652,542 LOCAL CONT \$12,906,602 \$12.906.602 YOE Cost: \$2,922,034 \$730.508 \$12,906,602 \$16,559,144

2011-2014 TRANSPORTATION IMPROVEMENT PROGRAM PROGRESS FROM 2008-2011 TRANSPORTATION IMPROVEMENT PROGRAM

BRAZORIA COUNTY PROJECTS

COUNTY SPONSOR
CSJ NUMBER STREET
MPO ID FROM LIMIT
SPONSOR ID TO LIMIT
FISCAL YEAR LET DATE

Grouped by County and Sorted by Street, CSJ Number and MPOID

PROJECT DESCRIPTION

BRAZORIA GULF COAST CENTER CAPITAL EXPENDITURES FOR RURAL/NON-URBANIZED
GALVESTON/BRAZORIA PUBLIC TRANSPORTATION IN GALVESTON/BRAZORIA
COUNTIES: FED=\$290,000; ST=\$12,000; LOCAL=\$46,240;

12959 VA VA

FY2008 10/1/2007

Year of Expenditure (YOE) Project Cost Information:

 Fund Cat
 Federal
 State
 Local
 Total

 5311
 -- -- -- -- 

 YOE Cost:
 -- -- -- --

BRAZORIA GULF COAST CENTER
GALVESTON/BRAZORIA

12962 VA
VA
FY2008 10/1/2007

ADMINISTRATIVE EXPENDITURES FOR RURAL/NONURBANIZED PUBLIC TRANSPORTATION IN GALVESTON/BRAZORIA COUNTIES: FED=\$109,368; ST=\$64,658; LOCAL=\$31,499; TTL=\$205,525 WILL BE PROGRAMMED IN STIP BY TXDOT PTN

TTL=\$348.240 WILL BE PROGRAMMED IN STIP BY TXDOT PTN

Year of Expenditure (YOE) Project Cost Information:

 Fund Cat
 Federal
 State
 Local
 Total

 5311
 -- -- -- -- 

 YOE Cost:
 -- -- -- --

BRAZORIA GULF COAST CENTER
GALVESTON/BRAZORIA

12965 VA
VA
FY2008 10/1/2007

OPERATING EXPENDITURES FOR RURAL/NON-URBANIZED PUBLIC TRANSPORTATION IN GALVESTON/BRAZORIA COUNTIES (FY 2008): FED=\$167,664; ST=\$229,083; LOCAL=\$56,539; TTL=\$453,286 WILL BE PROGRAMMED IN STIP BY TXDOT PTN

Year of Expenditure (YOE) Project Cost Information:

 Fund Cat
 Federal
 State
 Local
 Total

 5311
 -- -- -- -- 

 YOE Cost:
 -- -- -- --

BRAZORIA GULF COAST CENTER
GALVESTON/BRAZORIA

14302 VA
VA
FY2009 9/1/2008

CAPITAL EXPENDITURES FOR RURAL/NON-URBANIZED PUBLIC TRANSPORTATION IN GALVESTON/BRAZORIA COUNTIES

Year of Expenditure (YOE) Project Cost Information:

 Fund Cat
 Federal
 State
 Local
 Total

 5311
 -- -- -- -- 

 YOE Cost:
 -- -- -- --

BRAZORIA GULF COAST CENTER
GALVESTON/BRAZORIA

14303 VA
VA

9/1/2008

ADMINISTRATIVE EXPENDITURES FOR RURAL/NON-URBANIZED PUBLIC TRANSPORTATION IN BRAZORIA & GALVESTON COUNTIES (FY 2009)

Year of Expenditure (YOE) Project Cost Information:

 Fund Cat
 Federal
 State
 Local
 Total

 5311
 -- -- -- -- 

 YOE Cost:
 -- -- -- --

FY2009

2011-2014 TRANSPORTATION IMPROVEMENT PROGRAM PROGRESS FROM 2008-2011 TRANSPORTATION IMPROVEMENT PROGRAM

SPONSOR BRAZORIA COUNTY PROJECTS

CSJ NUMBER STREET
MPO ID FROM LIMIT
SPONSOR ID TO LIMIT
FISCAL YEAR LET DATE

COUNTY

14304

Grouped by County and Sorted by Street, CSJ Number and MPOID

PROJECT DESCRIPTION

BRAZORIA GULF COAST CENTER

GALVESTON/BRAZORIA

VA VA

FY2009 9/1/2008

OPERATING EXPENDITURES FOR RURAL/NON-URBANIZED

PUBLIC TRANSPORTATION IN GALVESTON/BRAZORIA

COUNTIES (FY 2009)

Year of Expenditure (YOE) Project Cost Information:

 Fund Cat
 Federal
 State
 Local
 Total

 5311
 -- -- -- -- 

 YOE Cost:
 -- -- -- --

REPLACE BRIDGE (NBI# 12020M01095001)

BRAZORIA TXDOT HOUSTON DISTRICT

0912-31-198 13945 HATFIELD RD

AT HICKORY SLOUGH

FY2011 11/1/2010

Year of Expenditure (YOE) Project Cost Information:

 Fund Cat
 Federal
 State
 Local
 Total

 6
 \$325,600
 \$81,400
 -- \$407,000

 YOE Cost:
 \$325,600
 \$81,400
 -- \$407,000

WIDEN FROM 2 TO 4-LANES DIVIDED CURB AND GUTTER

BRAZORIA CITY OF PEARLAND

JOHN LIZER RD

11631 SH 35

PEARLAND PKWY

FY2008 9/1/2007

Year of Expenditure (YOE) Project Cost Information:

REPLACE BRIDGE

 Fund Cat
 Federal
 State
 Local
 Total

 LOCAL
 -- -- \$2,514,047
 \$2,514,047

 YOE Cost:
 -- -- \$2,514,047
 \$2,514,047

BRAZORIA TXDOT HOUSTON DISTRICT

0912-31-156

JOHNSON ST

AT DRAINAGE DITCH IN ALVIN

FY2009

11298

7/1/2009

Year of Expenditure (YOE) Project Cost Information:

 Fund Cat
 Federal
 State
 Local
 Total

 6
 \$416,000
 \$52,000
 \$52,000
 \$520,000

 YOE Cost:
 \$416,000
 \$52,000
 \$52,000
 \$520,000

REPLACE BRIDGE AND APPROACHES

BRAZORIA TXDOT HOUSTON DISTRICT

0912-31-155 JORDAN RD

11311 AT DRAINAGE DITCH

FY2009 7/1/2009

Year of Expenditure (YOE) Project Cost Information:

**Fund Cat** Federal State Local Total \$290.664 \$72,666 \$363,331 LOCAL CONT \$136,176 \$136,176 YOE Cost: \$290.664 \$72,666 \$136,176 \$499,507

12935

12966

12967

14314

## **HOUSTON-GALVESTON MPO**

2011-2014 TRANSPORTATION IMPROVEMENT PROGRAM PROGRESS FROM 2008-2011 TRANSPORTATION IMPROVEMENT PROGRAM

**BRAZORIA COUNTY PROJECTS** 

**SPONSOR** COUNTY STREET **CSJ NUMBER** FROM LIMIT MPO ID SPONSOR ID TO LIMIT **FISCAL YEAR** LET DATE

Grouped by County and Sorted by Street, CSJ Number and MPOID

PROJECT DESCRIPTION

**BRAZORIA** GULF COAST CENTER

LAKE JACKSON/ANGLETON

VA VA

FY2009 10/1/2008

Year of Expenditure (YOE) Project Cost Information:

Fund Cat	Federal	State	Local	Total
5307	\$835,145	\$220,561	\$614,584	\$1,670,290
YOE Cost:	\$835,145	\$220,561	\$614,584	\$1,670,290

BRAZORIA **GULF COAST CENTER** 

VA

LAKE JACKSON/ANGLETON

VA

FY2008 10/1/2007 PLANNING EXPENDITURES FOR PUBLIC TRANSPORTATION

OPERATING EXPENDITURES FOR PUBLIC TRANSPORTATION

FOR LAKE JACKSON/ANGLETON (FY 2008)

FOR LAKE JACKSON/ANGLETON (FY 2009)

Year of Expenditure (YOE) Project Cost Information:

Fund Cat	Federal	State	Local	Total
5307	\$175,147	\$30,250	\$13,763	\$219,160
YOE Cost:	\$175,147	\$30,250	\$13,763	\$219,160

**BRAZORIA GULF COAST CENTER** 

VΑ

LAKE JACKSON/ANGLETON

VA

10/1/2007 FY2008

CAPITAL EXPENDITURES FOR PUBLIC TRANSPORTATION FOR

LAKE JACKSON/ANGLETON

Year of Expenditure (YOE) Project Cost Information:

	Fund Cat	Federal	State	Local	Total
	5307	\$231,049	\$8,800	\$48,962	\$288,811
-	YOE Cost:	\$231,049	\$8,800	\$48,962	\$288,811

**BRAZORIA GULF COAST CENTER** 

LAKE JACKSON/ANGLETON

VA VA

FY2009 9/1/2008 CAPITAL EXPENDITURES FOR PUBLIC TRANSPORTATION FOR

LAKE JACKSON/ANGLETON (FY 2009)

Year of Expenditure (YOE) Project Cost Information:

Fund Cat	Federal	State	Local	Total
5307	\$60,000	\$23,140	\$1,860	\$85,000
YOE Cost:	\$60,000	\$23,140	\$1,860	\$85,000

BRAZORIA **GULF COAST CENTER** 

LAKE JACKSON/ANGLETON

PLANNING EXPENDITURES FOR PUBLIC TRANSPORTATION FOR LAKE JACKSON/ANGLETON (FY 2009)

14315 VA VA

FY2009 9/1/2008

Year of Expenditure (YOE) Project Cost Information:

	Fund Cat	Federal	State	Local	Total
_	5307	\$150,000	\$31,300	\$8,700	\$190,000
_	YOE Cost:	\$150,000	\$31,300	\$8,700	\$190,000

2011-2014 TRANSPORTATION IMPROVEMENT PROGRAM PROGRESS FROM 2008-2011 TRANSPORTATION IMPROVEMENT PROGRAM

**CSJ NUMBER** STREET FROM LIMIT MPO ID SPONSOR ID TO LIMIT **FISCAL YEAR** LET DATE

**BRAZORIA COUNTY PROJECTS** 

Grouped by County and Sorted by Street, CSJ Number and MPOID

PROJECT DESCRIPTION

**GULF COAST CENTER BRAZORIA** 

**SPONSOR** 

LAKE JACKSON/ANGLETON

14538 VA VA

COUNTY

FY2008 10/1/2007

Year of Expenditure (YOE) Project Cost Information:

2008)

**Fund Cat** Federal State Local Total 5307 \$576,289 \$266,507 \$346,525 \$1,189,321 YOE Cost: \$576,289 \$266,507 \$346,525 \$1,189,321

**CONSTRUCT 4-LANE DIVIDED** 

LAKE JACKSON/ANGLETON OPERATION EXPENDITURES (FY

BRAZORIA CITY OF PEARLAND

MAGNOLIA RD

7629 MAGNOLIA DEAD END CR 89 AT SOUTHFORK RD T70041

FY2009 7/1/2009

Year of Expenditure (YOE) Project Cost Information:

Fund Cat Federal State Local Total LOCAL \$14,620,000 \$14,620,000 YOE Cost: \$14,620,000 \$14,620,000

WIDEN FROM 2 TO 4-LANES DIVIDED CURB AND GUTTER

**BRAZORIA** CITY OF PEARLAND

MAGNOLIA RD/JOHN LIZER RD

11630 VETERANS DR PEARLAND PKWY T70041

FY2009 5/1/2009

Year of Expenditure (YOE) Project Cost Information:

Fund Cat Total Federal State Local \$12,086,806 LOCAL \$12,086,806 \$12,086,806 YOE Cost: \$12,086,806

REPLACE BRIDGE (NBI# 12020W00095002)

**BRAZORIA** TXDOT HOUSTON DISTRICT

0912-31-214 MASTERS RD

AT CHOCOLATE BAYOU

FY2009 7/1/2009

13957

7873

Year of Expenditure (YOE) Project Cost Information:

**Fund Cat** Total Federal State Local \$307.762 \$76.940 \$384.703 YOE Cost: \$307.762 \$76.940 \$384.703

BRAZORIA CITY OF PEARLAND

MCHARD RD

WEST COUNTRY PLACE

T20001 FM 865 (CULLEN)

FY2009 8/1/2009 CONSTRUCT NEW 4-LANE DIVIDED ROADWAY W/RAISED

**MEDIAN** 

Year of Expenditure (YOE) Project Cost Information:

**Fund Cat** Federal State Local Total LOCAL \$7,374,050 \$7,374,050 \$7,374,050 \$7,374,050 YOE Cost:

2011-2014 TRANSPORTATION IMPROVEMENT PROGRAM PROGRESS FROM 2008-2011 TRANSPORTATION IMPROVEMENT PROGRAM

**BRAZORIA COUNTY PROJECTS** 

COUNTY SPONSOR
CSJ NUMBER STREET
MPO ID FROM LIMIT
SPONSOR ID TO LIMIT
FISCAL YEAR LET DATE

Grouped by County and Sorted by Street, CSJ Number and MPOID PROJECT DESCRIPTION

REPLACE BRIDGE

BRAZORIA TXDOT HOUSTON DISTRICT

0912-31-103 OLD ALVIN RD

7158 AT MARY'S CREEK IN PEARLAND

FY2009 11/1/2008

Year of Expenditure (YOE) Project Cost Information:

	Fund Cat	Federal	State	Local	Total
_	6	\$715,520	\$89,440	\$89,440	\$894,400
_	YOE Cost:	\$715,520	\$89,440	\$89,440	\$894,400

REPLACE BRIDGE AND APPROACHES

BRAZORIA TXDOT HOUSTON DISTRICT

0912-31-129 OLD ALVIN RD 10526 AT DRAINAGE DITCH

FY2009 11/1/2008

Year of Expenditure (YOE) Project Cost Information:

Fund Cat	Federal	State	Local	Total
6	\$657,280	\$82,160	\$82,160	\$821,600
YOE Cost:	\$657,280	\$82,160	\$82,160	\$821,600

BRAZORIA TXDOT HOUSTON DISTRICT REPLACE BRIDGE (NBI# 12020AA1097004)

0912-31-187 OLD SH 36

13941 AT BRAZOS RIVER RELIEF CHANNEL

FY2009 5/1/2009

Year of Expenditure (YOE) Project Cost Information:

Fund Cat	Federal	State	Local	Total
6	\$320,153	\$80,038		\$400,192
YOE Cost:	\$320,153	\$80,038		\$400,192

BRAZORIA TXDOT HOUSTON DISTRICT REPLACE BRIDGE (NBI#12020AA0562001)

0912-31-166 RIVERS RD

13920 AT S. FORK MARYS CREEK

FY2009 7/1/2009

Year of Expenditure (YOE) Project Cost Information:

YOE Cost:	\$273,428	\$68,357	\$163,069	\$504,854
LOCAL CONT			\$163,069	\$163,069
6	\$273,428	\$68,357		\$341,785
Fund Cat	Federal	State	Local	Total

REPLACE BRIDGE AND APPROACHES

BRAZORIA TXDOT HOUSTON DISTRICT

0912-31-131 ROBINSON DR

7162 AT HICKORY SLOUGH

FY2009 11/1/2008

Year of Expenditure (YOE) Project Cost Information:

Fund Cat	Federal	State	Local	Total
6	\$341,120	\$42,640	\$42,640	\$426,400
YOE Cost:	\$341,120	\$42,640	\$42,640	\$426,400

June 30, 2010

# 2011-2014 TRANSPORTATION IMPROVEMENT PROGRAM

PROGRESS FROM 2008-2011 TRANSPORTATION IMPROVEMENT PROGRAM **SPONSOR BRAZORIA COUNTY PROJECTS** COUNTY **CSJ NUMBER** STREET Grouped by County and Sorted by Street, CSJ Number and MPOID FROM LIMIT MPO ID PROJECT DESCRIPTION SPONSOR ID TO LIMIT **FISCAL YEAR** LET DATE CONSTRUCT NB AND SB FRONTAGE ROADS AND BRIDGES **BRAZORIA** TXDOT HOUSTON DISTRICT **OVER HICKORY SLOUGH** 0598-02-042 SH 288 13466 FM 2234 FM 518 FY2008 8/1/2008 Year of Expenditure (YOE) Project Cost Information: **Fund Cat** Federal State Local Total 11 \$5,000,000 \$5,000,000 LOCAL CONT \$5,000,000 \$5,000,000 \$5,000,000 \$5,000,000 YOE Cost: \$10,000,000 **BRAZORIA** TXDOT HOUSTON DISTRICT CONSTRUCT GRADE SEPARATION AND RAMPS 0598-02-044 SH 288 10593 AT CR 101 FY2009 8/1/2009 Year of Expenditure (YOE) Project Cost Information: Fund Cat Federal State Local Total 7 \$5,336,000 \$1,334,000 \$6,670,000 LOCAL CONT \$4,000,000 \$4,000,000 YOE Cost: \$5,336,000 \$1,334,000 \$4,000,000 \$10,670,000 **BRAZORIA** TXDOT HOUSTON DISTRICT LANDSCAPE DEVELOPMENT 0598-03-023 SH 288 14027 S OF CR 44 S OF SH 35 FY2008 11/1/2007 Year of Expenditure (YOE) Project Cost Information: **Fund Cat** Federal State Local Total 10 \$70,720 \$17,680 \$88,400 \$88,400 YOE Cost: \$70,720 \$17,680 BRAZORIA TXDOT HOUSTON DISTRICT LANDSCAPE DEVELOPMENT 0598-04-024 SH 288 14028 S OF SH 35 S OF CR 290 FY2008 11/1/2007 Year of Expenditure (YOE) Project Cost Information: Fund Cat Federal Total State Local \$54,080 \$13,520 \$67,600 YOE Cost: \$54,080 \$13,520 \$67,600 **BRAZORIA** TXDOT HOUSTON DISTRICT CONSTRUCT GRADE SEPARATION AND TWO 2-LANE FRONTAGE ROADS SH 332 1524-01-041 245 0.373 MI N OF THIS WAY ST 0.196 MIS OF THIS WAY ST 3/1/2009 FY2009

YOE Cost: \$8.504.849 \$2,126,212 \$10,631,061

Fund Cat

2

Year of Expenditure (YOE) Project Cost Information:

Federal

\$8,504,849

State

\$2,126,212

Local

Houston-Galveston Area Council

\$10,631,061

Total

2011-2014 TRANSPORTATION IMPROVEMENT PROGRAM PROGRESS FROM 2008-2011 TRANSPORTATION IMPROVEMENT PROGRAM

**BRAZORIA COUNTY PROJECTS** 

COUNTY SPONSOR
CSJ NUMBER STREET
MPO ID FROM LIMIT
SPONSOR ID TO LIMIT
FISCAL YEAR LET DATE

Grouped by County and Sorted by Street, CSJ Number and MPOID

PROJECT DESCRIPTION

FRONTAGE ROADS

FRONTAGE ROADS

BRAZORIA TXDOT HOUSTON DISTRICT

1524-01-066 SH 332

10155 0.216 MI N OF OAK DR

0.712 MI S OF OAK DR

FY2009 3/1/2009

Year of Expenditure (YOE) Project Cost Information:

**ROADS** 

 Fund Cat
 Federal
 State
 Local
 Total

 2
 \$10,799,342
 \$2,699,836
 -- \$13,499,178

 YOE Cost:
 \$10,799,342
 \$2,699,836
 -- \$13,499,178

CONSTRUCT GRADE SEPARATION AND TWO 2-LANE

CONSTRUCT GRADE SEPARATION AND TWO 2-LANE

CONSTRUCT GRADE SEPARATION AND 2 2-LANE FRONTAGE

BRAZORIA TXDOT HOUSTON DISTRICT

1524-01-067 SH 332

0.657 MI N OF PLANTATION DR

0.726 MI S OF PLANTATION DR

FY2009 3/1/2009

Year of Expenditure (YOE) Project Cost Information:

 Fund Cat
 Federal
 State
 Local
 Total

 2
 \$15,920,000
 \$3,980,000
 -- \$19,900,000

 YOE Cost:
 \$15,920,000
 \$3,980,000
 -- \$19,900,000

BRAZORIA TXDOT HOUSTON DISTRICT

1524-01-068

10156

SH 332

10157 0.480 MI N OF DIXIE DR

0.466 MI S OF DIXIE DR

FY2009 3/1/2009

Year of Expenditure (YOE) Project Cost Information:

Fund Cat Federal Total State Local \$16,800,000 \$13,440,000 \$3,360,000 LOCAL CONT \$672,000 \$672,000 YOE Cost: \$13,440,000 \$3,360,000 \$672,000 \$17,472,000

BRAZORIA TXDOT HOUSTON DISTRICT

1524-01-069 SH 332

10158 0.492 MI N OF MAIN

0.397 MIS OF MAIN

FY2009 3/1/2009

CONSTRUCT GRADE SEPARATION AND TWO 2-LANE

WIDEN TO 6-LANE DIVIDED WITH CURB AND GUTTER

FRONTAGE ROADS

Year of Expenditure (YOE) Project Cost Information:

 Fund Cat
 Federal
 State
 Local
 Total

 2
 \$8,297,297
 \$2,074,324
 -- \$10,371,621

 YOE Cost:
 \$8,297,297
 \$2,074,324
 -- \$10,371,621

BRAZORIA TXDOT HOUSTON DISTRICT

0178-02-055 SH 35 521 HARR

HARRIS C/L

FM 518 FY2010 12/1/2009

Year of Expenditure (YOE) Project Cost Information:

 Fund Cat
 Federal
 State
 Local
 Total

 PROP-14
 -- \$37,677,169
 -- \$37,677,169

 YOE Cost:
 -- \$37,677,169
 -- \$37,677,169

June 30, 2010

# 2011-2014 TRANSPORTATION IMPROVEMENT PROGRAM PROGRESS FROM 2008-2011 TRANSPORTATION IMPROVEMENT PROGRAM

CSJ NUMBER STREET
MPO ID FROM LIMIT
SPONSOR ID TO LIMIT
FISCAL YEAR LET DATE

COUNTY

BRAZORIA COUNTY PROJECTS

Grouped by County and Sorted by Street, CSJ Number and MPOID

PROJECT DESCRIPTION

BRAZORIA TXDOT HOUSTON DISTRICT

**SPONSOR** 

0178-03-138 SH 35 14561 S OF S

S OF SH 35 BYPASS

FM 523 FY2009 4/1/2009 ONE-COURSE SURFACE TREATMENT, ASPHALT CONCRETE PAVEMENT OVERLAY, LOOP DETECTORS AND PAVEMENT

**MARKINGS** 

Year of Expenditure (YOE) Project Cost Information:

 Fund Cat
 Federal
 State
 Local
 Total

 1
 -- \$4,500,000
 -- \$4,500,000

 YOE Cost:
 -- \$4,500,000
 -- \$4,500,000

REPLACE BRIDGE (NBI# 12020M03025001)

BRAZORIA TXDOT HOUSTON DISTRICT

0912-31-199 WOODCREEK DR 13946 AT MARYS CREEK

FY2010 6/1/2010

Year of Expenditure (YOE) Project Cost Information:

Fund Cat	Federal	State	Local	Total
6	\$279,485	\$69,871		\$349,356
LOCAL CONT			\$115,166	\$115,166
YOE Cost:	\$279,485	\$69,871	\$115,166	\$464,522

2011-2014 TRANSPORTATION IMPROVEMENT PROGRAM PROGRESS FROM 2008-2011 TRANSPORTATION IMPROVEMENT PROGRAM

**CHAMBERS COUNTY PROJECTS** 

COUNTY SPONSOR
CSJ NUMBER STREET
MPO ID FROM LIMIT
SPONSOR ID TO LIMIT
FISCAL YEAR LET DATE

Grouped by County and Sorted by Street, CSJ Number and MPOID
PROJECT DESCRIPTION

AL YEAR LET DATE

CHAMBERS TXDOT BEAUMONT DISTRICT

0508-02-093 IH 10 E

3 AT COTTON BAYOU

FY2010 6/3/2010

Year of Expenditure (YOE) Project Cost Information:

Fund Cat	Federal	State	Local	Total
6	\$108,000	\$27,000		\$135,000
YOE Cost:	\$108,000	\$27,000		\$135,000

LOT AND LANDSCAPING

CONSTRUCT NEW TOURIST AND VISITOR CENTER, PARKING

REPLACE BRIDGE AND APPROACHES

CHAMBERS TXDOT BEAUMONT DISTRICT

0508-03-075 IH 10 E

7182

2 MI W OF FM 1724

FY2009 8/11/2009

Year of Expenditure (YOE) Project Cost Information:

Total	Local	State	Federal	Fund Cat
\$11,300,000			\$11,300,000	ARRA
\$2,825,000		\$2,825,000		9
\$14,125,000		\$2,825,000	\$11,300,000	YOE Cost:

SPOT LEVEL UP & OVERLAY

CHAMBERS TXDOT BEAUMONT DISTRICT

0508-03-090

IH 10 E

14556 0.278 MI W OF FM 1406

SH 73

FY2009 4/1/2009

Year of Expenditure (YOE) Project Cost Information:

Total	Local	State	Federal	Fund Cat
\$175,113			\$175,113	ARRA
\$175,113			\$175,113	YOE Cost:

CHAMBERS TXDOT BEAUMONT DISTRICT

0508-03-092 IH 10 E

14616 2 MI W OF FM 1724

FY2010 2/9/2010

CONSTRUCT RAMPS FOR NEW TOURIST AND VISITOR CENTER AND MAKE FRONTAGE ROAD ACCOMMODATIONS

Year of Expenditure (YOE) Project Cost Information:

Total	Local	State	Federal	Fund Cat
\$4,200,000			\$4,200,000	ARRA
\$1,050,000		\$1,050,000		9
\$5,250,000		\$1,050,000	\$4,200,000	YOE Cost:

SPOT LEVEL UP & OVERLAY

CHAMBERS TXDOT BEAUMONT DISTRICT

0739-01-044 14557 IH 10 E SH 73, EAST

FM 1663

FY2009 4/1/2009

Year of Expenditure (YOE) Project Cost Information:

 Fund Cat	Federal	State	Local	Total
 1	\$169,159	\$18,796		\$187,955
YOE Cost:	\$169,159	\$18,796		\$187,955

Houston-Galveston Area Council

June 30, 2010

# 2011-2014 TRANSPORTATION IMPROVEMENT PROGRAM PROGRESS FROM 2008-2011 TRANSPORTATION IMPROVEMENT PROGRAM

CSJ NUMBER STREET
MPO ID FROM LIMIT
SPONSOR ID TO LIMIT
FISCAL YEAR LET DATE

COUNTY

**CHAMBERS COUNTY PROJECTS** 

Grouped by County and Sorted by Street, CSJ Number and MPOID

PROJECT DESCRIPTION

CHAMBERS TXDOT BEAUMONT DISTRICT

**SPONSOR** 

0242-03-068 SH 61 14623 LIBER

LIBERTY C/L FM 2041

FY2009 4/1/2009

Year of Expenditure (YOE) Project Cost Information:

Fund Cat	Federal	State	Local	Total
1	\$1,600,000	\$400,000		\$2,000,000
YOE Cost:	\$1,600,000	\$400,000		\$2,000,000

OVERLAY EXISTING ROADWAY & SEAL COAT

#### **HOUSTON-GALVESTON MPO** 2011-2014 TRANSPORTATION IMPROVEMENT PROGRAM

PROGRESS FROM 2008-2011 TRANSPORTATION IMPROVEMENT PROGRAM

COUNTY **CSJ NUMBER** MPO ID SPONSOR ID **FISCAL YEAR** 

7813

712

FY2009

11657

731

**SPONSOR** STREET FROM LIMIT TO LIMIT LET DATE

**FORT BEND COUNTY PROJECTS** 

Grouped by County and Sorted by Street, CSJ Number and MPOID

PROJECT DESCRIPTION

CITY OF SUGAR LAND FORT BEND

0912-34-141 111 GILLINGHAM LN

IN THE CITY OF SUGAR LAND 1125

FY2010 11/1/2009

Year of Expenditure (YOE) Project Cost Information:

al	Tot	Local	State	Federal	Fund Cat
17	\$2,170,54	\$434,109		\$1,736,438	5
00	\$15,00	\$15,000			LOCAL CONT
17	\$2,185,54	\$449,109		\$1,736,438	YOE Cost:

SUGAR LAND TRAFFIC MANAGEMENT CENTER

FORT BEND CITY OF ROSENBERG

**BAMORE RD** 

SP 529 US 59 1/1/2009 CONSTRUCT NEW 3-LANE & 4-LANE CONCRETE CURB&GUTTER BOULEVARD WITH STORM SEWER (IN SECTIONS)

Year of Expenditure (YOE) Project Cost Information:

Fund Cat Federal	State	Local	Total
YOE Cost:		\$1,243,750 \$1,243,750	\$1,243,750 \$1,243,750

FORT BEND FORT BEND COUNTY

**BELLFORT W** 

MARTINEZ ST

FM 1464

6/1/2009 FY2009

CONSTRUCT NEW 4-LANE CONCRETE CURB&GUTTER

SECTION INCLUDING BOSS GASTON REALIGNMENT

Year of Expenditure (YOE) Project Cost Information:

Fund Cat	Federal	State	Local	Total
LOCAL			\$3,045,053 \$3,045,053	
YOE Cost:			\$3,045,053	\$3,045,053

**FORT BEND** TXDOT HOUSTON DISTRICT

0912-34-133 BERDETT RD 13970

AT DRY CREEK

FY2009 4/1/2009 REPLACE BRIDGE (NBI# 12080AA0697002)

Year of Expenditure (YOE) Project Cost Information:

F	und Cat	Federal	Stat	e Local	Total
	6	\$797,788	\$199,44	7	\$997,235
С	E Cost:	\$797,788	\$199,44	7	\$997,235

**FORT BEND** CITY OF SUGAR LAND

COLLECTOR 'A'

13595

**US 90A** 

**NEW TERRITORY BLVD** 

FY2007 5/1/2008 4-LANE UNDIVIDED COLLECTOR

Year of Expenditure (YOE) Project Cost Information:

_	Fund Cat	Federal	State	Local	Total
_	LOCAL			\$4,400,000	\$4,400,000
-	YOE Cost:			\$4,400,000	\$4,400,000

#### 2011-2014 TRANSPORTATION IMPROVEMENT PROGRAM PROGRESS FROM 2008-2011 TRANSPORTATION IMPROVEMENT PROGRAM

**SPONSOR** COUNTY **CSJ NUMBER** STREET FROM LIMIT MPO ID SPONSOR ID TO LIMIT **FISCAL YEAR** LET DATE

**FORT BEND COUNTY PROJECTS** 

Grouped by County and Sorted by Street, CSJ Number and MPOID

PROJECT DESCRIPTION

**ROW ACQUISITION** 

TXDOT HOUSTON DISTRICT FORT BEND 0912-34-116 COTTONWOOD CHURCH

AT COON CREEK

FY2008 9/1/2007

2371

Year of Expenditure (YOE) Project Cost Information:

**Fund Cat** Federal State Local Total \$424,320 \$53,040 \$53,040 \$530,400 YOE Cost: \$424,320 \$53,040 \$53,040 \$530,400

REPLACE BRIDGE AND APPROACHES

FORT BEND TXDOT HOUSTON DISTRICT

0912-34-137 COTTONWOOD CHURCH 14493 AT COON CREEK

FY2008 9/1/2007

Year of Expenditure (YOE) Project Cost Information:

Fund Cat Federal State Local Total \$100,000 \$100,000 YOE Cost: \$100,000 \$100,000

REPLACE BRIDGE, 65 FT

**FORT BEND** FORT BEND COUNTY

COTTONWOOD SCHOOL RD

2372 AT COON CREEK

9/1/2008 FY2008

Year of Expenditure (YOE) Project Cost Information:

**Fund Cat** Total Federal State Local \$260,000 \$260,000 LOCAL \$260,000 YOE Cost: \$260,000

REPLACE BRIDGE AND APPROACHES

FORT BEND TXDOT HOUSTON DISTRICT

0912-34-127 EMPRESS LN 12857 AT JONES CREEK

FY2009 4/1/2009

Year of Expenditure (YOE) Project Cost Information:

**Fund Cat** Total Federal State Local \$670.592 \$167.648 \$838.240 YOE Cost: \$670.592 \$167.648 \$838.240

FORT BEND CITY OF MISSOURI CITY

1257-01-044 FM 1092

10789

AT CARTWRIGHT RD

RECONFIGURE AND UPGRADE TRAFFIC SIGNAL SYSTEM AT INTERSECTION (RCTSS)

FY2010 10/1/2009

Year of Expenditure (YOE) Project Cost Information:

Fund Cat Federal State Local Total **ARRA** \$1,151,500 \$1,151,500 \$1,151,500 \$1,151,500 YOE Cost:

2011-2014 TRANSPORTATION IMPROVEMENT PROGRAM PROGRESS FROM 2008-2011 TRANSPORTATION IMPROVEMENT PROGRAM

SPONSOR FORT BEND COUNTY PROJECTS

COUNTY SPO CSJ NUMBER STF MPO ID FRO SPONSOR ID TO FISCAL YEAR LET

STREET FROM LIMIT TO LIMIT LET DATE

Grouped by County and Sorted by Street, CSJ Number and MPOID

PROJECT DESCRIPTION

FORT BEND CITY OF MISSOURI CITY

1257-01-045 FM 1092

10788 AT LEXINGTON BLVD

TR0803

FY2009

FY2010 10/1/2009

INTERSECTION GRADE REDUCTION

#### Year of Expenditure (YOE) Project Cost Information:

Fund Cat	Federal	State	Local	Total
LOCAL			\$395,000	\$395,000
YOE Cost:			\$395,000	\$395,000

BASE REPAIR AND OVERLAY

FORT BEND TXDOT HOUSTON DISTRICT

4/1/2009

1258-02-031 FM 1093 14577 FM 359 FM 1489

I 359

Year of Expenditure (YOE) Project Cost Information:

Total	Local	State	Federal	Fund Cat
\$1,500,000		\$1,500,000		1
\$1,500,000		\$1,500,000		YOE Cost:

FORT BEND TXDOT HOUSTON DISTRICT

0527-09-011 FM 1236 13892 LINE ST FM 442 FY2008 12/1/2007 BASE REPAIR AND OVERLAY

#### Year of Expenditure (YOE) Project Cost Information:

Total	Local	State	Federal	Fund Cat
\$988,000		\$197,600	\$790,400	1
\$988,000		\$197,600	\$790,400	YOE Cost:

FORT BEND TXDOT HOUSTON DISTRICT

0188-10-013 FM

14096

FM 1463

AT WILLOW BEND

FY2008 9/1/2007

Year of Expenditure (YOE) Project Cost Information:

Fund Cat	Federal	State	Local	Total
11	\$97,344	\$24,336		\$121,680
YOE Cost:	\$97,344	\$24,336		\$121,680

ADD LEFT TURN LANE

FORT BEND TXDOT HOUSTON DISTRICT

1415-02-029 FM 1464 7362 BEECHNUT ST

SHILOH LAKE DR

FY2008 9/1/2007

CONSTRUCT 4-LANE RURAL DIVIDED ROADWAY ON NEW LOCATION

Year of Expenditure (YOE) Project Cost Information:

	YOE Cost:	\$11,603,741	\$2,900,935		\$14,504,676
_	11	\$3,600,000	\$900,000		\$4,500,000
	7	\$1,200,000	\$300,000		\$1,500,000
	1	\$6,803,741	\$1,700,935		\$8,504,676
_	Fund Cat	Federal	State	Local	Total

June 30, 2010

# 2011-2014 TRANSPORTATION IMPROVEMENT PROGRAM PROGRESS FROM 2008-2011 TRANSPORTATION IMPROVEMENT PROGRAM

COUNTY SPONSOR
CSJ NUMBER STREET
MPO ID FROM LIMIT
SPONSOR ID TO LIMIT
FISCAL YEAR LET DATE

**FORT BEND COUNTY PROJECTS** 

Grouped by County and Sorted by Street, CSJ Number and MPOID

PROJECT DESCRIPTION

FORT BEND TXDOT HOUSTON DISTRICT

9/1/2007

1415-02-030 FM 1464 7366 FM 1093 BEECHNUT

FY2008

WIDEN 2-LANES UNDIVIDED TO 4-LANES DIVIDED

Year of Expenditure (YOE) Project Cost Information:

 Fund Cat
 Federal
 State
 Local
 Total

 7
 \$7,788,682
 \$1,947,170
 -- \$9,735,852

 YOE Cost:
 \$7,788,682
 \$1,947,170
 -- \$9,735,852

WIDEN 2 LANES TO 4-LANES DIVIDED

FORT BEND TXDOT HOUSTON DISTRICT

1415-02-040 FM 1464

12 SHILOH LAKES DR

SH 99

FY2010 2/1/2010

Year of Expenditure (YOE) Project Cost Information:

 Fund Cat
 Federal
 State
 Local
 Total

 ARRA
 \$19,469,000
 -- -- \$19,469,000

 YOE Cost:
 \$19,469,000
 -- -- \$19,469,000

FORT BEND TXDOT HOUSTON DISTRICT

1415-02-042 FM

13898

FM 1464

CLODINE REDDICK RD

S OF PECAN DR

FY2008 9/1/2007

BASE REPAIR, OVERLAY AND REALIGNMENT AND DETENTION PONDS

PONDS

Year of Expenditure (YOE) Project Cost Information:

Total	Local	State	Federal	Fund Cat
\$1,352,000		\$270,400	\$1,081,600	1
\$1,352,000		\$270,400	\$1,081,600	YOE Cost:

FORT BEND TXDOT HOUSTON DISTRICT

1415-02-043 FM 1464

13899 AUSTIN HIGH SCHOOL ENTRANCE

OLD RICHMOND RD

FY2008 12/1/2007

BASE REPAIR AND OVERLAY

Year of Expenditure (YOE) Project Cost Information:

 Fund Cat
 Federal
 State
 Local
 Total

 11
 \$291,200
 \$72,800
 -- \$364,000

 YOE Cost:
 \$291,200
 \$72,800
 -- \$364,000

FORT BEND TXDOT HOUSTON DISTRICT

1683-01-034 FM 1640 443 FM 2218 FM 762 FY2010 5/1/2010 WIDEN FROM 4-LANE TO 6-LANE DIVIDED CURB AND GUTTER

Year of Expenditure (YOE) Project Cost Information:

**Fund Cat** Federal State Local Total \$3,240,001 \$810,001 \$4,050,002 LOCAL CONT \$949.998 \$949.998 YOE Cost: \$5,000,000 \$3,240,001 \$810,001 \$949,998

FY2008

## HOUSTON-GALVESTON MPO

2011-2014 TRANSPORTATION IMPROVEMENT PROGRAM PROGRESS FROM 2008-2011 TRANSPORTATION IMPROVEMENT PROGRAM

FORT BEND COUNTY PROJECTS

COUNTY SPONSOR
CSJ NUMBER STREET
MPO ID FROM LIMIT
SPONSOR ID TO LIMIT
FISCAL YEAR LET DATE

Grouped by County and Sorted by Street, CSJ Number and MPOID

PROJECT DESCRIPTION

BASE REPAIR AND OVERLAY

FORT BEND TXDOT HOUSTON DISTRICT

9/1/2007

0527-05-011 FM 1875 13890 US 90A LP 540

Year of Expenditure (YOE) Project Cost Information:

 Fund Cat
 Federal
 State
 Local
 Total

 11
 \$667,264
 \$166,816
 -- \$834,080

 YOE Cost:
 \$667,264
 \$166,816
 -- \$834,080

FORT BEND TXDOT HOUSTON DISTRICT

0527-08-009 FM 1952 13891 AUSTIN C/L FM 1489 FY2008 9/1/2007 BASE REPAIR AND OVERLAY

Year of Expenditure (YOE) Project Cost Information:

 Fund Cat
 Federal
 State
 Local
 Total

 11
 \$665,600
 \$166,400
 -- \$832,000

 YOE Cost:
 \$665,600
 \$166,400
 -- \$832,000

FORT BEND TXDOT HOUSTON DISTRICT

2093-01-009 FM 2218 14 FM 1640 US 59 FY2009 5/1/2010 WIDEN 2 LANES TO 4-LANE DIVIDED CURB AND GUTTER

SECTION

Year of Expenditure (YOE) Project Cost Information:

Total Fund Cat Federal State Local \$8,573,040 \$10,716,300 \$2,143,260 LOCAL CONT \$4,426,100 \$4,426,100 YOE Cost: \$8,573,040 \$2,143,260 \$4,426,100 \$15,142,400

FORT BEND TXDOT HOUSTON DISTRICT

2093-01-023 FM 2218 13904 FM 1640

0.5 MI N OF SH 36

FY2008 12/1/2007

BASE REPAIR AND OVERLAY

Year of Expenditure (YOE) Project Cost Information:

 Fund Cat
 Federal
 State
 Local
 Total

 11
 \$748,800
 \$187,200
 -- \$936,000

 YOE Cost:
 \$748,800
 \$187,200
 -- \$936,000

FORT BEND TXDOT HOUSTON DISTRICT

2105-01-038 FM 2234 10587 FM 521

BRAZORIA C/L 6/1/2010 RECONSTRUCT AND WIDEN FROM 2 LANES TO 4-LANE DIVIDED RURAL SECTION (RAISED MEDIAN)

Year of Expenditure (YOE) Project Cost Information:

 Fund Cat
 Federal
 State
 Local
 Total

 ARRA
 \$4,100,000
 -- -- \$4,100,000

 YOE Cost:
 \$4,100,000
 -- -- \$4,100,000

FY2010

2011-2014 TRANSPORTATION IMPROVEMENT PROGRAM PROGRESS FROM 2008-2011 TRANSPORTATION IMPROVEMENT PROGRAM **FORT BEND COUNTY PROJECTS** COUNTY **SPONSOR CSJ NUMBER** STREET Grouped by County and Sorted by Street, CSJ Number and MPOID MPO ID FROM LIMIT PROJECT DESCRIPTION SPONSOR ID TO LIMIT **FISCAL YEAR** LET DATE TXDOT HOUSTON DISTRICT BASE REPAIR AND OVERLAY FORT BEND 2105-01-043 FM 2234 13905 FM 3345 FM 521 FY2008 12/1/2007 Year of Expenditure (YOE) Project Cost Information: **Fund Cat** Federal State Local Total 11 \$1,331,200 \$332,800 \$1,664,000 YOE Cost: \$1,331,200 \$332,800 \$1,664,000 FORT BEND TXDOT HOUSTON DISTRICT BASE REPAIR AND OVERLAY 3048-01-012 FM 2977 13907 FM 762 FM 361 FY2008 9/1/2007 Year of Expenditure (YOE) Project Cost Information: Fund Cat Federal State Local Total \$1,331,200 \$332,800 \$1,664,000 YOE Cost: \$1,331,200 \$332,800 \$1,664,000 **FORT BEND** TXDOT HOUSTON DISTRICT BASE REPAIR AND OVERLAY 3223-01-009 FM 3155 RICHMOND STATE SCHOOL 14570 **US 90A** FY2009 4/1/2009 Year of Expenditure (YOE) Project Cost Information: Total **Fund Cat** Federal State Local \$240,000 \$240,000 1 \$240,000 \$240,000 YOE Cost: FORT BEND TXDOT HOUSTON DISTRICT WIDEN FROM 2-LANES TO 4-LANES RURAL 0543-02-047 FM 359 494 W OF FARMER RD **US 90A** FY2010 2/1/2010 Year of Expenditure (YOE) Project Cost Information: **Fund Cat** Federal State Local Total **ARRA** \$15,208,000 \$15,208,000 10 \$444,600 \$111,150 \$555,750 YOE Cost: \$15,652,600 \$111,150 \$15,763,750 FORT BEND TXDOT HOUSTON DISTRICT LEFT AND RIGHT TURN LANES BY PERMIT

0543-02-058 FM 359

14097 AT FOSTER CROSSING

FY2008 1/1/2008

Year of Expenditure (YOE) Project Cost Information:

Fund Cat	Federal	State	Local	Total
10			\$500,000	\$500,000
YOE Cost:			\$500,000	\$500,000

2011-2014 TRANSPORTATION IMPROVEMENT PROGRAM PROGRESS FROM 2008-2011 TRANSPORTATION IMPROVEMENT PROGRAM

**FORT BEND COUNTY PROJECTS** 

COUNTY **CSJ NUMBER** STREET MPO ID SPONSOR ID TO LIMIT **FISCAL YEAR** LET DATE

**SPONSOR** Grouped by County and Sorted by Street, CSJ Number and MPOID FROM LIMIT PROJECT DESCRIPTION

TXDOT HOUSTON DISTRICT FORT BEND

0111-03-054 FM 521 14571 SH<sub>6</sub>

BRAZORIA C/L

FY2009 4/1/2009

Year of Expenditure (YOE) Project Cost Information:

Fund Cat Federal State Local Total \$1,000,000 \$1,000,000 YOE Cost: \$1,000,000 \$1,000,000

REPLACE BRIDGE AND APPROACHES

BASE REPAIR AND OVERLAY

FORT BEND TXDOT HOUSTON DISTRICT

0543-03-059 FM 762

10622

AT SMITHERS LAKE

FY2010 9/1/2009

Year of Expenditure (YOE) Project Cost Information:

Fund Cat Federal State Local Total **ARRA** \$1,411,254 \$1,411,254 YOE Cost: \$1,411,254 \$1,411,254

BASE REPAIR AND OVERLAY

FORT BEND TXDOT HOUSTON DISTRICT

0543-03-064 FM 762 US 59 13893 FM 2759

FY2008 12/1/2007

Year of Expenditure (YOE) Project Cost Information:

Fund Cat Total Federal State Local 11 \$540,800 \$135,200 \$676,000 \$540,800 \$135,200 YOE Cost: \$676,000

**FORT BEND METRO** 

FORT BEND COUNTY

VA

VA

11459

FY2008 11/15/2007 PURCHASE 3 VEHICLES TO SERVE 3 ROUTES IN THE URBAN SECTION OF THE COUNTY

Year of Expenditure (YOE) Project Cost Information:

**Fund Cat** State Total Federal Local 5316 \$516.478 \$268.543 \$785.021 YOE Cost: \$516.478 \$268.543 \$785.021

FORT BEND FORT BEND COUNTY

FORT BEND COUNTY

11479 VA VA

FY2008 12/3/2007 PURCHASE 3 BUSES; 5 PASSENGER ATTENDANTS TO SERVE 2 ROUTES AND 1 ON-CALL VAN FOR 2 YEARS SERVICE

TARGETING PERSONS WITH COGNITIVE DISABILITIES

Year of Expenditure (YOE) Project Cost Information:

**Fund Cat** Federal State Local Total 5317 \$386,319 \$197,699 \$584,018 \$386,319 \$197,699 \$584,018 YOE Cost:

# 2011-2014 TRANSPORTATION IMPROVEMENT PROGRAM PROGRESS FROM 2008-2011 TRANSPORTATION IMPROVEMENT PROGRAM

	PROGRESS FROM 20					
COUNTY CSJ NUMBER MPO ID SPONSOR ID FISCAL YEAR	SPONSOR STREET FROM LIMIT TO LIMIT LET DATE		DUNTY PROJECTS  bunty and Sorted by Stre  PROJECT DESCR	et, CSJ Number a	ind MPOID	
FORT BEND	FORT BEND COUNTY				R PUBLIC TRANSF	
12930	FORT BEND COUNTY VA		FOR FORT BEI	ND COUNTY MET	RO TRANSFER (F	Y 2008)
12950	VA					
FY2008	10/1/2007					
			ure (YOE) Project Cost			
		Fund Cat	Federal	State	Local	Total
		5307	\$327,906		\$81,976	\$409,882
		YOE Cost:	\$327,906		\$81,976	\$409,882
FORT BEND	FORT BEND COUNTY				PUBLIC TRANSPO RANSFER (FY 200	
14268	FORT BEND COUNTY		FORT BEIND CO	JUNIT WEIRO I	RANSFER (FT 200	10)
14200						
FY2008	9/1/2007					
			ure (YOE) Project Cost	Information:		
		Fund Cat	Federal	State	Local	Total
		5307	\$1,345,790		\$336,447	\$1,682,237
					****	\$1,682,237
FORT BEND	FORT BEND COUNTY	YOE Cost:			\$336,447 PUBLIC TRANSPO RANSFER (FY 200	RTATION FOR
FORT BEND 14269 FY2009	FORT BEND COUNTY FORT BEND COUNTY VA VA 9/1/2008		CAPITAL EXPE FORT BEND CO	OUNTY METRO T	PUBLIC TRANSPO	RTATION FOR
14269	FORT BEND COUNTY VA VA	Year of Expendit	CAPITAL EXPE FORT BEND Co	OUNTY METRO T	PUBLIC TRANSPO RANSFER (FY 200	RTATION FOR (9)
14269	FORT BEND COUNTY VA VA	Year of Expendit	CAPITAL EXPE FORT BEND Co ure (YOE) Project Cost Federal	OUNTY METRO T	PUBLIC TRANSPO RANSFER (FY 200 Local	RTATION FOR 9) Total
14269	FORT BEND COUNTY VA VA	<b>Year of Expendit</b> Fund Cat 5307	CAPITAL EXPE FORT BEND Co ure (YOE) Project Cost Federal \$907,560	OUNTY METRO T	PUBLIC TRANSPO RANSFER (FY 200 Local \$226,890	Total
14269 FY2009	FORT BEND COUNTY VA VA 9/1/2008	Year of Expendit	CAPITAL EXPE FORT BEND CO ure (YOE) Project Cost Federal \$907,560 \$907,560	Information: State	PUBLIC TRANSPO RANSFER (FY 200 Local \$226,890 \$226,890	Total \$1,134,450 \$1,134,450
14269 FY2009 FORT BEND 14272	FORT BEND COUNTY VA 9/1/2008  FORT BEND COUNTY FORT BEND COUNTY VA VA	<b>Year of Expendit</b> Fund Cat 5307	CAPITAL EXPEFORT BEND CO	Information: State	Local \$226,890 OR PUBLIC TRANS	Total \$1,134,450
14269 FY2009 FORT BEND	FORT BEND COUNTY VA 9/1/2008  FORT BEND COUNTY FORT BEND COUNTY VA	Year of Expendit Fund Cat 5307 YOE Cost:	CAPITAL EXPEFORT BEND CO	State XPENDITURES FOR NO COUNTY (FY 2)	Local \$226,890 OR PUBLIC TRANS	Total \$1,134,450
14269 FY2009 FORT BEND 14272	FORT BEND COUNTY VA 9/1/2008  FORT BEND COUNTY FORT BEND COUNTY VA VA	Year of Expendit Fund Cat 5307 YOE Cost:	CAPITAL EXPE FORT BEND CO ure (YOE) Project Cost Federal \$907,560 \$907,560 OPERATING EX FOR FORT BEN	State XPENDITURES FOR NO COUNTY (FY 2)	Local \$226,890 OR PUBLIC TRANS	Total \$1,134,450 \$1,134,450 \$PORTATION
14269 FY2009 FORT BEND 14272	FORT BEND COUNTY VA 9/1/2008  FORT BEND COUNTY FORT BEND COUNTY VA VA	Year of Expendit Fund Cat 5307 YOE Cost:	CAPITAL EXPE FORT BEND CO ure (YOE) Project Cost Federal \$907,560 \$907,560 OPERATING EX FOR FORT BEN	State	Local \$226,890 \$226,890 OR PUBLIC TRANS	Total \$1,134,450 \$1,134,450 SPORTATION
14269 FY2009 FORT BEND 14272	FORT BEND COUNTY VA 9/1/2008  FORT BEND COUNTY FORT BEND COUNTY VA VA	Year of Expendit Fund Cat 5307 YOE Cost:  Year of Expendit Fund Cat	CAPITAL EXPEFORT BEND CO	State	Local \$226,890 OR PUBLIC TRANS2008)  Local	Total \$1,134,450 \$1,134,450 \$1,134,450 SPORTATION Total \$1,703,736
14269  FY2009  FORT BEND  14272  FY2008  FORT BEND	FORT BEND COUNTY VA 9/1/2008  FORT BEND COUNTY FORT BEND COUNTY VA VA 9/1/2007  FORT BEND COUNTY FORT BEND COUNTY	Year of Expendit Fund Cat 5307 YOE Cost:  Year of Expendit Fund Cat 5307	CAPITAL EXPEFORT BEND CO	State	Local \$226,890 \$226,890 \$226,890 OR PUBLIC TRANS 2008)  Local \$933,248 \$933,248 \$933,248	Total \$1,134,450 \$1,134,450 \$1,703,736 \$1,703,736
14269  FY2009  FORT BEND  14272  FY2008	FORT BEND COUNTY VA 9/1/2008  FORT BEND COUNTY FORT BEND COUNTY VA VA 9/1/2007  FORT BEND COUNTY FORT BEND COUNTY VA	Year of Expendit Fund Cat 5307 YOE Cost:  Year of Expendit Fund Cat 5307	CAPITAL EXPEFORT BEND CO	State	Local \$226,890 \$226,890 \$226,890 OR PUBLIC TRANS 2008)  Local \$933,248 \$933,248 \$933,248	Total \$1,134,450 \$1,134,450 \$1,703,736 \$1,703,736
14269 FY2009 FORT BEND 14272 FY2008 FORT BEND 14273	FORT BEND COUNTY VA 9/1/2008  FORT BEND COUNTY FORT BEND COUNTY VA VA 9/1/2007  FORT BEND COUNTY FORT BEND COUNTY	Year of Expendit Fund Cat 5307 YOE Cost:  Year of Expendit Fund Cat 5307	CAPITAL EXPEFORT BEND CO	State	Local \$226,890 \$226,890 \$226,890 OR PUBLIC TRANS 2008)  Local \$933,248 \$933,248 \$933,248	Total \$1,134,450 \$1,134,450 \$1,703,736 \$1,703,736
14269  FY2009  FORT BEND  14272  FY2008  FORT BEND	FORT BEND COUNTY VA 9/1/2008  FORT BEND COUNTY FORT BEND COUNTY VA VA 9/1/2007  FORT BEND COUNTY FORT BEND COUNTY VA VA VA VA	Year of Expendit Fund Cat 5307 YOE Cost:  Year of Expendit Fund Cat 5307 YOE Cost:	CAPITAL EXPEFORT BEND CO	State	Local \$226,890 \$226,890 \$226,890 OR PUBLIC TRANS 2008)  Local \$933,248 \$933,248 \$933,248	Total \$1,134,450 \$1,134,450 \$1,703,736 \$1,703,736
14269 FY2009 FORT BEND 14272 FY2008 FORT BEND 14273	FORT BEND COUNTY VA 9/1/2008  FORT BEND COUNTY FORT BEND COUNTY VA VA 9/1/2007  FORT BEND COUNTY FORT BEND COUNTY VA VA VA VA	Year of Expendit Fund Cat 5307 YOE Cost:  Year of Expendit Fund Cat 5307 YOE Cost:	CAPITAL EXPEFORT BEND CO	State	Local \$226,890 \$226,890 \$226,890 OR PUBLIC TRANS 2008)  Local \$933,248 \$933,248 \$933,248	Total \$1,134,450 \$1,134,450 \$1,703,736 \$1,703,736
14269 FY2009 FORT BEND 14272 FY2008 FORT BEND 14273	FORT BEND COUNTY VA 9/1/2008  FORT BEND COUNTY FORT BEND COUNTY VA VA 9/1/2007  FORT BEND COUNTY FORT BEND COUNTY VA VA VA VA	Year of Expendit Fund Cat 5307 YOE Cost:  Year of Expendit Fund Cat 5307 YOE Cost:  Year of Expendit	CAPITAL EXPEFORT BEND COMMERCE (YOE) Project Cost  Federal \$907,560 \$907,560  OPERATING EXAMPLE FOR FORT BEND  ure (YOE) Project Cost Federal \$770,488  \$770,488  OPERATING EXAMPLE FOR FORT BEND  ure (YOE) Project Cost	State	Local \$226,890 S226,890 COR PUBLIC TRANS 2008)  Local \$933,248 S933,248 S933,248 COR PUBLIC TRANS 2009)	Total \$1,134,450 \$1,134,450 SPORTATION  Total \$1,703,736 \$1,703,736 SPORTATION

Houston-Galveston Area Council June 30, 2010

4 TRANSPORTATION IMPROVEMENT PROGRAM 008-2011 TRANSPORTATION IMPROVEMENT PROGRAM **FORT BEND COUNTY PROJECTS** 

COUNTY CSJ NUMBER MPO ID SPONSOR ID FISCAL YEAR	2011-2010 PROGRESS FROM 20 SPONSOR STREET FROM LIMIT TO LIMIT LET DATE
FORT BEND	FORT BEND COUNTY FORT BEND COUNTY
14279	VA VA
FY2008	9/1/2007
FORT BEND	FORT BEND COUNTY
I OINT BEIND	FORT BEND COUNTY
14280	VA VA
FY2009	9/1/2008

Grouped by County and Sorted by Street, CSJ Number and MPOID

PROJECT DESCRIPTION

ADMINISTRATIVE EXPENDITURES FOR RURAL/NON-URBANIZED PUBLIC TRANSPORTATION IN FORT BEND COUNTY: FED=\$109,367; ST=\$25,733; LOCAL=\$31,500; TTL=\$166.600 WILL BE PROGRAMMED IN STIP BY TXDOT PTN

#### Year of Expenditure (YOE) Project Cost Information:

Fund Cat	Federal	State	Local	Total
5311				
YOE Cost:				

ADMINISTRATIVE EXPENDITURES FOR RURAL/NON-URBANIZED PUBLIC TRANSPORTATION IN FORT BEND COUNTY

#### Year of Expenditure (YOE) Project Cost Information:

YOE Cost:				
5311				
Fund Cat	Federal	State	Local	Total

**FORT BEND** FORT BEND COUNTY CAPITAL EXPENDITURES FOR RURAL/NON-URBANIZED PUBLIC TRANSPORTATION IN FORT BEND COUNTY: FORT BEND COUNTY FED=\$290,000; ST=\$38,430; LOCAL=\$42,930; TDCs 46,240 (IN 14283 VA LIEU OF LOCAL MATCH FOR CAPITAL) TTL=\$371,360 WILL BE VA PROGRAMMED IN STIP BY TXDOT PTN 9/1/2007

#### Year of Expenditure (YOE) Project Cost Information:

 	 	5311
 	 	YOE Cost:

FORT BEND FORT BEND COUNTY CAPITAL EXPENDITURES FOR RURAL/NON-URBANIZED PUBLIC TRANSPORTATION IN FORT BEND COUNTY FORT BEND COUNTY

14284 VA VA FY2009 9/1/2008

FY2008

#### Year of Expenditure (YOE) Project Cost Information:

Total	Local	State	Federal	Fund Cat
				5311
				YOE Cost:

FORT BEND FORT BEND COUNTY OPERATING EXPENDITURES FOR RURAL/NON-URBANIZED PUBLIC TRANSPORTATION IN FORT BEND COUNTY: FORT BEND COUNTY FED=\$167,664; ST=\$20,748; LOCAL=\$53,372; TTL=\$241,784 14287 VA WILL BE PROGRAMMED IN STIP BY TXDOT PTN VA FY2008 9/1/2007

#### Year of Expenditure (YOE) Project Cost Information:

 Fund Cat	Federal	State	Local	Total
 5311				
YOE Cost:				

# 2011-2014 TRANSPORTATION IMPROVEMENT PROGRAM PROGRESS FROM 2008-2011 TRANSPORTATION IMPROVEMENT PROGRAM

					PROGRAM	
COUNTY CSJ NUMBER MPO ID SPONSOR ID FISCAL YEAR	SPONSOR STREET FROM LIMIT TO LIMIT LET DATE		UNTY PROJECTS unty and Sorted by Stre PROJECT DESCR	eet, CSJ Number an	d MPOID	
FORT BEND	FORT BEND COUNTY			XPENDITURES FO SPORTATION IN FO		
14288	FORT BEND COUNTY VA		1 OBLIO TIVINO	51 51(1)(1)(1)(1)(1)	on being coon	1 (1 1 2000)
FY2009	VA 9/1/2008					
		Year of Expenditu	re (YOE) Project Cost	t Information:		
		Fund Cat	Federal	State	Local	Total
		5311				
		YOE Cost:				
FORT BEND	FORT BEND COUNTY FORT BEND COUNTY			OUNTY CAPITAL P 2008): PURCHASE		DERLY &
14531	VA VA					
FY2008	8/1/2008					
		Year of Expenditu	ire (YOE) Project Cost	t Information:		
		Fund Cat	Federal	State	Local	Total
		5310	\$209,246			\$209,246
		YOE Cost:	\$209,246			\$209,246
						ΩM.
FORT BEND 14545 FY2008	FORT BEND COUNTY FORT BEND COUNTY VA VA 8/1/2008		PROGRAM TH	OUNTY SMALL URI		JWI
14545	FORT BEND COUNTY VA VA		PROGRAM THI	REE YEAR CAPITA	L GRANT	
14545	FORT BEND COUNTY VA VA	Fund Cat	PROGRAM THI Ire (YOE) Project Cost Federal	REE YEAR CAPITA	L GRANT	Total
14545	FORT BEND COUNTY VA VA	Fund Cat 5316	PROGRAM THI Ire (YOE) Project Cost Federal \$88,409	REE YEAR CAPITA	Local \$22,102	Total \$110,511
14545 FY2008	FORT BEND COUNTY VA VA 8/1/2008	Fund Cat	PROGRAM THI  Ire (YOE) Project Cost  Federal  \$88,409  \$88,409	t Information: State	Local \$22,102 \$22,102	Total \$110,511 \$110,511
14545 FY2008 FORT BEND 14546	FORT BEND COUNTY VA 8/1/2008  FORT BEND COUNTY FORT BEND COUNTY VA VA	Fund Cat 5316	PROGRAM THI  Ire (YOE) Project Cost  Federal  \$88,409  \$88,409  FORT BEND C	REE YEAR CAPITA	Local \$22,102 \$22,102 BAN NEW FREEDO	Total \$110,511 \$110,511
14545 FY2008 FORT BEND	FORT BEND COUNTY VA 8/1/2008  FORT BEND COUNTY FORT BEND COUNTY VA	Fund Cat 5316 YOE Cost:	PROGRAM THI  Ire (YOE) Project Cost Federal \$88,409 \$88,409 FORT BEND COMPROGRAM THI	t Information: State OUNTY SMALL URI	Local \$22,102 \$22,102 BAN NEW FREEDO	Total \$110,511 \$110,511
14545 FY2008 FORT BEND 14546	FORT BEND COUNTY VA 8/1/2008  FORT BEND COUNTY FORT BEND COUNTY VA VA	Fund Cat 5316 YOE Cost: Year of Expenditu	PROGRAM THI  Ire (YOE) Project Cost Federal \$88,409 \$88,409 FORT BEND COMPROGRAM THI  Ire (YOE) Project Cost	t Information: State OUNTY SMALL URI REE YEAR OPERA	Local \$22,102 \$22,102 BAN NEW FREED TING GRANT	Total \$110,511 \$110,511 OM
14545 FY2008 FORT BEND 14546	FORT BEND COUNTY VA 8/1/2008  FORT BEND COUNTY FORT BEND COUNTY VA VA	Fund Cat 5316 YOE Cost:  Year of Expenditu Fund Cat	PROGRAM THI  Ire (YOE) Project Cost Federal \$88,409 \$88,409 FORT BEND C PROGRAM THI  Ire (YOE) Project Cost Federal	t Information: State OUNTY SMALL URI	Local \$22,102 \$22,102 BAN NEW FREED TING GRANT	Total \$110,511 \$110,511 OM
14545 FY2008 FORT BEND 14546	FORT BEND COUNTY VA 8/1/2008  FORT BEND COUNTY FORT BEND COUNTY VA VA	Fund Cat 5316  YOE Cost:  Year of Expenditu Fund Cat 5316	PROGRAM THI  Ire (YOE) Project Cost Federal \$88,409  FORT BEND CO PROGRAM THI  Ire (YOE) Project Cost Federal \$251,783	t Information: State OUNTY SMALL URI REE YEAR OPERA	Local \$22,102 \$22,102 BAN NEW FREEDOTING GRANT  Local \$251,783	Total \$110,511 \$110,511 OM Total \$503,566
14545 FY2008 FORT BEND 14546	FORT BEND COUNTY VA 8/1/2008  FORT BEND COUNTY FORT BEND COUNTY VA VA	Fund Cat 5316 YOE Cost:  Year of Expenditu Fund Cat	PROGRAM THI  Ire (YOE) Project Cost Federal \$88,409 \$88,409 FORT BEND CI PROGRAM THI  Ire (YOE) Project Cost Federal \$251,783	t Information: State OUNTY SMALL URI REE YEAR OPERA  t Information: State OUNTY SMALL URI	Local \$22,102 \$22,102 \$22,102 BAN NEW FREED TING GRANT Local \$251,783 \$251,783	Total \$110,511 \$110,511 OM Total \$503,566 \$503,566
14545 FY2008 FORT BEND 14546 FY2008 FORT BEND 14640	FORT BEND COUNTY VA 8/1/2008  FORT BEND COUNTY FORT BEND COUNTY VA VA 8/1/2008  FORT BEND COUNTY FORT BEND COUNTY VA VA VA VA VA	Fund Cat 5316  YOE Cost:  Year of Expenditu Fund Cat 5316	PROGRAM THI  Ire (YOE) Project Cost Federal \$88,409 \$88,409 FORT BEND C PROGRAM THI  Ire (YOE) Project Cost Federal \$251,783 \$251,783 FORT BEND C	t Information: State OUNTY SMALL URI REE YEAR OPERA  t Information: State OUNTY SMALL URI	Local \$22,102 \$22,102 \$22,102 BAN NEW FREED TING GRANT Local \$251,783 \$251,783	Total \$110,511 \$110,511 OM Total \$503,566 \$503,566
14545 FY2008 FORT BEND 14546 FY2008 FORT BEND	FORT BEND COUNTY VA 8/1/2008  FORT BEND COUNTY FORT BEND COUNTY VA VA 8/1/2008  FORT BEND COUNTY FORT BEND COUNTY FORT BEND COUNTY VA	Year of Expenditu Fund Cat 5316  YOE Cost:  Year of Expenditu Fund Cat 5316  YOE Cost:	PROGRAM THI  Ire (YOE) Project Cost Federal \$88,409 \$88,409 FORT BEND C PROGRAM THI  Ire (YOE) Project Cost Federal \$251,783 \$251,783 FORT BEND C & DISABLED P	t Information: State OUNTY SMALL URI REE YEAR OPERA  t Information: State OUNTY PURCHASI ROGRAM	Local \$22,102 \$22,102 \$22,102 BAN NEW FREED TING GRANT Local \$251,783 \$251,783	Total \$110,511 \$110,511 OM Total \$503,566 \$503,566
14545 FY2008 FORT BEND 14546 FY2008 FORT BEND 14640	FORT BEND COUNTY VA 8/1/2008  FORT BEND COUNTY FORT BEND COUNTY VA VA 8/1/2008  FORT BEND COUNTY FORT BEND COUNTY VA VA VA VA VA	Year of Expenditu Fund Cat 5316 YOE Cost:  Year of Expenditu Fund Cat 5316 YOE Cost:	PROGRAM THI  Ire (YOE) Project Cost Federal \$88,409 \$88,409 FORT BEND C PROGRAM THI  Ire (YOE) Project Cost Federal \$251,783 \$251,783 FORT BEND C & DISABLED P	t Information: State OUNTY SMALL URI REE YEAR OPERA  t Information: State OUNTY PURCHASE ROGRAM	Local \$22,102 \$22,102 BAN NEW FREEDOTING GRANT  Local \$251,783 \$251,783 E OF SERVICES F	Total \$110,511 \$110,511 OM  Total \$503,566 \$503,566 OR ELDERLY
14545 FY2008 FORT BEND 14546 FY2008 FORT BEND 14640	FORT BEND COUNTY VA 8/1/2008  FORT BEND COUNTY FORT BEND COUNTY VA VA 8/1/2008  FORT BEND COUNTY FORT BEND COUNTY VA VA VA VA VA	Year of Expenditu Fund Cat 5316  YOE Cost:  Year of Expenditu Fund Cat 5316  YOE Cost:	PROGRAM THI  Ire (YOE) Project Cost Federal \$88,409 \$88,409 FORT BEND C PROGRAM THI  Ire (YOE) Project Cost Federal \$251,783 \$251,783 FORT BEND C & DISABLED P	t Information: State OUNTY SMALL URI REE YEAR OPERA  t Information: State OUNTY PURCHASI ROGRAM	Local \$22,102 \$22,102 \$22,102 BAN NEW FREED TING GRANT Local \$251,783 \$251,783	Total \$110,511 \$110,511 OM Total \$503,566 \$503,566

Houston-Galveston Area Council June 30, 2010

2011-2014 TRANSPORTATION IMPROVEMENT PROGRAM PROGRESS FROM 2008-2011 TRANSPORTATION IMPROVEMENT PROGRAM

**FORT BEND COUNTY PROJECTS** 

**SPONSOR** COUNTY STREET **CSJ NUMBER** FROM LIMIT MPO ID SPONSOR ID TO LIMIT **FISCAL YEAR** LET DATE

Grouped by County and Sorted by Street, CSJ Number and MPOID

PROJECT DESCRIPTION

TXDOT HOUSTON DISTRICT FORT BEND

0912-34-134 G. DUTY ROAD 13971 AT DRAINAGE DITCH

FY2009 4/1/2009

Year of Expenditure (YOE) Project Cost Information:

Fund Cat Federal State Local Total \$262,179 \$65,544 \$327,724 YOE Cost: \$262,179 \$65,544 \$327,724

ADD LEFT TURN LANE (HAZARD ELIMINATION PROGRAM)

RECONSTRUCT 2-LANE TO 4-LANE CURB AND GUTTER

REPLACE BRIDGE (NBI# 12080AA0720002)

FORT BEND TXDOT HOUSTON DISTRICT

0912-34-140 **GAINES RD** 14100 AT BISSONNET ST

FY2010 12/1/2009

Year of Expenditure (YOE) Project Cost Information:

Fund Cat Federal State Local Total \$416,459 \$104,114 \$520,574 YOE Cost: \$416,459 \$104,114 \$520,574

ROADWAY WITH STORM SEWER

FORT BEND FORT BEND COUNTY

**GREENBUSCH RD** 

14206 PIN OAK RD

732 FALCON LANDING BLVD

FY2009 4/1/2009

17

727

Year of Expenditure (YOE) Project Cost Information:

**Fund Cat** Total Federal State Local \$12,000,000 \$12,000,000 LOCAL \$12,000,000 YOE Cost: \$12,000,000

**FORT BEND** FORT BEND COUNTY

HARLEM RD **BEECHNUT** SH 99 FY2009 6/1/2009

WIDEN FROM 2-LANE TO 4-LANE RURAL ROADWAY

Year of Expenditure (YOE) Project Cost Information:

**Fund Cat** Federal Total State Local LOCAL \$8.833.000 \$8.833.000 YOE Cost: \$8.833.000 \$8.833.000

4-LANE DIVIDED COLLECTOR

FORT BEND CITY OF SUGAR LAND

HIGH SCHOOL ST

13597 PROPROSED UNIVERSITY BLVD

PROPOSED COLLECTOR 'A'

FY2008 7/1/2007

Year of Expenditure (YOE) Project Cost Information:

**Fund Cat** Federal State Local Total LOCAL \$1 \$1 \$1 \$1 YOE Cost:

June 30, 2010

2011-2014 TRANSPORTATION IMPROVEMENT PROGRAM PROGRESS FROM 2008-2011 TRANSPORTATION IMPROVEMENT PROGRAM

COUNTY SPONSOR
CSJ NUMBER STREET
MPO ID FROM LIMIT
SPONSOR ID TO LIMIT
FISCAL YEAR LET DATE

FORT BEND COUNTY PROJECTS

Grouped by County and Sorted by Street, CSJ Number and MPOID

PROJECT DESCRIPTION

**RELOCATION ASSISTANCE** 

FORT BEND TXDOT HOUSTON DISTRICT

0271-05-028 IH 10 W

11365 WALLER/FORT BEND COUNTY LINE

FORT BEND / HARRIS COUNTY LINE

FY2008 8/1/2008

Year of Expenditure (YOE) Project Cost Information:

Total	Local	State	Federal	Fund Cat
\$1,102,400		\$1,102,400		2
\$1,102,400		\$1,102,400		YOE Cost:

CONSTRUCT 4-LANES WITH RAISED MEDIAN

RIGHT OF WAY ACQUISITION, UTILITY ADJUSTMENTS AND

FORT BEND CITY OF SUGAR LAND

JULIE RIVERS

13592 DAIRY ASHFORD & FOUNTAIN LAKES

REED RD

FY2008 4/1/2008

Year of Expenditure (YOE) Project Cost Information:

Fund Cat	Federal	State	Local	Total
UNKNOWN			\$1,580,000	\$1,580,000
YOE Cost:			\$1,580,000	\$1,580,000

REHABILITATE ROAD

FORT BEND CITY OF STAFFORD

0912-34-164 KIRKWOOD DR S

14698 MEADOWS PLACE CITY LIMITS

US 90A

FY2010 7/1/2010

Year of Expenditure (YOE) Project Cost Information:

	Fund Cat	Federal	State	Local	Total
	7	\$780,000		\$195,000	\$975,000
_	YOE Cost:	\$780,000		\$195,000	\$975,000

REPLACE BRIDGE AND APPROACHES (NBI# 12080008917046)

CONSTRUCT MINOR COLLECTOR (40' PAVEMENT WIDTH)

FORT BEND TXDOT HOUSTON DISTRICT

0089-17-003 LP 541

13911 AT BROOKS BRANCH

FY2010 9/1/2009

Year of Expenditure (YOE) Project Cost Information:

_	Fund Cat	Federal	State	Local	Total
	6	\$247,074	\$61,768		\$308,842
	LOCAL CONT			\$3,161	\$3,161
-	YOE Cost:	\$247,074	\$61,768	\$3,161	\$312,003

FORT BEND CITY OF SUGAR LAND

MINOR N/S COLLECTOR

13593 PROPOSED E/W MINOR COLLECTOR

PROPOSED EXTENSION OF JULIE RIVERS RD

FY2008 4/1/2008

Year of Expenditure (YOE) Project Cost Information:

Fund Cat	Federal	State	Local	Total
UNKNOWN			\$792,000	\$792,000
YOE Cost:			\$792,000	\$792,000

Houston-Galveston Area Council June 30, 2010

11313

## HOUSTON-GALVESTON MPO

2011-2014 TRANSPORTATION IMPROVEMENT PROGRAM PROGRESS FROM 2008-2011 TRANSPORTATION IMPROVEMENT PROGRAM

**FORT BEND COUNTY PROJECTS** 

COUNTY SPONSOR
CSJ NUMBER STREET
MPO ID FROM LIMIT
SPONSOR ID TO LIMIT
FISCAL YEAR LET DATE

Grouped by County and Sorted by Street, CSJ Number and MPOID

PROJECT DESCRIPTION

FORT BEND TXDOT HOUSTON DISTRICT
0912-34-117 MULLINS-REYNOLDS ST

AT BESSIES CREEK

FY2010 9/1/2009

Year of Expenditure (YOE) Project Cost Information:

 Fund Cat
 Federal
 State
 Local
 Total

 ARRA
 \$536,678
 -- -- \$536,678

 YOE Cost:
 \$536,678
 -- -- \$536,678

REPLACE BRIDGE AND APPROACHES

FORT BEND CITY OF MISSOURI CITY

OILFIELD RD

412 UNIVERSITY BLVD

TMP-P23 SH 6 FY2009 6/30/2009 CONSTRUCT 4-LANE CONCRETE DIVIDED W/ STORM SEWER, ESPLANADES, CURB & GUTTER, STREET LIGHTS &

LANDSCAPING (DEVELOPER DRIVEN)

Year of Expenditure (YOE) Project Cost Information:

Total	Local	State	Federal	Fund Cat
\$11,475,000	\$11,475,000			LOCAL
\$11,475,000	\$11,475,000			YOE Cost:

3' SHOULDER WIDENING WITH OVERLAY

FORT BEND COUNTY

0912-34-163 OLD F

OLD RICHMOND RD

14690 FM 1464

VOSS RD

FY2010 5/1/2010

Year of Expenditure (YOE) Project Cost Information:

Total	Local	State	Federal	Fund Cat
\$1,049,754			\$1,049,754	ARRA
\$1,049,754			\$1,049,754	YOE Cost:

FORT BEND TXDOT HOUSTON DISTRICT

0912-34-093 OLETA LN 7153 AT RED GULLY

FY2008 9/1/2007

REPLACE BRIDGE

Year of Expenditure (YOE) Project Cost Information:

_	YOE Cost:	\$357,760	\$89,440		\$447,200
_	6	\$357,760	\$89,440		\$447,200
_	Fund Cat	Federal	State	Local	Total

FORT BEND CITY OF MISSOURI CITY

PAMELA/PATRICIA LANES

CAROL LYNN DR DENARD DR

FY2008 9/1/2007

ROADWAY RECONSTRUCTION

Year of Expenditure (YOE) Project Cost Information:

_	Fund Cat	Federal	State	Local	Total
_	LOCAL			\$761,000	\$761,000
-	YOE Cost:			\$761,000	\$761,000

2011-2014 TRANSPORTATION IMPROVEMENT PROGRAM PROGRESS FROM 2008-2011 TRANSPORTATION IMPROVEMENT PROGRAM

COUNTY **SPONSOR CSJ NUMBER** STREET FROM LIMIT MPO ID SPONSOR ID TO LIMIT **FISCAL YEAR** LET DATE

**FORT BEND COUNTY PROJECTS** 

Grouped by County and Sorted by Street, CSJ Number and MPOID

PROJECT DESCRIPTION

TXDOT HOUSTON DISTRICT FORT BEND

0188-01-036 SH 36 14572 **US 90A** AVENUE M

4/1/2009

Year of Expenditure (YOE) Project Cost Information:

**Fund Cat** Federal State Local Total \$1,649,600 \$412,400 \$2,062,000 YOE Cost: \$1,649,600 \$412,400 \$2,062,000

REPLACE ASPHALT WITH CONCRETE

FORT BEND FORT BEND COUNTY

0188-01-035

FY2009

SH 36 FAIRGROUNDS PARK AND RIDE

@ US 59

9756 FTA TX-95-X012

FY2009 3/1/2009

CONSTRUCT FAIRGROUNDS PARK AND RIDE: PHASE 2 (250 SPACES) FINAL DESIGN AND CONSTRUCTION COST

**OVERRUNS** 

Year of Expenditure (YOE) Project Cost Information:

 Fund Cat	Federal	State	Local	Total
5	\$1,495,810		\$373,953	\$1,869,763
5307	\$767,816			\$767,816
 YOE Cost:	\$2,263,626		\$373,953	\$2,637,579

FORT BEND TXDOT HOUSTON DISTRICT

0912-34-124 SH 36, US90A & FM 1640 13240 VA

VA

FY2008 6/1/2008 **INSTALL PIPE LINER** 

Year of Expenditure (YOE) Project Cost Information:

_	Fund Cat	Federal	State	Local	Total
	11	\$832,000	\$208,000		\$1,040,000
	LOCAL CONT			\$1,001,773	\$1,001,773
_	YOE Cost:	\$832,000	\$208,000	\$1,001,773	\$2,041,773

FORT BEND CITY OF MISSOURI CITY

0192-01-085 SH<sub>6</sub>

AT GLENN LAKES BLVD

10790 TR0705

FY2009 10/1/2009 RECONFIGURE AND UPGRADE TRAFFIC SIGNAL SYSTEM AT INTERSECTION (RCTSS)

Year of Expenditure (YOE) Project Cost Information:

_	Fund Cat	Federal	State	Local	Total
_	ARRA	\$465,000			\$465,000
_	YOE Cost:	\$465,000			\$465,000

**FORT BEND** CITY OF MISSOURI CITY

AT FM 1092

0192-01-086 SH<sub>6</sub>

10791 TR0804

10/1/2009 FY2010

RECONFIGURE AND UPGRADE TRAFFIC SIGNAL SYSTEM AT INTERSECTION (RCTSS)

Year of Expenditure (YOE) Project Cost Information:

	Fund Cat	Federal	State	Local	Total
	ARRA	\$1,085,000			\$1,085,000
-	YOE Cost:	\$1,085,000			\$1,085,000

Houston-Galveston Area Council June 30, 2010

IMPLEMENT PHASE I ACCESS MANAGEMENT IMPROVEMENTS

PROVIDE WIRELESS COMMUNICATIONS NETWORK ON SH 6

## HOUSTON-GALVESTON MPO

2011-2014 TRANSPORTATION IMPROVEMENT PROGRAM PROGRESS FROM 2008-2011 TRANSPORTATION IMPROVEMENT PROGRAM

**FORT BEND COUNTY PROJECTS** 

COUNTY SPONSOR
CSJ NUMBER STREET
MPO ID FROM LIMIT
SPONSOR ID TO LIMIT
FISCAL YEAR LET DATE

Grouped by County and Sorted by Street, CSJ Number and MPOID

PROJECT DESCRIPTION

FORT BEND TXDOT HOUSTON DISTRICT

0912-00-341 SH 6 13602 VOSS RD

500 FT S OF TEAL BEND BLVD

FY2010 8/1/2010

Year of Expenditure (YOE) Project Cost Information:

 Fund Cat
 Federal
 State
 Local
 Total

 5
 \$3,200,000
 -- \$800,000
 \$4,000,000

 YOE Cost:
 \$3,200,000
 -- \$800,000
 \$4,000,000

IN SUGAR LAND AND MISSOURI CITY

FORT BEND CITY OF SUGAR LAND

0912-00-374 SH 6

10823

CITY OF SUGAR LAND

CITY OF MISSOURI CITY

FY2010 12/1/2009

Year of Expenditure (YOE) Project Cost Information:

 Fund Cat
 Federal
 State
 Local
 Total

 5
 \$857,569
 -- \$214,392
 \$1,071,961

 YOE Cost:
 \$857,569
 -- \$214,392
 \$1,071,961

ADD 5 TURN LANES

FORT BEND TXDOT HOUSTON DISTRICT

3510-04-029 SH 99 14516 AT US 90A

FY2009 11/1/2008

Year of Expenditure (YOE) Project Cost Information:

 Fund Cat
 Federal
 State
 Local
 Total

 5
 \$558,930
 \$139,732
 -- \$698,662

 YOE Cost:
 \$558,930
 \$139,732
 -- \$698,662

CONSTRUCT 2-LANE SOUTHBOUND FRONTAGE ROADS

FORT BEND FORT BEND COUNTY

3510-04-030 SH 99 13766 FM 1093

**BELLAIRE BLVD** 

FY2009 12/1/2008

Year of Expenditure (YOE) Project Cost Information:

 Fund Cat
 Federal
 State
 Local
 Total

 LOCAL
 -- -- \$2,000,000
 \$2,000,000

 YOE Cost:
 -- -- \$2,000,000
 \$2,000,000

RESTORATION OF SOUTHERN PACIFIC RR DEPOT

FORT BEND CITY OF RICHMOND

0912-34-097 SOUTHERN PACIFIC DEPOT

7063 IN RICHMOND

FY2008 1/1/2008

Year of Expenditure (YOE) Project Cost Information:

 Fund Cat
 Federal
 State
 Local
 Total

 9
 \$226,052
 -- \$56,513
 \$282,565

 YOE Cost:
 \$226,052
 -- \$56,513
 \$282,565

2011-2014 TRANSPORTATION IMPROVEMENT PROGRAM PROGRESS FROM 2008-2011 TRANSPORTATION IMPROVEMENT PROGRAM

COUNTY SPONSOR
CSJ NUMBER STREET
MPO ID FROM LIMIT
SPONSOR ID TO LIMIT
FISCAL YEAR LET DATE

FORT BEND COUNTY PROJECTS

Grouped by County and Sorted by Street, CSJ Number and MPOID

PROJECT DESCRIPTION

FORT BEND CITY OF ROSENBERG

SPACEK RD

13762 US 59 716 BRYAN RD FY2010 3/1/2010 RECONSTRUCT EXISTING 2-LANE RURAL ROADWAY TO 3-

LANE CURB & GUTTER WITH STORM SEWER

Year of Expenditure (YOE) Project Cost Information:

 Fund Cat
 Federal
 State
 Local
 Total

 LOCAL
 -- -- \$1,506,250
 \$1,506,250

 YOE Cost:
 -- -- \$1,506,250
 \$1,506,250

WIDEN TO 4-LANES CURB AND GUTTER

FORT BEND TXDOT HOUSTON DISTRICT

STAFFORD RD/STAFFORDSHIRE RD

10010 FORT BEND C/L

0912-34-126

5TH ST

FY2010 3/1/2010

Year of Expenditure (YOE) Project Cost Information:

 Fund Cat
 Federal
 State
 Local
 Total

 ARRA
 \$4,500,000
 -- -- \$4,500,000

 LOCAL CONT
 -- -- \$10,545,546
 \$10,545,546

 YOE Cost:
 \$4,500,000
 -- \$10,545,546
 \$15,045,546

FORT BEND CITY OF MISSOURI CITY

TURTLE CREEK DR AT MUSTANG BAYOU

10782 TR0604

FY2008 5/1/2008

RECONSTRUCTION OF BRIDGE AND APPROACHES

Year of Expenditure (YOE) Project Cost Information:

 Fund Cat
 Federal
 State
 Local
 Total

 LOCAL
 -- -- \$350,000
 \$350,000

 YOE Cost:
 -- -- \$350,000
 \$350,000

FORT BEND CITY OF MISSOURI CITY

TURTLE CREEK DR

10784 TEXAS PKWY

TR0604 MISSION VALLEY DR

FY2009 4/1/2009

REHAB PAVEMENT

Year of Expenditure (YOE) Project Cost Information:

 Fund Cat
 Federal
 State
 Local
 Total

 LOCAL
 -- -- \$2,157,000
 \$2,157,000

 YOE Cost:
 -- -- \$2,157,000
 \$2,157,000

FORT BEND TXDOT HOUSTON DISTRICT

0089-09-068 US 59 S 7043 AT FM 360

FY2010 5/1/2010

CONSTRUCT GRADE SEPARATION

Year of Expenditure (YOE) Project Cost Information:

 Fund Cat
 Federal
 State
 Local
 Total

 5
 \$10,848,621
 \$2,712,155
 -- \$13,560,776

 YOE Cost:
 \$10,848,621
 \$2,712,155
 -- \$13,560,776

Houston-Galveston Area Council June 30, 2010

13910

REPLACE 2 BRIDGES (TURKEY CREEK NBI#12080008909047) &

LANDSCAPE DEVELOPMENT IN THE CITIES OF KENDLETON

# HOUSTON-GALVESTON MPO

2011-2014 TRANSPORTATION IMPROVEMENT PROGRAM PROGRESS FROM 2008-2011 TRANSPORTATION IMPROVEMENT PROGRAM

**FORT BEND COUNTY PROJECTS** 

COUNTY S
CSJ NUMBER S
MPO ID F
SPONSOR ID T
FISCAL YEAR L

SPONSOR STREET FROM LIMIT TO LIMIT LET DATE

Grouped by County and Sorted by Street, CSJ Number and MPOID

PROJECT DESCRIPTION

FORT BEND TXDOT HOUSTON DISTRICT

0089-09-072 US 59 S

SB AT SNAKE CREEK & TURKEY CREEK

FY2010 9/1/2009

Year of Expenditure (YOE) Project Cost Information:

Total	Local	State	Federal	Fund Cat
\$2,055,040		\$411,008	\$1,644,032	6
\$237,192	\$237,192			LOCAL CONT
\$2,292,232	\$237,192	\$411,008	\$1,644,032	YOE Cost:

(SNAKE CREEK NBI#12080008909048)

FORT BEND TXDOT HOUSTON DISTRICT

0912-34-148 US 59 S

14622 CITY OF KENDELTON

CITY OF BEASLEY

FY2010 9/1/2009

Year of Expenditure (YOE) Project Cost Information:

AND BEASLEY

Total	Local	State	Federal	Fund Cat
\$250,000		_	\$250,000	ARRA
\$62,500		\$62,500		10
\$312 500		\$62 500	\$250,000	YOE Cost:

BASE REPAIR AND OVERLAY

FORT BEND TXDOT HOUSTON DISTRICT

0027-06-055

14563

WHADTON

WHARTON COUNTY LINE

SP 10

**US 90A** 

FY2009 4/1/2009

Year of Expenditure (YOE) Project Cost Information:

Total	Local	State	Federal	Fund Cat
\$2,500,000		\$2,500,000		1
\$2,500,000		\$2,500,000		YOE Cost:

ADD LEFT TURN LANE AND IMPROVE TURN RADIUS

FORT BEND TXDOT HOUSTON DISTRICT

0027-07-038 US 90A 13014 AT FM 762

FY2009 1/1/2009

Year of Expenditure (YOE) Project Cost Information:

Total	Local	State	Federal	Fund Cat	_
\$416,000		\$416,000		1	_
\$416,000		\$416,000		YOE Cost:	-

FORT BEND CITY OF MISSOURI CITY

**VARIOUS** 

6078 VA

VA

FY2008 9/1/2007

MISSOURI CITY BIKE/PEDESTRIAN PROJECTS

Year of Expenditure (YOE) Project Cost Information:

 Fund Cat	Federal	State	Local	Total
 LOCAL			\$7,285,000	\$7,285,000
YOE Cost:			\$7,285,000	\$7,285,000

June 30, 2010

# 2011-2014 TRANSPORTATION IMPROVEMENT PROGRAM PROGRESS FROM 2008-2011 TRANSPORTATION IMPROVEMENT PROGRAM

CSJ NUMBER STREET
MPO ID FROM LIMIT
SPONSOR ID TO LIMIT
FISCAL YEAR LET DATE

COUNTY

FORT BEND COUNTY PROJECTS

Grouped by County and Sorted by Street, CSJ Number and MPOID

PROJECT DESCRIPTION

FORT BEND CITY OF MISSOURI CITY

**SPONSOR** 

0912-34-150 VARIOUS LOCATIONS IN MISSOURI CITY

10775 VA TR9807 VA FY2010 3/1/2010 INTELLIGENT TRANSPORTATION SYSTEM: UPGRADE ALL TRAFFIC SIGNALS TO PROVIDE REGIONALIZED TRAFFIC FLOW; CONSTRUCT TRAFFIC MANAGEMENT CENTER

Year of Expenditure (YOE) Project Cost Information:

 Fund Cat
 Federal
 State
 Local
 Total

 ARRA
 \$3,450,000
 -- -- \$3,450,000

 YOE Cost:
 \$3,450,000
 -- -- \$3,450,000

FORT BEND FORT BEND COUNTY

WESTPARK TOLLWAY P&R

12960 VA E2007-BUSP--95 VA FY2009 10/1/2008 FORT BEND COUNTY WESTPARK P&R AND SIENNA PKWY

AND US 90A P&R PRELIMINARY ENGINEERING (FY 2008)

Year of Expenditure (YOE) Project Cost Information:

Fund Cat	Federal	State	Local	Total
5309	\$495,000		\$123,750	\$618,750
YOE Cost:	\$495,000		\$123,750	\$618,750

2011-2014 TRANSPORTATION IMPROVEMENT PROGRAM PROGRESS FROM 2008-2011 TRANSPORTATION IMPROVEMENT PROGRAM

**GALVESTON COUNTY PROJECTS SPONSOR** 

COUNTY **CSJ NUMBER** STREET FROM LIMIT MPO ID SPONSOR ID TO LIMIT

Grouped by County and Sorted by Street, CSJ Number and MPOID PROJECT DESCRIPTION

RESURFACE ROAD

RESURFACE ROAD

**FISCAL YEAR** LET DATE

GALVESTON CITY OF GALVESTON

0912-73-171 **21ST ST** 

14680 HARBORSIDE DR

**BROADWAY ST** 

FY2010 3/1/2010

Year of Expenditure (YOE) Project Cost Information:

**Fund Cat** Federal State Local Total **ARRA** \$271,120 \$271,120 YOE Cost: \$271,120 \$271,120

GALVESTON CITY OF GALVESTON

0912-73-170

23RD ST

14679 HARBORSIDE DR

**BROADWAY** 

FY2010 3/1/2010

Year of Expenditure (YOE) Project Cost Information:

Fund Cat Federal State Local Total **ARRA** \$271,120 \$271,120 YOE Cost: \$271,120 \$271,120

REPLACE BRIDGE AND APPROACHES

**GALVESTON** TXDOT HOUSTON DISTRICT

0912-73-113

BIRCH ST

AT CLEAR LAKE SHORE CANAL 11337

FY2011 2/1/2011

Year of Expenditure (YOE) Project Cost Information:

Fund Cat Total Federal State Local \$381,056 \$95,264 \$476,320 \$381,056 \$95,264 \$476,320 YOE Cost:

LANDSCAPING BEAUTIFICATION

**GALVESTON** CITY OF GALVESTON

0912-73-083 **BROADWAY** 7065 59TH ST 6TH ST

FY2008 12/1/2007

Year of Expenditure (YOE) Project Cost Information:

**Fund Cat** State Total Federal Local 9 \$900.354 \$225.088 \$1.125.442 YOE Cost: \$900.354 \$225.088 \$1.125.442

GALVESTON ISLAND TRANSIT

CITY OF GALVESTON

VA VA

FY2008 10/1/2007 PLANNING EXPENDITURES FOR PUBLIC TRANSPORTATION

FOR CITY OF GALVESTON (FY 2008)

Year of Expenditure (YOE) Project Cost Information:

**Fund Cat** Federal State Local Total 5307 \$302,000 \$75,500 \$377,500 \$302,000 \$75,500 \$377,500 YOE Cost:

# 2011-2014 TRANSPORTATION IMPROVEMENT PROGRAM PROGRESS FROM 2008-2011 TRANSPORTATION IMPROVEMENT PROGRAM

**GALVESTON COUNTY PROJECTS SPONSOR** COUNTY **CSJ NUMBER** STREET Grouped by County and Sorted by Street, CSJ Number and MPOID FROM LIMIT MPO ID PROJECT DESCRIPTION SPONSOR ID TO LIMIT **FISCAL YEAR** LET DATE OPERATING EXPENDITURES FOR PUBLIC TRANSPORTATION GALVESTON ISLAND TRANSIT FOR CITY OF GALVESTON (FY 2008) CITY OF GALVESTON 12975 VA VA FY2008 10/1/2007 Year of Expenditure (YOE) Project Cost Information: Fund Cat Federal State Local Total 5307 \$541,472 \$355,329 \$607,386 \$1,504,187 YOE Cost: \$541,472 \$355,329 \$607,386 \$1,504,187 GALVESTON ISLAND TRANSIT OPERATING EXPENDITURES FOR PUBLIC TRANSPORTATION FOR CITY OF GALVESTON METRO TRANSFER (FY 2008) CITY OF GALVESTON 13026 VA VA FY2008 10/1/2007 Year of Expenditure (YOE) Project Cost Information: Fund Cat Federal State Local Total 5307 \$626,914 \$156,729 \$783,643 YOE Cost: \$626,914 \$156,729 \$783,643 **GALVESTON** ISLAND TRANSIT CAPITAL EXPENDITURES FOR PUBLIC TRANSPORTATION FOR CITY OF GALVESTON (FY 2008) CITY OF GALVESTON 14291 VA VA 9/1/2007 FY2008 Year of Expenditure (YOE) Project Cost Information: Fund Cat Total Federal State Local 5307 \$1,651,291 \$162,823 \$1,814,114 YOE Cost: \$1,651,291 \$162,823 \$1,814,114 **GALVESTON** ISLAND TRANSIT CAPITAL EXPENDITURES FOR PUBLIC TRANSPORTATION FOR CITY OF GALVESTON (FY 2009) CITY OF GALVESTON 14292 VA VA FY2009 9/1/2008 Year of Expenditure (YOE) Project Cost Information: **Fund Cat** State Total Federal Local 5307 \$630.489 \$157.622 \$788.111 YOE Cost: \$630.489 \$157.622 \$788.111 GALVESTON OPERATING EXPENDITURES FOR PUBLIC TRANSPORTATION ISLAND TRANSIT FOR CITY OF GALVESTON (FY 2009) CITY OF GALVESTON 14295 VA VA FY2009 9/1/2008 Year of Expenditure (YOE) Project Cost Information:

Houston-Galveston Area Council June 30, 2010

Federal

\$629,248

\$629,248

State

\$399,691

\$399,691

Local

\$229,557

\$229,557

Total

\$1,258,496

\$1,258,496

Fund Cat

YOE Cost:

COUNTY

**FISCAL YEAR** 

## **HOUSTON-GALVESTON MPO**

2011-2014 TRANSPORTATION IMPROVEMENT PROGRAM PROGRESS FROM 2008-2011 TRANSPORTATION IMPROVEMENT PROGRAM

**CSJ NUMBER** STREET FROM LIMIT MPO ID SPONSOR ID TO LIMIT

**GALVESTON COUNTY PROJECTS** 

Grouped by County and Sorted by Street, CSJ Number and MPOID

PROJECT DESCRIPTION

GALVESTON ISLAND TRANSIT

**SPONSOR** 

LET DATE

CITY OF GALVESTON

PLANNING EXPENDITURES FOR PUBLIC TRANSPORTATION

FOR CITY OF GALVESTON (FY 2009)

14299 VA VA

FY2009 9/1/2008

Year of Expenditure (YOE) Project Cost Information:

Fund Cat Federal State Local Total 5307 \$352,000 \$88,000 \$440,000 YOE Cost: \$352,000 \$88,000 \$440,000

GALVESTON CITY OF GALVESTON

CITY OF GALVESTON

CITY OF GALVESTON SMALL URBAN JOB ACCESS REVERSE COMMUTE (JARC) PROGRAM THREE YEAR OPERATING

**GRANT** 

14547 VA VA FY2008 8/1/2008

Year of Expenditure (YOE) Project Cost Information:

Fund Cat Federal State Local Total 5317 \$608,837 \$608,837 \$1,217,674 YOE Cost: \$608,837 \$608,837 \$1,217,674

**GALVESTON** ISLAND TRANSIT

CITY OF GALVESTON

ISLAND TRANSIT 2 TYPE-3 VEHICLE FOR ELDERLY AND

**DISABLED PROGRAM** 

14639 VA VA

8/1/2009 FY2009

Year of Expenditure (YOE) Project Cost Information:

Fund Cat Total Federal State Local 5310 \$122,000 \$122,000 YOE Cost: \$122,000 \$122,000

**GALVESTON** ISLAND TRANSIT

CITY OF GALVESTON

CITY OF GALVESTON NEW FREEDOM PROGRAM CURB CUTS TO ENABLE BETTER ACCESS FOR DISABLED CITIZENS

14657 VA VA

FY2010 10/1/2009

Year of Expenditure (YOE) Project Cost Information:

**Fund Cat** State Total Federal Local 5317 \$1.253.000 \$1.253.000 YOE Cost: \$1.253.000 \$1.253.000

TXDOT HOUSTON DISTRICT **GALVESTON** 0912-73-118 **DICKINSON PROPERTY** 

AT THE PARKS & WILDLIFE CENTER

ENLARGE PAVED PARKING AREA AROUND BUILDINGS. BUILD VEHICLE RAMP FROM WAREHOUSE, REPAIR EXISTING

PARKING AREA

FY2009 2/1/2009

Year of Expenditure (YOE) Project Cost Information:

Fund Cat	Federal	State	Local	Total
1		\$100,000		\$100,000
10		\$190,744		\$190,744
 YOE Cost:		\$290,744		\$290,744

2011-2014 TRANSPORTATION IMPROVEMENT PROGRAM PROGRESS FROM 2008-2011 TRANSPORTATION IMPROVEMENT PROGRAM

**SPONSOR** COUNTY **CSJ NUMBER** STREET FROM LIMIT MPO ID SPONSOR ID TO LIMIT **FISCAL YEAR** LET DATE

**GALVESTON COUNTY PROJECTS** 

Grouped by County and Sorted by Street, CSJ Number and MPOID

PROJECT DESCRIPTION

GALVESTON TXDOT HOUSTON DISTRICT

10/1/2007

0976-05-023 FM 1266 14165 DEATS RD 27TH ST

FY2008

6074

14092

FY2009

PLACE CONCRETE RIPRAP ON STEEP NON-MAINTAINABLE

**DITCH SLOPES** 

Year of Expenditure (YOE) Project Cost Information:

Fund Cat Federal State Local Total \$445,120 \$111,280 \$556,400 YOE Cost: \$445,120 \$111,280 \$556,400

CONSTRUCT GRADE SEPARATION

GALVESTON TXDOT HOUSTON DISTRICT

1607-01-029 FM 1764

AT WILLOW ST EXT

FY2010 10/1/2009

Year of Expenditure (YOE) Project Cost Information:

Fund Cat Federal State Local Total **ARRA** \$16,890,000 \$16,890,000 YOE Cost: \$16,890,000 \$16,890,000

**GALVESTON** TXDOT HOUSTON DISTRICT

9/1/2008

1911-01-019 FM 2004 FY 2006 RAILROAD GRADE CROSSING REPLANKING

PROGRAM (BNSF DOT# 022 627X)

Year of Expenditure (YOE) Project Cost Information:

Fund Cat Total Federal State Local 10 \$47,885 \$11,971 \$59,856 \$59,856 YOE Cost: \$47,885 \$11,971

**GALVESTON** TXDOT HOUSTON DISTRICT

0051-09-023 FM 3005

13883 1.64 MI E OF SALT CEDAR DR

WEST END OF SEAWALL

AT BNSF RAILROAD IN HITCHCOCK

FY2010 9/1/2009 RAISE ROADWAY, BASE REPAIRS

Year of Expenditure (YOE) Project Cost Information:

**Fund Cat** State Total Federal Local **ARRA** \$3.227.313 \$3,227,313 YOE Cost: \$3.227.313 \$3.227.313

REPLACE BRIDGE AND APPROACHES

**GALVESTON** TXDOT HOUSTON DISTRICT

0978-02-058 FM 517

11341

AT FACTORY BAYOU

FY2008 7/1/2008

Year of Expenditure (YOE) Project Cost Information:

**Fund Cat** Federal State Local Total \$133,952 \$33,488 \$167,440 \$133,952 \$33,488 \$167,440 YOE Cost:

# HOUSTON-GALVESTON MPO 2011-2014 TRANSPORTATION IMPROVEMENT PROGRAM

PROGRESS FROM 2008-2011 TRANSPORTATION IMPROVEMENT PROGRAM

COUNTY SPONSOR
CSJ NUMBER STREET
MPO ID FROM LIMIT
SPONSOR ID TO LIMIT
FISCAL YEAR LET DATE

GALVESTON COUNTY PROJECTS

Grouped by County and Sorted by Street, CSJ Number and MPOID

PROJECT DESCRIPTION

3 DETENTION PONDS

GALVESTON TXDOT HOUSTON DISTRICT

0912-73-115 FM 518, FM 2094, SH 146

13428 VA VA

FY2010 9/1/2009

Year of Expenditure (YOE) Project Cost Information:

Fund Cat	Federal	State	Local	Total
2	\$344,932	\$86,233		\$431,165
YOE Cost:	\$344,932	\$86,233		\$431,165

GALVESTON TXDOT HOUSTON DISTRICT

3/1/2010

0978-01-024 FM 646 515 FM 517 FM 1764

FY2010

FY2009

WIDEN FROM 2-LANES TO 4-LANE DIVIDED (PTF)

Year of Expenditure (YOE) Project Cost Information:

Fund Cat	Federal	State	Local	Total
11	\$3,600,000	\$900,000		\$4,500,000
LOCAL CONT			\$20,000,000	\$20,000,000
YOE Cost:	\$3,600,000	\$900,000	\$20,000,000	\$24,500,000

GALVESTON TXDOT HOUSTON DISTRICT

9/1/2008

3049-01-013 FM 646 9708 IH 45 FM 517 WIDENING FROM 2 LANES TO 4-LANE DIVIDED (PTF)

Year of Expenditure (YOE) Project Cost Information:

 Fund Cat	Federal	State	Local	Total
 10			\$15,859,795	\$15,859,795
YOE Cost:			\$15,859,795	\$15,859,795

GALVESTON TXDOT HOUSTON DISTRICT

0912-73-131 GALVESTON COUNTY

14162 VA VA

FY2010 10/1/2009

COUNTYWIDE FULL DEPTH CONCRETE REPAIR

Year of Expenditure (YOE) Project Cost Information:

C----

F..... d C-4

Total	Local	State	Federal	Fund Cat
\$464,420			\$464,420	ARRA
\$464,420			\$464,420	YOE Cost:

GALVESTON TXDOT HOUSTON DISTRICT

0912-73-133 GALVESTON COUNTY

14164 VA VA FY2010 2/1/2010 COUNTYWIDE ASPHALT PAVEMENT REPAIR

Year of Expenditure (YOE) Project Cost Information:

_	Fund Cat	Federal	State	Local	Total
_	1	\$287,040	\$71,760		\$358,800
_	YOE Cost:	\$287,040	\$71,760		\$358,800

T-4-1

2011-2014 TRANSPORTATION IMPROVEMENT PROGRAM PROGRESS FROM 2008-2011 TRANSPORTATION IMPROVEMENT PROGRAM

CSJ NUMBER STREET
MPO ID FROM LIMIT
SPONSOR ID TO LIMIT
FISCAL YEAR LET DATE

COUNTY

GALVESTON COUNTY PROJECTS

Grouped by County and Sorted by Street, CSJ Number and MPOID

PROJECT DESCRIPTION

GALVESTON ISLAND TRANSIT

**SPONSOR** 

GALVESTON REGIONAL MAINTENANCE FACILITY

14603 VA VA

FY2009 2/8/2010

Year of Expenditure (YOE) Project Cost Information:

 Fund Cat
 Federal
 State
 Local
 Total

 5307
 \$875,182
 -- -- \$875,182

 YOE Cost:
 \$875,182
 -- -- \$875,182

**GALVESTON RAIL TROLLEY EXTENSION** 

REGIONAL MAINTENANCE FACILITY IMPROVEMENT PROGRAM

GALVESTON ISLAND TRANSIT

0912-73-140 GALVESTON TROLLEY RAIL

SEAWALL BLVD

13537 BROADWAY BLVD

FY2009 3/1/2009

Year of Expenditure (YOE) Project Cost Information:

 Fund Cat
 Federal
 State
 Local
 Total

 10
 \$742,500
 -- -- \$742,500

 YOE Cost:
 \$742,500
 -- -- \$742,500

BASE REPAIRS, MILLING & 1.5" ASPHALT OVERLAY

GALVESTON TXDOT HOUSTON DISTRICT

0389-11-057 LP 197 14575 FM 1765 FM 519

FY2009 4/1/2009

Year of Expenditure (YOE) Project Cost Information:

 Fund Cat
 Federal
 State
 Local
 Total

 1
 -- \$951,000
 -- \$951,000

 YOE Cost:
 -- \$951,000
 -- \$951,000

GALVESTON TXDOT HOUSTON DISTRICT

0912-73-114 MCKAY RD

14006

AT DRAINAGE DITCH

FY2009 4/1/2009

Year of Expenditure (YOE) Project Cost Information:

REPLACE BRIDGE

 Fund Cat
 Federal
 State
 Local
 Total

 6
 \$191,360
 \$23,920
 \$23,920
 \$239,200

 YOE Cost:
 \$191,360
 \$23,920
 \$23,920
 \$239,200

REPLACE BRIDGE AND APPROACHES

GALVESTON TXDOT HOUSTON DISTRICT

0912-73-080 OLEANDER DR 7171 AT DRAINAGE DITCH

FY2009 9/1/2008

Year of Expenditure (YOE) Project Cost Information:

 Fund Cat
 Federal
 State
 Local
 Total

 6
 \$263,045
 \$32,880
 \$32,880
 \$328,806

 YOE Cost:
 \$263,045
 \$32,880
 \$32,880
 \$328,806

**FISCAL YEAR** 

# HOUSTON-GALVESTON MPO

2011-2014 TRANSPORTATION IMPROVEMENT PROGRAM PROGRESS FROM 2008-2011 TRANSPORTATION IMPROVEMENT PROGRAM

COUNTY SPONSOR
CSJ NUMBER STREET
MPO ID FROM LIMIT
SPONSOR ID TO LIMIT

GALVESTON COUNTY PROJECTS

Grouped by County and Sorted by Street, CSJ Number and MPOID

**IRRIGATION** 

PROJECT DESCRIPTION

GALVESTON CITY OF GALVESTON

LET DATE

0912-73-082 PORT OF GALVESTON RAILROAD

7064 20TH ST 22ND ST

FY2008 10/1/2007

Year of Expenditure (YOE) Project Cost Information:

 Fund Cat
 Federal
 State
 Local
 Total

 9
 \$179,023
 -- \$44,756
 \$223,779

 YOE Cost:
 \$179,023
 -- \$44,756
 \$223,779

PEDESTRIAN BARRIER FENCING, LANDSCAPE AND

GALVESTON TXDOT HOUSTON DISTRICT REHABILITATE BRIDGE

0912-73-117 SEAWOLF PKWY

14007 AT PELICAN ISLAND CHNL

FY2011 11/1/2010

Year of Expenditure (YOE) Project Cost Information:

 Fund Cat
 Federal
 State
 Local
 Total

 6
 \$4,110,080
 \$1,027,520
 -- \$5,137,600

 YOE Cost:
 \$4,110,080
 \$1,027,520
 -- \$5,137,600

CONSTRUCT SOUTHBOUND GRADE SEPARATION

GALVESTON TXDOT HOUSTON DISTRICT

0389-06-098 SH 146 14754 N OF LP 197 S OF LP 197

FY2010 8/1/2010

Year of Expenditure (YOE) Project Cost Information:

Total	Local	State	Federal	Fund Cat
\$6,886,161		\$1,377,232	\$5,508,929	7
\$1,173,067		\$234,613	\$938,454	11
\$8,059,228		\$1,611,845	\$6,447,383	YOE Cost:

GALVESTON CITY OF GALVESTON
0912-73-136 SH 275 (PORT INDUSTRIAL BLVD)
11022 AT 25TH ST IN GALVESTON

DOWNTOWN/STRAND INTERMODAL TRANSIT TERMINAL; PROPERTY ACQUISTION & CONSTRUCTION, INCLUDING INTERCEPT PARKING GARAGE FOR LOCAL AND INTERCITY BUS, FIXED ROUTE TROLLEY, CRUISE SHIP AND PASSENGER TRAINS

FY2008 9/1/2007

Year of Expenditure (YOE) Project Cost Information:

_	Fund Cat	Federal	State	Local	Total
_	5	\$3,600,000		\$900,000	\$4,500,000
	10	\$960,000		\$240,000	\$1,200,000
_	YOE Cost:	\$4,560,000		\$1,140,000	\$5,700,000

REMOVE AND REPLACE EXISTING RETAINING WALL

GALVESTON TXDOT HOUSTON DISTRICT

0051-03-097 SH 3

14124 AT CLEAR CREEK BRIDGE

FY2010 9/1/2009

Year of Expenditure (YOE) Project Cost Information:

	Fund Cat	Federal	State	Local	Total
_	1	\$1,521,728	\$380,432		\$1,902,160
	YOE Cost:	\$1,521,728	\$380,432		\$1,902,160

June 30, 2010

#### **HOUSTON-GALVESTON MPO**

#### 2011-2014 TRANSPORTATION IMPROVEMENT PROGRAM PROGRESS FROM 2008-2011 TRANSPORTATION IMPROVEMENT PROGRAM

**SPONSOR** COUNTY **CSJ NUMBER** STREET FROM LIMIT MPO ID SPONSOR ID TO LIMIT **FISCAL YEAR** LET DATE

**GALVESTON COUNTY PROJECTS** 

Grouped by County and Sorted by Street, CSJ Number and MPOID

PROJECT DESCRIPTION

TXDOT HOUSTON DISTRICT **GALVESTON** 

0367-02-073 SH 87 10860 SH 124

2 MI W OF SH 124

FY2009 4/1/2009 RAISE, REHABILITATE AND OVERLAY (TO 5 YR. STORM

**ELEVATION)** 

Year of Expenditure (YOE) Project Cost Information:

Fund Cat	Federal	State	Local	Total
1	\$9,988,792	\$2,497,198		\$12,485,990
LOCAL CONT			\$7,471,646	\$7,471,646
YOE Cost:	\$9,988,792	\$2,497,198	\$7,471,646	\$19,957,636

**GALVESTON** TXDOT HOUSTON DISTRICT

0367-02-076 SH 87 15200 7.5 MI W OF SH 124

2 MI W OF SH 124

FY2010 8/1/2010 RAISE ROAD AND ASPHALT CONCRETE PAVEMENT OVERLAY

REHAB, OVERLAY AND CLEAN DITCHES (TO 5 YR. STORM

Year of Expenditure (YOE) Project Cost Information:

Total	Local	State	Federal	Fund Cat
\$4,265,070		\$853,014	\$3,412,056	7
\$4,265,070		\$853,014	\$3,412,056	YOE Cost:

GALVESTON TXDOT HOUSTON DISTRICT

0367-03-035 SH 87

FY2009

10855 CRYSTAL BEACH

**GILCHRIST** 4/1/2009

Year of Expenditure (YOE) Project Cost Information:

**ELEVATION)** 

Fund Cat	Federal	State	Local	Total
1	\$1,697,333	\$424,333		\$2,121,666
LOCAL CONT			\$1,298,255	\$1,298,255
YOE Cost:	\$1,697,333	\$424,333	\$1,298,255	\$3,419,921

GALVESTON TXDOT HOUSTON DISTRICT

0367-04-073 SH 87

10857 **BOLIVAR FERRY LANDING** 

CRYSTAL BEACH

FY2009 4/1/2009 RAISE, REHABILITATE AND OVERLAY

Year of Expenditure (YOE) Project Cost Information:

 Fund Cat	Federal	State	Local	Total
 1	\$1,697,333	\$424,333		\$2,121,666
 YOE Cost:	\$1,697,333	\$424,333		\$2,121,666

**GALVESTON** TXDOT HOUSTON DISTRICT

0912-00-242 SH 99 10926 SH 35 IH 45 S

FY2008

6/1/2008

CORRIDOR STUDY, PE AND ENV ANALYSIS

Year of Expenditure (YOE) Project Cost Information:

	Fund Cat	Federal	State	Local	Total
_	11		\$5,410,152	\$2,938,848	\$8,349,000
	YOE Cost:		\$5,410,152	\$2,938,848	\$8,349,000

Houston-Galveston Area Council June 30, 2010

2011-2014 TRANSPORTATION IMPROVEMENT PROGRAM PROGRESS FROM 2008-2011 TRANSPORTATION IMPROVEMENT PROGRAM

**GALVESTON COUNTY PROJECTS SPONSOR** 

COUNTY **CSJ NUMBER** STREET FROM LIMIT MPO ID SPONSOR ID TO LIMIT **FISCAL YEAR** LET DATE

Grouped by County and Sorted by Street, CSJ Number and MPOID PROJECT DESCRIPTION

**GULF COAST CENTER** GALVESTON

**TEXAS CITY** 

14634 VA VA

FY2009 7/1/2009

Year of Expenditure (YOE) Project Cost Information:

Fund Cat Federal State Local Total 5307 \$228,144 \$228,144 YOE Cost: \$228,144 \$228,144

GALVESTON **GULF COAST CENTER** 

TEXAS CITY/LA MARQUE

VA

VA

11609

12937

FY2008

12970

12971

FY2008 10/1/2007 TEXAS CITY/LA MARQUE & LEAGUE CITY OPERATING

TEXAS CITY PEDESTRIAN TRANSIT ACCESS IMPROVEMENTS

**EXPENDITURES** 

Year of Expenditure (YOE) Project Cost Information:

Fund Cat Federal State Local Total 5307 \$731,708 \$263,609 \$742,397 \$1,737,714 YOE Cost: \$731,708 \$263,609 \$742,397 \$1,737,714

**GALVESTON GULF COAST CENTER** 

TEXAS CITY/LA MARQUE

VA VA

10/1/2007

CAPTIAL EXPENDITURES FOR CAPITAL COST OF

CONTRACTING IN TEXAS CITY/LA MARQUE (FY 2008)

Year of Expenditure (YOE) Project Cost Information:

Total Fund Cat Federal State Local 5307 \$251,840 \$9,000 \$53,960 \$314,800 YOE Cost: \$251,840 \$9,000 \$53,960 \$314,800

**GALVESTON GULF COAST CENTER** 

TEXAS CITY/LA MARQUE

VA VA

FY2008 10/1/2007 PLANNING EXPENDITURES FOR PUBLIC TRANSPORTATION IN

TEXAS CITY/LA MARQUE (FY 2008)

Year of Expenditure (YOE) Project Cost Information:

**Fund Cat** Total Federal State Local 5307 \$281.120 \$37.625 \$32.655 \$351.400 YOE Cost: \$281.120 \$37.625 \$32.655 \$351.400

**GALVESTON GULF COAST CENTER** 

VA

TEXAS CITY/LA MARQUE VA

OPERATING EXPENDITURES FOR PUBLIC TRANSPORTATION

IN TEXAS CITY/LA MARQUE (FY 2009)

FY2009 10/1/2008 Year of Expenditure (YOE) Project Cost Information:

> Fund Cat Federal State Local Total 5307 \$1,036,979 \$252,471 \$784,508 \$2,073,958 \$1,036,979 \$252,471 \$784,508 \$2,073,958 YOE Cost:

June 30, 2010

#### 2011-2014 TRANSPORTATION IMPROVEMENT PROGRAM PROGRESS FROM 2008-2011 TRANSPORTATION IMPROVEMENT PROGRAM

COUNTY **SPONSOR CSJ NUMBER** STREET FROM LIMIT MPO ID SPONSOR ID TO LIMIT **FISCAL YEAR** LET DATE

**GALVESTON COUNTY PROJECTS** 

Grouped by County and Sorted by Street, CSJ Number and MPOID

PROJECT DESCRIPTION

**GALVESTON GULF COAST CENTER** 

TEXAS CITY/LA MARQUE

CAPITAL EXPENDITURES FOR CAPITAL COST OF CONTRACTING IN TEXAS CITY/LA MARQUE (FY 2009)

14460 VA VA

FY2009 9/1/2008

Year of Expenditure (YOE) Project Cost Information:

Fund Cat	Federal	State	Local	Total
5307	\$75,000	\$6,140	\$12,610	\$93,750
YOE Cost:	\$75,000	\$6,140	\$12,610	\$93,750

GALVESTON **GULF COAST CENTER** 

TEXAS CITY/LA MARQUE

PLANNING EXPENDITURES FOR PUBLIC TRANSPORTATION IN

TEXAS CITY/LA MARQUE (FY 2009)

14461 VA VA

FY2009 9/1/2008

Year of Expenditure (YOE) Project Cost Information:

Fund Cat	Federal	State	Local	Total
5307	\$100,000	\$20,600	\$4,400	\$125,000
YOE Cost:	\$100,000	\$20,600	\$4,400	\$125,000

**GALVESTON GULF COAST CENTER**  CONSTRUCT PARK&RIDE (525 SPACES)

UTMB VICTORY LAKES - LEAGUE CITY PARK & RIDE SH 96 AT IH 45

7/1/2009 FY2009

2918

Year of Expenditure (YOE) Project Cost Information:

l	Total	Local	State	Federal	Fund Cat
	\$2,396,532			\$2,396,532	5307
	\$2,396,532			\$2,396,532	YOE Cost:

**GALVESTON GULF COAST CENTER** 

0912-00-347 VA 4090 **VARIOUS**  PARK & RIDE SERVICES TO HOUSTON: OPERATING COSTS

FOR YR 1

FY2007 9/1/2007

Year of Expenditure (YOE) Project Cost Information:

_	Fund Cat	Federal	State	Local	Total
_	5	\$320,000		\$80,000	\$400,000
_	YOE Cost:	\$320,000		\$80,000	\$400,000

TXDOT HOUSTON DISTRICT **GALVESTON** 

VA

0912-73-127 **VARIOUS** 14161 VA

COUNTY WIDE FULL DEPTH CONCRETE REPAIR AND SPALL

**REPAIR** 

FY2008 10/1/2007

Year of Expenditure (YOE) Project Cost Information:

Fund Cat	Federal	State	Local	Total
1	\$569,920	\$142,480		\$712,400
YOE Cost:	\$569,920	\$142,480		\$712,400

2011-2014 TRANSPORTATION IMPROVEMENT PROGRAM PROGRESS FROM 2008-2011 TRANSPORTATION IMPROVEMENT PROGRAM

**HARRIS COUNTY PROJECTS SPONSOR** 

COUNTY **CSJ NUMBER** STREET MPO ID FROM LIMIT SPONSOR ID TO LIMIT **FISCAL YEAR** LET DATE

Grouped by County and Sorted by Street, CSJ Number and MPOID

PROJECT DESCRIPTION

MILL AND OVERLAY

**HARRIS** CITY OF HOUSTON

11TH ST

10055 HEIGHTS BLVD N-000745 STUDEWOOD ST FY2010 1/1/2010

ENGR & ROW ACQ OF EXISTING DIVIDED RDWY W/

CONCRETE PAVING, CURBS, SIDEWALKS, STREET LIGHTING

& UNDERGROUND UTILITIES

Year of Expenditure (YOE) Project Cost Information:

Fund Cat Federal State Local Total LOCAL \$475,000 \$475,000 YOE Cost: \$475,000 \$475,000

HARRIS CITY OF HOUSTON

0912-70-028

ALDINE WESTFIELD RD

14676 BW 8

LITTLE YORK RD

FY2010 5/1/2010

Year of Expenditure (YOE) Project Cost Information:

Total	Local	State	Federal	Fund Cat
\$940,000			\$940,000	ARRA
\$25,810	\$25,810			LOCAL CONT
\$965,810	\$25,810		\$940,000	YOE Cost:

HARRIS CITY OF HOUSTON 0912-71-705 ALLEN'S LANDING

7110 AT N. MAIN & COMMERCE STREETS

FY2009 8/1/2009 LANDSCAPE & SCENIC BEAUTIFICATION OF HISTORIC TRANSPORTATION HUB

Year of Expenditure (YOE) Project Cost Information:

Fund Cat	Federal	State	Local	Total
ARRA	\$1,000,052			\$1,000,052
9	\$222,228			\$222,228
LOCAL CONT			\$404,446	\$404,446
YOE Cost:	\$1,222,280		\$404,446	\$1,626,726

HARRIS CITY OF HOUSTON 0912-70-023 ANTOINE DR

14669

US 290

IH 10 W

FY2010 5/1/2010 16 POINT REPAIRS, 5 PAN REPLACE

Year of Expenditure (YOE) Project Cost Information:

Fund Cat Federal Local State Total **ARRA** \$208,868 \$208,868 \$208,868 YOE Cost: \$208,868

#### 2011-2014 TRANSPORTATION IMPROVEMENT PROGRAM PROGRESS FROM 2008-2011 TRANSPORTATION IMPROVEMENT PROGRAM

**SPONSOR** COUNTY STREET **CSJ NUMBER** FROM LIMIT MPO ID SPONSOR ID TO LIMIT **FISCAL YEAR** LET DATE

**HARRIS COUNTY PROJECTS** 

Grouped by County and Sorted by Street, CSJ Number and MPOID

PROJECT DESCRIPTION

TXDOT HOUSTON DISTRICT **HARRIS** 

0912-72-135

AT TRANSTAR

14091

10047

N-000765

FY2010

FY2009 2/1/2009

Year of Expenditure (YOE) Project Cost Information:

Fund Cat Federal State Local Total 11 \$25,600 \$6,400 \$32,000 YOE Cost: \$25,600 \$6,400 \$32,000

RAILROAD CROSSING PLANKING

HARRIS CITY OF HOUSTON

> **BEECHNUT ST** WILCREST DR COOK RD 1/1/2010

ENGINEERING, DESIGN & RECONSTRUCT OF EXISTING 4-LANE, DIVIDED CONCRETE ROADWAY W/ CURBS

SIDEWALKS, STREET LIGHTING & UNDERGROUND UTILITIES.

Year of Expenditure (YOE) Project Cost Information:

Fund Cat Federal State Local Total LOCAL \$7,900,000 \$7,900,000 YOE Cost: \$7,900,000 \$7,900,000

**HARRIS** CITY OF HOUSTON

0912-70-030 14678

**BEECHNUT ST** 

BW 8 US 59 S

5/1/2010 FY2010

2 PANEL REPLACEMENT, 8 POINT REPAIR, INTERSECTION

RECONSTRUCTION

Year of Expenditure (YOE) Project Cost Information:

Fund Cat	Federal	State	Local	Total
ARRA	\$150,000			\$150,000
LOCAL CONT			\$84,782	\$84,782
YOE Cost:	\$150,000		\$84,782	\$234,782

**HARRIS** CITY OF BELLAIRE 0912-72-111 **BELLAIRE BLVD** IN CITY OF BELLAIRE 10799

BELLAIRE TRAFFIC SIGNAL SYSTEM ENHANCE ALL THE 20 TRAFFIC SIGNAL SYSTEMS AND SYNCHRONIZATION

FY2009 10/1/2008

Year of Expenditure (YOE) Project Cost Information:

Fund Cat Total Federal State Local \$1,745,134 \$436,284 \$2,181,418 YOE Cost: \$1,745,134 \$436,284 \$2,181,418

**HARRIS METRO** 0912-72-076

14525

FY2010

BELLAIRE/WESTHEIMER/GESSNER/TIDWELL

VA

VA

9/1/2009

SIGNATURE BUS EXPRESS SERVICE ROUTES: BELLAIRE/WESTHEIMER/GESSNER/TIDWELL INCLUDING

SHELTERS AND SIGNAGE

Year of Expenditure (YOE) Project Cost Information:

**Fund Cat** Federal State Local Total \$2,400,000 \$600,000 \$3.000.000 YOE Cost: \$2,400,000 \$600,000 \$3.000.000

9080

N-000571

FY2008

### HOUSTON-GALVESTON MPO

2011-2014 TRANSPORTATION IMPROVEMENT PROGRAM PROGRESS FROM 2008-2011 TRANSPORTATION IMPROVEMENT PROGRAM

SPONSOR HARRIS COUNTY PROJECTS

COUNTY SPONSOR
CSJ NUMBER STREET
MPO ID FROM LIMIT
SPONSOR ID TO LIMIT
FISCAL YEAR LET DATE

Grouped by County and Sorted by Street, CSJ Number and MPOID

PROJECT DESCRIPTION

HARRIS CITY OF HOUSTON

BELLFORT W STELLA LINK S MAIN ST 1/7/2008 CONSTRUCT TWO 24' CONCRETE ROADWAYS WITH CURBS, SIDEWALKS, STREET LIGHTING AND UNDERGROUND

UTILITIES ON NEW LOCATION

Year of Expenditure (YOE) Project Cost Information:

\$2,069,917	\$2,069,917	 	LOCAL
\$2,069,917	\$2,069,917	 	YOE Cost:

1-STORY 300-VEHICLE PARKING FACILITY

HARRIS GREATER SOUTHEAST MANAGEMENT DISTRICT

0912-72-149 BINZ ST

13529 AT CHILDREN'S MUSEUM

SAFETEA # 503

FY2008 9/1/2007

Year of Expenditure (YOE) Project Cost Information:

Fund Cat	Federal	State	Local	Total
10	\$1,200,000		\$300,000	\$1,500,000
LOCAL CONT			\$60,000	\$60,000
YOE Cost:	\$1,200,000		\$360,000	\$1,560,000

HARRIS CITY OF HOUSTON

BRAESWOOD BLVD S

10048 KIRBY DR N-000761 STELLA LINK FY2010 9/1/2009 DESIGN & ENGR FOR RECONSTRUCT OF SOUTH BRAESWOOD

Year of Expenditure (YOE) Project Cost Information:

Fund Cat	Federal	State	Local	Total
LOCAL			\$7,000,000	\$7,000,000
YOE Cost:			\$7,000,000	\$7,000,000

HARRIS CITY OF HOUSTON
0912-71-634 BRITTMOORE RD

58 N OF HAMMERLY BLVD

N-000596 N EDGE OF OLD KATY RD FY2010 11/1/2009 WIDEN TO 4-LANE DIVIDED

#### Year of Expenditure (YOE) Project Cost Information:

Total	Local	State	Federal	Fund Cat
\$15,700,000	\$3,140,000		\$12,560,000	7
\$100,000	\$100,000			LOCAL CONT
\$15,800,000	\$3,240,000		\$12,560,000	YOE Cost:

## 2011-2014 TRANSPORTATION IMPROVEMENT PROGRAM

PROGRESS FROM 2008-2011 TRANSPORTATION IMPROVEMENT PROGRAM **SPONSOR HARRIS COUNTY PROJECTS** COUNTY **CSJ NUMBER** STREET Grouped by County and Sorted by Street, CSJ Number and MPOID FROM LIMIT MPO ID PROJECT DESCRIPTION SPONSOR ID TO LIMIT **FISCAL YEAR** LET DATE MILL AND OVERLAY **HARRIS** CITY OF HOUSTON 0912-70-032 **BROADWAY ST** 14682 POWER ST IH 610 S FY2010 5/1/2010 Year of Expenditure (YOE) Project Cost Information: Fund Cat Federal State Local Total **ARRA** \$287,900 \$287,900 LOCAL CONT \$307,663 \$307,663 \$287,900 \$307,663 \$595,563 YOE Cost: HARRIS CITY OF TOMBALL 2-LANES ON NEW LOCATION 0912-71-427 **BROWN-HUFFSMITH RD** 1519 SH 249 QUINN RD FY2008 12/1/2007 Year of Expenditure (YOE) Project Cost Information: Fund Cat Federal State Local Total 11 \$1,823,200 \$455,800 \$2,279,000 YOE Cost: \$1,823,200 \$455,800 \$2,279,000 HARRIS TXDOT HOUSTON DISTRICT REPLACE BRIDGE AND APPROACHES 0389-15-014 **BS 146D** 11245 AT LITTLE CEDAR BAYOU FY2008 7/1/2008 Year of Expenditure (YOE) Project Cost Information: **Fund Cat** Federal State Local Total \$1,597,590 \$399,398 \$1,996,988 YOE Cost: \$1,597,590 \$399,398 \$1,996,988 **HARRIS** TXDOT HOUSTON DISTRICT REPLACE BRIDGE (NBI# 12102038912035) 0389-03-035 **BS 146F** WB AT GOOSE CREEK 13913 FY2010 4/1/2010 Year of Expenditure (YOE) Project Cost Information: **Fund Cat** Total Federal State Local \$1,580,800 \$395,200 \$1,976,000 \$1,580,800 YOE Cost: \$395,200 \$1,976,000 **HARRIS** CITY OF HOUSTON CONSTRUCT 4-LANE DIVIDED W/ CURBS, SIDEWALKS, LIGHTING, UNDERGROUND UTILITIES **BUFFALO SPWY** 5019 W BELLFORT N-000622 WILLOWBEND FY2009 6/17/2009 Year of Expenditure (YOE) Project Cost Information: Fund Cat Federal State Local Total

Houston-Galveston Area Council June 30, 2010

\$7.908.000

\$7.908.000

\$7.908.000

\$7.908.000

LOCAL

YOE Cost:

10586

B20508

FY2010

14627

7186

### HOUSTON-GALVESTON MPO

2011-2014 TRANSPORTATION IMPROVEMENT PROGRAM PROGRESS FROM 2008-2011 TRANSPORTATION IMPROVEMENT PROGRAM

COUNTY SPONSOR HARRIS COUNTY PROJECTS

CSINIMPED STREET

CSJ NUMBER STREET
MPO ID FROM LIMIT
SPONSOR ID TO LIMIT
FISCAL YEAR LET DATE

Grouped by County and Sorted by Street, CSJ Number and MPOID

PROJECT DESCRIPTION

HARRIS HARRIS COUNTY

BURKE RD
RED BLUFF RD
SOUTHMORE ST

RECONSTRUCT 4-LANE CONCRETE UNDIVIDED SECTION,

CURB & GUTTER W/ STORM SEWER

Year of Expenditure (YOE) Project Cost Information:

 Fund Cat
 Federal
 State
 Local
 Total

 LOCAL
 -- -- \$4,300,000
 \$4,300,000

 YOE Cost:
 -- -- \$4,300,000
 \$4,300,000

RESHAPE AND STABILIZE EROSION

HARRIS TXDOT HOUSTON DISTRICT

12/1/2009

3256-01-094 BW 8

AT WHITE OAK BAYOU

FY2010 9/1/2009

Year of Expenditure (YOE) Project Cost Information:

 Fund Cat
 Federal
 State
 Local
 Total

 ARRA
 \$126,732
 -- -- \$126,732

 YOE Cost:
 \$126,732
 -- -- \$126,732

HARRIS TXDOT HOUSTON DISTRICT

3256-02-061 BW 8

....

W OF GREENSPOINT DR

WEST HARDY RD

FY2009 3/1/2009

Year of Expenditure (YOE) Project Cost Information:

Fund Cat Total Federal State Local \$5,528,444 5 \$4,422,755 \$1,105,689 7 \$5,642,435 \$1,410,609 \$7,053,044 YOE Cost: \$10,065,190 \$2,516,298 \$12,581,488

HARRIS TXDOT HOUSTON DISTRICT

3256-02-074 BW 8

7751 AT US 59 N

FY2009 8/1/2009

CONSTRUCT 4 DIRECT CONNECTORS (WB-SB, NB-EB, WB-NB, SB-EB)

TSM IMPROVEMENTS (CONTINUOUS RIGHT TURN LANES)

Year of Expenditure (YOE) Project Cost Information:

 Fund Cat
 Federal
 State
 Local
 Total

 ARRA
 \$50,000,000
 -- -- \$50,000,000

 YOE Cost:
 \$50,000,000
 -- -- \$50,000,000

TSM IMPROVEMENTS

HARRIS TXDOT HOUSTON DISTRICT

3256-02-076 BW 8

13609 0.599 MI W OF IMPERIAL VALLEY

0.299 MI E OF IMPERIAL VALLEY

FY2009 3/1/2009

Year of Expenditure (YOE) Project Cost Information:

Fund Cat Federal State Local Total 5 \$1,214,205 \$303.551 \$1,517,756 11 \$731,200 \$182,800 \$914,000 YOE Cost: \$1.945.405 \$486.351 \$2,431,756

June 30, 2010 Houston-Galveston Area Council

#### 2011-2014 TRANSPORTATION IMPROVEMENT PROGRAM PROGRESS FROM 2008-2011 TRANSPORTATION IMPROVEMENT PROGRAM

**SPONSOR** COUNTY **CSJ NUMBER** STREET FROM LIMIT MPO ID SPONSOR ID TO LIMIT **FISCAL YEAR** LET DATE

**HARRIS COUNTY PROJECTS** 

Grouped by County and Sorted by Street, CSJ Number and MPOID

PROJECT DESCRIPTION

TXDOT HOUSTON DISTRICT **HARRIS** 

9/1/2009

3256-02-080 BW 8 14566 IH 45 N US 59 N

FY2010

PAVEMENT MARKINGS

Year of Expenditure (YOE) Project Cost Information:

**Fund Cat** Federal State Local Total \$500,000 \$500,000 YOE Cost: \$500,000 \$500,000

CONSTRUCT 6 MAIN LANES (SECTION 6) TOLL

HARRIS **HCTRA** 

3256-02-083 BW 8

11554 0.427 MI E OF WILSON RD

0.396 MI W OF LOCKWOOD DR

FY2009 6/1/2009

Year of Expenditure (YOE) Project Cost Information:

Fund Cat Federal State Local Total **TOLL** \$37,866,300 \$37,866,300 YOE Cost: \$37,866,300 \$37,866,300

CONSTRUCT 6 MAIN LANES (SECTION 7) TOLL

**HARRIS HCTRA** 

BW 8 3256-02-084

0.118 MI E OF OLD HUMBLE RD 11555

0.427 MI E OF WILSON RD

FY2009 6/1/2009

Year of Expenditure (YOE) Project Cost Information:

**Fund Cat** Total Federal State Local \$36,905,800 \$36,905,800 **TOLL** YOE Cost: \$36,905,800 \$36,905,800

**HARRIS** TXDOT HOUSTON DISTRICT TURN RADIUS IMPROVEMENTS AT VARIOUS LOCATIONS

CONSTRUCT 6 MAIN LANES (SECTION 1) TOLL AND DC'S

3256-03-072

10944

**BW 8** 

AT VISTA, SPENCER, PASADENA BLVD & RED BLUFF

FY2010 9/1/2009

Year of Expenditure (YOE) Project Cost Information:

**Fund Cat** State Total Federal Local **ARRA** \$2.617.000 \$2.617.000 YOE Cost: \$2.617.000 \$2.617.000

HARRIS TXDOT HOUSTON DISTRICT

3256-03-086 BW 8

0.315 MI S OF BU 90U 11549

0.966 MI S NEW US 90

FY2009 6/1/2009

Year of Expenditure (YOE) Project Cost Information:

**Fund Cat** Federal State Local Total **TOLL** \$46,985,400 \$46,985,400 \$46,985,400 \$46,985,400 YOE Cost:

2011-2014 TRANSPORTATION IMPROVEMENT PROGRAM PROGRESS FROM 2008-2011 TRANSPORTATION IMPROVEMENT PROGRAM

SPONSOR HARRIS COUNTY PROJECTS

COUNTY SPONSOR
CSJ NUMBER STREET
MPO ID FROM LIMIT
SPONSOR ID TO LIMIT
FISCAL YEAR LET DATE

Grouped by County and Sorted by Street, CSJ Number and MPOID

PROJECT DESCRIPTION

HARRIS HCTRA

3256-03-087 BW 8

11550 0.518 MI N OF TIDWELL

0.315 MI S OF BU 90U

FY2009 6/1/2009

Year of Expenditure (YOE) Project Cost Information:

 Fund Cat
 Federal
 State
 Local
 Total

 TOLL
 -- -- \$50,770,900
 \$50,770,900

 YOE Cost:
 -- -- \$50,770,900
 \$50,770,900

CONSTRUCT 6 MAIN LANES (SECTION 3) TOLL

CONSTRUCT 6 MAIN LANES (SECTION 2) TOLL

HARRIS HCTRA

3256-03-088 BW 8

11551 0.386 MI N OF GARRETT ST

0.518 MI N OF TIDWELL

FY2009 6/1/2009

Year of Expenditure (YOE) Project Cost Information:

 Fund Cat
 Federal
 State
 Local
 Total

 TOLL
 -- \$35,674,100
 \$35,674,100

 YOE Cost:
 -- \$35,674,100
 \$35,674,100

CONSTRUCT 6 MAIN LANES (SECTION 4) TOLL

HARRIS TXDOT HOUSTON DISTRICT

3256-03-089 BW 8

11552 0.490 MI S OF W LAKE HOUSTON PKWY

0.386 MI N OF GARRETT ST

FY2009 6/1/2009

Year of Expenditure (YOE) Project Cost Information:

 Fund Cat
 Federal
 State
 Local
 Total

 TOLL
 -- -- \$36,273,000
 \$36,273,000

 YOE Cost:
 -- -- \$36,273,000
 \$36,273,000

CONSTRUCT 6 MAIN LANES (SECTION 5) TOLL

HARRIS HCTRA

3256-03-090 BW 8

11553 0.396 MI W OF LOCKWOOD DR

0.490 MI S OF W LAKE HOUSTON PKWY

FY2010 10/1/2009

Year of Expenditure (YOE) Project Cost Information:

 Fund Cat
 Federal
 State
 Local
 Total

 TOLL
 -- \$51,121,200
 \$51,121,200

 YOE Cost:
 -- \$51,121,200
 \$51,121,200

MISCELLANEOUS DRAINAGE REPAIRS

HARRIS TXDOT HOUSTON DISTRICT

0912-72-082 BW 8 AND IH 45

14152 VA VA

FY2008 11/1/2007

Year of Expenditure (YOE) Project Cost Information:

 Fund Cat
 Federal
 State
 Local
 Total

 1
 \$416,000
 \$104,000
 -- \$520,000

 YOE Cost:
 \$416,000
 \$104,000
 -- \$520,000

# 2011-2014 TRANSPORTATION IMPROVEMENT PROGRAM PROGRESS FROM 2008-2011 TRANSPORTATION IMPROVEMENT PROGRAM

COUNTY SPONSOR
CSJ NUMBER STREET
MPO ID FROM LIMIT
SPONSOR ID TO LIMIT
FISCAL YEAR LET DATE

11818

N-000720

FY2008

**HARRIS COUNTY PROJECTS** 

Grouped by County and Sorted by Street, CSJ Number and MPOID

PROJECT DESCRIPTION

HARRIS CITY OF HOUSTON

CAMBRIDGE ST N BRAESWOOD HOLCOMBE BLVD ENGINEERING AND CONSTRUCTION OF A 4-LANE CONCRETE

BRIDGE AND ROADWAY WITH CURBS AND UTILITIES

Year of Expenditure (YOE) Project Cost Information:

 Fund Cat
 Federal
 State
 Local
 Total

 LOCAL
 -- -- \$7,610,273
 \$7,610,273

 YOE Cost:
 -- -- \$7,610,273
 \$7,610,273

HARRIS PORT OF HOUSTON AUTHORITY

10/22/2007

0912-72-053 CARGO BAY RD
7530 IH 610 OVERPASS
4.5 HIGH LEVEL RD
FY2009 2/11/2009

NEW SECURED TRUCK MAIN ENTRANCE AT POH TURNING BASIN TERMINAL PER HOMELAND SECURITY GUIDELINES

Year of Expenditure (YOE) Project Cost Information:

 Fund Cat
 Federal
 State
 Local
 Total

 LOCAL
 -- -- \$7,166,250
 \$7,166,250

 YOE Cost:
 -- -- \$7,166,250
 \$7,166,250

HARRIS CITY OF HOUSTON

0912-00-421 CITY OF HOUSTON

14589 VA VA

FY2010 3/1/2010

CITY-WIDE WI-MAX IMPLEMENTATION

Year of Expenditure (YOE) Project Cost Information:

 Fund Cat
 Federal
 State
 Local
 Total

 ARRA
 \$5,000,000
 -- -- \$5,000,000

 YOE Cost:
 \$5,000,000
 -- -- \$5,000,000

HARRIS CITY OF HOUSTON

0912-70-020 CLINTON DR 14667 IH 610 E FEDERAL RD

FY2010 5/1/2010

REHABILITATION AND OVERLAY

Year of Expenditure (YOE) Project Cost Information:

 Fund Cat
 Federal
 State
 Local
 Total

 ARRA
 \$3,188,256
 -- -- \$3,188,256

 YOE Cost:
 \$3,188,256
 -- -- \$3,188,256

HARRIS TXDOT HOUSTON DISTRICT

0912-71-076 CONGRESS AVE 11332 SMITH ST

LOUISIANA ST

FY2011 8/1/2010

REPLACE BRIDGE AND APPROACHES

Year of Expenditure (YOE) Project Cost Information:

 Fund Cat
 Federal
 State
 Local
 Total

 6
 \$2,451,772
 \$612,943
 -- \$3,064,715

 YOE Cost:
 \$2,451,772
 \$612,943
 -- \$3,064,715

# HOUSTON-GALVESTON MPO 2011-2014 TRANSPORTATION IMPROVEMENT PROGRAM

PROGRESS FROM 2008-2011 TRANSPORTATION IMPROVEMENT PROGRAM

SPONSOR HARRIS COUNTY PROJECTS

COUNTY SPONSOR
CSJ NUMBER STREET
MPO ID FROM LIMIT
SPONSOR ID TO LIMIT
FISCAL YEAR LET DATE

Grouped by County and Sorted by Street, CSJ Number and MPOID

PROJECT DESCRIPTION

HARRIS CITY OF PASADENA IMPROVE DRAINAGE, SEWER, WATER AND ADD LEFT TURN CRENSHAW RD LANE AT YOUNG

11041 ALLEN-GENOA S045 STRAWBERRY FY2008 11/1/2007

Year of Expenditure (YOE) Project Cost Information:

 Fund Cat
 Federal
 State
 Local
 Total

 LOCAL
 -- -- \$3,600,000
 \$3,600,000

 YOE Cost:
 -- -- \$3,600,000
 \$3,600,000

HARRIS HARRIS COUNTY CONSTRUCT CONCRETE BLVD SECTION W/CURB & GUTTER
AND STORM SEWER

CRENSHAW RD 13589 BW 8

B20502 SPACE CENTER BLVD

FY2009 1/5/2009

Year of Expenditure (YOE) Project Cost Information:

 Fund Cat
 Federal
 State
 Local
 Total

 LOCAL
 -- -- \$5,211,521
 \$5,211,521

 YOE Cost:
 -- -- \$5,211,521
 \$5,211,521

HARRIS HARRIS COUNTY WIDEN TO 6-LANE W/ MEDIAN & TURN LANES

CYPRESS N HOUSTON RD

6018 HUFFMEISTER RD B30601 WESTGATE DR FY2009 4/21/2009

Year of Expenditure (YOE) Project Cost Information:

 Fund Cat
 Federal
 State
 Local
 Total

 LOCAL
 -- -- \$1,926,000
 \$1,926,000

 YOE Cost:
 -- -- \$1,926,000
 \$1,926,000

HARRIS HARRIS COUNTY WIDEN TO 5-LANE W/ MEDIAN & TURN LANES

CYPRESS N HOUSTON RD

7690 N ELDRIDGE PKWY B30103 OAK PLAZA FY2008 3/3/2008

Year of Expenditure (YOE) Project Cost Information:

 Fund Cat
 Federal
 State
 Local
 Total

 LOCAL
 -- -- \$4,500,000
 \$4,500,000

 YOE Cost:
 -- -- \$4,500,000
 \$4,500,000

HARRIS HARRIS COUNTY CONSTRUCT 4-LANE W/CONTINUOUS LEFT TURN LANE

CYPRESS N HOUSTON RD

13817 OAK PLAZA B30421 JONES RD FY2008 6/1/2008

Year of Expenditure (YOE) Project Cost Information:

 Fund Cat
 Federal
 State
 Local
 Total

 LOCAL
 -- -- \$1,300,000
 \$1,300,000

 YOE Cost:
 -- -- \$1,300,000
 \$1,300,000

## 2011-2014 TRANSPORTATION IMPROVEMENT PROGRAM PROGRESS FROM 2008-2011 TRANSPORTATION IMPROVEMENT PROGRAM

PROGRESS FROM 2008-2011 TRANSPORTATION IMPROVEMENT PROGRAM **SPONSOR HARRIS COUNTY PROJECTS** COUNTY **CSJ NUMBER** STREET Grouped by County and Sorted by Street, CSJ Number and MPOID FROM LIMIT MPO ID PROJECT DESCRIPTION SPONSOR ID TO LIMIT **FISCAL YEAR** LET DATE CONSTRUCT 2-LANE CONCRETE BLVD SECTION; FULL WIDTH **HARRIS** HARRIS COUNTY CONCRETE BLVD CYPRESS N HOUSTON RD 13845 BARKER CYPRESS B30413 ISLAND SHORE FY2009 1/13/2009 Year of Expenditure (YOE) Project Cost Information: Fund Cat Federal State Local Total LOCAL \$620,008 \$620,008 YOE Cost: \$620,008 \$620,008 HARRIS HARRIS COUNTY CONSTRUCT 4-LANE CONCRETE BLVD W/ STORM SEWERS CYPRESS ROSEHILL RD 943 CYPRESS MILL PARK DR B30306 US 290 FY2008 2/5/2008 Year of Expenditure (YOE) Project Cost Information: Fund Cat Federal State Local Total LOCAL \$5,175,968 \$5,175,968 YOE Cost: \$5,175,968 \$5,175,968 **HARRIS** HARRIS COUNTY CONSTRUCT 4-LANE CONCRETE BLVD W/ STORM SEWERS CYPRESS ROSEHILL RD 8020 MANOR BEND CYPRESS MILL PARK DR B30406 FY2009 12/1/2008 Year of Expenditure (YOE) Project Cost Information: Fund Cat Total Federal State Local LOCAL \$5,600,000 \$5,600,000 \$5,600,000 YOE Cost: \$5,600,000 **HARRIS** HARRIS COUNTY CONSTRUCT 4-LANE CONCRETE W/ BRIDGE CYPRESS ROSEHILL RD 11613 LITTLE CYPRESS CREEK B30411 MANOR BEND ST FY2010 11/1/2009 Year of Expenditure (YOE) Project Cost Information: **Fund Cat** Federal Total State Local LOCAL \$5,100,000 \$5.100.000 YOE Cost: \$5,100,000 \$5.100.000 MILL AND OVERLAY **HARRIS** CITY OF HOUSTON 0912-70-027 DALLAS W ST SHEPHERD DR 14675 MONTROSE BLVD

YOE Cost: \$390,000 --- \$214,514 \$604,514

Fund Cat

LOCAL CONT

**ARRA** 

Year of Expenditure (YOE) Project Cost Information:

Federal

\$390,000

State

Local

\$214.514

5/1/2010

FY2010

Total

\$390,000

\$214,514

# HOUSTON-GALVESTON MPO 2011-2014 TRANSPORTATION IMPROVEMENT PROGRAM

PROGRESS FROM 2008-2011 TRANSPORTATION IMPROVEMENT PROGRAM

HARRIS COUNTY PROJECTS

COUNTY SPONSOR
CSJ NUMBER STREET
MPO ID FROM LIMIT
SPONSOR ID TO LIMIT
FISCAL YEAR LET DATE

Grouped by County and Sorted by Street, CSJ Number and MPOID

PROJECT DESCRIPTION

HARRIS PORT OF HOUSTON AUTHORITY

0912-71-622 DEER PARK/PASADENA JUNCTION RAIL EXT

CONSTRUCT ADDITIONAL RAILROAD TRACK TO PASADENA JUNCTION

3095 RED BLUFF RD

W OF BW 8

FY2009 5/8/2009

Year of Expenditure (YOE) Project Cost Information:

Fund Cat	Federal	State	Local	Total
5	\$5,325,075		\$1,331,269	\$6,656,344
LOCAL CONT			\$143,656	\$143,656
YOE Cost:	\$5,325,075		\$1,474,925	\$6,800,000

HARRIS HARRIS COUNTY

DELL DALE ST

CONSTRUCT BLVD SECTION W/CURB & GUTTER AND STORM

METRO SOLUTIONS EAST END CORRIDOR (FY 2008)

SEWER

627 WALLISVILLE RD B20501 WOODFOREST BLVD

FY2009 3/10/2009

Year of Expenditure (YOE) Project Cost Information:

YOE Cost:			\$7,988,000	\$7,988,000
LOCAL			\$7,988,000	\$7,988,000
 Fund Cat	Federal	State	Local	Total

HARRIS METRO

EAST END CORRIDOR

14362 HARRISBURG @ TEXAS AVE 2.1 MAGNOLIA TRANSIT CENTER

FY2008 10/1/2007

Year of Expenditure (YOE) Project Cost Information:

Fund Cat	Federal	State	Local	Total
LOCAL			\$6,000,000	\$6,000,000
YOE Cost:			\$6,000,000	\$6,000,000

HARRIS TXDOT HOUSTON DISTRICT

0912-72-001 EL CAMINO REAL 11333 AT COW BYU/CAN

FY2011 9/1/2010

REPLACE BRIDGE AND APPROACHES

Year of Expenditure (YOE) Project Cost Information:

C----

Cond Cat

Fund Cat	Federal	State	Local	Total
 6	\$1,248,000	\$312,000		\$1,560,000
YOE Cost:	\$1,248,000	\$312,000		\$1,560,000

HARRIS HARRIS COUNTY

EL DORADO BLVD

9122 BOUGAINVILLA LN B10401 BEAMER RD FY2008 7/8/2008 EXTEND 4-LANE CONCRETE BLVD SECTION W/ STORM SEWER

Year of Expenditure (YOE) Project Cost Information:

_	Fund Cat	Federal	State	Local	Total
_	LOCAL			\$4,485,809	\$4,485,809
_	YOE Cost:			\$4,485,809	\$4,485,809

T-4-1

# 2011-2014 TRANSPORTATION IMPROVEMENT PROGRAM PROGRESS FROM 2008-2011 TRANSPORTATION IMPROVEMENT PROGRAM

COUNTY SPONSOR
CSJ NUMBER STREET
MPO ID FROM LIMIT
SPONSOR ID TO LIMIT
FISCAL YEAR LET DATE

#### **HARRIS COUNTY PROJECTS**

Grouped by County and Sorted by Street, CSJ Number and MPOID

PROJECT DESCRIPTION

HARRIS HARRIS COUNTY
ELDRIDGE PKWY N

ELDRIDGE PKWY N CYPRESS CREEK

CYPRESS N. HOUSTON

FY2011 9/1/2009

13861

B30307

11973

8012

9124

7680

B20203

FY2010

#### Year of Expenditure (YOE) Project Cost Information:

Total	Local	State	Federal	Fund Cat
\$3,100,000	\$3,100,000			LOCAL
\$3,100,000	\$3,100,000			YOE Cost:

PEDESTRIAN IMPROVEMENTS

**COMPLETE 4-LANE BLVD SECTION** 

CONSTRUCT 2-LANE CONCRETE CURB & GUTTER TO

HARRIS GREATER SOUTHEAST MANAGEMENT DISTRICT

0912-72-146 ELGIN, ENNIS, ALABAMA

IN THIRD WARD

FY2008 9/1/2007

#### Year of Expenditure (YOE) Project Cost Information:

Fund Cat	Federal	State	Local	Total
5	\$179,200		\$44,800	\$224,000
YOE Cost:	\$179,200		\$44,800	\$224,000

HARRIS HARRIS COUNTY

ELLA BLVD

SPRING CYPRESS

B40410 LOUETTA FY2011 1/1/2010 CONSTRUCT 2-LANE CONCRETE PAVEMENT TO COMPLETE

CONSTRUCT 4-LANE CONCRETE BLVD W/ STORM SEWERS, 3

BLVD SECTION

#### Year of Expenditure (YOE) Project Cost Information:

Fund Cat	Federal	State	Local	Total
LOCAL			\$2,200,000	\$2,200,000
YOE Cost:			\$2,200,000	\$2,200,000

**BRIDGES & OFF-SITE DETENTION** 

HARRIS HARRIS COUNTY

ELLA BLVD GEARS RD

B40404 RUSH CREEK DR

FY2010 9/1/2009

Year of Expenditure (YOE) Project Cost Information:

Fund Cat	Federal	State	Local	Total
LOCAL			\$5,900,000	\$5,900,000
YOE Cost:			\$5,900,000	\$5,900,000

HARRIS HARRIS COUNTY

FAIRMONT PKWY

16TH ST SH 146

4/1/2010

WIDEN EXISTING 4-LANE ROADWAY TO 6-LANE CONCRETE

BLVD SECTION W/ DRAINAGE

#### Year of Expenditure (YOE) Project Cost Information:

_	Fund Cat	Federal	State	Local	Total
_	LOCAL			\$4,000,000	\$4,000,000
_	YOE Cost:			\$4,000,000	\$4,000,000

# HOUSTON-GALVESTON MPO 2011-2014 TRANSPORTATION IMPROVEMENT PROGRAM

PROGRESS FROM 2008-2011 TRANSPORTATION IMPROVEMENT PROGRAM

**HARRIS COUNTY PROJECTS** 

COUNTY SPONSOR
CSJ NUMBER STREET
MPO ID FROM LIMIT
SPONSOR ID TO LIMIT
FISCAL YEAR LET DATE

Grouped by County and Sorted by Street, CSJ Number and MPOID

PROJECT DESCRIPTION

HARRIS TXDOT HOUSTON DISTRICT

0912-72-045 FANNIN ST

13448 AT COMMERCE ST

RESTORE SUNSET COFFEE HOUSE FOR USE AS A

MULTIMODAL CENTER

REPLACE BRIDGE

BUFFALO BAYOU - SAN JACINTO CORRIDOR IMPROVEMENTS

FY2009 7/1/2009

Year of Expenditure (YOE) Project Cost Information:

Total	Local	State	Federal	Fund Cat
\$491,964			\$491,964	10
\$70,468	\$70,468			LOCAL CONT
\$562,432	\$70,468		\$491,964	YOE Cost:

HARRIS TXDOT HOUSTON DISTRICT
0912-70-002 FARTHER POINT DR

13988 AT BUFFALO BAYOU

FY2009 12/1/2008

#### Year of Expenditure (YOE) Project Cost Information:

Total	Local	State	Federal	Fund Cat
\$1,486,118		\$297,223	\$1,188,894	6
\$1,486,118		\$297,223	\$1,188,894	YOE Cost:

HARRIS TXDOT HOUSTON DISTRICT 1258-04-058 FM 1093

14650 DAIRY ASHFORD

IH 610

FY2009 4/1/2009

2" PLANING, 2" ACP OVERLAY, PAVEMENT MARKINGS

#### Year of Expenditure (YOE) Project Cost Information:

Total	Local	State	Federal	Fund Cat
\$8,700,000			\$8,700,000	1
\$8,700,000			\$8,700,000	YOE Cost:

CRACK, SPALL AND FULL DEPTH REPAIR

HARRIS TXDOT HOUSTON DISTRICT 1685-01-086 FM 1960

12850 US 290

SH 249

011243

FY2008 1/1/2008

#### Year of Expenditure (YOE) Project Cost Information:

al	Tota	Local	State	Federal	Fund Cat
0	\$3,640,00		\$728,000	\$2,912,000	1
0	\$3,640,00		\$728,000	\$2,912,000	YOE Cost:

MILLING, SHOULDER WIDENING & ASPHALT OVERLAY

HARRIS TXDOT HOUSTON DISTRICT

1685-03-084 FM 1960 12851 FM 2100

LIBERTY COUNTY LINE

FY2008 12/1/2007

### Year of Expenditure (YOE) Project Cost Information:

Fund Cat	Federal	State	Local	Total
1	\$1,553,344	\$388,336		\$1,941,680
LOCAL CONT			\$1,233,000	\$1,233,000
YOE Cost:	\$1,553,344	\$388,336	\$1,233,000	\$3,174,680

June 30, 2010

# 2011-2014 TRANSPORTATION IMPROVEMENT PROGRAM PROGRESS FROM 2008-2011 TRANSPORTATION IMPROVEMENT PROGRAM

COUNTY SPONSOR
CSJ NUMBER STREET
MPO ID FROM LIMIT
SPONSOR ID TO LIMIT
FISCAL YEAR LET DATE

**HARRIS COUNTY PROJECTS** 

Grouped by County and Sorted by Street, CSJ Number and MPOID

PROJECT DESCRIPTION

HARRIS TXDOT HOUSTON DISTRICT

1062-04-047 FM 2100

6095 DIAMONDHEAD BLVD

0.14 M S OF FIRST ST

FY2010 6/1/2010

CONSTRUCT RAILROAD GRADE SEPARATION STRUCTURE

INSTALL ETHERNET EQUIPMENT TO INTERCONNECT TRAFFIC

AND APPROACHES

Year of Expenditure (YOE) Project Cost Information:

 Fund Cat
 Federal
 State
 Local
 Total

 5
 \$8,022,938
 \$2,005,734
 -- \$10,028,672

 YOE Cost:
 \$8,022,938
 \$2,005,734
 -- \$10,028,672

HARRIS TXDOT HOUSTON DISTRICT

5/1/2010

2941-02-049 FM 2920 11978 FM 2978

FY2011

KUYKENDAHL

20 SIGNAL VIDEO & DATA COMMUNICATIONS WITH REGIONAL TRAFFIC CENTER (TRANSTAR)

Year of Expenditure (YOE) Project Cost Information:

 Fund Cat
 Federal
 State
 Local
 Total

 5
 \$275,184
 -- \$68,796
 \$343,980

 YOE Cost:
 \$275,184
 -- \$68,796
 \$343,980

HARRIS TXDOT HOUSTON DISTRICT

3050-03-005 FM 2978

71 MONTGOMERY C/L

FM 2920

FY2009 8/1/2009

WIDEN TO 5-LANE CURB AND GUTTER WITH IN-LINE

DETENTION POND

Year of Expenditure (YOE) Project Cost Information:

Fund Cat	Federal	State	Local	Total
1	\$2,400,000	\$600,000		\$3,000,000
7	\$9,600,000	\$2,400,000		\$12,000,000
YOE Cost:	\$12,000,000	\$3,000,000		\$15,000,000

HARRIS TXDOT HOUSTON DISTRICT

3050-03-012 FM 2978

10150 0.307 MI N OF UPRR

0.470 MIS OF UPRR

FY2009 8/1/2009

CONSTRUCT RAILROAD-HIGHWAY GRADE SEPARATION

Year of Expenditure (YOE) Project Cost Information:

 Fund Cat
 Federal
 State
 Local
 Total

 ARRA
 \$7,883,843
 -- -- \$7,883,843

 YOE Cost:
 \$7,883,843
 -- -- \$7,883,843

HARRIS TXDOT HOUSTON DISTRICT

3050-03-016 FM 2978

13908 0.14 MI N OF HUFFSMITH KUYKENDAHL
0.229 MI S OF HUFSMITH KUYKENDAHL

FY2009 4/1/2009

GRADING, LIME TREATED SUBGRADE, CEMENT TREATED BASE, ASPHALTIC OVERLAY AND PAVEMENT MARKINGS

Year of Expenditure (YOE) Project Cost Information:

 Fund Cat
 Federal
 State
 Local
 Total

 1
 \$195,520
 \$48,880
 -- \$244,400

 YOE Cost:
 \$195,520
 \$48,880
 -- \$244,400

#### **HOUSTON-GALVESTON MPO** 2011-2014 TRANSPORTATION IMPROVEMENT PROGRAM

PROGRESS FROM 2008-2011 TRANSPORTATION IMPROVEMENT PROGRAM

**HARRIS COUNTY PROJECTS** 

**SPONSOR** COUNTY **CSJ NUMBER** STREET FROM LIMIT MPO ID SPONSOR ID TO LIMIT **FISCAL YEAR** LET DATE

Grouped by County and Sorted by Street, CSJ Number and MPOID

PROJECT DESCRIPTION

TXDOT HOUSTON DISTRICT **HARRIS** 

0111-01-088 FM 521 14125 IH 610

HOLMES RD

FY2008 1/1/2008

Year of Expenditure (YOE) Project Cost Information:

**Fund Cat** Federal State Local Total \$416,000 \$104,000 \$520,000 YOE Cost: \$416,000 \$104,000 \$520,000

REPLACE DINNER CREEK BRIDGE

REHABILITATE INTERSECTIONS

HARRIS TXDOT HOUSTON DISTRICT

1006-01-058 FM 529 11621 FRY RD

GREENHOUSE RD

FY2009 8/1/2009

Year of Expenditure (YOE) Project Cost Information:

Total	Local	State	Federal	Fund Cat
\$3,437,143		\$687,429	\$2,749,714	1
\$11,000,000		\$2,200,000	\$8,800,000	7
\$14,437,143		\$2,887,429	\$11,549,714	YOE Cost:

HARRIS TXDOT HOUSTON DISTRICT 1006-01-059 FM 529 13511

FRY RD SH 99

FY2010 8/1/2010 WIDEN TO 4-LANE ROADWAY WITH CONTINUOUS CENTER LEFT TURN LANE WITH CONCRETE CURB AND GUTTER

RECONSTRUCT AND WIDEN TO 4-LANE DIVIDED AND

Year of Expenditure (YOE) Project Cost Information:

 Fund Cat	Federal	State	Local	Total
7	\$8,240,000	\$2,060,000		\$10,300,000
YOE Cost:	\$8,240,000	\$2,060,000		\$10,300,000

**HARRIS** TXDOT HOUSTON DISTRICT

FM 529 1006-01-061 14625 FRY RD

**GREENHOUSE RD** 

FY2010 7/1/2010 2 DETENTION PONDS

#### Year of Expenditure (YOE) Project Cost Information:

Fund Ca	at Federal	State	Local	Total
	1 \$639,200	\$159,800		\$799,000
YOE Cost	t: \$639,200	\$159,800		\$799,000

WIDEN TO 4-LANES DIVIDED ROADWAY

**HARRIS** TXDOT HOUSTON DISTRICT

0976-01-034 FM 865 BW 8 13612

S OF BW 8

FY2009 2/1/2009

Year of Expenditure (YOE) Project Cost Information:

Fund Cat	Federal	State	Local	Total
11	\$277,966	\$69,492		\$347,458
LOCAL CONT			\$19,410	\$19,410
YOE Cost:	\$277,966	\$69,492	\$19,410	\$366,868

June 30, 2010

# 2011-2014 TRANSPORTATION IMPROVEMENT PROGRAM PROGRESS FROM 2008-2011 TRANSPORTATION IMPROVEMENT PROGRAM

COUNTY SPONSOR
CSJ NUMBER STREET
MPO ID FROM LIMIT
SPONSOR ID TO LIMIT
FISCAL YEAR LET DATE

5034

N-000530A

FY2008

HARRIS COUNTY PROJECTS

Grouped by County and Sorted by Street, CSJ Number and MPOID

PROJECT DESCRIPTION

HARRIS CITY OF HOUSTON

FUQUA ST

COTTINGHAM ST S WAYSIDE 6/1/2008 DESIGN, ROW ACQUISITION, ENGINEERING &

CONSTRUCTION OF ROADWAY AND BRIDGE SECTIONS

Year of Expenditure (YOE) Project Cost Information:

 Fund Cat
 Federal
 State
 Local
 Total

 LOCAL
 -- -- \$5,000,000
 \$5,000,000

 YOE Cost:
 -- -- \$5,000,000
 \$5,000,000

HARRIS HARRIS COUNTY

GENOA RED BLUFF RD

10030 BW 8

N-000702/B2000 BAYWOOD DR FY2010 12/1/2009 WIDEN TO 5-LANE CONCRETE PAVEMENT W/ STORM SEWER

Year of Expenditure (YOE) Project Cost Information:

 Fund Cat
 Federal
 State
 Local
 Total

 LOCAL
 -- \$11,300,000
 \$11,300,000

 YOE Cost:
 -- \$11,300,000
 \$11,300,000

HARRIS CITY OF HOUSTON

0912-72-007 GESSNER DR S

9145 IH 10

BARRYKNOLL

FY2008 3/1/2008

RIGHT TURN LANES AND DRAINAGE IMPROVEMENTS

Year of Expenditure (YOE) Project Cost Information:

 Fund Cat
 Federal
 State
 Local
 Total

 5
 \$3,575,040
 -- \$893,760
 \$4,468,800

 YOE Cost:
 \$3,575,040
 -- \$893,760
 \$4,468,800

HARRIS CITY OF BAYTOWN

0912-71-697 GOOSE CREEK TRAIL 5053 GOOSE CREEK PARK

GARTH RD

FY2009 2/1/2009

CONSTRUCT PEDESTRIAN PATH ALONG GOOSE CREEK

Year of Expenditure (YOE) Project Cost Information:

 Fund Cat
 Federal
 State
 Local
 Total

 5
 \$407,756
 -- \$101,939
 \$509,695

 YOE Cost:
 \$407,756
 -- \$101,939
 \$509,695

HARRIS HARRIS COUNTY

0912-71-586 GOSLING RD 449 KUYKENDAHL RD

B40025 FM 2920 FY2009 7/1/2009 CONSTRUCT 2-LANE ASPHALT ROAD WITH TURN LANES

Year of Expenditure (YOE) Project Cost Information:

 Fund Cat
 Federal
 State
 Local
 Total

 ARRA
 \$2,592,000
 -- -- \$2,592,000

 YOE Cost:
 \$2,592,000
 -- -- \$2,592,000

Houston-Galveston Area Council June 30, 2010

8059

### **HOUSTON-GALVESTON MPO**

2011-2014 TRANSPORTATION IMPROVEMENT PROGRAM PROGRESS FROM 2008-2011 TRANSPORTATION IMPROVEMENT PROGRAM

**HARRIS COUNTY PROJECTS** 

**SPONSOR** COUNTY **CSJ NUMBER** STREET FROM LIMIT MPO ID SPONSOR ID TO LIMIT **FISCAL YEAR** LET DATE

Grouped by County and Sorted by Street, CSJ Number and MPOID PROJECT DESCRIPTION

ASPHALT OVERLAY

**HARRIS** HARRIS COUNTY

**GRANT RD** 

COPELAND RD

B40027 SH 249 FY2008 12/18/2007

Year of Expenditure (YOE) Project Cost Information:

Fund Cat Federal State Local Total LOCAL \$7,000,000 \$7,000,000 YOE Cost: \$7,000,000 \$7,000,000

WIDEN TO 5-LANE SECTION W/ DRAINAGE FACILITIES

HARRIS HARRIS COUNTY

0912-70-029 **GRANT RD** 14677 OLD KLUGE RD

LAKEWOOD FOREST DR

FY2010 3/1/2010

Year of Expenditure (YOE) Project Cost Information:

Fund Cat Federal State Local Total **ARRA** \$442,960 \$442,960 YOE Cost: \$442,960 \$442,960

EAST END LIVABLE CENTERS TRANSIT/PEDESTRIAN ACCESS

**HARRIS** GREATER EAST END MANAGEMENT DISTRICT

GREATER EAST END MANAGEMENT DISTRICT 0912-72-239

VA

VA

13582

13827

2/1/2010 FY2010

Year of Expenditure (YOE) Project Cost Information:

MASTER PLAN

Fund Cat Total Federal State Local \$5,000,000 **ARRA** \$5,000,000 LOCAL CONT \$10,877,126 \$10,877,126 YOE Cost: \$5,000,000 \$10,877,126 \$15,877,126

LANDSCAPING, LIGHTING)

CONSTRUCT 5-PHASE PEDESTRIAN STREETSCAPE IMPROVEMENTS (ADA RAMPS, SIDEWALKS, SHELTERS,

**HARRIS** GREATER SOUTHEAST MANAGEMENT DISTRICT

GREATER SOUTHEAST MANAGEMENT DISTRICT

DOWLING, BLODGETT, SCOTT

MCGOWEN, SOUTHMORE, WHEELER, ELGIN, ENNIS, D

FY2008 12/25/2007

Year of Expenditure (YOE) Project Cost Information:

**Fund Cat** Total Federal State Local LOCAL \$4,187,020 \$4,187,020 YOE Cost: \$4,187,020 \$4,187,020

**HARRIS** HARRIS COUNTY

GREENHOUSE RD

7487 SAUMS RD B30020 IH 10 FY2009 10/1/2008

CONSTRUCT 4-LANE CONCRETE CONCRETE BLVD SECTION

Year of Expenditure (YOE) Project Cost Information:

Federal Fund Cat State Local Total LOCAL \$5,600,000 \$5,600,000 YOE Cost: \$5.600.000 \$5.600.000

#### 2011-2014 TRANSPORTATION IMPROVEMENT PROGRAM PROGRESS FROM 2008-2011 TRANSPORTATION IMPROVEMENT PROGRAM

COUNTY **SPONSOR CSJ NUMBER** STREET FROM LIMIT MPO ID SPONSOR ID TO LIMIT **FISCAL YEAR** LET DATE

**HARRIS COUNTY PROJECTS** 

Grouped by County and Sorted by Street, CSJ Number and MPOID

PROJECT DESCRIPTION

**HARRIS** CITY OF HOUSTON

0912-71-739 **GREENS RD** 7133 ALDINE WESTFIELD N-000686 JOHN F KENNEDY BLVD

FY2008 9/1/2007

Year of Expenditure (YOE) Project Cost Information:

**Fund Cat** Federal State Local Total \$352,000 \$88,000 \$440,000 YOE Cost: \$352,000 \$88,000 \$440,000

HARRIS TXDOT HOUSTON DISTRICT

0912-72-148 14193

FY2008

**GRIGGS RD** 

OLD SPANISH TRAIL

MYKAWA RD

8/1/2007

LANDSCAPE-OST/ALMEDA CORRIDORS REDEVELOPMENT

PRELIMINARY ENGINEERING/ENVIRONMENTAL ANALYSIS

**AUTHORITY IN** HOUSTON

Year of Expenditure (YOE) Project Cost Information:

Fund Cat	Federal	State	Local	Total
10	\$2,400,000		\$600,000	\$3,000,000
LOCAL CONT			\$120,000	\$120,000
YOE Cost:	\$2,400,000		\$720,000	\$3,120,000

HARRIS TXDOT HOUSTON DISTRICT 0912-72-186 **GRIGGS RD** 

14518 AT US 90A LANDSCAPE-OST/ALMEDA CORRIDORS REDEVELOPMENT

**AUTHORITY IN** HOUSTON

8/1/2008 FY2008

Year of Expenditure (YOE) Project Cost Information:

 Fund Cat	Federal	State	Local	Total
9	\$411,685		\$102,921	\$514,606
YOE Cost:	\$411,685		\$102,921	\$514,606

**HARRIS** H-GAC

0912-00-396

14586

**GULF COAST RAIL DISTRICT** 

VA

VA

FY2010 2/1/2010 GULF COAST FREIGHT RAIL DISTRICT COMMUTER RAIL PE

Year of Expenditure (YOE) Project Cost Information:

**Fund Cat** Federal Total State Local **ARRA** \$2,000,000 \$2,000,000 \$2,000,000 \$2,000,000 YOE Cost:

**HARRIS** HARRIS COUNTY

HARRIS COUNTY

CAPITAL EXPENDITURES FOR PUBLIC TRANSPORTATION FOR HARRIS COUNTY METRO TRANSFER (FY 2008)

13031

FY2008 10/1/2007

Year of Expenditure (YOE) Project Cost Information:

Fund Cat	Federal	State	Local	Total
5307	\$450,000		\$112,500	\$562,500
YOE Cost:	\$450,000		\$112,500	\$562,500

### **HOUSTON-GALVESTON MPO** 2011-2014 TRANSPORTATION IMPROVEMENT PROGRAM

PROGRESS FROM 2008-2011 TRANSPORTATION IMPROVEMENT PROGRAM

**SPONSOR** COUNTY STREET **CSJ NUMBER** FROM LIMIT MPO ID SPONSOR ID TO LIMIT **FISCAL YEAR** LET DATE

**HARRIS COUNTY PROJECTS** Grouped by County and Sorted by Street, CSJ Number and MPOID

PROJECT DESCRIPTION

**HARRIS** HARRIS COUNTY

HARRIS COUNTY

VA VA

FY2008 8/1/2008

Year of Expenditure (YOE) Project Cost Information:

**Fund Cat** Federal State Local Total 5307 \$1,463,865 \$1,020,305 \$2,484,170 YOE Cost: \$1,463,865 \$1,020,305 \$2,484,170

HARRIS HARRIS COUNTY

HARRIS COUNTY

OPERATING EXPENDITURES FOR PUBLIC TRANSPORTATION FOR HARRIS COUNTY METRO TRANSFER (FY 2009)

OPERATING EXPENDITURES FOR PUBLIC TRANSPORTATION

FOR HARRIS COUNTY METRO TRANSFER (FY 2008)

14311

13617

FY2009 9/1/2008

Year of Expenditure (YOE) Project Cost Information:

Fund Cat Federal State Local Total 5307 \$549,602 \$549,602 \$1,099,204 YOE Cost: \$549,602 \$549,602 \$1,099,204

**HARRIS** HARRIS COUNTY

HARRIS COUNTY

TRANSFER (FY 2008)

14530 VA VA

9/1/2008 FY2008

Year of Expenditure (YOE) Project Cost Information:

Fund Cat Total Federal State Local \$615,000 5307 \$492,000 \$123,000 \$615,000 YOE Cost: \$492,000 \$123,000

**HARRIS** HARRIS COUNTY

HARRIS COUNTY

14600 VA VA

FY2009 9/1/2008 ITS - SMART CARD/DEBIT CARD PROGRAM - RIDE

HARRIS COUNTY PLANNING EXPENDITURES METRO

Year of Expenditure (YOE) Project Cost Information:

**Fund Cat** State Total Federal Local 5307 \$126,000 \$126.000 YOE Cost: \$126,000 \$126.000

**HARRIS** HARRIS COUNTY

HARRIS COUNTY

CAPITAL COST OF CONTRACTING FOR ADDITIONAL BUSES FOR 3 YEARS EXPANDED SERVICE IN BAYTOWN

14601 VA VA

FY2009 9/1/2008

Year of Expenditure (YOE) Project Cost Information:

Fund Cat Federal State Local Total 5307 \$505,800 \$505,800 \$505,800 \$505,800 YOE Cost:

# 2011-2014 TRANSPORTATION IMPROVEMENT PROGRAM PROGRESS FROM 2008-2011 TRANSPORTATION IMPROVEMENT PROGRAM

HARRIS   HARRIS COUNTY   HARRIS COUNTY   HARRIS COUNTY   HARRIS COUNTY     HARRIS COUNTY   HARRIS COUNTY     HARRIS COUNTY   HARRIS COUNTY     14637   VA   VA     FY2009   9/1/2008       Fund Cat	COUNTY CSJ NUMBER MPO ID SPONSOR ID	SPONSOR STREET FROM LIMIT TO LIMIT		NTY PROJECTS  ounty and Sorted by Stre  PROJECT DESCR		nd MPOID	
HARRIS COUNTY	FISCAL YEAR	LET DATE					
FY2009	HARRIS					HTING SYSTEMS	FOR
Fund Cat	14602						
Fund Cat	FY2009	9/1/2008					
MARRIS COUNTY						1 1	T-4-1
Note		-					
HARRIS COUNTY HARRIS COUNTY HARRIS COUNTY 'RIDES' OPERATING ASSISTANCE HARRIS COUNTY 'HARRIS CO		=					\$198,000
14637	HADDIC	HARRIS COLINTY			ITV 'DIDES' ODED/	ATING ASSISTANC	
FY2009   PY2008   FY2009   Project Cost Information:   Fund Cat   Federal   State   Local   Total	HARRIS			HARRIS COUN	ITT RIDES OPERA	ATING ASSISTANC	<b>∠</b> E
FY2009         Year of Expenditure (YOE) Project Cost Information:           Fund Cat         Federal         Sector         Local         Total           5307         \$92,200	14637	VA					
Fund Cat   Federal   State   Local   Total	FY2009	9/1/2008	Van af Fransisti	(VOE) Project Con-	. l		
S307   S92,200       S92,200						Local	Total
NOE Cost: \$92,200		-					
HARRIS		=					
HARRIS COUNTY	LIABBIO	LIADDIO COLINITY	.02 000		ITY TO ANIQUE DUAN	WINTO (EX 0000)	<b>40</b> =,=00
FY2009   9/1/2008	HARRIS			HARRIS COUN	IIY IRANSII PLAN	INING (FY 2009)	
FY2009   9/1/2008   Federal   State   Local   Total   S470,000   S470,000   Federal   S470,000	14638						
	EV0000						
Fund Cat   Federal   State   Local   Total	F12009	9/1/2006	Year of Expendit	ure (YOE) Project Cos	t Information:		
S307   \$376,000     \$94,000   \$470,000     YOE Cost:   \$376,000     \$94,000   \$470,000     HARRIS						Local	Total
NOE Cost: \$376,000		-					
HARRIS COUNTY		=					\$470,000
14644   VA	HARRIS	HARRIS COUNTY		HARRIS COUN	ITY PURCHASE OF	SERVICES FOR	ELDERLY &
Year of Expenditure (YOE) Project Cost Information:   Fund Cat   Federal   State   Local   Total     5310   \$241,963       \$241,963     YOE Cost:   \$241,963       \$241,963     HARRIS   TXDOT HOUSTON DISTRICT     14648   VA		HARRIS COUNTY		DISABLED PRO	OGRAM		
Year of Expenditure (YOE) Project Cost Information:   Fund Cat   Federal   State   Local   Total	14644						
Fund Cat   Federal   State   Local   Total	EV2000						
Fund Cat   Federal   State   Local   Total	1 12003	0/1/2003	Year of Expendit	ure (YOE) Project Cos	t Information:		
YOE Cost:         \$241,963           \$241,963           HARRIS         TXDOT HOUSTON DISTRICT         BRIDGE MAINTENANCE-REPAIRING STEEL MEMBERS, SEALING ACCESS DOORS, CLEANING AND PAINTING CAPS AND OTHER MISC WORK           14648         VA						Local	Total
YOE Cost:         \$241,963           \$241,963           HARRIS         TXDOT HOUSTON DISTRICT         BRIDGE MAINTENANCE-REPAIRING STEEL MEMBERS, SEALING ACCESS DOORS, CLEANING AND PAINTING CAPS AND OTHER MISC WORK           14648         VA		-	5310	\$241,963			\$241,963
0912-72-181 HARRIS COUNTY 14648 VA VA FY2010 9/1/2009  Year of Expenditure (YOE) Project Cost Information:  Fund Cat Federal State Local Tota ARRA \$1,390,380 \$1,390,380		=	YOE Cost:	\$241,963			\$241,963
0912-72-181 HARRIS COUNTY 14648 VA VA FY2010 9/1/2009  Year of Expenditure (YOE) Project Cost Information:  Fund Cat Federal State Local Tota ARRA \$1,390,380 \$1,390,380	HARRIS	TXDOT HOUSTON DISTRICT		BRIDGE MAIN	TENANCE-REPAIR	ING STEEL MEME	SFRS
14648 VA VA FY2010 9/1/2009  Year of Expenditure (YOE) Project Cost Information:  Fund Cat Federal State Local Tota  ARRA \$1,390,380 \$1,390,380				SEALING ACC	ESS DOORS, CLEA		
FY2010         9/1/2009           Year of Expenditure (YOE) Project Cost Information:           Fund Cat         Federal         State         Local         Total           ARRA         \$1,390,380           \$1,390,380	14648			AND OTHER M	IISC WORK		
Year of Expenditure (YOE) Project Cost Information:           Fund Cat         Federal         State         Local         Tota           ARRA         \$1,390,380           \$1,390,380	EV0040						
Fund Cat         Federal         State         Local         Total           ARRA         \$1,390,380           \$1,390,380	r12010	9/1/2009	Year of Expendit	ure (YOE) Proiect Cos	t Information:		
ARRA \$1,390,380 \$1,390,380						Local	Total
		-					\$1,390,380
· · · · · · · · · · · · · · · · · · ·		=	YOE Cost:	\$1,390,380			\$1,390,380

Houston-Galveston Area Council June 30, 2010

2011-2014 TRANSPORTATION IMPROVEMENT PROGRAM PROGRESS FROM 2008-2011 TRANSPORTATION IMPROVEMENT PROGRAM

**HARRIS COUNTY PROJECTS** 

**SPONSOR** COUNTY **CSJ NUMBER** STREET FROM LIMIT MPO ID SPONSOR ID TO LIMIT **FISCAL YEAR** LET DATE

Grouped by County and Sorted by Street, CSJ Number and MPOID

PROJECT DESCRIPTION

HARRIS COUNTY **HARRIS** 

0912-72-084 HARRIS COUNTY PRECINCT 1

13477 VA

FY2010 8/1/2010 HARRIS COUNTY SIGNAL INTERCONNECT PHASE 2 PRECINCT 1: PROJECT 1

Year of Expenditure (YOE) Project Cost Information:

Fund Cat Federal State Local Total \$1,778,033 \$444,508 \$2,222,541 YOE Cost: \$1,778,033 \$444,508 \$2,222,541

HARRIS HARRIS COUNTY

HARRIS COUNTY PRECINCT 2 0912-72-087

13480 VA VA

FY2010 8/1/2010 HARRIS COUNTY SIGNAL INTERCONNECT PROJECT, PHASE

2, PRECINCT 2: PROJECT 1

Year of Expenditure (YOE) Project Cost Information:

Fund Cat Federal State Local Total \$2,270,434 \$567,609 \$2,838,043 YOE Cost: \$2,270,434 \$567,609 \$2,838,043

**HARRIS** HARRIS COUNTY

HARRIS COUNTY PRECINCT 3 0912-72-089

13482 VA VA

8/1/2010 FY2010

HARRIS COUNTY SIGNAL INTERCONNECT PROJECT, PHASE

2, PRECINCT 3: PROJECT 1

Year of Expenditure (YOE) Project Cost Information:

Fund Cat Total Federal State Local \$3,268,253 \$817,063 \$4,085,316 YOE Cost: \$3,268,253 \$817,063 \$4,085,316

**HARRIS** HARRIS COUNTY

0912-72-092 HARRIS COUNTY PRECINCT 4

13485 VA VA

FY2010 8/1/2010 HARRIS COUNTY SIGNAL INTERCONNECT PHASE 2 PRECINCT

4: PROJECT 1

Year of Expenditure (YOE) Project Cost Information:

**Fund Cat** State Total Federal Local 5 \$2.818.908 \$704.727 \$3.523.635 YOE Cost: \$2.818.908 \$704.727 \$3.523.635

**HARRIS** CITY OF HOUSTON

0912-70-022 HARWIN DR 14668 BW 8 US 59 S

FY2010 5/1/2010 26 POINT REPAIRS

Year of Expenditure (YOE) Project Cost Information:

Fund Cat Federal State Local Total \$245,000 **ARRA** \$245,000 LOCAL CONT \$92,100 \$92,100 YOE Cost: \$245,000 \$92,100 \$337,100

#### **HOUSTON-GALVESTON MPO**

#### 2011-2014 TRANSPORTATION IMPROVEMENT PROGRAM PROGRESS FROM 2008-2011 TRANSPORTATION IMPROVEMENT PROGRAM

**SPONSOR** COUNTY **CSJ NUMBER** STREET FROM LIMIT MPO ID SPONSOR ID TO LIMIT **FISCAL YEAR** LET DATE

**HARRIS COUNTY PROJECTS** 

Grouped by County and Sorted by Street, CSJ Number and MPOID

PROJECT DESCRIPTION

**HARRIS** TXDOT HOUSTON DISTRICT

0912-72-113 **HEDWIG RD** 13998 AT HCFCD DITCH

FY2010 8/1/2010

Year of Expenditure (YOE) Project Cost Information:

Total	Local	State	Federal	Fund Cat
\$250,931		\$50,186	\$200,744	6
\$106,711	\$106,711			LOCAL CONT
\$357,642	\$106,711	\$50,186	\$200,744	YOE Cost:

BIKE & HIKE TRAIL THROUGH HERMAN BROWN PARK (PHASE

DESIGN, ENGINEERING & REHABILITATION OF CONCRETE

CONSTRUCT 4-LANE CONCRETE BLVD SECTION W/ STORM

CONSTRUCT 4-LANE BLVD W/ SEWERS, SIGNALS, TURN

SEWER AND OFF SITE STORM WATER DETENTION

ROADWAY W/ CURBS, SIDEWALKS, STREET LIGHTING &

REPLACE BRIDGE (NBI# 12102CC0442001)

**HARRIS** CITY OF HOUSTON

0912-71-591 HERMAN BROWN PARK TRAIL IN HERMAN BROWN PARK N-000420-015 AUTUMNWOOD DR

FY2009

6/1/2009

Year of Expenditure (YOE) Project Cost Information:

2)

Total	Local	State	Federal	Fund Cat
\$1,781,447	\$308,289	\$48,000	\$1,425,158	5
\$152,398	\$152,398			LOCAL CONT
\$1,933,845	\$460,687	\$48,000	\$1,425,158	YOE Cost:

**UNDERGROUND UTILITIES** 

**HARRIS** CITY OF HOUSTON

US 59 S

HILLCROFT AVE

N-000716-01-2 **BELLAIRE BLVD** 

10026

327

FY2009 6/1/2009

Year of Expenditure (YOE) Project Cost Information:

_	Fund Cat	Federal	State	Local	Total
_	LOCAL			\$9,909,330	\$9,909,330
_	YOE Cost:			\$9,909,330	\$9,909,330

**HARRIS** HARRIS COUNTY

HOLLISTER DR

WEST GREENS RD

BW 8 B40029 FY2009

4/21/2009

Year of Expenditure (YOE) Project Cost Information:

Fund Cat	Federal	State	Local	Total
LOCAL			\$2,115,000	\$2,115,000
YOE Cost:			\$2,115,000	\$2,115,000

**HARRIS** HARRIS COUNTY

> HOLLISTER DR **BOURGEOIS RD**

7669 WEST GREENS RD B40402

FY2009 6/1/2009

Year of Expenditure (YOE) Project Cost Information:

**LANES** 

 Fund Cat	Federal	State	Local	Total
LOCAL			\$3,200,000	\$3,200,000
 YOE Cost:			\$3,200,000	\$3,200,000

Houston-Galveston Area Council June 30, 2010

#### HOUSTON-GALVESTON MPO 2011-2014 TRANSPORTATION IMPROVEMENT PROGRAM PROGRESS FROM 2008-2011 TRANSPORTATION IMPROVEMENT PROGRAM

COUNTY SPONSOR
CSJ NUMBER STREET
MPO ID FROM LIMIT
SPONSOR ID TO LIMIT
FISCAL YEAR LET DATE

HARRIS COUNTY PROJECTS

Grouped by County and Sorted by Street, CSJ Number and MPOID

PROJECT DESCRIPTION

PEDESTRIAN IMPROVEMENTS

HARRIS GREATER SOUTHEAST MANAGEMENT DISTRICT

0912-72-145 HOLMAN 11972 DELANO ENNIS

FY2008 9/1/2007

#### Year of Expenditure (YOE) Project Cost Information:

Fund Cat	Federal	State	Local	Total
5	\$108,000		\$27,000	\$135,000
YOE Cost:	\$108,000		\$27,000	\$135,000

CAPITALIZED PREVENTIVE MAINTENANCE (FY 2008)

HARRIS METRO

HOUSTON

12918

FY2008 10/1/2007

#### Year of Expenditure (YOE) Project Cost Information:

 Fund Cat	Federal	State	Local	Total
 5307	\$43,361,500		\$10,840,375	\$54,201,875
YOE Cost:	\$43,361,500		\$10,840,375	\$54,201,875

ADA PARATRANSIT EXPENSE (FY 2008)

HARRIS METRO

HOUSTON

12923

FY2008 10/1/2007

#### Year of Expenditure (YOE) Project Cost Information:

Total	Local	State	Federal	Fund Cat
\$8,052,375	\$1,610,475		\$6,441,900	5307
\$8,052,375	\$1,610,475		\$6,441,900	YOE Cost:

HARRIS GREATER SOUTHEAST MANAGEMENT DISTRICT

0912-00-346 HOUSTON GREATER SOUTHEAST MANAGEMENT DIST PEDESTRIAN ACCESS TO BUS SERVICE AND FACILITIES

DESIGN/CONSTRUCT STREETSCAPE IMPROVEMENTS FOR

13522 VA VA FY2008 9/1/2007

#### Year of Expenditure (YOE) Project Cost Information:

Fund Cat	Federal	State	Local	Total
10	\$800,000		\$200,000	\$1,000,000
LOCAL CONT			\$40,000	\$40,000
YOE Cost:	\$800,000		\$240,000	\$1,040,000

#### 2011-2014 TRANSPORTATION IMPROVEMENT PROGRAM PROGRESS FROM 2008-2011 TRANSPORTATION IMPROVEMENT PROGRAM

COUNTY **SPONSOR CSJ NUMBER** STREET FROM LIMIT MPO ID SPONSOR ID TO LIMIT **FISCAL YEAR** LET DATE

**HARRIS COUNTY PROJECTS** 

Grouped by County and Sorted by Street, CSJ Number and MPOID

PROJECT DESCRIPTION

**HARRIS** CITY OF HOUSTON

HOUSTON HERITAGE CORRIDOR BAYOU TRAIL 0912-71-505 HOUSTON HERITAGE CORR-RR TRESTLE 3066

**BAYOU TRAILS WEST, SEGMENT 1)** 

HIKE AND BIKE TRAIL (HOUSTON HERITAGE CORRIDOR

HIKE AND BIKE TRAIL (HOUSTON HERITAGE CORRIDOR

N-000420-017 JOHNNY GOYEN PK ALONG WHITE OAK BAYOU HIKE & FY2009 5/1/2010

Year of Expenditure (YOE) Project Cost Information:

Year of Expenditure (YOE) Project Cost Information:

Fund Cat	Federal	State	Local	Total
5	\$3,078,906		\$769,727	\$3,848,633
7	\$353,450		\$88,363	\$441,813
LOCAL CONT			\$171,618	\$171,618
YOE Cost:	\$3,432,356		\$1,029,708	\$4,462,064

**BAYOU TRAILS EAST, SEGMENT 1)** 

**HARRIS** CITY OF HOUSTON

0912-71-822 HOUSTON HERITAGE CORRIDOR BAYOU TRAIL

HOUSTON HERITAGE CORR-RR TRESTLE

N-000420-17A-2 MCKEE ST FY2010 11/1/2009

10930

Fund Cat	Federal	State	Local	Total
5	\$1,586,745		\$396,686	\$1,983,431
7	\$161,934		\$40,484	\$202,418
LOCAL CONT			\$87,434	\$87,434
YOE Cost:	\$1,748,679		\$524,604	\$2,273,283

**HARRIS** CITY OF HOUSTON

HOUSTON TRANSTAR

11692 AT 6922 KATY RD INSTALL TRAFFIC SIGNAL COMMUNICATIONS TO INTERCONNECT SIGNALS TO HOUSTON TRANSTAR

9/1/2007 FY2008

Year of Expenditure (YOE) Project Cost Information:

	Fund Cat	Federal	State	Local	lotai
	LOCAL			\$15,000,000	\$15,000,000
_	YOE Cost:			\$15,000,000	\$15,000,000

**HARRIS** METRO

14366

**HOUSTON TRANSTAR** 

AT 6922 KATY RD

FIXED GUIDEWAY MODERNIZATION - TRANSTAR

INTEGRATION

FY2008 9/1/2007

Year of Expenditure (YOE) Project Cost Information:

_	Fund Cat	Federal	State	Local	Total
_	LOCAL			\$1,437,000	\$1,437,000
_	YOE Cost:			\$1,437,000	\$1,437,000

# HOUSTON-GALVESTON MPO 2011-2014 TRANSPORTATION IMPROVEMENT PROGRAM

PROGRESS FROM 2008-2011 TRANSPORTATION IMPROVEMENT PROGRAM

COUNTY SPO CSJ NUMBER STR MPO ID FRO SPONSOR ID TO FISCAL YEAR LET

SPONSOR STREET FROM LIMIT TO LIMIT LET DATE

HARRIS COUNTY PROJECTS

Grouped by County and Sorted by Street, CSJ Number and MPOID

PROJECT DESCRIPTION

HARRIS TXDOT HOUSTON DISTRICT 0912-71-567 HOUSTON TRANSTAR 9858 AT 6922 KATY RD

TRAFFIC MANAGEMENT AND TRAVELER INFORMATION FOR CRITICAL ROADWAY LINKS WORK ORDER #15 (Non-letting)

FY2010 9/1/2009

Year of Expenditure (YOE) Project Cost Information:

Total	Local	State	Federal	Fund Cat
\$1,940,390		\$388,078	\$1,552,312	10
\$1,940,390		\$388,078	\$1,552,312	YOE Cost:

HARRIS TXDOT HOUSTON DISTRICT
0912-71-570 HOUSTON TRANSTAR
9862 AT 6922 KATY RD

AUTOMATIC TRAFFIC MANAGEMENT IN FLOOD PRONE AREAS

WORK ORDER #21 (Non-letting)

FY2010 9/1/2009

Year of Expenditure (YOE) Project Cost Information:

Total		Local	State	Federal	Fund Cat
9,728	\$2,249			\$2,249,728	10
9,728	\$2,249			\$2,249,728	YOE Cost:

HARRIS TXDOT HOUSTON DISTRICT
0912-71-573 HOUSTON TRANSTAR
9865 AT 6922 KATY RD

CONDITION RESPONSIVE UPTOWN TRAVELER INFORMATION

SYSTEM WORK ORDER #24

FY2010 9/1/2009

Year of Expenditure (YOE) Project Cost Information:

	Fund Cat	Federal	State	State Local	
	10	\$1,141,862		\$285,465	\$1,427,328
Υ	OE Cost:	<b>E Cost</b> : \$1,141,862		\$285,465	\$1,427,328

HARRIS TXDOT HOUSTON DISTRICT
0912-72-150 HOUSTON TRANSTAR
11965 AT 6922 KATY RD

2007 TRANSTAR CAPITAL UPGRADE FOR PURCHASE OF

SOFTWARE AND HARDWARE

FY2008 9/1/2007

Year of Expenditure (YOE) Project Cost Information:

Fu	nd Cat	Fe	deral	State	!	Loca	l	Total	
	7	7 \$1,000,000 \$250,000		\$1,250,000					
DΕ	Cost:	\$1,00	0,000	\$250,000	١			\$1,250,000	

HARRIS TXDOT HOUSTON DISTRICT 0912-72-165 HOUSTON TRANSTAR

AT 6922 KATY RD

ITS UPGRADES (FY 2009)

FY2008 2/1/2008

Year of Expenditure (YOE) Project Cost Information:

	Fund Cat	Federal	State	Local	Total
_	7	\$1,260,000		\$315,000	\$1,575,000
_	YOE Cost:	\$1,260,000		\$315,000	\$1,575,000

13686

# 2011-2014 TRANSPORTATION IMPROVEMENT PROGRAM PROGRESS FROM 2008-2011 TRANSPORTATION IMPROVEMENT PROGRAM

COUNTY SPONSOR
CSJ NUMBER STREET
MPO ID FROM LIMIT
SPONSOR ID TO LIMIT
FISCAL YEAR LET DATE

**HARRIS COUNTY PROJECTS** 

Grouped by County and Sorted by Street, CSJ Number and MPOID

PROJECT DESCRIPTION

ITS UPGRADES (FY 2010)

HARRIS TXDOT HOUSTON DISTRICT

0912-72-166 HOUSTON TRANSTAR 13687 AT 6922 KATY RD

FY2008 2/1/2008

Year of Expenditure (YOE) Project Cost Information:

 Fund Cat
 Federal
 State
 Local
 Total

 7
 \$1,323,000
 \$330,750
 -- \$1,653,750

 YOE Cost:
 \$1,323,000
 \$330,750
 -- \$1,653,750

ITS CAPITAL UPGRADES (FY 2011)

HARRIS TXDOT HOUSTON DISTRICT

0912-72-167 HOUSTON TRANSTAR 13688 AT 6922 KATY RD

FY2008 2/1/2008

Year of Expenditure (YOE) Project Cost Information:

 Fund Cat
 Federal
 State
 Local
 Total

 7
 \$1,458,608
 \$364,652
 -- \$1,823,259

 YOE Cost:
 \$1,458,608
 \$364,652
 -- \$1,823,259

TRANSTAR COMMUNICATIONS TOWER

HARRIS TXDOT HOUSTON DISTRICT

0912-72-168 HOUSTON TRANSTAR 13682 AT 6922 KATY RD

FY2008 2/1/2008

Year of Expenditure (YOE) Project Cost Information:

 Fund Cat
 Federal
 State
 Local
 Total

 7
 \$486,203
 \$121,551
 -- \$607,753

 YOE Cost:
 \$486,203
 \$121,551
 -- \$607,753

**INSTALL EMERGENCY GENERATOR** 

HARRIS TXDOT HOUSTON DISTRICT

0912-72-169 HOUSTON TRANSTAR 13683 AT 6922 KATY RD

FY2008 2/1/2008

Year of Expenditure (YOE) Project Cost Information:

 Fund Cat
 Federal
 State
 Local
 Total

 7
 \$486,203
 \$121,551
 -- \$607,753

 YOE Cost:
 \$486,203
 \$121,551
 -- \$607,753

**UPGRADE TELEPHONE SWITCH** 

HARRIS TXDOT HOUSTON DISTRICT

0912-72-170 HOUSTON TRANSTAR 13684 AT 6922 KATY RD

FY2008 2/1/2008

Year of Expenditure (YOE) Project Cost Information:

 Fund Cat
 Federal
 State
 Local
 Total

 7
 \$165,309
 \$41,327
 -- \$206,636

 YOE Cost:
 \$165,309
 \$41,327
 -- \$206,636

2011-2014 TRANSPORTATION IMPROVEMENT PROGRAM PROGRESS FROM 2008-2011 TRANSPORTATION IMPROVEMENT PROGRAM

**HARRIS COUNTY PROJECTS** 

COUNTY SPONSOR
CSJ NUMBER STREET
MPO ID FROM LIMIT
SPONSOR ID TO LIMIT
FISCAL YEAR LET DATE

Grouped by County and Sorted by Street, CSJ Number and MPOID

PROJECT DESCRIPTION

HARRIS TXDOT HOUSTON DISTRICT
0912-72-171 HOUSTON TRANSTAR
13685 AT 6922 KATY RD

INSTALL TELECONFERENCING, VIDEOCONFERENCING AND

MANAGEMENT SYSTEM

FY2008 2/1/2008

Year of Expenditure (YOE) Project Cost Information:

Fund Cat	Fund Cat Federal		Local	Total
7	\$184,757		\$46,189	\$230,946
YOE Cost:	\$184,757		\$46,189	\$230,946

HARRIS TXDOT HOUSTON DISTRICT
0912-72-174 HOUSTON TRANSTAR
11968 AT 6922 KATY RD

TRANSTAR EMERGENCY OPERATIONS CENTER EXPANSION

FY2008 1/1/2008

Year of Expenditure (YOE) Project Cost Information:

	Fund Cat	Federal	State	Local	Total
	7	\$6,300,000	\$1,575,000		\$7,875,000
Y	DE Cost:	\$6,300,000	\$1,575,000		\$7,875,000

HARRIS TXDOT HOUSTON DISTRICT
0912-72-175 HOUSTON TRANSTAR
11970 AT 6922 KATY RD

TRANSTAR OPERATIONS AND MANAGEMENT

FY2008 1/1/2008

Year of Expenditure (YOE) Project Cost Information:

	Fund Cat	Federal	State	Local	Total
	7	\$1,575,000		\$393,750	\$1,968,750
_	YOE Cost:	\$1,575,000		\$393,750	\$1,968,750

HARRIS CITY OF HOUSTON
0912-72-197 HOUSTON TRANSTAR
11691 AT 6922 KATY RD

INSTALL TRAFFIC SIGNAL COMMUNICATIONS (FIBER, WIRELESS

HARDWARE, ETC)

FY2010 9/1/2009

Year of Expenditure (YOE) Project Cost Information:

Fund Cat	Federal	State	Local	Total
5	\$3,076,467		\$769,117	\$3,845,584
LOCAL CONT			\$11,154,416	\$11,154,416
YOE Cost:	\$3,076,467		\$11,923,533	\$15,000,000

HARRIS TXDOT HOUSTON DISTRICT

0271-07-301 IH 10 E 14584 IH 45 N

WHITE OAK BAYOU BRIDGE

FY2009 8/1/2009

RECONSTRUCT ROADWAY

#### Year of Expenditure (YOE) Project Cost Information:

 Fund Cat	Federal	State	Local	Total
 ARRA	\$10,000,000			\$10,000,000
YOE Cost:	\$10,000,000			\$10,000,000

#### 2011-2014 TRANSPORTATION IMPROVEMENT PROGRAM PROGRESS FROM 2008-2011 TRANSPORTATION IMPROVEMENT PROGRAM

COUNTY **SPONSOR CSJ NUMBER** STREET FROM LIMIT MPO ID SPONSOR ID TO LIMIT **FISCAL YEAR** LET DATE

**HARRIS COUNTY PROJECTS** 

Grouped by County and Sorted by Street, CSJ Number and MPOID

PROJECT DESCRIPTION

TXDOT HOUSTON DISTRICT **HARRIS** 

0508-01-292 IH 10 E

7049 0.1 MI E OF MAGNOLIA ST

0.25 MI E OF SP 330

FY2008 12/1/2007

Year of Expenditure (YOE) Project Cost Information:

Total	Local	State	Federal	Fund Cat
\$14,807,782		\$2,961,556	\$11,846,226	1
\$5,400,000		\$1,080,000	\$4,320,000	11
\$20,207,782		\$4,041,556	\$16,166,226	YOE Cost:

REPLACING PAVEMENT AND PARTIAL WIDEN

HARRIS TXDOT HOUSTON DISTRICT

0508-01-298 7408

IH 10 E **HOLLAND** 

FEDERAL RD FY2008 11/1/2007

CONSTRUCT AUXILIARY LANES, MILLING AND OVERLAY ON FRONTAGE ROADS

Year of Expenditure (YOE) Project Cost Information:

Total	Local	State	Federal	Fund Cat
\$3,384,143		\$676,828	\$2,707,314	1
\$3,384,143		\$676,828	\$2,707,314	YOE Cost:

HARRIS TXDOT HOUSTON DISTRICT

0508-01-300 10204

IH 10 E OATES **FRANKIE** 

11/1/2007 FY2008

ACP MILLING OVERLAY MAIN LANES AND FRONTAGE ROADS AND PAVEMENT MARKINGS

Year of Expenditure (YOE) Project Cost Information:

	Fund Cat	Federal	State	Local	Total
	1	\$2,421,120	\$605,280		\$3,026,400
-	YOE Cost:	\$2,421,120	\$605,280		\$3,026,400

**HARRIS** TXDOT HOUSTON DISTRICT 0508-01-309 IH 10 E

AT SAN JACINTO RIVER 11281

FY2008 10/1/2007 FENDER SYSTEM AND SUPPORT COLUMN PROTECTION SYSTEM

Year of Expenditure (YOE) Project Cost Information:

	Fund Cat	Federal	State	Local	Total
_	6	\$3,461,120	\$865,280		\$4,326,400
	YOE Cost:	\$3,461,120	\$865,280		\$4,326,400

**HARRIS** TXDOT HOUSTON DISTRICT

0508-01-310 IH 10 E 11282

AT HUNTING BAYOU

FY2008 11/1/2007 REHABILITATE BRIDGE AND APPROACHES from 4 TO 6 LANE EASTBOUND FRONTAGE ROADS

Year of Expenditure (YOE) Project Cost Information:

_	Fund Cat	Federal	State	Local	Total
	6	\$915,200	\$228,800		\$1,144,000
	YOE Cost:	\$915,200	\$228,800		\$1,144,000

Houston-Galveston Area Council

2011-2014 TRANSPORTATION IMPROVEMENT PROGRAM PROGRESS FROM 2008-2011 TRANSPORTATION IMPROVEMENT PROGRAM

HARRIS COUNTY PROJECTS

COUNTY SPONSOR
CSJ NUMBER STREET
MPO ID FROM LIMIT
SPONSOR ID TO LIMIT
FISCAL YEAR LET DATE

Grouped by County and Sorted by Street, CSJ Number and MPOID

PROJECT DESCRIPTION

HARRIS TXDOT HOUSTON DISTRICT

0508-01-316 IH 10 E

11290 AT HUNTING BAYOU

FY2008 11/1/2007

Year of Expenditure (YOE) Project Cost Information:

Fund Cat	Federal	State	Local	Total
6	\$915,200	\$228,800		\$1,144,000
YOE Cost:	\$915,200	\$228,800		\$1,144,000

REHABILITATE PUMP STATION

WESTBOUND FRONTAGE ROADS

REHABILITATE BRIDGE & APPROACHES from 4 TO 6 LANE

HARRIS TXDOT HOUSTON DISTRICT

0508-01-319 IH 10 E

14133 AT MCCARTY RD

FY2010 12/1/2009

Year of Expenditure (YOE) Project Cost Information:

Total	Local	State	Federal	Fund Cat
\$825,860		\$165,172	\$660,688	1
\$750,000			\$750,000	10
\$1,575,860		\$165,172	\$1,410,688	YOE Cost:

LANDSCAPE DEVELOPMENT

HARRIS TXDOT HOUSTON DISTRICT

0508-01-322 IH 10 E 14021 US 59

US 59 GELLHORN

FY2008 11/1/2007

Year of Expenditure (YOE) Project Cost Information:

Total	Local	State	Federal	Fund Cat
\$1,664,000		\$332,800	\$1,331,200	10
\$1,664,000		\$332,800	\$1,331,200	YOE Cost:

LANDSCAPE DEVELOPMENT

HARRIS TXDOT HOUSTON DISTRICT

0508-01-323 IH 10 E

14022 IH 610 E

BW 8

FY2009 7/1/2009

Year of Expenditure (YOE) Project Cost Information:

_	Fund Cat	Federal	State	Local	Total
_	10	\$925,695	\$231,423		\$1,157,119
_	YOE Cost:	\$925,695	\$231,423		\$1,157,119

LANDSCAPE DEVELOPMENT

HARRIS TXDOT HOUSTON DISTRICT

0508-01-324 IH 10 E

14023 BW 8 E

SP 330

FY2008 3/1/2008

Year of Expenditure (YOE) Project Cost Information:

Fund Cat	Federal	State	Local	Total
10	\$832,000	\$208,000		\$1,040,000
YOE Cost:	\$832,000	\$208,000		\$1,040,000

# 2011-2014 TRANSPORTATION IMPROVEMENT PROGRAM PROGRESS FROM 2008-2011 TRANSPORTATION IMPROVEMENT PROGRAM

COUNTY SPONSOR
CSJ NUMBER STREET
MPO ID FROM LIMIT
SPONSOR ID TO LIMIT
FISCAL YEAR LET DATE

**HARRIS COUNTY PROJECTS** 

Grouped by County and Sorted by Street, CSJ Number and MPOID

PROJECT DESCRIPTION

LANDSCAPE DEVELOPMENT

HARRIS TXDOT HOUSTON DISTRICT

0508-01-325 IH 10 E 14024 AT BW 8 E

FY2008 9/1/2007

Year of Expenditure (YOE) Project Cost Information:

 Fund Cat
 Federal
 State
 Local
 Total

 10
 \$1,664,000
 \$416,000
 -- \$2,080,000

 YOE Cost:
 \$1,664,000
 \$416,000
 -- \$2,080,000

CONSTRUCT 2 DIRECT CONNECTORS (WB-SB, NB-EB)

HARRIS TXDOT HOUSTON DISTRICT

0271-06-110 IH 10 W 14653 AT SH 99

FY2010 4/1/2010

Year of Expenditure (YOE) Project Cost Information:

**Fund Cat** Federal State Local Total **ARRA** \$30,000,000 \$30,000,000 10 \$3,204,720 \$801,180 \$4,005,900 YOE Cost: \$33,204,720 \$801,180 \$34,005,900

SIGNING AND STRIPING

**DETENTION PONDS** 

HARRIS TXDOT HOUSTON DISTRICT 0271-07-092 IH 10 W

12943 E OF BARKER CYPRESS

E OF WASHINGTON AVE

FY2008 6/1/2008

Year of Expenditure (YOE) Project Cost Information:

Fund Cat	Federal	State	Local	Total
2	\$1,920,000	\$480,000		\$2,400,000
LOCAL CONT			\$8,728,000	\$8,728,000
YOE Cost:	\$1.920.000	\$480.000	\$8.728.000	\$11.128.000

HARRIS TXDOT HOUSTON DISTRICT

0271-07-101 IH 10 W

12952 AT E & W OF RUMMEL CREEK TRIBUTARY

FY2008 9/1/2007

Year of Expenditure (YOE) Project Cost Information:

Fund Cat	Federal	State	Local	Total
2	\$1,936,594	\$484,149		\$2,420,743
LOCAL CONT			\$96,829	\$96,829
YOE Cost:	\$1,936,594	\$484,149	\$96,829	\$2,517,572

2011-2014 TRANSPORTATION IMPROVEMENT PROGRAM PROGRESS FROM 2008-2011 TRANSPORTATION IMPROVEMENT PROGRAM

HARRIS COUNTY PROJECTS

COUNTY SPONSOR
CSJ NUMBER STREET
MPO ID FROM LIMIT
SPONSOR ID TO LIMIT
FISCAL YEAR LET DATE

Grouped by County and Sorted by Street, CSJ Number and MPOID

PROJECT DESCRIPTION

HARRIS TXDOT HOUSTON DISTRICT

0271-07-242 IH 10 W

6054 WASHINGTON AVE

TAYLOR ST

FY2010 1/6/2010

WIDEN AND RECONSTRUCT TO TWO 3-LANE FRONTAGE

ROADS WITH BRIDGES AT WHITE OAK BAYOU

Year of Expenditure (YOE) Project Cost Information:

 Fund Cat
 Federal
 State
 Local
 Total

 ARRA
 \$55,805,310
 -- -- \$55,805,310

 YOE Cost:
 \$55,805,310
 -- -- \$55,805,310

RIGHT OF WAY ACQUISITION

HARRIS TXDOT HOUSTON DISTRICT

0271-07-260 IH 10 W

10383 0.41 MI W OF WASHINGTON AVE

TAYLOR ST

FY2003 1/1/2010

Year of Expenditure (YOE) Project Cost Information:

 Fund Cat
 Federal
 State
 Local
 Total

 2
 \$340,000
 \$85,000
 -- \$425,000

 YOE Cost:
 \$340,000
 \$85,000
 -- \$425,000

REHABILITATE BRIDGE & APPROACHES

HARRIS TXDOT HOUSTON DISTRICT

0271-07-278 IH 10 W

11237 WB FR AT WHITE OAK BAYOU

FY2010 1/6/2010

Year of Expenditure (YOE) Project Cost Information:

 Fund Cat
 Federal
 State
 Local
 Total

 ARRA
 \$575,017
 -- -- \$575,017

 YOE Cost:
 \$575,017
 -- -- \$575,017

REHABILITATE BRIDGE AND APPROACHES

HARRIS TXDOT HOUSTON DISTRICT

0271-07-282 IH 10 W 11238 AT DURHAM

FY2010 1/6/2010

Year of Expenditure (YOE) Project Cost Information:

 Fund Cat
 Federal
 State
 Local
 Total

 ARRA
 \$346,747
 -- -- \$346,747

 YOE Cost:
 \$346,747
 -- -- \$346,747

REHABILITATE BRIDGE AND APPROACHES

HARRIS TXDOT HOUSTON DISTRICT

0271-07-283 IH 10 W

EB FR AT WHITE OAK BAYOU

FY2010 1/6/2010

Year of Expenditure (YOE) Project Cost Information:

 Fund Cat
 Federal
 State
 Local
 Total

 ARRA
 \$1,306,918
 -- -- \$1,306,918

 YOE Cost:
 \$1,306,918
 -- -- \$1,306,918

11239

# 2011-2014 TRANSPORTATION IMPROVEMENT PROGRAM PROGRESS FROM 2008-2011 TRANSPORTATION IMPROVEMENT PROGRAM

COUNTY SPONSOR
CSJ NUMBER STREET
MPO ID FROM LIMIT
SPONSOR ID TO LIMIT
FISCAL YEAR LET DATE

**HARRIS COUNTY PROJECTS** 

Grouped by County and Sorted by Street, CSJ Number and MPOID

PROJECT DESCRIPTION

HARRIS TXDOT HOUSTON DISTRICT

0271-07-284 IH 10 W

11240 AT SHEPHERD DR

FY2010 1/6/2010

Year of Expenditure (YOE) Project Cost Information:

Total	Local	State	Federal	Fund Cat
\$335,778			\$335,778	ARRA
\$335,778			\$335,778	YOE Cost:

CONSTRUCT DRAINAGE AND DETENTION FACILITIES

REHABILITATE BRIDGE AND APPROACHES

HARRIS TXDOT HOUSTON DISTRICT

0271-07-292 IH 10 W

13441 AT WHITE OAK BAYOU

FY2010 8/1/2010

Year of Expenditure (YOE) Project Cost Information:

Total	Local	State	Federal	Fund Cat
\$8,388,713		\$1,677,743	\$6,710,970	7
\$8,388,713		\$1,677,743	\$6,710,970	YOE Cost:

RECONSTRUCT ROADWAY

HARRIS TXDOT HOUSTON DISTRICT

0508-01-329 IH 10 W

14579 WHITE OAK BAYOU BRIDGE

US 59

FY2009 8/1/2009

Year of Expenditure (YOE) Project Cost Information:

Total	Local	State	Federal	Fund Cat
\$17,000,000			\$17,000,000	ARRA
\$17,000,000			\$17,000,000	YOE Cost:

HARRIS TXDOT HOUSTON DISTRICT

0912-72-062 IH 10, 45 & 610; US 59 & US 290

13995 VA

VA

FY2008 1/1/2008

SHOULDER & EDGE REPAIR, FULL DEPTH REPAIR, BRIDGE & ARMOR JOINT REPAIR, LONGITUDINAL JOINT & CRACK

SEALING

Year of Expenditure (YOE) Project Cost Information:

Fund Cat	Federal	State	Local	Total
1	\$1,987,648	\$496,912		\$2,484,560
YOF Cost:	\$1 987 648	\$496 912		\$2 484 560

MISCELLANEOUS BRIDGE REPAIRS

HARRIS TXDOT HOUSTON DISTRICT

0912-72-108 IH 45 AND FM 2100

13996 VA VA

FY2008 5/1/2008

Year of Expenditure (YOE) Project Cost Information:

	Fund Cat	Federal	State	Local	Total
_	11	\$720,000	\$180,000		\$900,000
-	YOE Cost:	\$720,000	\$180,000		\$900,000

2011-2014 TRANSPORTATION IMPROVEMENT PROGRAM PROGRESS FROM 2008-2011 TRANSPORTATION IMPROVEMENT PROGRAM

**HARRIS COUNTY PROJECTS** 

**SPONSOR** COUNTY **CSJ NUMBER** STREET FROM LIMIT MPO ID SPONSOR ID TO LIMIT **FISCAL YEAR** LET DATE

Grouped by County and Sorted by Street, CSJ Number and MPOID

PROJECT DESCRIPTION

PAVEMENT MARKINGS

**PAVEMENT MARKINGS** 

PAVEMENT MARKINGS

TXDOT HOUSTON DISTRICT **HARRIS** 

0110-05-115 IH 45 N

14567 CYPRESSWOOD DR

MONTGOMERY C/L

FY2010 9/1/2009

Year of Expenditure (YOE) Project Cost Information:

**Fund Cat** Federal State Local Total \$280,000 \$280,000 YOE Cost: \$280,000 \$280,000

HARRIS TXDOT HOUSTON DISTRICT

0110-05-116

IH 45 N

14568 CYPRESSWOOD DR

N OF BW 8

FY2010 9/1/2009

Year of Expenditure (YOE) Project Cost Information:

Fund Cat Federal State Local Total **ARRA** \$240,981 \$240,981 YOE Cost: \$240,981 \$240,981

**HARRIS** TXDOT HOUSTON DISTRICT

0110-06-130

14569

IH 45 N N OF BW 8

S OF BW 8 FY2010

9/1/2009

Year of Expenditure (YOE) Project Cost Information:

**Fund Cat** Total Federal State Local \$103,972 **ARRA** \$103,972 \$103,972 YOE Cost: \$103,972

BASE REPAIR, MILLING AND OVERLAY

**HARRIS** TXDOT HOUSTON DISTRICT

0500-03-551 IH 45 N

13888 AT PATTON & CALVACADE INTERSECTIONS

FY2008 9/1/2007

Year of Expenditure (YOE) Project Cost Information:

**Fund Cat** State Total Federal Local \$307.840 \$76.960 \$384.800 1 YOE Cost: \$307.840 \$76.960 \$384.800

IH 45N/N HARDY CORRIDOR STUDY

HARRIS TXDOT HOUSTON DISTRICT

0912-00-237 IH 45 N

US 59 AT SP 527 TO IH 45 IN CBD

IH 45N IN MONTGOMERY CO AT THE WOODLANDS

FY2008 5/1/2008

Year of Expenditure (YOE) Project Cost Information:

**Fund Cat** Federal State Local Total 11 \$800,000 \$200,000 \$1,000,000 LOCAL CONT \$1.300.000 \$1,300,000 YOE Cost: \$2,300,000 \$800,000 \$200,000 \$1,300,000

10998

# 2011-2014 TRANSPORTATION IMPROVEMENT PROGRAM PROGRESS FROM 2008-2011 TRANSPORTATION IMPROVEMENT PROGRAM

COUNTY SPONSOR
CSJ NUMBER STREET
MPO ID FROM LIMIT
SPONSOR ID TO LIMIT
FISCAL YEAR LET DATE

HARRIS COUNTY PROJECTS

Grouped by County and Sorted by Street, CSJ Number and MPOID

PROJECT DESCRIPTION

LANDSCAPE DEVELOPMENT

HARRIS TXDOT HOUSTON DISTRICT

0912-70-012 IH 45 N

14034 HARRIS/MONTGOMERY C/L

US 59

FY2009 1/1/2009

Year of Expenditure (YOE) Project Cost Information:

Total	Local	State	Federal	Fund Cat
\$1,027,520		\$205,504	\$822,016	10
\$1,027,520		\$205,504	\$822,016	YOE Cost:

CLEAN AND PAINT EXISTING STRUCTURE

HARRIS TXDOT HOUSTON DISTRICT

0500-03-552 IH 45 S

14129 OVER CLEAR CREEK

FY2008 4/1/2008

Year of Expenditure (YOE) Project Cost Information:

	Fund Cat	Federal	State	Local	Total
	11	\$93,184	\$23,296		\$116,480
,	YOE Cost:	\$93,184	\$23,296		\$116,480

LANDSCAPE DEVELOPMENT

HARRIS TXDOT HOUSTON DISTRICT

0500-03-555 IH 45 S 14018 US 59 BW 8 S FY2009 1/1/2009

Year of Expenditure (YOE) Project Cost Information:

Total	Local	State	Federal	Fund Cat
\$1,189,760		\$237,952	\$951,808	10
\$1,189,760		\$237,952	\$951,808	YOE Cost:

ROADWAY FLOODING IMPROVEMENT PROJECT

HARRIS TXDOT HOUSTON DISTRICT

0500-03-563 IH 45 S

13535

AT TELLEPSEN

FY2010 2/1/2010

Year of Expenditure (YOE) Project Cost Information:

Fund Cat	Federal	State	Local	Total
10	\$1,485,000			\$1,485,000
LOCAL CONT			\$60,000	\$60,000
YOE Cost:	\$1,485,000		\$60,000	\$1,545,000

HARRIS TXDOT HOUSTON DISTRICT

0271-14-215 IH 610 13912 AT IH 45 N SHOULDER, FULL DEPTH AND BRIDGE DECK REPAIR ON CONNECTORS

FY2009 2/1/2009

Year of Expenditure (YOE) Project Cost Information:

	Fund Cat	Federal	State	Local	Total
	1	\$3,404,876	\$851,219		\$4,256,096
	LOCAL CONT			\$65,000	\$65,000
•	YOE Cost:	\$3,404,876	\$851,219	\$65,000	\$4,321,096

Houston-Galveston Area Council June 30, 2010

2011-2014 TRANSPORTATION IMPROVEMENT PROGRAM PROGRESS FROM 2008-2011 TRANSPORTATION IMPROVEMENT PROGRAM

**HARRIS COUNTY PROJECTS SPONSOR** 

COUNTY **CSJ NUMBER** STREET MPO ID FROM LIMIT SPONSOR ID TO LIMIT **FISCAL YEAR** LET DATE

Grouped by County and Sorted by Street, CSJ Number and MPOID

PROJECT DESCRIPTION

RECONSTRUCT ROADWAY

TXDOT HOUSTON DISTRICT **HARRIS** 

0271-14-223 IH 610

14578 E OF ELLA BLVD

IH 45

FY2009 7/1/2009

Year of Expenditure (YOE) Project Cost Information:

Total	Local	State	Federal	Fund Cat
\$43,000,000			\$43,000,000	ARRA
\$43,000,000			\$43.000.000	YOE Cost:

LANDSCAPE DEVELOPMENT

HARRIS TXDOT HOUSTON DISTRICT

0271-15-085 IH 610 14016 MARKET ST

PORT OF HOUSTON

FY2008 11/1/2007

Year of Expenditure (YOE) Project Cost Information:

Fund Cat	Federal	State	Local	Total
10	\$2,163,200	\$540,800		\$2,704,000
YOE Cost:	\$2,163,200	\$540,800		\$2,704,000

LANDSCAPE DEVELOPMENT

**HARRIS** TXDOT HOUSTON DISTRICT

0271-16-128 IH 610 14017 **BEECHNUT** 

0.5 MI EAST OF FM 865

FY2008 3/1/2008

Year of Expenditure (YOE) Project Cost Information:

Fund Cat	Federal	State	Local	Total
10	\$832,000	\$208,000		\$1,040,000
YOE Cost:	\$832,000	\$208,000		\$1,040,000

NOISE WALL CONTRACT 7

**HARRIS** TXDOT HOUSTON DISTRICT

0271-17-151 IH 610

12953 S OF WOODWAY

N OF IH 10

FY2008 9/1/2007

Year of Expenditure (YOE) Project Cost Information:

YOE Cost:	\$552.499	\$138,125	\$27.624	\$718.248
LOCAL CONT			\$27,624	\$27,624
2	\$552,499	\$552,499 \$138,125		\$690,624
Fund Cat	Federal	State	Local	Total

LANDSCAPE DEVELOPMENT

**HARRIS** TXDOT HOUSTON DISTRICT

0912-70-011 IH 610

PORT OF HOUSTON 14033

> FM 865 7/1/2008

Year of Expenditure (YOE) Project Cost Information:

Total	Local	State	Federal	Fund Cat
\$1,040,000		\$208,000	\$832,000	10
\$1,040,000		\$208,000	\$832,000	YOE Cost:

FY2008

# 2011-2014 TRANSPORTATION IMPROVEMENT PROGRAM PROGRESS FROM 2008-2011 TRANSPORTATION IMPROVEMENT PROGRAM

COUNTY SPONSOR
CSJ NUMBER STREET
MPO ID FROM LIMIT
SPONSOR ID TO LIMIT
FISCAL YEAR LET DATE

**HARRIS COUNTY PROJECTS** 

Grouped by County and Sorted by Street, CSJ Number and MPOID

PROJECT DESCRIPTION

HARRIS TXDOT HOUSTON DISTRICT

0912-72-118 IH 610 14154 VA VA FY2009 4/1/2009 ITS IMPROVEMENTS

Year of Expenditure (YOE) Project Cost Information:

Total	Local	State	Federal	Fund Cat
\$480,000		\$96,000	\$384,000	1
\$515,000		\$103,000	\$412,000	5
\$995,000		\$199,000	\$796,000	YOE Cost:

HARRIS CITY OF HOUSTON
0912-71-804 IH 610 S & REVEILLE

10344 TELEPHONE RD TO SH 35 ON IH 610

IH 610 S TO WINKLER DR ON REVEILLE

FY2009 1/1/2009

LANDSCAPING: GULFGATE FREEWAY ENHANCEMENT-TIRZ 8 & GULFGATE REDEVELOPMENT AUTHORITY IN CITY OF

HOUSTON

# Year of Expenditure (YOE) Project Cost Information:

Fund Cat	Federal	State	Local	Total
9	\$1,546,042		\$386,511	\$1,932,553
YOE Cost:	\$1,546,042		\$386,511	\$1,932,553

HARRIS COUNTY

JONES RD 13824 US 290 B40406 FM 529 FY2011 3/1/2010 CONSTRUCT 4-LANE UNDIVIDED CONCRETE BLVD SECTION

## Year of Expenditure (YOE) Project Cost Information:

 Fund Cat	Federal	State	Local	Total
LOCAL			\$4,800,000	\$4,800,000
YOE Cost:			\$4,800,000	\$4,800,000

HARRIS HARRIS COUNTY

KATY-FORT BEND RD

643 MORTON RD B30409 FRANZ RD FY2009 8/1/2009 CONSTRUCT 4-LANE UNDIVIDED CONCRETE BLVD SECTION

#### Year of Expenditure (YOE) Project Cost Information:

_	Fund Cat	Federal	State	Local	Total
_	LOCAL			\$5,800,000	\$5,800,000
-	YOE Cost:			\$5,800,000	\$5,800,000

HARRIS HARRIS COUNTY

KATY-FORT BEND RD

6013 COLONIAL PKWY B30027 IH 10

8/1/2009

FY2009

WIDEN TO 4-LANE CONCRETE BLVD SECTION W/ STORM SEWER AND SIGNALS

#### Year of Expenditure (YOE) Project Cost Information:

_	Fund Cat	Federal	State	Local	Total
	LOCAL			\$3,200,000	\$3,200,000
	YOE Cost:			\$3,200,000	\$3,200,000

Houston-Galveston Area Council

# HOUSTON-GALVESTON MPO 2011-2014 TRANSPORTATION IMPROVEMENT PROGRAM

PROGRESS FROM 2008-2011 TRANSPORTATION IMPROVEMENT PROGRAM

SPONSOR HARRIS COUNTY PROJECTS

COUNTY SPONSOR
CSJ NUMBER STREET
MPO ID FROM LIMIT
SPONSOR ID TO LIMIT
FISCAL YEAR LET DATE

Grouped by County and Sorted by Street, CSJ Number and MPOID
PROJECT DESCRIPTION

HARRIS TXDOT HOUSTON DISTRICT

0912-72-056 KICKAPOO RD 13991 AT SPRING CREEK

FY2008 4/1/2008

Year of Expenditure (YOE) Project Cost Information:

Total	Local	State	Federal	Fund Cat
\$643,760	\$64,376	\$64,376	\$515,008	6
\$643,760	\$64,376	\$64,376	\$515,008	YOE Cost:

REPLACE BRIDGE (NBI# 12102AA0219001)

HARRIS HARRIS COUNTY

KIETH HARROW BLVD

13831 TAIN DR B30412 SH 6 FY2008 6/1/2008 CONSTRUCT 4-LANE CONCRETE BLVD W/ SIGNALS

## Year of Expenditure (YOE) Project Cost Information:

Total	Local	State	Federal	Fund Cat
\$1,279,815	\$1,279,815			LOCAL
\$1,279,815	\$1,279,815			YOE Cost:

HARRIS HARRIS COUNTY

KUYKENDAHL RD

8054 WILLOW CREEK

B40304 FM 2920 FY2010 5/1/2010 WIDEN 2 TO 5-LANES (SEGMENT A)

## Year of Expenditure (YOE) Project Cost Information:

LOCAL	Federal 	State 	\$17,100,000	Total \$17,100,000
YOE Cost:			\$17,100,000	\$17,100,000

HARRIS CITY OF HOUSTON

0912-70-025 LIBERTY RD 14673 WACO ST

LOCKWOOD DR

FY2010 3/1/2010

MILL AND OVERLAY

#### Year of Expenditure (YOE) Project Cost Information:

Total	Local	State	Federal	Fund Cat
\$280,000			\$280,000	ARRA
\$171,261	\$171,261			LOCAL CONT
\$451,261	\$171,261		\$280,000	YOE Cost:

HARRIS CITY OF HOUSTON

0912-71-800 LITTLE WHITE OAK BAYOU

10349 CAVALCADE N-000420-36-2 SYLVESTER ST FY2008 7/1/2008 12' WIDE CONCRETE SHARED USE PATH: PHASE I SHARED USE PATH - TREES IN CITY OF HOUSTON

Houston-Galveston Area Council

#### Year of Expenditure (YOE) Project Cost Information:

Fund Cat	Federal	State	Local	Total
9	\$912,648		\$228,162	\$1,140,810
11	\$270,923	\$67,731		\$338,654
YOE Cost:	\$1,183,571	\$67,731	\$228,162	\$1,479,464

June 30, 2010

## 2011-2014 TRANSPORTATION IMPROVEMENT PROGRAM PROGRESS FROM 2008-2011 TRANSPORTATION IMPROVEMENT PROGRAM

**SPONSOR** COUNTY **CSJ NUMBER** STREET FROM LIMIT MPO ID SPONSOR ID TO LIMIT **FISCAL YEAR** LET DATE

**HARRIS COUNTY PROJECTS** 

Grouped by County and Sorted by Street, CSJ Number and MPOID

PROJECT DESCRIPTION

**HARRIS** CITY OF HOUSTON 0912-71-637

LITTLE YORK E AIRLINE DR

N-000531 HARDY TOLL ROAD

FY2010 3/10/2010

4098

WIDEN TO 4-LANE DIVIDED

#### Year of Expenditure (YOE) Project Cost Information:

Total	Local	State	Federal	Fund Cat
\$6,000,500			\$6,000,500	ARRA
\$1	\$1			LOCAL
\$6,000,501	\$1		\$6,000,500	YOE Cost:

CONSTRUCT DETENTION POND

**HARRIS** TXDOT HOUSTON DISTRICT

LITTLE YORK RD

13805 ALDINE-WESTFIELD OVER HALLS BAYOU, NW CORNER

NW CORNER

FY2010 3/1/2010

8004-12-006

#### Year of Expenditure (YOE) Project Cost Information:

Total	Local	State	Federal	Fund Cat
\$1,893,373			\$1,893,373	ARRA
\$1			\$1	7
\$1,893,374			\$1,893,374	YOE Cost:

HARRIS CITY OF HOUSTON

LOCKWOOD DR

5014 **BENNINGTON** N-000612 **TIDWELL** FY2009 8/1/2009

WIDEN TO 4-LANE DIVIDED

#### Year of Expenditure (YOE) Project Cost Information:

Fund Cat	Federal	State	Local	Total
LOCAL			\$9,844,610	\$9,844,610
YOE Cost:			\$9,844,610	\$9,844,610

HARRIS TXDOT HOUSTON DISTRICT

LONGENBAUGH RD 0912-72-055 13990 AT BEAR CREEK

FY2008 4/1/2008 REPLACE BRIDGE (NBI# 12102AA0205001)

# Year of Expenditure (YOE) Project Cost Information:

YOE Cost:	\$337,792	\$42,224	\$42,224	\$422,240
6	\$337,792	\$42,224	\$42,224	\$422,240
Fund Cat	Federal	State	Local	lotal

**HARRIS** CITY OF PASADENA

> MAIN ST SH 225

13664 S051 SOUTHMORE FY2010

4/1/2010

7500 LF OF THREE LANES; ONE WAY STREET INCLUDING WATER, SEWER, DRAINAGE, SIDEWALKS AND TRAFFIC **SIGNALS** 

## Year of Expenditure (YOE) Project Cost Information:

	Fund Cat	Federal	State	Local	Total
	LOCAL			\$9,748,000	\$9,748,000
•	YOE Cost:			\$9,748,000	\$9,748,000

Houston-Galveston Area Council June 30, 2010

## **HOUSTON-GALVESTON MPO** 2011-2014 TRANSPORTATION IMPROVEMENT PROGRAM

PROGRESS FROM 2008-2011 TRANSPORTATION IMPROVEMENT PROGRAM

**HARRIS COUNTY PROJECTS** 

**SPONSOR** COUNTY STREET **CSJ NUMBER** FROM LIMIT MPO ID SPONSOR ID TO LIMIT **FISCAL YEAR** LET DATE

Grouped by County and Sorted by Street, CSJ Number and MPOID

PROJECT DESCRIPTION

CITY OF HOUSTON **HARRIS** 

MAIN ST

13678 MIDTOWN HOUSTON Implement market study findings for TOD in Midtown, and provide baseline data to meet public policy goals that can be used for proposed transit corridors in the region.

FY2008 9/1/2007

Year of Expenditure (YOE) Project Cost Information:

Fund Cat	Federal	State	Local	Total
LOCAL			\$200,000	\$200,000
YOE Cost:			\$200,000	\$200,000

HARRIS METRO CORRIDOR INTERMODAL FACILITY

MAIN ST 0912-72-048 13445 AT IH 10

FY2008 9/1/2007

Year of Expenditure (YOE) Project Cost Information:

Fund Cat	Federal	State	Local	Total
10	\$491,964			\$491,964
LOCAL CONT			\$19,678	\$19,678
YOE Cost:	\$491,964		\$19,678	\$511,642

HARRIS HARRIS COUNTY

MASON RD

13858 SCHIEL RD MAPLE VILLAGE DR

FY2009 9/1/2008

B30407

CONCRETE BLVD SECTION

Year of Expenditure (YOE) Project Cost Information:

_	YOE Cost:			\$2,890,249	\$2,890,249
_	LOCAL			\$2,890,249	\$2,890,249
	Fund Cat	Federal	State	Local	Total

**HARRIS** GREATER SOUTHEAST MANAGEMENT DISTRICT 0912-72-192 MCGOWEN ST

13660 SH 288

SCOTT ST

FY2010 4/1/2010 MCGOWAN PHASE PEDESTRIAN STREETSCAPE IMPROVEMENTS (RAMPS, SIDEWALKS, SHELTERS,

CONSTRUCT 2 NORTHBOUND LANES TO COMPLETE A 4-LANE

LANDSCAPING AND LIGHTING)

Year of Expenditure (YOE) Project Cost Information:

	Fund Cat	Federal	State	Local	Total
_	5	\$691,200		\$172,800	\$864,000
_	YOE Cost:	\$691,200		\$172,800	\$864,000

**HARRIS** MIDTOWN MANAGEMENT DISTRICT

0912-72-193 MCGOWEN ST 13659 SMITH ST

HAMILTON ST

FY2009 3/1/2009 MIDTOWN MASTER PLAN PHASE 4 (PE, DESIGN,

CONSTRUCTION OF PED/TRANSIT ACCESS IMPROVEMENTS)

Year of Expenditure (YOE) Project Cost Information:

_	Fund Cat	Federal	State	Local	Total
_	5	\$800,000		\$200,000	\$1,000,000
-	YOE Cost:	\$800,000		\$200,000	\$1,000,000

## 2011-2014 TRANSPORTATION IMPROVEMENT PROGRAM PROGRESS FROM 2008-2011 TRANSPORTATION IMPROVEMENT PROGRAM

COUNTY **SPONSOR CSJ NUMBER** STREET FROM LIMIT MPO ID SPONSOR ID TO LIMIT **FISCAL YEAR** LET DATE

**HARRIS COUNTY PROJECTS** 

Grouped by County and Sorted by Street, CSJ Number and MPOID

PROJECT DESCRIPTION

**HARRIS** CITY OF HOUSTON

MERCURY DR/OATES RD

5021 WALLISVILLE RD N-000625 N OF US 90 FY2009 6/30/2009

ROW ACQ, ENGR & CONSTRUCT OF TWO 24' CONCRETE ROADS W/ CURBS, SIDEWALKS, STREET LIGHTING &

NECESSARY UNDERGROUND UTILITIES.

## Year of Expenditure (YOE) Project Cost Information:

Total	Local	State	Federal	Fund Cat
\$3,504,972	\$3,504,972			LOCAL
\$3,504,972	\$3,504,972			YOE Cost:

HARRIS CITY OF HOUSTON

> MESA DR TIDWELL RD GREEN RIVER N 12/1/2008

WIDEN TO 4-LANE DIVIDED

## Year of Expenditure (YOE) Project Cost Information:

Fund Cat	Federal	State	Local	Total
UNKNOWN	\$7,424,000	\$1,856,000		\$9,280,000
YOE Cost:	\$7,424,000	\$1,856,000		\$9,280,000

**HARRIS METRO** 

5038

N-000680 FY2009

METRO SERVICE AREA

11476 VA VA LOW-INTEREST AUTOMOBILE LOANS FOR LOW-INCOME FAMILIES FOR EMPLOYMENT-RELATED TRANSPORTATION

WITHIN THE HOUSTON UZA

11/15/2007 FY2007

## Year of Expenditure (YOE) Project Cost Information:

	Fund Cat	Federal	State	Local	Total
	5316	\$120,000		\$470,000	\$590,000
_	YOE Cost:	\$120,000		\$470,000	\$590,000

**HARRIS METRO** 

11481

14322

METRO SERVICE AREA

VA VA

FY2009 8/1/2009 HARRIS COUNTY RIDES PROGRAM CONTINUATION AND

SERVICE EXPANSION

#### Year of Expenditure (YOE) Project Cost Information:

	Fund Cat	Federal	State	Local	Total
	5317	\$1,241,145	-	\$512,676	\$1,753,821
_	YOE Cost:	\$1,241,145		\$512,676	\$1,753,821

HARRIS **METRO** 

METRO SERVICE AREA

VA VA

FY2009 9/1/2008 40 FT HYBRID BUS ACQUISITION (FY 2009)

## Year of Expenditure (YOE) Project Cost Information:

_	Fund Cat	Federal	State	Local	Total
_	5307	\$4,014,065		\$822,158	\$4,836,223
-	YOE Cost:	\$4,014,065		\$822,158	\$4,836,223

Houston-Galveston Area Council

# **HOUSTON-GALVESTON MPO** 2011-2014 TRANSPORTATION IMPROVEMENT PROGRAM PROGRESS FROM 2008-2011 TRANSPORTATION IMPROVEMENT PROGRAM

**SPONSOR** COUNTY **CSJ NUMBER** STREET FROM LIMIT MPO ID SPONSOR ID TO LIMIT **FISCAL YEAR** LET DATE

**HARRIS COUNTY PROJECTS** 

Grouped by County and Sorted by Street, CSJ Number and MPOID

PROJECT DESCRIPTION

**HARRIS METRO** 

METRO SERVICE AREA

14328 VA

VA FY2009 9/1/2008

Year of Expenditure (YOE) Project Cost Information:

**Fund Cat** Federal State Local Total 5307 \$229,557 \$47,018 \$276,575 YOE Cost: \$229,557 \$47,018 \$276,575

ADA PARATRANSIT EXPENSE (FY 2009)

45 FT BUS ACQUISITION (FY 2009)

HARRIS **METRO** 

METRO SERVICE AREA

14331 VA VA

FY2009 9/1/2008

Year of Expenditure (YOE) Project Cost Information:

Fund Cat Federal State Local Total 5307 \$6,437,095 \$1,609,274 \$8,046,369 YOE Cost: \$6,437,095 \$1,609,274 \$8,046,369

**HARRIS METRO** 

METRO SERVICE AREA

VA

VA 9/1/2008 FY2009

14353

CAPITALIZED PREVENTATIVE MAINTENANCE - HISTORIC BUILDING (FY 2009)

Year of Expenditure (YOE) Project Cost Information:

**Fund Cat** Local Total Federal State \$2,673,665 \$668,416 \$3,342,081 5307 \$3,342,081 YOE Cost: \$2,673,665 \$668,416

**HARRIS METRO** 

METRO SERVICE AREA

14355 VA VA

FY2009 9/1/2008 CAPITALIZED PREVENTATIVE MAINTENANCE (FY 2009)

Year of Expenditure (YOE) Project Cost Information:

**Fund Cat** State Total Federal Local 5307 \$41.542.577 \$10.385.644 \$51.928.221 YOE Cost: \$41.542.577 \$10.385.644 \$51.928.221

HARRIS **METRO** 

METRO SERVICE AREA

VA VA

FY2008 9/1/2007 PASSENGER SHELTERS (FY 2008)

Year of Expenditure (YOE) Project Cost Information:

Fund Cat Federal State Local Total 5307 \$644,190 \$161,048 \$805,238 LOCAL \$400,000 \$400.000 YOE Cost: \$644,190 \$561,048 \$1,205,238

June 30, 2010

14405

# 2011-2014 TRANSPORTATION IMPROVEMENT PROGRAM PROGRESS FROM 2008-2011 TRANSPORTATION IMPROVEMENT PROGRAM

**HARRIS COUNTY PROJECTS** COUNTY **SPONSOR CSJ NUMBER** STREET Grouped by County and Sorted by Street, CSJ Number and MPOID FROM LIMIT MPO ID PROJECT DESCRIPTION SPONSOR ID TO LIMIT **FISCAL YEAR** LET DATE PASSENGER SHELTERS & LIGHTING (FY 2009) **HARRIS METRO** METRO SERVICE AREA 14406 VA VA FY2009 9/1/2008 Year of Expenditure (YOE) Project Cost Information: **Fund Cat** Federal State Local Total 5307 \$686,146 \$171,536 \$857,682 YOE Cost: \$686,146 \$171,536 \$857,682 HARRIS **METRO** RADIO REPLACEMENT METRO SERVICE AREA 14409 VA VA FY2009 9/1/2008 Year of Expenditure (YOE) Project Cost Information: Fund Cat Federal State Local Total 5307 \$7,468,484 \$1,867,121 \$9,335,605 YOE Cost: \$7,468,484 \$1,867,121 \$9,335,605 **HARRIS METRO** REGIONAL VANPOOL PROGRAM METRO SERVICE AREA 14540 VA VA 8/1/2008 FY2008 Year of Expenditure (YOE) Project Cost Information: **Fund Cat** Total Federal State Local \$298,543 \$1,825,978 5316 \$1,527,435 \$298,543 YOE Cost: \$1,527,435 \$1,825,978 **HARRIS METRO** FAMILY SERVICES WAYS TO WORK PROVIDE LOW-INTEREST AUTOMOBILE LOANS FOR LOW INCOME FAMILIES FOR METRO SERVICE AREA EMPLOYMENT-RELATED TRANSPORTATION, PLUS STAFFING 14646 VA VA FY2009 8/1/2009 Year of Expenditure (YOE) Project Cost Information: **Fund Cat** State Total Federal Local 5316 \$498.919 \$446.119 \$945.038 YOE Cost: \$498.919 \$446.119 \$945.038 HARRIS GAPS PROGRAM CONTINUATION **METRO** METRO SERVICE AREA 14652 VA VA FY2009 8/1/2009 Year of Expenditure (YOE) Project Cost Information: **Fund Cat** Federal State Local Total 5317 \$15,101 \$23,989 \$39,090

Houston-Galveston Area Council June 30, 2010

YOE Cost:

\$15,101

\$23,989

\$39,090

# 2011-2014 TRANSPORTATION IMPROVEMENT PROGRAM PROGRESS FROM 2008-2011 TRANSPORTATION IMPROVEMENT PROGRAM

COUNTY SPONSOR
CSJ NUMBER STREET
MPO ID FROM LIMIT
SPONSOR ID TO LIMIT
FISCAL YEAR LET DATE

**HARRIS COUNTY PROJECTS** 

Grouped by County and Sorted by Street, CSJ Number and MPOID

PROJECT DESCRIPTION

HARRIS METRO

0912-72-191 METRO SERVICE AREA

11428 VA 13 VA FY2009 9/1/2009 SIGNATURE BUS EXPRESS SERVICE ROUTES:

BELLAIRE/WESTHEIMER/GESSNER/TIDWELL INCLUDING

SHELTERS AND SIGNAGE

Year of Expenditure (YOE) Project Cost Information:

Total	Local	State	Federal	Fund Cat
\$2,940,437	\$588,087		\$2,352,350	5
\$7,840,813	\$1,568,163		\$6,272,650	7
\$10,781,250	\$2,156,250		\$8,625,000	YOE Cost:

HARRIS CITY OF HOUSTON
0912-71-700 MKT/SP RAILS TO TRAILS

7067 SHEPHARD DR N-000420-30-2 HOUSTON AVE FY2008 7/1/2008 CONSTRUCT MKT/SP RAILROAD (AKA NICHOLSON BIKEWAY/PEDESTRIAN TRAIL) HIKE AND BIKE TRAIL

Year of Expenditure (YOE) Project Cost Information:

	Fund Cat	Federal	State	Local	Total
_	9	\$3,640,000		\$910,000	\$4,550,000
	YOE Cost:	\$3,640,000		\$910,000	\$4,550,000

HARRIS CITY OF HOUSTON

0912-72-123 13562

MKT/SP RAILS TO TRAILS SHEPHERD DR

HOUSTON AVE

FY2008 7/1/2008

ADJUST UTILITIES

## Year of Expenditure (YOE) Project Cost Information:

Total	Local	State	Federal	Fund Cat
\$17,300	\$17,300			10
\$692	\$692			LOCAL CONT
\$17.992	\$17.992			YOE Cost:

HARRIS CITY OF HOUSTON

MONROE RD

118 FUQUA N-000711 BW 8 S FY2009 12/19/2008 ROW ACQUISITION AND ENGINEERING OF TWO 24' CONCRETE ROADS WITH CURBS, SIDEWALKS, UNDERGROUND UTILITIES

# Year of Expenditure (YOE) Project Cost Information:

REPLACE BRIDGE

_	Fund Cat	Federal	State	Local	Total
_	LOCAL			\$4,095,058	\$4,095,058
_	YOE Cost:			\$4,095,058	\$4,095,058

HARRIS TXDOT HOUSTON DISTRICT

0912-71-562 MOONSHINE HILL RD 9760 AT JORDON GULLY

IN CITY OF HOUSTON

FY2010 6/1/2010

Year of Expenditure (YOE) Project Cost Information:

	Fund Cat	Federal	State	Local	Total
_	6	\$427,648	\$53,456	\$53,456	\$534,560
	YOE Cost:	\$427,648	\$53,456	\$53,456	\$534,560

June 30, 2010

# 2011-2014 TRANSPORTATION IMPROVEMENT PROGRAM

PROGRESS FROM 2008-2011 TRANSPORTATION IMPROVEMENT PROGRAM **SPONSOR HARRIS COUNTY PROJECTS** COUNTY **CSJ NUMBER** STREET Grouped by County and Sorted by Street, CSJ Number and MPOID FROM LIMIT MPO ID PROJECT DESCRIPTION SPONSOR ID TO LIMIT **FISCAL YEAR** LET DATE **HARRIS** HARRIS COUNTY Reconstruct 2-lane asphalt to a 4-lane concrete, C&G w/SS blvd MUESCHKE RD 7764 1 MI N OF US 290 B30415 US 290 FY2008 2/19/2008 Year of Expenditure (YOE) Project Cost Information: Fund Cat Federal State Local Total LOCAL \$3,821,282 \$3,821,282 YOE Cost: \$3,821,282 \$3,821,282 HARRIS HARRIS COUNTY Reconstruct existing 2-lane asphalt to a 4-lane concrete, C&G w/SS MUFSCHKF RD 13868 SANDY HILL CIRCLE B30418 1 MI N OF US 290 FY2009 5/5/2009 Year of Expenditure (YOE) Project Cost Information: Fund Cat Federal State Local Total LOCAL \$6,600,000 \$6,600,000 YOE Cost: \$6,600,000 \$6,600,000 **HARRIS** CITY OF HOUSTON **EXTEND STREET** MUNN ST 0912-72-947 13523 DAMAREE LN **GELLHORN DR** N-000370 FY2009 6/1/2009 Year of Expenditure (YOE) Project Cost Information: Fund Cat Total Federal State Local \$200,000 \$1,000,000 10 \$800,000 LOCAL CONT \$40,000 \$40,000 YOE Cost: \$800,000 \$240,000 \$1,040,000 **HARRIS** CITY OF BAYTOWN TRAFFIC SIGNAL SYNCHRONIZATION 0912-72-153 N MAIN / AI FXANDER TEXAS AVE TO BAKER RD 10797 TEXAS AVE TO MCKINNEY FY2010 3/1/2010 Year of Expenditure (YOE) Project Cost Information: **Fund Cat** Total Federal State Local \$1,320,000 \$330,000 \$1,650,000 \$330,000 YOE Cost: \$1,320,000 \$1,650,000 **HARRIS** CITY OF HOUSTON ENGR, ROW ACQ & RECONSTRUCT OF EXISTING DIVIDED RDWY W/ CONCRETE PAVING, CURBS, SIDEWALKS, STREET N MAIN ST LIGHTING & UNDERGROUND UTILITIES 10045 AIRLINE DR N-000744 IH 45 FY2011 1/1/2009

Houston-Galveston Area Council June 30, 2010

Fund Cat

LOCAL

YOE Cost:

Year of Expenditure (YOE) Project Cost Information:

Federal

State

Local

\$6,432,000

\$6,432,000

Total

\$6.432.000

\$6.432.000

# **HOUSTON-GALVESTON MPO** 2011-2014 TRANSPORTATION IMPROVEMENT PROGRAM PROGRESS FROM 2008-2011 TRANSPORTATION IMPROVEMENT PROGRAM

COUNTY **CSJ NUMBER** MPO ID SPONSOR ID **FISCAL YEAR** LET DATE

**SPONSOR** STREET FROM LIMIT TO LIMIT

**HARRIS COUNTY PROJECTS** 

Grouped by County and Sorted by Street, CSJ Number and MPOID

PROJECT DESCRIPTION

TXDOT HOUSTON DISTRICT **HARRIS** 

0981-01-102 13412

FY2010

NASA PKWY

IH 45

SH 146 9/1/2009 INSTALL COMPUTERIZED TRANSPORTATION MANAGEMENT

**SYSTEM** 

Year of Expenditure (YOE) Project Cost Information:

**Fund Cat** Federal State Local Total \$3,528,000 \$882,000 \$4,410,000 YOE Cost: \$3,528,000 \$882,000 \$4,410,000

HARRIS TXDOT HOUSTON DISTRICT

0981-01-104 13032

FY2010

14390

NASA PKWY ANNAPOLIS DR TAYLOR BAYOU

FY2009 6/1/2009 RESOLVE PAVEMENT SETTLEMENT ISSUE

Year of Expenditure (YOE) Project Cost Information:

Fund Cat Federal State Local Total \$120,000 \$30,000 \$150,000 LOCAL CONT \$12,240 \$12,240 YOE Cost: \$120,000 \$30,000 \$12,240 \$162,240

BASE REPAIR, MILL AND OVERLAY

HARRIS CITY OF HOUSTON 0912-70-034 **NAVIGATION BLVD** 14684 LOCKWOOD DR

77TH ST

5/1/2010

Year of Expenditure (YOE) Project Cost Information:

**Fund Cat** Federal State Local Total **ARRA** \$995,000 \$995,000 LOCAL CONT \$248,338 \$248,338 YOE Cost: \$995,000 \$248,338 \$1,243,338

HARRIS METRO

**NORTH CORRIDOR** NORTHLINE MALL

**UH DOWNTOWN** 

FY2008 10/1/2007 METRO SOLUTIONS - NORTH CORRIDOR

Year of Expenditure (YOE) Project Cost Information:

	Fund Cat	Federal	State	Local	Total
	5309	\$10,000,000		\$10,000,000	\$20,000,000
•	YOE Cost:	\$10,000,000		\$10,000,000	\$20,000,000

# 2011-2014 TRANSPORTATION IMPROVEMENT PROGRAM PROGRESS FROM 2008-2011 TRANSPORTATION IMPROVEMENT PROGRAM

COUNTY SPONSOR
CSJ NUMBER STREET
MPO ID FROM LIMIT
SPONSOR ID TO LIMIT
FISCAL YEAR LET DATE

# HARRIS COUNTY PROJECTS

Grouped by County and Sorted by Street, CSJ Number and MPOID

PROJECT DESCRIPTION

HARRIS CITY OF HOUSTON

0912-71-802 OLD SPANISH TRAIL & GRIGGS RD

10343 SH 288 TO GRIGGS RD

OST TO CALHOUN

FY2010 12/1/2009

LANDSCAPE: OST/ALMEDA CORRIDORS REDEVELOPMENT

**AUTHORITY IN HOUSTON** 

Year of Expenditure (YOE) Project Cost Information:

Total	Local	State	Federal	Fund Cat
\$1,156,972			\$1,156,972	ARRA
\$289,243	\$289,243			9
\$1,446,215	\$289,243		\$1,156,972	YOE Cost:

REPLACE BRIDGE (NBI# 12102AA0223001)

HARRIS TXDOT HOUSTON DISTRICT
0912-72-041 OLD WASHINGTON ST
13989 AT MOUND CREEK

FY2008 4/1/2008

Year of Expenditure (YOE) Project Cost Information:

Fund Cat	Federal	State	Local	Total
6	\$182,208	\$22,776	\$22,776	\$227,760
YOE Cost:	\$182,208	\$22,776	\$22,776	\$227,760

HARRIS CITY OF HOUSTON

OREM W RD

12940 ALMEDA RD N-000602 TELEPHONE RD FY2009 6/1/2009 CONSTRUCT NEW 4-LANE CONCRETE BLVD SECTION W/

BRIDGES & DRAINAGE

Year of Expenditure (YOE) Project Cost Information:

_	Fund Cat	Federal	State	Local	Total
_	LOCAL			\$2,525,000	\$2,525,000
_	YOE Cost:			\$2,525,000	\$2,525,000

HARRIS CITY OF PASADENA

11049

S052

FY2008

PANSY ST OLD VISTA CRENSHAW 10/1/2007 WIDENING FROM OLD VISTA TO KEITH AND EXTEND FROM KEITH TO CRENSHAW CONSTRUCTING A 4-LANE DIVIDED BOULEVARD 7500 LF INCLUDING UTILITIES & DRAINAGE

Year of Expenditure (YOE) Project Cost Information:

_	Fund Cat	Federal	State	Local	Total
_	LOCAL			\$5,500,000	\$5,500,000
-	YOE Cost:			\$5,500,000	\$5,500,000

HARRIS TXDOT HOUSTON DISTRICT

0912-72-901 PARK AVE

14001 AT NO NAME BAYOU

FY2009 10/1/2008

REPLACE BRIDGE (NBI# 12102AA0142001)

#### Year of Expenditure (YOE) Project Cost Information:

_	Fund Cat	Federal	State	Local	Total
	6	\$405,850	\$50,731	\$50,731	\$507,313
	YOE Cost:	\$405,850	\$50,731	\$50,731	\$507,313

13879

B30416 FY2009

# HOUSTON-GALVESTON MPO

2011-2014 TRANSPORTATION IMPROVEMENT PROGRAM PROGRESS FROM 2008-2011 TRANSPORTATION IMPROVEMENT PROGRAM

HARRIS COUNTY PROJECTS

COUNTY SPONSOR
CSJ NUMBER STREET
MPO ID FROM LIMIT
SPONSOR ID TO LIMIT
FISCAL YEAR LET DATE

Grouped by County and Sorted by Street, CSJ Number and MPOID

PROJECT DESCRIPTION

HARRIS HARRIS COUNTY

PARK ROW BLVD RICEFIELD DR (400' W )

127 RICEFIELD DR (400' W ) B30032 BARKER CYPRESS RD

FY2009 3/24/2009

Year of Expenditure (YOE) Project Cost Information:

**SEWER** 

YOE Cost:			\$2,469,560	\$2,469,560
LOCAL			\$2.469.560	\$2,469,560
Fund Cat	Federal	State	Local	Total

HARRIS HARRIS COUNTY

PARK ROW BLVD WESTGREEN BLVD PRICE PLAZA DR 3/24/2009 RECONSTRUCT 2-LANE TO 4-LANE BLVD SECTION

CONSTRUCT 4-LANE CONCRETE BLVD SECTION W/ STORM

Year of Expenditure (YOE) Project Cost Information:

Total	Local	State	Federal	Fund Cat
\$1,255,404	\$1,255,404			LOCAL
\$1,255,404	\$1,255,404			YOE Cost:

HARRIS CITY OF HOUSTON

0912-71-792 PARK ROW BLVD

7744 SH 6 N-000723 ELDRIDGE FY2010 9/1/2009 CONSTRUCT 4-LANE DIVIDED ROADWAY

#### Year of Expenditure (YOE) Project Cost Information:

Fund Cat	Federal	State	Local	Total
7	\$5,071,500		\$1,267,875	\$6,339,375
10	\$1,600,000		\$400,000	\$2,000,000
LOCAL CONT			\$1,925,425	\$1,925,425
YOE Cost:	\$6,671,500		\$3,593,300	\$10,264,800

HARRIS CITY OF HOUSTON

PARKER RD

5017 AIRLINE

N-000620 HARDY TOLL RD

FY2009 6/17/2009

WIDEN TO 4-LANE DIVIDED

Year of Expenditure (YOE) Project Cost Information:

Fund Cat	Federal	State	Local	Total
LOCAL			\$5,950,000	\$5,950,000
YOE Cost:			\$5,950,000	\$5,950,000

HARRIS CITY OF PASADENA

PASADENA BLVD

PANSY AND RED BLUFF BURKE AND BW 8

FY2008 12/1/2007

RECONSTRUCT 4-LANE CONCRETE STREET WITH CURB & GUTTERS, TRAFFIC SIGNALS, DRAINAGE, WATER AND SEWER IMPROVEMENTS

Year of Expenditure (YOE) Project Cost Information:

_	Fund Cat	Federal	State	Local	Total
_	LOCAL			\$4,650,000	\$4,650,000
_	YOE Cost:			\$4,650,000	\$4,650,000

June 30, 2010

13662

S006

# 2011-2014 TRANSPORTATION IMPROVEMENT PROGRAM PROGRESS FROM 2008-2011 TRANSPORTATION IMPROVEMENT PROGRAM

PROGRESS FROM 2008-2011 TRANSPORTATION IMPROVEMENT PROGRAM **SPONSOR HARRIS COUNTY PROJECTS** COUNTY **CSJ NUMBER** STREET Grouped by County and Sorted by Street, CSJ Number and MPOID FROM LIMIT MPO ID PROJECT DESCRIPTION SPONSOR ID TO LIMIT **FISCAL YEAR** LET DATE WIDEN TO 4-LANE ASPHALT CONCRETE PAVEMENT W/ OPEN **HARRIS** HARRIS COUNTY DITCH, CLT & SIGNALS PERRY RD 2773 FM 1960 B40502 MILLS RD FY2009 7/1/2009 Year of Expenditure (YOE) Project Cost Information: Fund Cat Federal State Local Total LOCAL \$4,700,000 \$4,700,000 YOE Cost: \$4,700,000 \$4,700,000 **HARRIS** CITY OF HOUSTON ROW ACQUISITION, ENGINEERING & CONSTRUCTION OF TWO 24' CONCRETE ROADWAYS W/ CURBS, SIDEWALKS, STREET PINEMONT DR LIGHTING & UNDERGROUND UTILITIES 6059 T. C. JESTER N-000475 **ELLA BLVD** FY2010 2/17/2010 Year of Expenditure (YOE) Project Cost Information: Fund Cat Federal State Local Total LOCAL \$11,000,000 \$11,000,000 YOE Cost: \$11,000,000 \$11,000,000 **HARRIS** PORT OF HOUSTON AUTHORITY WIDEN TO 4 LANES, C & G, STORM SEWER AND **APPURTENANCES** PORT RD 0912-72-073 (PHASE 2) SH 146 7523 TODVILLE RD 3.11A FY2009 8/12/2009 Year of Expenditure (YOE) Project Cost Information: Fund Cat Total Federal State Local \$7,068,831 7 \$5,655,065 \$1,413,766 10 \$7,652,872 \$1,913,218 \$9,566,090 YOE Cost: \$13,307,937 \$3,326,984 \$16,634,921 **HARRIS** PORT OF HOUSTON AUTHORITY RAILROAD SIGNALS AND CROSSING AT PRIVATE SPURS ON TOTAL INDUSTRY AND POLY ONE INDUSTRY TRACKS 0912-72-221 PORT RD SH 146 14550 TODVILLE RD FY2010 9/29/2009 Year of Expenditure (YOE) Project Cost Information: Fund Cat Total Federal State Local 7 \$480,000 \$120,000 \$600,000 YOE Cost: \$480,000 \$120,000 \$600,000 **HARRIS** HARRIS COUNTY CONSTRUCT 4-LANE CONCRETE CURB AND GUTTER BLVD W/ STORM SEWERS QUEENSTON BLVD 7758 KIETH HARROW B30405 CLAY RD FY2009 10/7/2008 Year of Expenditure (YOE) Project Cost Information:

Houston-Galveston Area Council June 30, 2010

Federal

State

Local

\$4.070.057

\$4.070.057

Total

\$4.070.057

\$4.070.057

Fund Cat

LOCAL

YOE Cost:

13871

## **HOUSTON-GALVESTON MPO** 2011-2014 TRANSPORTATION IMPROVEMENT PROGRAM

PROGRESS FROM 2008-2011 TRANSPORTATION IMPROVEMENT PROGRAM

HARRIS COUNTY PROJECTS

**SPONSOR** COUNTY STREET **CSJ NUMBER** FROM LIMIT MPO ID SPONSOR ID TO LIMIT **FISCAL YEAR** LET DATE

Grouped by County and Sorted by Street, CSJ Number and MPOID

PROJECT DESCRIPTION

**HARRIS** HARRIS COUNTY

QUEENSTON BLVD

FM 529

B30401 LANGHAM CREEK

FY2008 3/4/2008

Year of Expenditure (YOE) Project Cost Information:

Fund Cat	Federal	State	Local	Total
LOCAL			\$2,000,000	\$2,000,000
YOF Cost			\$2,000,000	\$2 000 000

**RECONSTRUCT AND WIDEN TO 3-LANES** 

CONSTRUCT 4-LANE CONCRETE BLVD W/STORM SEWERS

HARRIS HARRIS COUNTY

0912-72-094 RAILROAD ST W 13763 SH 225 EB FR EXIT

B20507 CENTER ST IN DEER PARK

FY2009 9/1/2008

Year of Expenditure (YOE) Project Cost Information:

Total	Local	State	Federal	Fund Cat
\$1,500,000	\$1,500,000			10
\$122,400	\$122,400			LOCAL CONT
\$1,622,400	\$1,622,400			YOE Cost:

WIDEN TO 4-LANE BLVD SECTION

HARRIS HARRIS COUNTY

RICHEY RD E

13818 HARDY RD

ALDINE WESTFIELD RD B40403

FY2010 5/1/2010

Year of Expenditure (YOE) Project Cost Information:

_	Fund Cat	Federal	State	Local	Total
_	LOCAL			\$6,000,000	\$6,000,000
-	YOE Cost:			\$6,000,000	\$6,000,000

**HARRIS** HARRIS COUNTY

0912-71-809 SAN JACINTO ST, FRANKLIN ST, AUSTIN ST, CONGRES 10355

HARRIS COUNTY TRANSPORTATION PLAZA

CONSTRUCT PEDESTRIAN TUNNEL TO CONNECT NEW HARRIS COUNTY JURY ASSEMBLY BUILDING (CONCURRENT CONSTRUCT) TO EXISTING TUNNEL NETWORK AND **LANDSCAPING** 

FY2009 6/1/2009

Year of Expenditure (YOE) Project Cost Information:

Total	Local	State	Federal	Fund Cat
\$3,514,500	\$702,900		\$2,811,600	9
\$445,500	\$445,500			LOCAL CONT
\$3,960,000	\$1,148,400		\$2,811,600	YOE Cost:

OVERLAY EXISTING ASPHALT ROADWAY

**HARRIS** HARRIS COUNTY

SCARBOROUGH LN

SH 225

B20504 SOUTHMORE ST

11/1/2009 FY2011

Year of Expenditure (YOE) Project Cost Information:

_	Fund Cat	Federal	State	Local	Total
_	LOCAL			\$2,240,000	\$2,240,000
_	YOE Cost:			\$2,240,000	\$2,240,000

June 30, 2010

13598

# 2011-2014 TRANSPORTATION IMPROVEMENT PROGRAM PROGRESS FROM 2008-2011 TRANSPORTATION IMPROVEMENT PROGRAM

COUNTY SPONSOR
CSJ NUMBER STREET
MPO ID FROM LIMIT
SPONSOR ID TO LIMIT
FISCAL YEAR LET DATE

**HARRIS COUNTY PROJECTS** 

Grouped by County and Sorted by Street, CSJ Number and MPOID

PROJECT DESCRIPTION

**CONSTRUCT 4-LANE ROAD** 

HARRIS CITY OF HOUSTON

SCOTT ST OREM DR E

N-000825 ALMEDA GENOA RD

FY2010 12/9/2009

Year of Expenditure (YOE) Project Cost Information:

Total	Local	State	Federal	Fund Cat
\$4,600,000		\$920,000	\$3,680,000	UNKNOWN
\$4,600,000		\$920,000	\$3,680,000	YOE Cost:

CONSTRUCT DIRECT CONNECTOR

HARRIS TXDOT HOUSTON DISTRICT

0389-05-105 SH 146

7517 AT BNSF RR/PORT RD

3.10

136

FY2009 8/1/2009

Year of Expenditure (YOE) Project Cost Information:

Total	Local	State	Federal	Fund Cat
\$5,569,997		\$1,113,999	\$4,455,998	5
\$3,375,577		\$675,115	\$2,700,462	10
\$8,945,574		\$1,789,114	\$7,156,460	YOE Cost:

CONSTRUCT GRADE SEPARATION

HARRIS TXDOT HOUSTON DISTRICT

0389-05-106 SH 146

7514 AT RED BLUFF

3.4

FY2009 8/1/2009

Year of Expenditure (YOE) Project Cost Information:

Total	Local	State	Federal	Fund Cat
\$2,570,000		\$514,000	\$2,056,000	5
\$13,620,062		\$2,724,012	\$10,896,050	10
\$16,190,062		\$3,238,012	\$12,952,050	YOE Cost:

HARRIS TXDOT HOUSTON DISTRICT

AT CHOATE RD

0389-05-107 SH 146

7516 3.7

FY2009 8/1/2009

CONSTRUCT SH 146 GRADE SEPARATION OVER CHOATE ROAD

....

Year of Expenditure (YOE) Project Cost Information:

Total	Local	State	Federal	Fund Cat
\$1,093,441		\$218,688	\$874,753	5
\$7,851,564		\$1,570,313	\$6,281,251	10
\$8,945,005		\$1,789,001	\$7,156,004	YOE Cost:

Houston-Galveston Area Council

## **HOUSTON-GALVESTON MPO** 2011-2014 TRANSPORTATION IMPROVEMENT PROGRAM

PROGRESS FROM 2008-2011 TRANSPORTATION IMPROVEMENT PROGRAM

**HARRIS COUNTY PROJECTS** 

COUNTY **CSJ NUMBER** MPO ID SPONSOR ID **FISCAL YEAR**  **SPONSOR** STREET FROM LIMIT TO LIMIT LET DATE

Grouped by County and Sorted by Street, CSJ Number and MPOID

PROJECT DESCRIPTION

CITY OF LA PORTE **HARRIS** 

0389-05-108 SH 146

AT WHARTON WEEMS BLVD 13538

FY2009 8/1/2009

Year of Expenditure (YOE) Project Cost Information:

Fund Cat	Federal	State	Local	Total
1	\$323,200	\$80,800		\$404,000
10	\$1,460,250			\$1,460,250
YOE Cost:	\$1,783,450	\$80,800		\$1,864,250

GRADE SEPARATION (ONE GS FUNDED IN 0389-05-108 AND

CONSTRUCT DIRECT CONNECTOR AND BRAIDED RAMP

CONSTRUCT DIRECT CONNECTOR (RAMP E DC SB TO WB)

CONSTRUCT GRADE SEPARATION

**HARRIS** TXDOT HOUSTON DISTRICT 0389-05-109 SH 146

13840 AT WHARTON WEEMS BLVD

FY2009 8/1/2009

Year of Expenditure (YOE) Project Cost Information:

0389-05-109)

Total	Local	State	Federal	Fund Cat
\$6,436,000		\$643,600	\$5,792,400	8
\$8,564,000	\$8,564,000			LOCAL CONT
\$15,000,000	\$8,564,000	\$643,600	\$5,792,400	YOE Cost:

(RAMP B DC EB TO SB)

HARRIS TXDOT HOUSTON DISTRICT 0389-13-040 SH 146

EASTBOUND SP 330

SOUTHBOUND SH 146

FY2008 12/1/2007

113

Year of Expenditure (YOE) Project Cost Information:

	Fund Cat	Federal	State	Local	Total
	5	\$8,400,000	\$2,100,000		\$10,500,000
	7	\$2,964,686	\$741,172		\$3,705,858
_	YOE Cost:	\$11,364,686	\$2,841,172		\$14,205,858

**HARRIS** TXDOT HOUSTON DISTRICT

0389-13-052 SH 146

13599 AT SPUR 330

FY2010 2/1/2010

Year of Expenditure (YOE) Project Cost Information:

_	Fund Cat	Federal	State	Local	Total
_	ARRA	\$8,000,000			\$8,000,000
-	YOE Cost:	\$8,000,000			\$8,000,000

# 2011-2014 TRANSPORTATION IMPROVEMENT PROGRAM PROGRESS FROM 2008-2011 TRANSPORTATION IMPROVEMENT PROGRAM

COUNTY SPONSOR
CSJ NUMBER STREET
MPO ID FROM LIMIT
SPONSOR ID TO LIMIT

**HARRIS COUNTY PROJECTS** 

Grouped by County and Sorted by Street, CSJ Number and MPOID

PROJECT DESCRIPTION

LANDSCAPE DEVELOPMENT

HARRIS TXDOT HOUSTON DISTRICT

LET DATE

0502-01-201 SH 225

**FISCAL YEAR** 

14019 ALLEN-GENOA RD

SCARBOROUGH LN

FY2009 4/1/2009

Year of Expenditure (YOE) Project Cost Information:

Fund Cat	Federal	State	Local	Total
10	\$244,940	\$61,235		\$306,176
LOCAL CONT			\$3,600	\$3,600
YOE Cost:	\$244,940	\$61,235	\$3,600	\$309,776

IN CONCRETE PAVEMENT

FULL DEPTH CONCRETE REPAIR AND REPAIR OF SPALLING

HARRIS TXDOT HOUSTON DISTRICT

0502-01-203 SH 225

14131 SHELL OVERPASS

MILLER CUTOFF ROAD

FY2009 4/1/2009

Year of Expenditure (YOE) Project Cost Information:

Total	Local	State	Federal	Fund Cat
\$1,410,406		\$282,081	\$1,128,325	1
\$1,410,406		\$282,081	\$1,128,325	YOE Cost:

INSTALL HIGH MAST ILLUMINATION

HARRIS TXDOT HOUSTON DISTRICT

0502-01-204 SH 225

14132 IH 610

RICHEY RD

FY2008 1/1/2008

Year of Expenditure (YOE) Project Cost Information:

Total	Local	State	Federal	Fund Cat
\$1,664,000		\$332,800	\$1,331,200	1
\$1,664,000		\$332,800	\$1,331,200	YOE Cost:

HARRIS TXDOT HOUSTON DISTRICT

0598-01-072 SH 288

12862 2830' N OF BRAYS BAYOU

2100' S OF BRAYS BAYOU

FY2009 3/1/2010

RETAINING WALLS UNDER MAIN LANES (BY PERMIT)

Year of Expenditure (YOE) Project Cost Information:

Total	Local	State	Federal	Fund Cat
\$10,816,000	\$10,816,000			10
\$10,816,000	\$10,816,000			YOE Cost:

HARRIS TXDOT HOUSTON DISTRICT

0598-01-084 SH 288

14134

STATION 135+01.6 TO STATION 146+00

S OF BRAYS BAYOU BRIDGE

FY2008 9/1/2007

DRAINAGE IMPROVEMENTS (INLETS, EXTENSIONS AND DRAINS)

2. .. ......

Year of Expenditure (YOE) Project Cost Information:

Fund Cat	Federal	State	Local	Total
1	\$166,400	\$41,600		\$208,000
YOE Cost:	\$166,400	\$41,600		\$208,000

2011-2014 TRANSPORTATION IMPROVEMENT PROGRAM PROGRESS FROM 2008-2011 TRANSPORTATION IMPROVEMENT PROGRAM

**HARRIS COUNTY PROJECTS** 

**SPONSOR** COUNTY **CSJ NUMBER** STREET FROM LIMIT MPO ID SPONSOR ID TO LIMIT **FISCAL YEAR** LET DATE

Grouped by County and Sorted by Street, CSJ Number and MPOID

PROJECT DESCRIPTION

**HARRIS** TXDOT HOUSTON DISTRICT

0598-01-085 SH 288 13807 AT IH 610 TRAFFIC SYSTEM MANAGEMENT IMPROVEMENTS AT TEXAS MEDICAL CENTER: ADD EXIT RAMP ON IH 610 BEFORE ALMEDA ROAD; REALIGN EXISTING CONNECTOR & ADD

**ENTRANCE RAMP ON SH 288** 

FY2009 12/1/2008

Year of Expenditure (YOE) Project Cost Information:

Fund Cat Federal State Local Total 10 \$2,778,640 \$694,660 \$3,473,300 YOE Cost: \$2,778,640 \$694,660 \$3,473,300

HARRIS TXDOT HOUSTON DISTRICT

0598-01-086

SH 288

13808 RAMP A AT N MACGREGOR RAMP B AT HOLCOMBE

FY2009 12/1/2008 TRAFFIC SYSTEM MANAGEMENT IMPROVEMENTS: WIDEN

**EXISTING RAMPS TO TWO LANES** 

Year of Expenditure (YOE) Project Cost Information:

Fund Cat Federal State Local Total \$2,176,000 \$544,000 \$2,720,000 YOE Cost: \$2,176,000 \$544,000 \$2,720,000

AT GRADE TSM IMPROVEMENTS

**HARRIS** TXDOT HOUSTON DISTRICT

0598-01-089 SH 288 AT BW 8 14585

FY2009 8/1/2009

Year of Expenditure (YOE) Project Cost Information:

Fund Cat Total Federal State Local **ARRA** \$2,500,000 \$2,500,000 YOE Cost: \$2,500,000 \$2,500,000

**HARRIS** TXDOT HOUSTON DISTRICT

0051-06-017 SH<sub>3</sub> 13882 IH 45 S

RICHEY ST

FY2009 2/1/2009 FULL DEPTH CONCRETE REPAIR, PLANING AND ASPHALT

**OVERLAY** 

Year of Expenditure (YOE) Project Cost Information:

**Fund Cat** Total Federal State Local \$665,600 \$166,400 \$832.000 1 YOE Cost: \$665,600 \$166,400 \$832.000

WIDEN TO 6-LANE DIVIDED W/ CURB & GUTTER

**HARRIS** TXDOT HOUSTON DISTRICT

0178-01-026 **SH 35** 

0.108 MI N OF BRAZORIA C/L AT BW8 7026

> BRAZORIA C/L 12/1/2009

> > Year of Expenditure (YOE) Project Cost Information:

**Fund Cat** Federal State Local Total PROP-14 \$802,000 \$802,000 \$802,000 \$802,000 YOE Cost:

June 30, 2010

FY2010

2011-2014 TRANSPORTATION IMPROVEMENT PROGRAM PROGRESS FROM 2008-2011 TRANSPORTATION IMPROVEMENT PROGRAM

**HARRIS COUNTY PROJECTS** 

**SPONSOR** COUNTY **CSJ NUMBER** STREET FROM LIMIT MPO ID SPONSOR ID TO LIMIT **FISCAL YEAR** LET DATE

Grouped by County and Sorted by Street, CSJ Number and MPOID

PROJECT DESCRIPTION

**HARRIS** TXDOT HOUSTON DISTRICT

1685-05-091

13658

S058

FY2009

13902 717.8' S OF MEMORIAL DR

SCHILLER RD

FY2008 1/1/2008 PLANING, ONE COURSE SURFACE TREATMENT, ACP

**OVERLAY WITH PAVEMENT MARKINGS** 

Year of Expenditure (YOE) Project Cost Information:

Fund Cat Federal State Local Total \$2,971,904 \$742,976 \$3,714,880 YOE Cost: \$2,971,904 \$742,976 \$3,714,880

**HARRIS** CITY OF PASADENA

10/1/2008

SHAVER ST SH 225 SOUTHMORE

RECONSTRUCT 3-LANE CONCRETE BLVD W/ C&G, SEWER, DRAINAGE, SIDEWALKS AND TRAFFIC SIGNALS

Year of Expenditure (YOE) Project Cost Information:

Fund Cat Federal State Local Total LOCAL \$7,100,000 \$7,100,000 YOE Cost: \$7,100,000 \$7,100,000

**HARRIS** CITY OF HOUSTON

SHAVER ST S

IH 45 11863 SH<sub>3</sub> N-000582 FY2010 10/1/2009 ROW ACQUISITION AND ENGINEERING OF TWO 33 FOOT-WIDE CONCRETE ROADS WITH CURBS SIDEWALKS AND NECESSARY UNDERGROUND UTILITIES TXDOT MANAGED SEE M-0582 FOR DRAINAGE FUNDING

Year of Expenditure (YOE) Project Cost Information:

Fund Cat Total Federal State Local LOCAL \$1,600,000 \$1,600,000 YOE Cost: \$1,600,000 \$1,600,000

**HARRIS** CITY OF HOUSTON

0912-70-024 14670

13872

SHEPHERD DR **IH 10 W** 

MEMORIAL DR

FY2010 5/1/2010 MILL AND OVERLAY

Year of Expenditure (YOE) Project Cost Information:

**Fund Cat** Total Federal State Local **ARRA** \$361.040 \$361.040 YOE Cost: \$361.040 \$361.040

**HARRIS** HARRIS COUNTY

SKINNER RD

SPRING CYPRESS RD

B30208 JARVIS RD FY2009 11/18/2008

WIDEN TO 4-LANE CONCRETE BLVD SECTION

Year of Expenditure (YOE) Project Cost Information:

**Fund Cat** Federal State Local Total LOCAL \$2,038,393 \$2,038,393 \$2,038,393 \$2,038,393 YOE Cost:

Houston-Galveston Area Council

12988

# HOUSTON-GALVESTON MPO

2011-2014 TRANSPORTATION IMPROVEMENT PROGRAM PROGRESS FROM 2008-2011 TRANSPORTATION IMPROVEMENT PROGRAM

SPONSOR HARRIS COUNTY PROJECTS

COUNTY SPONSOR
CSJ NUMBER STREET
MPO ID FROM LIMIT
SPONSOR ID TO LIMIT
FISCAL YEAR LET DATE

Grouped by County and Sorted by Street, CSJ Number and MPOID

PROJECT DESCRIPTION

HARRIS METRO

SOUTHEAST CORRIDOR

IH 45 @ CAPITAL

PALM CENTER

FY2008 10/1/2007

METRO SOLUTIONS SOUTHEAST CORRIDOR (FY 2008)

RECONSTRUCT AND WIDEN 4-LANE ROADWAY TO 5-LANE INCLUDING DRAINAGE, WATER, SEWER, TRAFFIC SIGNAL

UPGRADES, 2-WAY LEFT TURN LANE, SIDEWALKS

Year of Expenditure (YOE) Project Cost Information:

 Fund Cat
 Federal
 State
 Local
 Total

 5309
 \$5,000,000
 -- \$5,000,000
 \$10,000,000

 YOE Cost:
 \$5,000,000
 -- \$5,000,000
 \$10,000,000

HARRIS HARRIS COUNTY

SOUTHMORE ST

11055 RICHEY RD

B20505/S041 500' E OF JOHNSON RD

FY2010 4/1/2010

Year of Expenditure (YOE) Project Cost Information:

 Fund Cat
 Federal
 State
 Local
 Total

 LOCAL
 -- -- \$6,800,000
 \$6,800,000

 YOE Cost:
 -- -- \$6,800,000
 \$6,800,000

LANDSCAPE DEVELOPMENT

HARRIS TXDOT HOUSTON DISTRICT

0110-07-021

SP 261

14013 TIDWELL RD

IH 45

FY2008 9/1/2007

Year of Expenditure (YOE) Project Cost Information:

 Fund Cat
 Federal
 State
 Local
 Total

 10
 \$374,400
 \$93,600
 -- \$468,000

 YOE Cost:
 \$374,400
 \$93,600
 -- \$468,000

HARRIS TXDOT HOUSTON DISTRICT

0912-00-343

SP 527 & US 59

14032

SP 527

US 90A FY2008 9/1/2007 LANDSCAPE DEVELOPMENT

Year of Expenditure (YOE) Project Cost Information:

 Fund Cat
 Federal
 State
 Local
 Total

 10
 \$2,246,400
 \$561,600
 -- \$2,808,000

 YOE Cost:
 \$2,246,400
 \$561,600
 -- \$2,808,000

WIDEN TO 4-LANE CURB AND GUTTER

HARRIS CITY OF STAFFORD

0912-72-246 STAFFORD RD/STAFFORDSHIRE RD

14660 BW 8

FORT BEND C/L

FY2010 3/1/2010

Year of Expenditure (YOE) Project Cost Information:

 Fund Cat
 Federal
 State
 Local
 Total

 LOCAL
 -- -- \$2,400,000
 \$2,400,000

 YOE Cost:
 -- -- \$2,400,000
 \$2,400,000

June 30, 2010

# 2011-2014 TRANSPORTATION IMPROVEMENT PROGRAM PROGRESS FROM 2008-2011 TRANSPORTATION IMPROVEMENT PROGRAM

**SPONSOR HARRIS COUNTY PROJECTS** COUNTY **CSJ NUMBER** STREET Grouped by County and Sorted by Street, CSJ Number and MPOID FROM LIMIT MPO ID PROJECT DESCRIPTION SPONSOR ID TO LIMIT **FISCAL YEAR** LET DATE DESIGN AND CONSTRUCT 2-LANE SOUTHBOUND ROADWAY **HARRIS** CITY OF PASADENA AND DRAINAGE STRAWBERRY RD 11024 FAIRMONT PKWY GENOA-RED BLUFF FY2008 10/31/2007 Year of Expenditure (YOE) Project Cost Information: **Fund Cat** Federal State Local Total LOCAL \$7,884,000 \$7,884,000 YOE Cost: \$7,884,000 \$7,884,000 HARRIS CITY OF PASADENA **OVERLAY** STRAWBERRY RD 11033 HOUSTON ST **CHERRYBROOK** FY2008 10/1/2007 Year of Expenditure (YOE) Project Cost Information: Fund Cat Federal State Local Total LOCAL \$5,668,000 \$5,668,000 YOE Cost: \$5,668,000 \$5,668,000 **HARRIS** HARRIS COUNTY **CONSTRUCT 4-LANE UNDIVIDED** T C JESTER BLVD CYPRESSWOOD DR 143 IVY FALLS DR B40407 FY2008 12/18/2007 Year of Expenditure (YOE) Project Cost Information: Fund Cat Total Federal State Local \$4,989,243 \$4,989,243 LOCAL \$4,989,243 YOE Cost: \$4,989,243 **HARRIS** HARRIS COUNTY CONSTRUCT 4-LANE BLVD SECTION W/ OFF-SITE DETENTION T C JESTER BLVD 14521 SPRING CYPRESS RD B40512 CENTER COURT DR FY2008 5/1/2008 Year of Expenditure (YOE) Project Cost Information: **Fund Cat** Federal State Total Local LOCAL \$3,484,500 \$3.484.500 YOE Cost: \$3,484,500 \$3.484.500 **HARRIS** CITY OF HOUSTON WEST HOUSTON ON-STREET BIKEWAY NETWORK: PHASE 2 0912-71-655 TERRY HERSHEY PARK **ENCLAVE PKWY** 6085 N-000420-19A-2 S OF IH 10 FY2008 12/1/2007 Year of Expenditure (YOE) Project Cost Information: Fund Cat Federal State Local Total \$1,231,050 \$984,840 \$246,210

Houston-Galveston Area Council June 30, 2010

YOE Cost:

\$984,840

\$246,210

\$1,231,050

2011-2014 TRANSPORTATION IMPROVEMENT PROGRAM PROGRESS FROM 2008-2011 TRANSPORTATION IMPROVEMENT PROGRAM

**HARRIS COUNTY PROJECTS** 

COUNTY SPONSOR
CSJ NUMBER STREET
MPO ID FROM LIMIT
SPONSOR ID TO LIMIT
FISCAL YEAR LET DATE

Grouped by County and Sorted by Street, CSJ Number and MPOID

PROJECT DESCRIPTION

TEXAS AVENUE STREETSCAPE

HARRIS CITY OF BAYTOWN

0912-70-009 TEXAS AVENUE IN BAYTOWN

13533 PRUETT ST

COMMERCE ST

FY2010 9/1/2009

Year of Expenditure (YOE) Project Cost Information:

Total	Local	State	Federal	Fund Cat
\$693,000			\$693,000	10
\$86,530	\$86,530			LOCAL CONT
\$779.530	\$86.530		\$693,000	YOE Cost:

CONSTRUCT PEDESTRIAN / BICYCLE TRAIL

HARRIS GREATER SOUTHEAST MANAGEMENT DISTRICT

THIRD WARD HIKE & BIKE TRAIL

13524 VA

0912-72-069

VA

FY2008 9/1/2007

Year of Expenditure (YOE) Project Cost Information:

Total	Local	State	Federal	Fund Cat
\$750,000	\$150,000		\$600,000	10
\$30,000	\$30,000			LOCAL CONT
\$780,000	\$180,000		\$600,000	YOE Cost:

HARRIS COUNTY

THOMPSON RD ELLIS SCHOOL RD

14233 ELLIS SCH B20403 SH 330 FY2011 12/1/2009 CONSTRUCT 5-LANE CONCRETE SECTION W/CURB & GUTTER AND STORM SEWER

Year of Expenditure (YOE) Project Cost Information:

_	Fund Cat	Federal	State	Local	Total
_	LOCAL			\$8,200,000	\$8,200,000
-	YOE Cost:			\$8,200,000	\$8,200,000

HARRIS HARRIS COUNTY

TUCKERTON RD

7653 SUNNY RIDGE DR B30209 POINT PARK DR

FY2009 9/1/2008

CONSTRUCT CONCRETE PAVEMENT TO COMPLETE 2-LANE

PAVEMENT SECTION

Year of Expenditure (YOE) Project Cost Information:

	Fund Cat	Federal	State	Local	Total
_	LOCAL			\$979,284	\$979,284
_	YOE Cost:			\$979,284	\$979,284

HARRIS HARRIS COUNTY

TUCKERTON RD
POINT PARK DR
HUFFMEISTER RD

construct the second half (2-eastbound lanes) of a concrete curb and gutter boulevard to complete the full boulevard section

B30504 HUFFMEIS FY2009 11/4/2008

Year of Expenditure (YOE) Project Cost Information:

=	YOE Cost:			\$616,117	\$616,117
	LOCAL			\$616,117	\$616,117
_	Fund Cat	Federal	State	Local	Total

June 30, 2010

14234

## 2011-2014 TRANSPORTATION IMPROVEMENT PROGRAM PROGRESS FROM 2008-2011 TRANSPORTATION IMPROVEMENT PROGRAM

COUNTY **SPONSOR CSJ NUMBER** STREET MPO ID FROM LIMIT SPONSOR ID TO LIMIT **FISCAL YEAR** LET DATE

14235

B30505

FY2009

**HARRIS COUNTY PROJECTS** 

Grouped by County and Sorted by Street, CSJ Number and MPOID

REPLACE BRIDGE

PROJECT DESCRIPTION

**HARRIS** HARRIS COUNTY

TUCKERTON RD

**TELGE RD** SUNNY RIDGE 5/19/2009

construct the second half (2-westbound lanes) of a concrete curb and gutter boulevard to complete the full boulevard section

Year of Expenditure (YOE) Project Cost Information:

**Fund Cat** Federal State Local Total LOCAL \$1,037,296 \$1,037,296 YOE Cost: \$1,037,296 \$1,037,296

HARRIS TXDOT HOUSTON DISTRICT

0912-71-406 TURNEY RD 1668 AT HALLS BAYOU

FY2008 2/1/2008

Year of Expenditure (YOE) Project Cost Information:

**Fund Cat** Federal State Local Total \$332,800 \$83,200 \$416,000 YOE Cost: \$332,800 \$83,200 \$416,000

**HARRIS METRO** METRO SOLUTIONS UNIVERSITY CORRIDOR (FY 2008)

> UNIVERSITY CORRIDOR HILLCROFT TRANSIT CENTER

EASTWOOD TRANSIT CENTER

FY2008 10/1/2007

12989

Year of Expenditure (YOE) Project Cost Information:

l	Tota	Local	State	Federal	Fund Cat
	\$6,146,971	\$1,229,394		\$4,917,577	5307
1	\$3,000,000	\$1,500,000		\$1,500,000	5309
-	\$9,146,971	\$2,729,394		\$6,417,577	YOE Cost:

**HARRIS METRO** METRO SOLUTIONS - UNIVERSITY CORRIDOR (DEIS)

UNIVERSITY CORRIDOR

14394 HILLCROFT TRANSIT CENTER EASTWOOD TRANSIT CENTER 5.1

10/1/2008 FY2009

Year of Expenditure (YOE) Project Cost Information:

Fund Cat	Federal	State	Local	Total
5307	\$1,271,358		\$317,840	\$1,589,198
LOCAL			\$115,742,803	\$115,742,803
YOE Cost:	\$1,271,358		\$116,060,643	\$117,332,001

Houston-Galveston Area Council June 30, 2010

2011-2014 TRANSPORTATION IMPROVEMENT PROGRAM PROGRESS FROM 2008-2011 TRANSPORTATION IMPROVEMENT PROGRAM

HARRIS COUNTY PROJECTS

COUNTY SPONSOR
CSJ NUMBER STREET
MPO ID FROM LIMIT
SPONSOR ID TO LIMIT
FISCAL YEAR LET DATE

Grouped by County and Sorted by Street, CSJ Number and MPOID

PROJECT DESCRIPTION

HARRIS UPPER KIRBY DISTRICT

0912-72-237 UPPER KIRBY MANAGEMENT DISTRICT

14617 VA VA

FY2010 2/1/2010

Year of Expenditure (YOE) Project Cost Information:

Total	Local	State	Federal	Fund Cat
\$5,000,000			\$5,000,000	ARRA
\$492,165	\$492,165			LOCAL CONT
\$5,492,165	\$492,165		\$5,000,000	YOE Cost:

METRO SOLUTIONS UPTOWN CORRIDOR (FY 2008)

UPPER KIRBY PED/TRANSIT CONNECTION IMPROVEMENTS

HARRIS METRO

**UPTOWN CORRIDOR** 

14425 NORTHWEST TRANSIT CENTER

WESTPARK

FY2008 10/1/2007

Year of Expenditure (YOE) Project Cost Information:

Fund Cat	Federal	State	Local	Total
LOCAL			\$5,000,000	\$5,000,000
YOE Cost:			\$5,000,000	\$5,000,000

HARRIS UPTOWN HOUSTON DISTRICT

0912-72-152 UPTOWN HOUSTON 11011 VARIOUS

UPT-14

FY2008 9/1/2007

UPTOWN INTERSECTION AND SIGNALIZATION IMPROVEMENTS

Year of Expenditure (YOE) Project Cost Information:

 Fund Cat	Federal	State	Local	Total
5	\$1,471,400		\$367,850	\$1,839,250
YOE Cost:	\$1,471,400		\$367,850	\$1,839,250

HARRIS UPTOWN HOUSTON DISTRICT

0912-72-194 UPTOWN HOUSTON

13801 VA VA FY2010 9/1/2009 INSTALL TRAFFIC MANAGEMENT OPERATIONS EQUIPMENT: PHASE 2

Year of Expenditure (YOE) Project Cost Information:

	Fund Cat	Federal	State	Local	Total
_	5	\$1,157,625		\$1,157,625	\$2,315,250
_	YOE Cost:	\$1,157,625		\$1,157,625	\$2,315,250

HARRIS UPTOWN HOUSTON DISTRICT

0912-72-207 UPTOWN HOUSTON

11486 VA VA

FY2010 2/1/2010

PEDESTRIAN/TRANSIT CONNECTION IMPROVEMENTS

Year of Expenditure (YOE) Project Cost Information:

Fund Cat	Federal	State	Local	Total
ARRA	\$5,000,000			\$5,000,000
LOCAL CONT			\$17,739,821	\$17,739,821
YOE Cost:	\$5,000,000		\$17,739,821	\$22,739,821

June 30, 2010

# 2011-2014 TRANSPORTATION IMPROVEMENT PROGRAM PROGRESS FROM 2008-2011 TRANSPORTATION IMPROVEMENT PROGRAM

COUNTY SPONSOR
CSJ NUMBER STREET
MPO ID FROM LIMIT
SPONSOR ID TO LIMIT
FISCAL YEAR LET DATE

**HARRIS COUNTY PROJECTS** 

Grouped by County and Sorted by Street, CSJ Number and MPOID

PROJECT DESCRIPTION

HARRIS TXDOT HOUSTON DISTRICT

0050-08-081 US 290 14011 WRIGHT RD

FY2009

FY2008

FY2010

BW 8 4/1/2009

#### Year of Expenditure (YOE) Project Cost Information:

Fund Cat	Federal	State	Local	Total
10	\$108,160	\$27,040		\$135,200
YOE Cost:	\$108,160	\$27,040		\$135,200

HARRIS TXDOT HOUSTON DISTRICT

0050-08-083 US 290 12822 AT FM 1960

10/1/2007

EXTENSION OF RIGHT TURN LANE AND ADD SHOULDERS AT VARIOUS LOCATIONS ON US 290

LANDSCAPE DEVELOPMENT (MATERIAL PURCHASE)

## Year of Expenditure (YOE) Project Cost Information:

Fund Cat	Federal	State	Local	Total
1	\$210,496	\$52,624		\$263,120
YOE Cost:	\$210,496	\$52,624		\$263,120

HARRIS TXDOT HOUSTON DISTRICT

10/1/2009

0050-08-085 US 290 14122 FM 529 JONES RD TSM IMPROVEMENTS AT VARIOUS LOCATIONS ADD U-TNS &

AUX LNS,

TRAFFIC MEDIAN MODIFICATIONS, PV MKS, TS, W/DRAINAGE

Year of Expenditure (YOE) Project Cost Information:

	Fund Cat	Federal	State	Local	Total
	1	\$832,000	\$208,000		\$1,040,000
_	YOE Cost:	\$832,000	\$208,000		\$1,040,000

HARRIS TXDOT HOUSTON DISTRICT

0050-08-088 US 290 14562 SH 6 FM 529 FY2009 4/1/2009 CRACK & SPALL REPAIR, FULL DEPTH CONCRETE REPAIR (IN SECTIONS)

Year of Expenditure (YOE) Project Cost Information:

Total	Local	State	Federal	Fund Cat
\$192,000		\$192,000		1
\$192,000		\$192,000		YOE Cost:

HARRIS TXDOT HOUSTON DISTRICT

10/1/2009

0050-09-059 US 290 7030 AT 34TH ST

FY2010

TSM IMPROVEMENTS AT VARIOUS LOCATIONS ADD U-TNS & AUX LNS.

RELOCATE RAMP, TRAFFIC MEDIAN MODS, PV

MKS,TS,W/DRAINAGE

Year of Expenditure (YOE) Project Cost Information:

Total	Local	State	Federal	Fund Cat
\$659,360		\$659,360		1
\$1,866,000	\$1,866,000			LOCAL CONT
\$2,525,360	\$1,866,000	\$659,360		YOE Cost:

Houston-Galveston Area Council

FY2010

# **HOUSTON-GALVESTON MPO**

2011-2014 TRANSPORTATION IMPROVEMENT PROGRAM PROGRESS FROM 2008-2011 TRANSPORTATION IMPROVEMENT PROGRAM

**HARRIS COUNTY PROJECTS** 

**SPONSOR** COUNTY **CSJ NUMBER** STREET FROM LIMIT MPO ID SPONSOR ID TO LIMIT **FISCAL YEAR** LET DATE

Grouped by County and Sorted by Street, CSJ Number and MPOID

PROJECT DESCRIPTION

**HARRIS** TXDOT HOUSTON DISTRICT

10/1/2009

0050-09-073 US 290 14123 IH 610 FM 529 TSM IMPROVEMENTS AT VARIOUS LOCATIONS ADD U-TNS &

EDGE DRAINS, ACP OVERLAY AND PAVEMENT MARKINGS

AUX LNS.

TRAFFIC MEDIAN MODIFICATIONS, PV MKS, TS, W/DRAINAGE

Year of Expenditure (YOE) Project Cost Information:

**Fund Cat** Federal State Local Total \$832,000 \$208,000 \$1,040,000 YOE Cost: \$832,000 \$208,000 \$1,040,000

HARRIS TXDOT HOUSTON DISTRICT

US 290 0114-12-006 13885 WALLER C/L

0.532 MI E OF BADTKE RD

FY2008 1/1/2008

Year of Expenditure (YOE) Project Cost Information:

Fund Cat Federal State Local Total \$6,323,200 \$1,580,800 \$7,904,000 YOE Cost: \$6,323,200 \$1,580,800 \$7,904,000

LANDSCAPE DEVELOPMENT

**HARRIS** TXDOT HOUSTON DISTRICT

0912-70-013 US 59 N

WILL CLAYTON PARKWAY 14035

IH 45

1/1/2009 FY2009

Year of Expenditure (YOE) Project Cost Information:

 Fund Cat	Federal	State	Local	Total
10	\$995,072	\$248,768		\$1,243,840
YOE Cost:	\$995,072	\$248,768		\$1,243,840

**HARRIS** TXDOT HOUSTON DISTRICT

6/1/2010

0028-01-092 US 90 13909 MESA DR W OF BW 8

FY2010

14120

FY2010

BASE REPAIR, ONE COURSE SURFACE TREATMENT, PAVEMENT,

UNDERSEAL. OVERLAY AND PAVEMENT MARKINGS

Year of Expenditure (YOE) Project Cost Information:

Fund Cat	Federal	State	Local	Total
1	\$2,941,952	\$735,488		\$3,677,440
LOCAL CONT			\$1,015,966	\$1,015,966
YOE Cost:	\$2,941,952	\$735,488	\$1,015,966	\$4,693,406

**HARRIS** TXDOT HOUSTON DISTRICT 0028-02-084 US 90

> BW 8 FM 2100 9/1/2009

FULL DEPTH CONCRETE REPAIR AND REPAIR OF SPALLING IN CONCRETE PAVEMENT

Year of Expenditure (YOE) Project Cost Information:

_	Fund Cat	Federal	State	Local	Total
_	1	\$2,007,449	\$501,862		\$2,509,312
-	YOE Cost:	\$2,007,449	\$501,862		\$2,509,312

June 30, 2010

## 2011-2014 TRANSPORTATION IMPROVEMENT PROGRAM PROGRESS FROM 2008-2011 TRANSPORTATION IMPROVEMENT PROGRAM

COUNTY **SPONSOR CSJ NUMBER** STREET FROM LIMIT MPO ID SPONSOR ID TO LIMIT **FISCAL YEAR** LET DATE

**HARRIS COUNTY PROJECTS** 

Grouped by County and Sorted by Street, CSJ Number and MPOID

PROJECT DESCRIPTION

IN CONCRETE PAVEMENT

TXDOT HOUSTON DISTRICT **HARRIS** 

0028-02-085 US 90

14121 **BOHEMIAN HALL RD** 

LIBERTY COUNTY LINE

FY2010 9/1/2009

Year of Expenditure (YOE) Project Cost Information:

Total	Local	State	Federal	Fund Cat
\$639,225		\$127,845	\$511,380	1
\$193,952	\$193,952			LOCAL CONT
\$833,177	\$193,952	\$127,845	\$511,380	YOE Cost:

**HARRIS** TXDOT HOUSTON DISTRICT

0028-02-087 US 90

14576 W OF KRENEK RD

E OF RUNNENBERG RD

FY2009 4/1/2009

Year of Expenditure (YOE) Project Cost Information:

Total	Local	State	Federal	Fund Cat	
\$700,000		\$700,000		1	
\$700,000		\$700,000		YOE Cost:	

HARRIS **METRO** VA

11478 VA

VA

12/3/2007 FY2008

YELLOW CAB CONVERSION OF 30 DODGE CARAVAN VANS FOR WHEELCHAIR ACCESSIBILITY

1 ---1

T-4-1

MILL, SEAL COAT, BASE REPAIR AND ACP OVERLAY

FULL DEPTH CONCRETE REPAIR AND REPAIR OF SPALLING

Year of Expenditure (YOE) Project Cost Information:

_	Fund Cat	Federal	State	Local	Total
_	5317	\$284,250		\$480,909	\$765,159
_	YOE Cost:	\$284,250		\$480,909	\$765,159

**HARRIS METRO** VA

VA 11488 VA

FY2008 10/1/2007 FIXED GUIDEWAY MODERNIZATION (FY 2008)

Year of Expenditure (YOE) Project Cost Information:

C----

Cond Cat

Total	Local	State	Federal	Fund Cat
\$773,750	\$154,750		\$619,000	5309
\$773,750	\$154,750		\$619,000	YOE Cost:

40-FT BUSES-CLEAN FUELS (FY 2008) (2)

**HARRIS METRO** VA

VA 14324 VA

FY2008 9/1/2007

Year of Expenditure (YOE) Project Cost Information:

_	Fund Cat	Federal	State	Local	Total
	5307	\$3,218,009		\$659,111	\$3,877,120
	5308	\$2,587,000		\$529,867	\$3,116,867
=	YOE Cost:	\$5,805,009		\$1,188,978	\$6,993,987

Houston-Galveston Area Council June 30, 2010 19 18

FY2008

# **HOUSTON-GALVESTON MPO** 2011-2014 TRANSPORTATION IMPROVEMENT PROGRAM

PROGRESS FROM 2008-2011 TRANSPORTATION IMPROVEMENT PROGRAM **HARRIS COUNTY PROJECTS** 

**SPONSOR** COUNTY STREET **CSJ NUMBER** FROM LIMIT MPO ID SPONSOR ID TO LIMIT **FISCAL YEAR** LET DATE

Grouped by County and Sorted by Street, CSJ Number and MPOID

PROJECT DESCRIPTION

**METRO HARRIS** 0912-00-215 VA 7120 **VARIOUS** 

VA

9/1/2007

FY 2000 BIKE RACKS ON METRO BUSES

#### Year of Expenditure (YOE) Project Cost Information:

Total	Local	State	Federal	Fund Cat
\$1,500,000	\$300,000		\$1,200,000	5
\$1,500,000	\$300,000		\$1,200,000	YOE Cost:

OVERHEAD SIGN CATWALK REMOVAL

HARRIS TXDOT HOUSTON DISTRICT

0912-72-124 VA

14156 VARIOUS LOCATIONS IN HARRIS COUNTY

FY2008 10/1/2007

## Year of Expenditure (YOE) Project Cost Information:

Fund Cat	Federal	State	Local	Total
11	\$1,414,400	\$353,600		\$1,768,000
YOE Cost:	\$1,414,400	\$353,600		\$1,768,000

AND US 290 CORRIDORS

**HARRIS METRO** 

0912-72-154

11971

11698

VARIOUS LOCATIONS

FY2008 9/1/2007

#### Year of Expenditure (YOE) Project Cost Information:

	Fund Cat	Federal	State	Local	Total
	5	\$1,873,500		\$468,375	\$2,341,875
_	YOE Cost:	\$1,873,500		\$468,375	\$2,341,875

**HARRIS** CITY OF HOUSTON

**VARIOUS** 

VA

VA

FY2007 9/1/2007 INTERSECTIONS IMPROVEMENTS INCLUDING SAFETY AND REDUCING BOTTLENECKS (FY 2008-FY 2012)

SIGNATURE BUS AND PARK & RIDE SERVICE ALONG IH 10

#### Year of Expenditure (YOE) Project Cost Information:

Fund Cat	Federal	State	Local	Total
LOCAL			\$6,000,000	\$6,000,000
YOE Cost:			\$6,000,000	\$6,000,000

HARRIS CITY OF HOUSTON

1/1/2008

13651 VA

**VARIOUS** VA

UPDATING AND INTEGRATING TRAFFIC SIGNALS AT 38 LOCATIONS THROUGHOUT DOWNTOWN/MIDTOWN. REPLACING COMPLETE INFRASTRUCTURE ABOVE AND BELOW GRADE INCLUDING SUPPORT STRUCTURES, TRAFFIC SIGNAL EQUIPMENT AND COMMUNICATION MEDIUM

## Year of Expenditure (YOE) Project Cost Information:

_	Fund Cat	Federal	State	Local	Total
_	LOCAL			\$3,100,000	\$3,100,000
-	YOE Cost:			\$3,100,000	\$3,100,000

June 30, 2010

FY2008

# 2011-2014 TRANSPORTATION IMPROVEMENT PROGRAM PROGRESS FROM 2008-2011 TRANSPORTATION IMPROVEMENT PROGRAM

COUNTY SPONSOR
CSJ NUMBER STREET
MPO ID FROM LIMIT
SPONSOR ID TO LIMIT
FISCAL YEAR LET DATE

**HARRIS COUNTY PROJECTS** 

Grouped by County and Sorted by Street, CSJ Number and MPOID

PROJECT DESCRIPTION

HARRIS TXDOT HOUSTON DISTRICT

9/1/2009

0912-71-592 VARIOUS 9860 VA VA

FY2010

ITS EN ROUTE TRANSIT INFORMATION SYSTEM WORK

ORDER #19

Year of Expenditure (YOE) Project Cost Information:

 Fund Cat
 Federal
 State
 Local
 Total

 10
 \$941,435
 -- \$235,358
 \$1,176,794

 YOE Cost:
 \$941,435
 -- \$235,358
 \$1,176,794

HARRIS TXDOT HOUSTON DISTRICT

0912-72-144 VARIOUS 14489 VA ADA CURB RAMP PROGRAM FY 07, VARIOUS LOCATIONS ON

SH 35, FM 521 AND FM 865

FY2009 5/1/2009

Year of Expenditure (YOE) Project Cost Information:

 Fund Cat
 Federal
 State
 Local
 Total

 10
 \$1,760,000
 \$440,000
 -- \$2,200,000

 YOE Cost:
 \$1,760,000
 \$440,000
 -- \$2,200,000

HARRIS TXDOT HOUSTON DISTRICT

0912-72-109 VARIOUS LOCATIONS

13997 VA VA FY2008 1/1/2008 MISCELLANEOUS BRIDGE AND BRIDGE APPROACH REPAIRS

Year of Expenditure (YOE) Project Cost Information:

 Fund Cat
 Federal
 State
 Local
 Total

 1
 \$609,856
 \$152,464
 -- \$762,320

 YOE Cost:
 \$609,856
 \$152,464
 -- \$762,320

HARRIS TXDOT HOUSTON DISTRICT

0912-00-309 VARIOUS LOCATIONS DISTRICTWIDE

14137 VA VA

FY2008 6/1/2008

HORIZONTAL/ANGLE CORE DRILLING

Year of Expenditure (YOE) Project Cost Information:

 Fund Cat
 Federal
 State
 Local
 Total

 1
 -- \$35,000
 -- \$35,000

 YOE Cost:
 -- \$35,000
 -- \$35,000

HARRIS TXDOT HOUSTON DISTRICT

VA

0912-00-319 VARIOUS LOCATIONS DISTRICTWIDE 13915 VA REPAIR/REPLACE HIGH MAST FOUNDATIONS (ASR DAMAGE)

OUS LOCATIONS DISTRICTWIDE AND BRIDGE SEALING BW8 AT IH 45

FY2008 11/1/2007

Year of Expenditure (YOE) Project Cost Information:

_	Fund Cat	Federal	State	Local	Total
_	1	\$746,304	\$186,576		\$932,880
-	YOE Cost:	\$746,304	\$186,576		\$932,880

Houston-Galveston Area Council

COUNTY

# HOUSTON-GALVESTON MPO

2011-2014 TRANSPORTATION IMPROVEMENT PROGRAM PROGRESS FROM 2008-2011 TRANSPORTATION IMPROVEMENT PROGRAM

SPONSOR HARRIS COUNTY PROJECTS

CSJ NUMBER STREET
MPO ID FROM LIMIT
SPONSOR ID TO LIMIT
FISCAL YEAR LET DATE

Grouped by County and Sorted by Street, CSJ Number and MPOID

PROJECT DESCRIPTION

HARRIS TXDOT HOUSTON DISTRICT

0912-00-323 VARIOUS LOCATIONS DISTRICTWIDE

14138 VA VA

FY2008 11/1/2007

Year of Expenditure (YOE) Project Cost Information:

Total	Local	State	Federal	Fund Cat
\$637,520		\$127,504	\$510,016	1
\$637,520		\$127,504	\$510,016	YOE Cost:

ITS-COMMUNICATIONS (3 YEAR)

REPLACE EXISTING DETECTOR LOOPS WITH VIVDS

HARRIS TXDOT HOUSTON DISTRICT

0912-00-328 VARIOUS LOCATIONS DISTRICTWIDE

14141 VA

VA

FY2008 9/1/2007

Year of Expenditure (YOE) Project Cost Information:

Total	Local	State	Federal	Fund Cat
\$265,200		\$53,040	\$212,160	5
\$265,200		\$53,040	\$212,160	YOE Cost:

ITS-MAINTENANCE (NON-LETTING)

HARRIS TXDOT HOUSTON DISTRICT

0912-00-329 VARIOUS LOCATIONS DISTRICTWIDE

14142 VA VA

FY2010 10/1/2009

Year of Expenditure (YOE) Project Cost Information:

Total	Local	State	Federal	Fund Cat
\$4,680,000		\$936,000	\$3,744,000	11
\$4,680,000		\$936,000	\$3,744,000	YOE Cost:

UPGRADE/RECONSTRUCT TRAFFIC SIGNALS

HARRIS TXDOT HOUSTON DISTRICT

0912-00-335 VARIOUS LOCATIONS DISTRICTWIDE

14146 VA VA

FY2010 9/1/2009

Year of Expenditure (YOE) Project Cost Information:

Total	Local	State	Federal	Fund Cat
\$1,105,202			\$1,105,202	ARRA
\$1 105 202			\$1 105 202	YOF Cost

**NEW TRAFFIC SIGNALS** 

HARRIS TXDOT HOUSTON DISTRICT

0912-00-350 VARIOUS LOCATIONS DISTRICTWIDE

14543 VA VA

FY2008 4/1/2009

Year of Expenditure (YOE) Project Cost Information:

_	Fund Cat	Federal	State	Local	Total
_	5	\$1,200,000	\$300,000		\$1,500,000
-	YOE Cost:	\$1,200,000	\$300,000		\$1,500,000

# 2011-2014 TRANSPORTATION IMPROVEMENT PROGRAM PROGRESS FROM 2008-2011 TRANSPORTATION IMPROVEMENT PROGRAM

COUNTY SPONSOR
CSJ NUMBER STREET
MPO ID FROM LIMIT
SPONSOR ID TO LIMIT
FISCAL YEAR LET DATE

HARRIS COUNTY PROJECTS

Grouped by County and Sorted by Street, CSJ Number and MPOID

PROJECT DESCRIPTION

HARRIS TXDOT HOUSTON DISTRICT

0912-00-383 VARIOUS LOCATIONS DISTRICTWIDE

14649 VA VA

FY2010 9/1/2009

#### Year of Expenditure (YOE) Project Cost Information:

Total	Local	State	Federal	Fund Cat
\$1,186,731			\$1,186,731	ARRA
\$1,186,731			\$1,186,731	YOE Cost:

REAL-TIME HIGHWAY PERFORMANCE MONITORING

HARRIS COUNTY SIGNAL PROJECT PHASE 2 PRECINCT 1-

HARRIS COUNTY SIGNAL PROJECT, PHASE 2, PRECINCT 2,

HARRIS COUNTY SIGNAL PROJECT, PHASE 2, PRECINCT 2,

June 30, 2010

UPGRADE/RECONSTRUCT TRAFFIC SIGNALS

HARRIS HARRIS COUNTY

VARIOUS LOCATIONS DISTRICTWIDE

14588 VA VA

0912-00-397

13476

FY2010 3/1/2010

## Year of Expenditure (YOE) Project Cost Information:

Total	Local	State	Federal	Fund Cat
\$5,250,000			\$5,250,000	ARRA
\$5,250,000			\$5,250,000	YOE Cost:

HARRIS HARRIS COUNTY

0912-72-083 VARIOUS LOCATIONS IN HARRIS COUNTY

VARIOUS LOCATIONS IN HARRIS COUNTY
VA

VA FY2008 8/1/2008

# Year of Expenditure (YOE) Project Cost Information:

PROJECT 1

PROJECT 1

PROJECT 2

	Fund Cat	Federal	State	Local	Total
	5	\$898,383		\$224,596	\$1,122,979
_	YOE Cost:	\$898,383		\$224,596	\$1,122,979

HARRIS COUNTY

0912-72-085 VARIOUS LOCATIONS IN HARRIS COUNTY

13478 VA VA FY2008 8/1/2008

Year of Expenditure (YOE) Project Cost Information:

	Fund Cat	Federal	State	Local	Total
	5	\$884,170		\$221,043	\$1,105,213
_	YOE Cost:	\$884.170		\$221.043	\$1.105.213

HARRIS HARRIS COUNTY

0912-72-086 VARIOUS LOCATIONS IN HARRIS COUNTY

VA VA

FY2008 8/1/2008

13479

#### Year of Expenditure (YOE) Project Cost Information:

_	Fund Cat	Federal	State	Local	Total
	5	\$987,399		\$246,850	\$1,234,249
-	YOE Cost:	\$987,399		\$246,850	\$1,234,249

Houston-Galveston Area Council

# HOUSTON-GALVESTON MPO 2011-2014 TRANSPORTATION IMPROVEMENT PROGRAM

PROGRESS FROM 2008-2011 TRANSPORTATION IMPROVEMENT PROGRAM

HARRIS COUNTY PROJECTS

COUNTY SPONSOR
CSJ NUMBER STREET
MPO ID FROM LIMIT
SPONSOR ID TO LIMIT
FISCAL YEAR LET DATE

Grouped by County and Sorted by Street, CSJ Number and MPOID

PROJECT DESCRIPTION

HARRIS CITY OF PASADENA VINCE BAYOU PEDESTRIAN AND BICYCLE TRAIL IN PASADENA
0912-71-793 VINCE BAYOU PEDESTRIAN AND BICYCLE TRAIL

10346 STRAWBERRY PARK

R031 BURKE/CRENSHAW PARK ON VINCE BAYOU

TXDOT HOUSTON DISTRICT

FY2011 8/1/2010

Year of Expenditure (YOE) Project Cost Information:

	Fund Cat	Federal	State	Local	Total
	5	\$308,700		\$77,175	\$385,875
	9	\$1,074,398			\$1,074,398
LOC	CAL CONT			\$919,247	\$919,247
•	YOE Cost:	\$1,383,098		\$996,422	\$2,379,520

TRAFFIC MANAGEMENT AND INFORMATION SYSTEM WORK

0912-71-559 WASHBURN TUNNEL ORDER #14 (Non-letting, Ongoing)
9793

FY2010 9/1/2009

**HARRIS** 

Year of Expenditure (YOE) Project Cost Information:

Total	Local	State	Federal	Fund Cat
\$1,372,334	\$274,466		10 \$1,097,867	
\$1,372,334	\$274,466		\$1,097,867	YOE Cost:

HARRIS TXDOT HOUSTON DISTRICT BRIDGE REPLACEMENT

0912-72-051 WAYSIDE DR N 11328 AT HALLS BAYOU

5/1/2010

FY2010 3/1/2010

Year of Expenditure (YOE) Project Cost Information:

Total	Local	State	Federal	Fund Cat	
\$431,001	\$43,100	\$43,100	\$344,801	6	
\$431,001	\$43,100	\$43,100	\$344,801	YOE Cost:	

HARRIS CITY OF HOUSTON 2 INTERSECTION RECONSTRUCTION, 8 POINT REPAIR,
0912-70-026 WESLAYAN ST ASPHALTIC CONCRETE OVERLAY
14674 SAN FELIPE ST
US 59

Year of Expenditure (YOE) Project Cost Information:

Fund Cat	Federal	State	Local	Total
ARRA	\$630,000			\$630,000
LOCAL CONT			\$420,074	\$420,074
YOE Cost:	\$630,000		\$420,074	\$1,050,074

FY2010

# 2011-2014 TRANSPORTATION IMPROVEMENT PROGRAM PROGRESS FROM 2008-2011 TRANSPORTATION IMPROVEMENT PROGRAM

COUNTY SPONSOR
CSJ NUMBER STREET
MPO ID FROM LIMIT
SPONSOR ID TO LIMIT
FISCAL YEAR LET DATE

HARRIS COUNTY PROJECTS

Grouped by County and Sorted by Street, CSJ Number and MPOID

PROJECT DESCRIPTION

HARRIS TXDOT HOUSTON DISTRICT

0912-72-002 WEST HARRIS AVE 11334 AT VINCE BAYOU

FY2008 7/1/2008

Year of Expenditure (YOE) Project Cost Information:

Total	Local	State	Federal	Fund Cat
\$6,489,600		\$1,297,920	\$5,191,680	6
\$6,489,600		\$1,297,920	\$5,191,680	YOE Cost:

REPLACE BRIDGE AND APPROACHES

HARRIS CITY OF HOUSTON

0912-71-545 WEST WHITE OAK BAYOU TRAIL

2929 S. PINEMONT N-000420-024 DEEP FOREST FY2010 4/1/2010 WEST WHITE OAK BAYOU TRAIL EXTENSION

## Year of Expenditure (YOE) Project Cost Information:

Total	Local	State	Federal	Fund Cat
\$1,802,304			\$1,802,304	ARRA
\$952,019	\$190,404		\$761,615	5
\$450,576	\$450,576			9
\$2,545,101	\$2,545,101			LOCAL CONT
\$5,750,000	\$3,186,081		\$2,563,919	YOE Cost:

**DESIGN & CONSTRUCTION OF UPTOWN** 

PEDESTRIAN/TRANSIT IMPROVEMENT PROGRAM

CONSTRUCTION OF STREETS AND DRAINAGE: PHASE 1

HARRIS UPTOWN HOUSTON DISTRICT

0912-72-147 WESTHEIMER

11006 IH 610

UPT-8 POST OAK BLVD

FY2008 9/1/2007

Year of Expenditure (YOE) Project Cost Information:

	Fund Cat	Federal	State	Local	Total
	5	\$4,200,000		\$1,050,000	\$5,250,000
•	YOE Cost:	\$4,200,000		\$1,050,000	\$5,250,000

HARRIS CITY OF HOUSTON

0912-72-070 WHITE HEATHER AREA IN HOUSTON

13520 FUQUA W

N OF W ANDERSON

FY2009 10/1/2008

Year of Expenditure (YOE) Project Cost Information:

Fund Cat	Federal	State	Local	Total
10	\$7,029,044		\$1,757,261	\$8,786,305
YOE Cost:	\$7,029,044		\$1,757,261	\$8,786,305

Houston-Galveston Area Council June 30, 2010

10068

N-000766

FY2009

# HOUSTON-GALVESTON MPO 2011-2014 TRANSPORTATION IMPROVEMENT PROGRAM

PROGRESS FROM 2008-2011 TRANSPORTATION IMPROVEMENT PROGRAM

**HARRIS COUNTY PROJECTS** 

COUNTY SPONSOR
CSJ NUMBER STREET
MPO ID FROM LIMIT
SPONSOR ID TO LIMIT
FISCAL YEAR LET DATE

Grouped by County and Sorted by Street, CSJ Number and MPOID

PROJECT DESCRIPTION

HARRIS CITY OF HOUSTON CONSTRUCTION OF STREETS AND DRAINAGE: PHASE 2

0912-72-215 WHITE HEATHER AREA IN HOUSTON 14551 S OF SIMS BAYOU

N OF FUQUA W

FY2010 12/1/2009

#### Year of Expenditure (YOE) Project Cost Information:

Fund Cat	Federal	State	Local	Total
10	\$3,367,647		\$841,912	\$4,209,559
LOCAL CONT			\$2,756,407	\$2,756,407
YOE Cost:	\$3,367,647		\$3,598,319	\$6,965,966

HARRIS CITY OF HOUSTON

WILCREST DR

BELLAIRE BLVD BEECHNUT ST 6/17/2009 ENGR, ROW ACQ & RECONSTRUCT OF EXISTING DIVIDED RDWY W/ CONCRETE PAVING CURBS SIDEWALKS STREET

LIGHTING & UNDERGROUND UTILITIES

#### Year of Expenditure (YOE) Project Cost Information:

YOE Cost:			\$6,157,504	\$6,157,504
LOCAL			\$6,157,504	\$6,157,504
Fund Cat	Federal	State	Local	Total

HARRIS HARRIS COUNTY

WILL CLAYTON PKWY

166 US 59 N

B40059 S HOUSTON AVE

FY2010 3/1/2010

WIDEN TO 5-LANE ASPHALT PAVEMENT SECTION

## Year of Expenditure (YOE) Project Cost Information:

Fund Cat	Federal	State	Local	Total
LOCAL			\$3,000,000	\$3,000,000
YOE Cost:			\$3,000,000	\$3,000,000

HARRIS HARRIS COUNTY

WILL CLAYTON PKWY HOUSTON AVE S

8005 HOUSTON A B40060 WILSON RD FY2010 12/1/2009 WIDEN TO 5-LANE ASPHALT PAVEMENT SECTION

#### Year of Expenditure (YOE) Project Cost Information:

YOE Cost:			\$4,000,000	\$4,000,000
 LOCAL			\$4,000,000	\$4,000,000
 Fund Cat	Federal	State	Local	Total

HARRIS HARRIS COUNTY

WOODFOREST BLVD

14237 FREEPORT B20404 HAYMARKET FY2008 2/1/2008 CONSTRUCT 5-LANE CONCRETE SECTION W/ CURB & GUTTER AND STORM SEWER

#### Year of Expenditure (YOE) Project Cost Information:

 Fund Cat	Federal	State	Local	Total
 LOCAL			\$4,000,000	\$4,000,000
 YOE Cost:			\$4,000,000	\$4,000,000

# 2011-2014 TRANSPORTATION IMPROVEMENT PROGRAM PROGRESS FROM 2008-2011 TRANSPORTATION IMPROVEMENT PROGRAM

COUNTY SPONSOR
CSJ NUMBER STREET
MPO ID FROM LIMIT
SPONSOR ID TO LIMIT
FISCAL YEAR LET DATE

HARRIS COUNTY PROJECTS

Grouped by County and Sorted by Street, CSJ Number and MPOID

PROJECT DESCRIPTION

HARRIS CITY OF HOUSTON

5/1/2010

0912-70-031 YALE ST 14681 IH 610 IH 10

FY2010

MILL AND ACP OVERLAY

#### Year of Expenditure (YOE) Project Cost Information:

Total	Local	State	Federal	Fund Cat
\$1,000,000			\$1,000,000	ARRA
\$1,000,000			\$1,000,000	YOE Cost:

HARRIS CITY OF HOUSTON

0912-72-064 YALE ST 10065 IH 610 N-000724 IH 10 FY2010 5/1/2010 REHABILITATE YALE STREET

#### Year of Expenditure (YOE) Project Cost Information:

_	Fund Cat	Federal	State	Local	Total
_	10	\$800,000		\$200,000	\$1,000,000
_	YOE Cost:	\$800,000		\$200,000	\$1,000,000

Houston-Galveston Area Council June 30, 2010

**FISCAL YEAR** 

#### **HOUSTON-GALVESTON MPO**

2011-2014 TRANSPORTATION IMPROVEMENT PROGRAM PROGRESS FROM 2008-2011 TRANSPORTATION IMPROVEMENT PROGRAM

**SPONSOR** COUNTY STREET **CSJ NUMBER** FROM LIMIT MPO ID SPONSOR ID TO LIMIT

**LIBERTY COUNTY PROJECTS** 

Grouped by County and Sorted by Street, CSJ Number and MPOID

PROJECT DESCRIPTION

**OVERLAY EXISTING ROADWAY** 

TXDOT BEAUMONT DISTRICT LIBERTY

LET DATE

0762-02-044 FM 1409 14555 US 90

2.0 MI S OF US 90

FY2009 4/1/2009

Year of Expenditure (YOE) Project Cost Information:

Fund Cat	Federal	State	Local	Total
1	\$400,000	\$100,000		\$500,000
YOE Cost:	\$400.000	\$100.000		\$500.000

LIBERTY TXDOT BEAUMONT DISTRICT

1146-01-027 FM 834 14654 SH 146 E FM 770 FY2009 9/1/2009

RESTORE EXISTING ROADWAY

#### Year of Expenditure (YOE) Project Cost Information:

Total	Local	State	Federal	Fund Cat
\$1,200,000			\$1,200,000	ARRA
\$1,200,000			\$1,200,000	YOE Cost:

**LIBERTY** CITY OF CLEVELAND

0920-02-082 SAN JACINTO ST WASHINGTON AVE 14671 **BOOTHE ST** 

FY2010 3/9/2010

Year of Expenditure (YOE) Project Cost Information:

REPLACE ROAD

Total	Local	State	Federal	Fund Cat
\$156,000			\$156,000	ARRA
\$156,000			\$156,000	YOE Cost:

CONSTRUCT 2-LANES OF NEW RELIEF ROUTE

CONSTRUCT 2-LANES OF A NEW RELIEF ROUTE

LIBERTY TXDOT BEAUMONT DISTRICT

0338-12-001 SH 105

199 0.6 MI W OF FM 1010 S OF CLEVELAND.E

2.1 MI E OF LP 573

FY2008 11/1/2007

Year of Expenditure (YOE) Project Cost Information:

Total	Local	State	Federal	Fund Cat
\$12,217,765		\$2,443,553	\$9,774,212	10
\$12.217.765		\$2,443,553	\$9.774.212	YOE Cost:

LIBERTY TXDOT BEAUMONT DISTRICT

0338-12-002 SH 105

SH 105 W OF CLEVELAND, EAST 14517

W OF FM 1010

FY2010 2/9/2010

Year of Expenditure (YOE) Project Cost Information:

	Fund Cat	Federal	State	Local	Total
_	PROP-14		\$34,850,000		\$34,850,000
_	YOE Cost:		\$34,850,000		\$34,850,000

June 30, 2010

2011-2014 TRANSPORTATION IMPROVEMENT PROGRAM PROGRESS FROM 2008-2011 TRANSPORTATION IMPROVEMENT PROGRAM

COUNTY SPONSOR
CSJ NUMBER STREET
MPO ID FROM LIMIT
SPONSOR ID TO LIMIT

LIBERTY COUNTY PROJECTS

Grouped by County and Sorted by Street, CSJ Number and MPOID

PROJECT DESCRIPTION

LIBERTY TXDOT BEAUMONT DISTRICT

LET DATE

0389-01-036 SH 146

**FISCAL YEAR** 

12174 US 90 IN DAYTON

0.2 MI S OF FM 1413

FY2009 4/1/2009

Year of Expenditure (YOE) Project Cost Information:

Total	Local	State	Federal	Fund Cat
\$13,523,518		\$2,704,704	\$10,818,814	11
\$13,523,518		\$2,704,704	\$10,818,814	YOE Cost:

WIDEN ROADWAY FROM 2-LANES TO 4-LANES

WIDEN ROADWAY FROM 2-LANES TO 4-LANES

LIBERTY TXDOT BEAUMONT DISTRICT

0389-01-041 SH 146

14523 0.2 MI S OF FM 1413

CHAMBERS C/L

FY2010 12/1/2009

Year of Expenditure (YOE) Project Cost Information:

Total	Local	State	Federal	Fund Cat
\$12,410,141		\$2,482,028	\$9,928,113	11
\$12,410,141		\$2,482,028	\$9,928,113	YOE Cost:

REPLACE BRIDGE AND APPROACHES

LIBERTY TXDOT BEAUMONT DISTRICT

0593-01-089 SH 321 1513 AT UP RR

FY2008 1/2/2008

Year of Expenditure (YOE) Project Cost Information:

REPLACE ROAD

	Fund Cat	Federal	State	Local	Total
	6	\$4,000,800	\$1,000,200		\$5,001,000
-	YOE Cost:	\$4,000,800	\$1,000,200		\$5,001,000

LIBERTY CITY OF CLEVELAND

0920-02-083 TRAVIS ST 14672 HANSON ST BOOTHE ST

FY2010 3/1/2010

Year of Expenditure (YOE) Project Cost Information:

_	Fund Cat	Federal	State	Local	Total
_	ARRA	\$50,270			\$50,270
_	YOE Cost:	\$50,270			\$50,270

LIBERTY COUNTY PARK AND RIDE FACILITY

LIBERTY THE DISTRICT (BRAZOS TRANSIT DISTRICT)

0920-02-076 US 90

4071

SW OF THE CITY OF DAYTON

FY2008 9/1/2007

Year of Expenditure (YOE) Project Cost Information:

Fund Cat	Federal	State	Local	Total
5	\$1,600,000		\$400,000	\$2,000,000
YOE Cost:	\$1,600,000		\$400,000	\$2,000,000

Houston-Galveston Area Council June 30, 2010

2011-2014 TRANSPORTATION IMPROVEMENT PROGRAM PROGRESS FROM 2008-2011 TRANSPORTATION IMPROVEMENT PROGRAM

COUNTY CSJ NUMBER MPO ID

SPONSOR ID

**FISCAL YEAR** 

SPONSOR STREET FROM LIMIT TO LIMIT LET DATE **MONTGOMERY COUNTY PROJECTS** 

Grouped by County and Sorted by Street, CSJ Number and MPOID

PROJECT DESCRIPTION

MONTGOMERY TXDOT HOUSTON DISTRICT

0912-37-172 BOARS HEAD RD 11318 AT UNNAMED DRAW

FY2008 1/1/2008

Year of Expenditure (YOE) Project Cost Information:

 Fund Cat
 Federal
 State
 Local
 Total

 6
 \$316,160
 \$79,040
 -- \$395,200

 YOE Cost:
 \$316,160
 \$79,040
 -- \$395,200

REPLACE BRIDGE (NBI# 12170AA1164047)

REPLACE BRIDGE AND APPROACHES

MONTGOMERY TXDOT HOUSTON DISTRICT

0912-37-185 C

CRIGHTON RD

13979 AT STEWARTS CREEK

FY2011 12/1/2010

Year of Expenditure (YOE) Project Cost Information:

 Fund Cat
 Federal
 State
 Local
 Total

 6
 \$440,228
 \$110,057
 -- \$550,285

 YOE Cost:
 \$440,228
 \$110,057
 -- \$550,285

REPLACE BRIDGE

MONTGOMERY TXDOT HOUSTON DISTRICT

0912-37-177 DOGWOOD TRAIL DR 13975 AT WALNUT CREEK

FY2008 7/1/2008

Year of Expenditure (YOE) Project Cost Information:

YOE Cost:	\$386,048	\$96,512	\$79,837	\$562,397
LOCAL CONT			\$79,837	\$79,837
6	\$386,048	\$96,512		\$482,560
Fund Cat	Federal	State	Local	Total

EAST/WEST BNSF RR AND FM 2854

MONTGOMERY MONTGOMERY COUNTY

0912-37-191 FISH CREEK THOROUGHFARE/MCCALEB RD

13656 N OF FM 2854 S OF FM 2854

FY2010 12/1/2009

Year of Expenditure (YOE) Project Cost Information:

 Fund Cat
 Federal
 State
 Local
 Total

 7
 \$3,530,079
 -- \$882,520
 \$4,412,599

 YOE Cost:
 \$3,530,079
 -- \$882,520
 \$4,412,599

MONTGOMERY TXDOT HOUSTON DISTRICT

1259-01-032 FM 1097 11187 FM 149 IH 45 FY2007 12/1/2007 PE TO WIDEN TO 4 LANE DIVIDED WITH BRIDGE AT LAKE CONROE, ENV, ROW MAPPING & ACQUISITION

CONSTRUCT A NORTH/SOUTH GRADE SEPARATION OVER

Year of Expenditure (YOE) Project Cost Information:

 Fund Cat
 Federal
 State
 Local
 Total

 10
 -- -- \$3,160,000
 \$3,160,000

 YOE Cost:
 -- -- \$3,160,000
 \$3,160,000

June 30, 2010

# 2011-2014 TRANSPORTATION IMPROVEMENT PROGRAM PROGRESS FROM 2008-2011 TRANSPORTATION IMPROVEMENT PROGRAM

COUNTY CSJ NUMBER MPO ID SPONSOR ID

**FISCAL YEAR** 

SPONSOR STREET FROM LIMIT TO LIMIT

**MONTGOMERY COUNTY PROJECTS** 

Grouped by County and Sorted by Street, CSJ Number and MPOID

PROJECT DESCRIPTION

MONTGOMERY TXDOT HOUSTON DISTRICT

LET DATE

1259-02-019 FM 1097

14072 AT UP RAILROAD IN WILLIS

FY2009 9/1/2008

Year of Expenditure (YOE) Project Cost Information:

Total	Local	State	Federal	Fund Cat
\$36,341		\$7,268	\$29,073	10
\$36,341		\$7,268	\$29,073	YOE Cost:

WIDEN TO 4-LANE DIVIDED RURAL ROAD (PTF)

WIDEN TO 4-LANE DIVIDED RURAL ROAD (PTF)

PROGRAM (UPRR DOT# 427 978T)

FY 2006 RAILROAD GRADE CROSSING REPLANKING

MONTGOMERY TXDOT HOUSTON DISTRICT

1986-01-023 FM 1314

496 1.0 MI S OF SH 242

S OF GENE CAMPBELL BLVD

FY2009 9/1/2008

Year of Expenditure (YOE) Project Cost Information:

Fund Cat	Federal	State	Local	Total
10			\$18,628,842	\$18,628,842
YOE Cost:			\$18,628,842	\$18,628,842

MONTGOMERY TXDOT HOUSTON DISTRICT

1986-01-049 FM 1314

11558 S OF GENE CAMPBELL BLVD

2.6 MI NW OF LP 494

FY2009 9/1/2008

Year of Expenditure (YOE) Project Cost Information:

	Fund Cat	Federal	State	Local	Total
	10			\$18,243,949	\$18,243,949
_	YOE Cost:			\$18,243,949	\$18,243,949

MONTGOMERY TXDOT HOUSTON DISTRICT

1986-01-056 FM 1314

14093 AT BNSF RAILROAD IN CONROE

FY2009 9/1/2008

FY 2006 RAILROAD GRADE CROSSING REPLANKING

PROGRAM (BNSF DOT# 024 360R)

Year of Expenditure (YOE) Project Cost Information:

Fund Cat	Federal	State	Local	Total
10	\$25,139	\$6,284		\$31,424
YOE Cost:	\$25.139	\$6.284		\$31.424

DRAINAGE IMPROVEMENTS

MONTGOMERY TXDOT HOUSTON DISTRICT

1986-01-059 FM 1314

14559 0.212 MI NW OF MILLS RD

0.356 MI SE OF MILLS RD

FY2010 9/1/2009

Year of Expenditure (YOE) Project Cost Information:

Total	Local	State	Federal	Fund Cat
\$374,100			\$374,100	ARRA
\$374,100			\$374,100	YOE Cost:

Houston-Galveston Area Council

2011-2014 TRANSPORTATION IMPROVEMENT PROGRAM PROGRESS FROM 2008-2011 TRANSPORTATION IMPROVEMENT PROGRAM

**MONTGOMERY COUNTY PROJECTS SPONSOR** 

COUNTY **CSJ NUMBER** MPO ID SPONSOR ID **FISCAL YEAR** 

STREET FROM LIMIT TO LIMIT LET DATE

Grouped by County and Sorted by Street, CSJ Number and MPOID

PROJECT DESCRIPTION

MONTGOMERY TXDOT HOUSTON DISTRICT

1986-01-060 FM 1314

14635 0.3 MI N OF SH 242

0.1 MI S OF SH 242

FY2010 8/1/2010

Year of Expenditure (YOE) Project Cost Information:

Total	Local	State	Federal	Fund Cat
\$800,000		\$160,000	\$640,000	5
\$800,000		\$160,000	\$640,000	YOE Cost:

WIDEN TO 4 LANE DIVIDED (PTF)

CONSTRUCT RIGHT TURN LANES

MONTGOMERY TXDOT HOUSTON DISTRICT

1417-01-026 FM 1484 11186 FM 3083 FM 2432

FY2008 7/1/2008

Year of Expenditure (YOE) Project Cost Information:

Total	Local	State	Federal	Fund Cat
\$31,196,000	\$31,196,000			LOCAL
\$31,196,000	\$31,196,000			YOE Cost:

**MONTGOMERY** TXDOT HOUSTON DISTRICT

1417-01-027 FM 1484 FM 2432 13900 SH 105

BASE REPAIR, ONE COARSE SURFACE TREATMENT AND

**ASPHALT OVERLAY** 

1/1/2008 FY2008

Year of Expenditure (YOE) Project Cost Information:

Total	Local	State	Federal	Fund Cat
\$2,619,760		\$523,952	\$2,095,808	1
\$2,619,760		\$523,952	\$2,095,808	YOE Cost:

MONTGOMERY TXDOT HOUSTON DISTRICT

1417-01-028 FM 1484 13546 FM 3083 FM 2432 FY2008 3/1/2008 PREPARE ROW FOR WIDEN TO 4-LANE DIVIDED (PTF)

Year of Expenditure (YOE) Project Cost Information:

Fund Cat	Federal	State	Local	Total
10			\$503,000	\$503,000
YOE Cost:			\$503,000	\$503,000

MONTGOMERY TXDOT HOUSTON DISTRICT

1062-03-042 FM 1485

KIDD CEMETERY RD 11563

LP 494 10/1/2007 WIDEN TO 4 LANE DIVIDED (PTF)

Year of Expenditure (YOE) Project Cost Information:

_	Fund Cat	Federal	State	Local	Total
_	10			\$7,331,628	\$7,331,628
-	YOE Cost:			\$7,331,628	\$7,331,628

June 30, 2010

FY2008

#### 2011-2014 TRANSPORTATION IMPROVEMENT PROGRAM PROGRESS FROM 2008-2011 TRANSPORTATION IMPROVEMENT PROGRAM

COUNTY **CSJ NUMBER** MPO ID SPONSOR ID **FISCAL YEAR**  **SPONSOR** STREET FROM LIMIT TO LIMIT

**MONTGOMERY COUNTY PROJECTS** 

Grouped by County and Sorted by Street, CSJ Number and MPOID

PROJECT DESCRIPTION

TXDOT HOUSTON DISTRICT MONTGOMERY

LET DATE

0523-10-016 FM 1488

498 E OF FM 149 AT MOSTYN

FM 2978

FY2009 8/1/2009

Year of Expenditure (YOE) Project Cost Information:

Total	Local	State	Federal	Fund Cat
\$32,960,000	\$32,960,000			10
\$1,318,400	\$1,318,400			LOCAL CONT
\$34,278,400	\$34,278,400			YOE Cost:

WIDEN 2-LANES TO 4-LANES DIVIDED (PTF)

**MONTGOMERY** TXDOT HOUSTON DISTRICT

0523-10-032 FM 1488 14088 IN MOSTYN

FY2009 9/1/2008 FY 2005 RAILROAD GRADE CROSSING REPLANKING

PROGRAM (BNSF DOT# 597 112Y)

Year of Expenditure (YOE) Project Cost Information:

Total	Local	State	Federal	Fund Cat
\$34,417		\$6,883	\$27,534	10
\$34,417		\$6,883	\$27,534	YOE Cost:

MONTGOMERY TXDOT HOUSTON DISTRICT

0523-10-033 FM 1488

13472 0.37 MI E OF SH 242

0.18 MI W OF IH 45

FY2009 3/1/2009 WIDEN 2-LANES TO 4-LANE DIVIDED (PTF)

Year of Expenditure (YOE) Project Cost Information:

	Fund Cat	Federal	State	Local	Total
	10			\$11,463,848	\$11,463,848
Υ	OE Cost:			\$11,463,848	\$11,463,848

MONTGOMERY MONTGOMERY COUNTY

0523-10-038 FM 1488

13547 E OF FM 149 AT MOSTYN

FM 2978

FY2010 11/1/2009 PREPARE ROW FOR WIDEN TO 4-LANES (PTF)

Year of Expenditure (YOE) Project Cost Information:

Total	Local	State	Federal	Fund Cat
\$1,039,450	\$1,039,450			10
\$1,039,450	\$1,039,450			YOE Cost:

MONTGOMERY TXDOT HOUSTON DISTRICT

0523-10-039 FM 1488 SH 242 13549 IH 45

FY2008 11/1/2007 PREPARE ROW FOR WIDEN TO 4 LANES (PTF)

#### Year of Expenditure (YOE) Project Cost Information:

_	Fund Cat	Federal	State	Local	Total
	10			\$629,148	\$629,148
	YOE Cost:			\$629,148	\$629,148

Houston-Galveston Area Council

2011-2014 TRANSPORTATION IMPROVEMENT PROGRAM PROGRESS FROM 2008-2011 TRANSPORTATION IMPROVEMENT PROGRAM

**MONTGOMERY COUNTY PROJECTS** 

COUNTY **CSJ NUMBER** MPO ID SPONSOR ID **FISCAL YEAR** 

FY2009

**SPONSOR** STREET FROM LIMIT TO LIMIT LET DATE

Grouped by County and Sorted by Street, CSJ Number and MPOID

PROGRAM (BNSF DOT# 024 326J)

FY 2005 RAILROAD GRADE CROSSING REPLANKING

FY 2005 RAILROAD GRADE CROSSING REPLANKING

FY 2006 RAILROAD GRADE CROSSING REPLANKING

PROJECT DESCRIPTION

MONTGOMERY TXDOT HOUSTON DISTRICT

0720-02-069 FM 149

14089 SOUTH OF MONTGOMERY

9/1/2008

Year of Expenditure (YOE) Project Cost Information:

Fund Cat Federal State Local Total 10 \$19,153 \$4,788 \$23,942 YOE Cost: \$19,153 \$4,788 \$23,942

PROGRAM (BNSF DOT# 597 114M)

MONTGOMERY TXDOT HOUSTON DISTRICT

0720-02-070

FM 149

14090 AT JACKSON ROAD

FY2009 9/1/2008

Year of Expenditure (YOE) Project Cost Information:

Fund Cat Federal State Local Total \$19,153 \$4,788 \$23,942 YOE Cost: \$19,153 \$4,788 \$23,942

PROGRAM (UPRR DOT# 430 087E)

**MONTGOMERY** TXDOT HOUSTON DISTRICT

0720-02-071

FM 149

AT UP RAILROAD IN MAGNOLIA 14040

FY2009 9/1/2008

Year of Expenditure (YOE) Project Cost Information:

Fund Cat	Federal	State	Local	Total
 10	\$16,613	\$4,153		\$20,766
YOE Cost:	\$16,613	\$4,153		\$20,766

ADD LEFT TURN LANE

ADD LEFT TURN LANE

MONTGOMERY TXDOT HOUSTON DISTRICT

3050-02-019

FM 2978

14527 AT TAMINA ROAD

FY2009 11/1/2008

Year of Expenditure (YOE) Project Cost Information:

	Tota	Local	State	Federal	Fund Cat
)	\$138,379		\$27,676	\$110,703	5
)	\$138,379		\$27,676	\$110,703	YOE Cost:

MONTGOMERY TXDOT HOUSTON DISTRICT

3050-02-020 FM 2978

AT WOODLANE BLVD 14528

FY2009 11/1/2008

Year of Expenditure (YOE) Project Cost Information:

Total	Local	State	Federal	Fund Cat
\$138,809		\$27,762	\$111,047	5
\$138,809		\$27,762	\$111,047	YOE Cost:

# 2011-2014 TRANSPORTATION IMPROVEMENT PROGRAM PROGRESS FROM 2008-2011 TRANSPORTATION IMPROVEMENT PROGRAM

COUNTY CSJ NUMBER MPO ID SPONSOR ID

**FISCAL YEAR** 

14074

SPONSOR STREET FROM LIMIT TO LIMIT

**MONTGOMERY COUNTY PROJECTS** 

Grouped by County and Sorted by Street, CSJ Number and MPOID

PROJECT DESCRIPTION

MONTGOMERY TXDOT HOUSTON DISTRICT

LET DATE

3158-01-030 FM 3083

AT UPRR RAILROAD IN CONROE

FY2010 9/1/2009

Year of Expenditure (YOE) Project Cost Information:

 Fund Cat
 Federal
 State
 Local
 Total

 10
 \$25,958
 \$6,489
 -- \$32,448

 YOE Cost:
 \$25,958
 \$6,489
 -- \$32,448

WIDEN FROM 2 TO 4-LANES

PROGRAM (UPRR DOT# 448 431H)

FY 2006 RAILROAD GRADE CROSSING REPLANKING

MONTGOMERY CITY OF CONROE

0675-08-098 GLADSTELL RD

14526 W OF GRAND LAKE CREEK

IH 45

FY2010 9/1/2009

Year of Expenditure (YOE) Project Cost Information:

Fu	nd Cat	Federal	State	Local	Total
	11	\$800,000	\$200,000		\$1,000,000
DΕ	Cost:	\$800,000	\$200,000		\$1,000,000

WIDEN 2-LANE TO 3-LANE DIVIDED

MONTGOMERY MONTGOMERY COUNTY

HANNA RD

10838 WOODSON RD

TODD RD

FY2008 4/1/2008

Year of Expenditure (YOE) Project Cost Information:

Fund	Cat	Federal	State	Local	Total
LOCAL C	TNC			\$1,580,000	\$1,580,000
YOE C	ost:			\$1,580,000	\$1,580,000

MONTGOMERY TXDOT HOUSTON DISTRICT

0110-04-181

IH 45 N

13438 N OF CREIGHTON RD

FM 1488

FY2009 5/1/2009

INSTALL COMPUTERIZED TRANSPORTATION MANAGEMENT

SYSTEM

Year of Expenditure (YOE) Project Cost Information:

	Fund Cat	Federal	State	Local	Total
_	5	\$1,323,000	\$330,750		\$1,653,750
_	YOE Cost:	\$1,323,000	\$330,750		\$1,653,750

MONTGOMERY TXDOT HOUSTON DISTRICT

0110-04-183 14520 IH 45 N

AT SH 242

RECONSTRUCT RAMPS AND ILLUMINATION IN ADVANCE OF

DCS AT

SH 242, 3538-01-030 (PTF)

FY2010 1/1/2010

Year of Expenditure (YOE) Project Cost Information:

Fund Cat	Federal	State	Local	Total
10			\$1,300,000	\$1,300,000
LOCAL CONT			\$52,000	\$52,000
YOE Cost:			\$1,352,000	\$1,352,000

Houston-Galveston Area Council

2011-2014 TRANSPORTATION IMPROVEMENT PROGRAM PROGRESS FROM 2008-2011 TRANSPORTATION IMPROVEMENT PROGRAM

SPONSOR MONTGOMERY COUNTY PROJECTS

COUNTY
CSJ NUMBER
MPO ID
SPONSOR ID
FISCAL YEAR

SPONSOR STREET FROM LIMIT TO LIMIT

Grouped by County and Sorted by Street, CSJ Number and MPOID

PROJECT DESCRIPTION

MONTGOMERY TXDOT HOUSTON DISTRICT

LET DATE

0675-08-061 IH 45 N

365 S OF FM 3083

N OF LP 336 N

FY2010 2/1/2010

WIDEN TO 8 MAIN LANES AND RECONSTRUCT 2-LANE

FRONTAGE ROADS

Year of Expenditure (YOE) Project Cost Information:

 Fund Cat
 Federal
 State
 Local
 Total

 ARRA
 \$12,022,200
 -- -- \$12,022,200

 YOE Cost:
 \$12,022,200
 -- -- \$12,022,200

MONTGOMERY TXDOT HOUSTON DISTRICT

0675-08-084

IH 45 N

917 N OF CALVARY RD

S OF FM 830

FY2010 3/1/2010

WIDEN TO 6 MAIN LANES

SOUTHBOUND EXIT RAMP

Year of Expenditure (YOE) Project Cost Information:

Total	Local	State	Federal	Fund Cat
\$57,852,000			\$57,852,000	ARRA
\$57,852,000			\$57,852,000	YOE Cost:

MONTGOMERY CITY OF WILLIS

0675-08-091 IH 45 N

181 AT LONGSTREET ROAD IN WILLIS

FY2010 3/1/2010

Year of Expenditure (YOE) Project Cost Information:

Fund Cat	Federal	State	Local	Total
ARRA	\$500,000			\$500,000
LOCAL			\$1,750,000	\$1,750,000
YOE Cost:	\$500,000		\$1,750,000	\$2,250,000

MONTGOMERY TXDOT HOUSTON DISTRICT

0675-08-099

IH 45 N

14607 S OF FM 3083

N OF LEAGUE LINE RD

FY2010 2/1/2010

WIDEN TO 8-MAIN LANES AND RECONSTRUCT 2-LANE

CONSTRUCT 1 NORTHBOUND ENTRANCE RAMP AND 1

FRONTAGE ROADS

Year of Expenditure (YOE) Project Cost Information:

Total	Local	State	Federal	Fund Cat
\$30,946,762			\$30,946,762	ARRA
\$30,946,762			\$30,946,762	YOE Cost:

MONTGOMERY TXDOT HOUSTON DISTRICT

0675-08-100

IH 45 N

14608 N OF LEAGUE LINE RD

S OF FM 830

FY2010 2/1/2010

WIDEN TO 8 MAIN LANES AND RECONSTRUCT 2-LANE

FRONTAGE ROADS

Year of Expenditure (YOE) Project Cost Information:

Fund Cat	Federal	State	Local	Total
ARRA	\$16,435,753			\$16,435,753
YOE Cost:	\$16,435,753			\$16,435,753

#### 2011-2014 TRANSPORTATION IMPROVEMENT PROGRAM PROGRESS FROM 2008-2011 TRANSPORTATION IMPROVEMENT PROGRAM

COUNTY **CSJ NUMBER** MPO ID SPONSOR ID **FISCAL YEAR** LET DATE

**SPONSOR** STREET FROM LIMIT TO LIMIT

**MONTGOMERY COUNTY PROJECTS** 

Grouped by County and Sorted by Street, CSJ Number and MPOID

PROJECT DESCRIPTION

**BRIDGE REPLACEMENTS** 

MONTGOMERY TXDOT HOUSTON DISTRICT

0675-08-101 IH 45 N

14612 AT CALVARY, LONGSTREET AND FM 830

FY2010 3/1/2010

Year of Expenditure (YOE) Project Cost Information:

Total	Local	State	Federal	Fund Cat
\$2,898,000		_	\$2,898,000	ARRA
\$2,898,000			\$2,898,000	YOE Cost:

MONTGOMERY TXDOT HOUSTON DISTRICT

0912-37-200 IH 45, LP 336 AND SH 105

14651 VA VA

FY2009 4/1/2009 FAULT LINE BASE REPAIRS

#### Year of Expenditure (YOE) Project Cost Information:

Fund Cat	Federal	State	Local	Total
1	\$500,000			\$500,000
YOE Cost:	\$500,000			\$500,000

MONTGOMERY TXDOT HOUSTON DISTRICT

0177-14-026 LP 494 10745 US 59

KINGWOOD DR

4/1/2009 FY2009

WIDEN SUBGRADE, OCST AND ACP OVERLAY

#### Year of Expenditure (YOE) Project Cost Information:

Fund Cat	Federal	State	Local	Total
1	\$332,800	\$83,200		\$416,000
LOCAL CONT			\$4,900,000	\$4,900,000
YOE Cost:	\$332,800	\$83,200	\$4,900,000	\$5,316,000

MONTGOMERY TXDOT HOUSTON DISTRICT

0912-37-171 MARY WAGNER RD 10892 AT HOSTETTER CREEK

FY2008 1/1/2008

12979

REPLACE BRIDGE AND APPROACHES

#### Year of Expenditure (YOE) Project Cost Information:

C----

F....................................

lotai	Local	State	Federal	Fund Cat
\$395,200		\$79,040	\$316,160	6
\$395,200		\$79,040	\$316,160	YOE Cost:

MONTGOMERY THE DISTRICT (BRAZOS TRANSIT DISTRICT)

MONTGOMERY COUNTY

VA VA ADMINISTRATIVE EXPENDITURES FOR PUBLIC TRANSPORTATION IN MONTGOMERY COUNTY (FY 2008): FED=\$250.000: ST=\$250.000: TTL=\$500.000 WILL BE

PROGRAMMED IN STIP BY TXDOT PTN

FY2008 10/1/2007

#### Year of Expenditure (YOE) Project Cost Information:

	Fund Cat	Federal	State	Local	Total
_	5311				
_	YOE Cost:				

Houston-Galveston Area Council

T-4-1

#### 2011-2014 TRANSPORTATION IMPROVEMENT PROGRAM PROGRESS FROM 2008-2011 TRANSPORTATION IMPROVEMENT PROGRAM

COUNTY **CSJ NUMBER** MPO ID SPONSOR ID

FY2008

**SPONSOR** STREET FROM LIMIT

TO LIMIT

**MONTGOMERY COUNTY PROJECTS** 

Grouped by County and Sorted by Street, CSJ Number and MPOID

PROJECT DESCRIPTION

**FISCAL YEAR** LET DATE

MONTGOMERY THE DISTRICT (BRAZOS TRANSIT DISTRICT)

12981

MONTGOMERY COUNTY

VA 10/1/2007 OPERATING EXPENDITURES FOR PUBLIC TRANSPORTATION

IN MONTGOMERY COUNTY (FY 2008): FED=\$666,000; ST=\$666,000; TTL=\$1,332,000 WILL BE PROGRAMMED IN STIP

FY 2009 3 TYPE 3 VEHICLES @ \$61K EACH AND 3 MOBILE DATA TERMINALS FOR ELDERLY AND DISABLED PROGRAM

BY TXDOT PTN

Year of Expenditure (YOE) Project Cost Information:

Fund Cat Federal State Local Total 5311 YOE Cost:

MONTGOMERY THE DISTRICT (BRAZOS TRANSIT DISTRICT)

MONTGOMERY COUNTY

14642 VA VA

FY2009 8/1/2009

Year of Expenditure (YOE) Project Cost Information:

Fund Cat Federal State Local Total 5310 \$194,100 \$194,100 YOE Cost: \$194,100 \$194,100

MONTGOMERY TXDOT HOUSTON DISTRICT

MONTGOMERY COUNTY

14645 VA VA

8/1/2009 FY2009

MONTGOMERY COMMITTEE ON AGING PURCHASE OF

SERVICES PREVENTATIVE MAINTENANCE 1 TYPE 3 VEHICLE

Year of Expenditure (YOE) Project Cost Information:

**Fund Cat** Total Federal State Local 5311 \$255,000 \$255,000 \$255,000 YOE Cost: \$255,000

MONTGOMERY TXDOT HOUSTON DISTRICT

0912-37-166 **OLD HIGHWAY 105** 11317 AT CANEY CREEK

FY2008 1/1/2008 REPLACE BRIDGE AND APPROACHES

Year of Expenditure (YOE) Project Cost Information:

**Fund Cat** Total Federal State Local 6 \$2,496,000 \$624,000 \$3.120.000 YOE Cost: \$2,496,000 \$624.000 \$3.120.000

MONTGOMERY MONTGOMERY COUNTY

RICHARDS RD

HANNA RD 10840

RAYFORD RD

FY2008 4/1/2008 WIDEN 2-LANE TO 4-LANE DIVIDED

Year of Expenditure (YOE) Project Cost Information:

**Fund Cat** Federal State Local Total LOCAL \$1,380,000 \$1,380,000 \$1,380,000 \$1,380,000 YOE Cost:

June 30, 2010

T-4-1

#### HOUSTON-GALVESTON MPO

2011-2014 TRANSPORTATION IMPROVEMENT PROGRAM PROGRESS FROM 2008-2011 TRANSPORTATION IMPROVEMENT PROGRAM

CRONCOR

MONTGOMEDY COUNTY DRO JECTS

COUNTY
CSJ NUMBER
MPO ID
SPONSOR ID
FISCAL YEAR

959

SPONSOR STREET FROM LIMIT TO LIMIT

MONTGOMERY COUNTY PROJECTS

Grouped by County and Sorted by Street, CSJ Number and MPOID

PROJECT DESCRIPTION

MONTGOMERY MONTGOMERY COUNTY

LET DATE

SEVEN COVES RD

SH 75

FM 2432

FY2008 3/1/2008

CONSTRUCT NEW 2-LANE ROADWAY

Year of Expenditure (YOE) Project Cost Information:

 Fund Cat
 Federal
 State
 Local
 Total

 LOCAL
 -- -- \$6,798,389
 \$6,798,389

 YOE Cost:
 -- -- \$6,798,389
 \$6,798,389

MONTGOMERY TXDOT HOUSTON DISTRICT

0912-37-181

SH 149, FM 830 & FM 1314

14114 VA

VA

FY2008 1/1/2008

BASE REPAIR, CRACK SEAL AND PAVEMENT MARKINGS

Year of Expenditure (YOE) Project Cost Information:

Fund Cat	Federal	State	Local	Total
1	\$830,336	\$207,584		\$1,037,920
YOE Cost:	\$830,336	\$207,584		\$1,037,920

REHABILITATE BRIDGE AND APPROACHES

MONTGOMERY TXDOT HOUSTON DISTRICT

0912-37-184

SHAKEY HOLLOW RD

13978 AT SPRING BR

FY2010 9/1/2009

Year of Expenditure (YOE) Project Cost Information:

Fund Cat	Federal	State	Local	Total
6	\$341,958	\$42,744	\$42,744	\$427,448
LOCAL CONT			\$29,000	\$29,000
YOE Cost:	\$341,958	\$42,744	\$71,744	\$456,448

REPLACE BRIDGE (NBI# 12170AA0919001)

MONTGOMERY TXDOT HOUSTON DISTRICT

0912-37-182 STAGECOACH RD

13976 AT LAKE HARDIN BRANCH

FY2008 7/1/2008

Year of Expenditure (YOE) Project Cost Information:

YOE Cost:	\$209,664	\$26,208	\$28,208	\$264,080
LOCAL CONT			\$2,000	\$2,000
6	\$209,664	\$26,208	\$26,208	\$262,080
Fund Cat	Federal	State	Local	Total

MONTGOMERY THE DISTRICT (BRAZOS TRANSIT DISTRICT)

THE WOODLANDS

OPERATING EXPENDITURES FOR PUBLIC TRANSPORTATION IN THE WOODLANDS (FY 2008)

12933 VA

VA

FY2008 10/1/2007

Year of Expenditure (YOE) Project Cost Information:

	Fund Cat	Federal	State	Local	Total
_	5307	\$1,190,043	\$268,350	\$921,693	\$2,380,086
	YOE Cost:	\$1,190,043	\$268,350	\$921,693	\$2,380,086

Houston-Galveston Area Council June 30, 2010

F....................................

2011-2014 TRANSPORTATION IMPROVEMENT PROGRAM PROGRESS FROM 2008-2011 TRANSPORTATION IMPROVEMENT PROGRAM

**MONTGOMERY COUNTY PROJECTS** 

COUNTY **CSJ NUMBER** MPO ID SPONSOR ID

**FISCAL YEAR** 

**SPONSOR** STREET FROM LIMIT TO LIMIT

LET DATE

Grouped by County and Sorted by Street, CSJ Number and MPOID

PROJECT DESCRIPTION

MONTGOMERY THE DISTRICT (BRAZOS TRANSIT DISTRICT)

THE WOODLANDS

PLANNING EXPENDITURES FOR PUBLIC TRANSPORTATION IN

THE WOODLANDS (FY 2008)

12977 VA

FY2008 10/1/2007

Year of Expenditure (YOE) Project Cost Information:

Fund Cat Federal State Local Total 5307 \$78,653 \$78,653 YOE Cost: \$78,653 \$78,653

MONTGOMERY THE DISTRICT (BRAZOS TRANSIT DISTRICT)

THE WOODLANDS

OPERATING EXPENDITURES FOR PUBLIC TRANSPORTATION IN THE WOODLANDS (FY 2009)

14468 VA VA

FY2009 9/1/2008

Year of Expenditure (YOE) Project Cost Information:

Fund Cat Federal State Local Total 5307 \$1,265,940 \$301,524 \$964.416 \$2.531.880 \$1,265,940 \$301,524 \$964,416 \$2,531,880 YOE Cost:

MONTGOMERY THE DISTRICT (BRAZOS TRANSIT DISTRICT)

THE WOODLANDS

PLANNING EXPENDITURES FOR PUBLIC TRANSPORTATION IN

THE WOODLANDS (FY 2009)

14471 VA

VA

9/1/2008 FY2009

Year of Expenditure (YOE) Project Cost Information:

Total Fund Cat Federal State Local 5307 \$65,000 \$65,000 YOE Cost: \$65,000 \$65,000

THE DISTRICT (BRAZOS TRANSIT DISTRICT) MONTGOMERY

THE WOODLANDS UZA

VA

14980

VA

FY2009 8/1/2008 PURCHASE CLEAN FUEL BUSES: 30-FT, LIQUEFIED

PETROLEUM GAS, ADA ACCESSIBLE, RUBBER TIRE TROLLEY VEHICLES FOR EXPANSION OF SERVICE IN THE WOODLANDS

**CORRIDOR** 

Year of Expenditure (YOE) Project Cost Information:

**Fund Cat** Total Federal State Local 5309 \$259,000 \$259.000 YOE Cost: \$259,000 \$259.000

MONTGOMERY TXDOT HOUSTON DISTRICT

0177-05-092 9999

US 59 N LIBERTY C/L

1.0 MI S OF FM 2090

FY2009 3/1/2009 WIDEN TO 6 MAIN LANES, GRADE SEPARATIONS AND

RECONSTRUCT

SB FRONTAGE ROAD AND SECTIONS OF NB FRONTAGE ROAD

Year of Expenditure (YOE) Project Cost Information:

**Fund Cat** Federal State Local Total 2 \$25,143,920 \$6,285,980 \$31,429,900 \$6,285,980 \$31,429,900 YOE Cost: \$25,143,920

2011-2014 TRANSPORTATION IMPROVEMENT PROGRAM PROGRESS FROM 2008-2011 TRANSPORTATION IMPROVEMENT PROGRAM

COUNTY CSJ NUMBER MPO ID SPONSOR ID

**FISCAL YEAR** 

SPONSOR STREET FROM LIMIT TO LIMIT

**MONTGOMERY COUNTY PROJECTS** 

Grouped by County and Sorted by Street, CSJ Number and MPOID

PROJECT DESCRIPTION

MONTGOMERY TXDOT HOUSTON DISTRICT

LET DATE

0177-05-104 US 59 N

13468 0.253 MI S OF FM 1485

ALONG CANEY CREEK TRIBUTARY

FY2008 1/1/2008

CONSTRUCT DETENTION FACILITY WITH CHANNEL

**IMPROVEMENTS** 

Year of Expenditure (YOE) Project Cost Information:

 Fund Cat
 Federal
 State
 Local
 Total

 2
 \$821,728
 \$205,432
 -- \$1,027,160

 YOE Cost:
 \$821,728
 \$205,432
 -- \$1,027,160

LANDSCAPE DEVELOPMENT

MONTGOMERY TXDOT HOUSTON DISTRICT

0177-05-107

US 59 N

14014 MEMORIAL / RIVER OAKS

MONTGOMERY/HARRIS COUNTY LINE

FY2008 5/1/2008

Year of Expenditure (YOE) Project Cost Information:

 Fund Cat
 Federal
 State
 Local
 Total

 10
 \$832,000
 \$208,000
 -- \$1,040,000

 YOE Cost:
 \$832,000
 \$208,000
 -- \$1,040,000

WIDEN FROM 4-LANE DIVIDED TO 6-LANE DIVIDED

MONTGOMERY MONTGOMERY COUNTY

WOODLANDS PKWY

7920 KUYKENDAHL RD GOSLING RD

FY2009 4/1/2009

Year of Expenditure (YOE) Project Cost Information:

 Fund Cat
 Federal
 State
 Local
 Total

 LOCAL
 -- -- \$1,588,000
 \$1,588,000

 YOE Cost:
 -- -- \$1,588,000
 \$1,588,000

MONTGOMERY THE DISTRICT (BRAZOS TRANSIT DISTRICT)

0912-37-194 WOODLANDS TOWN CENTER

11017 VA VA

FY2010 9/1/2009

WOODLANDS TOWN CENTER TRANSIT CORRIDOR ADA

ENHANCEMENT PROGRAM

Year of Expenditure (YOE) Project Cost Information:

 Fund Cat
 Federal
 State
 Local
 Total

 5
 \$1,550,000
 -- \$387,500
 \$1,937,500

 LOCAL CONT
 -- -- \$1,162,500
 \$1,162,500

 YOE Cost:
 \$1,550,000
 -- \$1,550,000
 \$3,100,000

MONTGOMERY THE DISTRICT (BRAZOS TRANSIT DISTRICT)

0912-37-195 WOODLANDS TOWN CENTER

3050 TURNING BASIN

LAKE WOODLANDS

FY2009 5/1/2009

CONSTRUCTION OF TRANSITWAY, WATERWAY AND

PEDESTRIAN AMENITIES

Year of Expenditure (YOE) Project Cost Information:

**Fund Cat** Federal State Local Total 5 \$6.267.600 \$1.566.900 \$7.834.500 LOCAL CONT \$5,723,572 \$5,723,572 YOE Cost: \$6,267,600 \$7,290,472 \$13.558.072

Houston-Galveston Area Council June 30, 2010

2011-2014 TRANSPORTATION IMPROVEMENT PROGRAM PROGRESS FROM 2008-2011 TRANSPORTATION IMPROVEMENT PROGRAM

OR MULTIPLE COUNTY PROJECTS

COUNTY SPONSOR
CSJ NUMBER STREET
MPO ID FROM LIMIT
SPONSOR ID TO LIMIT
FISCAL YEAR LET DATE

Grouped by County and Sorted by Street, CSJ Number and MPOID

PROJECT DESCRIPTION

ITS IMPROVEMENT)

MULTIPLE CITY OF GALVESTON

CITY OF GALVESTON

12982 VA VA

FY2008 8/1/2008

CAPITAL PROJECTS FOR ELDERLY AND DISABLED PROGRAM (FY 2008):1 TYPE 3 VEHICLE AND COMPUTER DISPATCH

IMPLEMENT ACCESS MANAGEMENT TREATMENTS (INCLUDES

EQUIPMENT

Year of Expenditure (YOE) Project Cost Information:

 Fund Cat
 Federal
 State
 Local
 Total

 5310
 \$129,841
 -- \$26,328
 \$156,169

 YOE Cost:
 \$129,841
 -- \$26,328
 \$156,169

MULTIPLE TXDOT HOUSTON DISTRICT

1685-01-091 FM 1960

11984 MILLS RD (W OF SH 249)

GATEWICK RD (E OF IH 45)

FY2009 8/1/2009

Year of Expenditure (YOE) Project Cost Information:

 Fund Cat
 Federal
 State
 Local
 Total

 7
 \$2,205,000
 \$551,250
 -- \$2,756,250

 YOE Cost:
 \$2,205,000
 \$551,250
 -- \$2,756,250

MULTIPLE GULF COAST CENTER

GALVESTON/BRAZORIA COUNTIES

CAPITAL PROJECTS FOR ELDERLY & DISABLED (FY 2008): PREVENTATIVE MAINTENANCE PURCHASE OF SERVICES

14532 VA VA

FY2008 8/1/2008

Year of Expenditure (YOE) Project Cost Information:

 Fund Cat
 Federal
 State
 Local
 Total

 5310
 \$170,000
 -- \$5,000
 \$175,000

 YOE Cost:
 \$170,000
 -- \$5,000
 \$175,000

MULTIPLE GULF COAST CENTER

GALVESTON/BRAZORIA COUNTIES

GULF COAST CENTER PURCHASE OF SERVICES FOR

ELDERLY AND DISABLED

14641 VA VA

FY2009 8/1/2009

Year of Expenditure (YOE) Project Cost Information:

 Fund Cat
 Federal
 State
 Local
 Total

 5310
 \$168,304
 -- -- \$168,304

 YOE Cost:
 \$168,304
 -- -- \$168,304

MULTIPLE H-GAC

0912-00-375 HOUSTON-GALVESTON TRANSPORTATION MANAGEM

H-GAC SPECIAL DISTRICT IMPLEMENTATION FOR FUTURE BIKE AND PEDESTRIAN IMPROVEMENTS

11975 VA VA

FY2010 9/1/2009

Year of Expenditure (YOE) Project Cost Information:

 Fund Cat
 Federal
 State
 Local
 Total

 5
 -- -- -- -- 

 YOE Cost:
 -- -- -- --

# 2011-2014 TRANSPORTATION IMPROVEMENT PROGRAM PROGRESS FROM 2008-2011 TRANSPORTATION IMPROVEMENT PROGRAM

COUNTY SPONSOR
CSJ NUMBER STREET
MPO ID FROM LIMIT
SPONSOR ID TO LIMIT
FISCAL YEAR LET DATE

**MULTIPLE COUNTY PROJECTS** 

Grouped by County and Sorted by Street, CSJ Number and MPOID

PROJECT DESCRIPTION

MULTIPLE H-GAC REGIONAL VANPOOL PROGRAM (FY 2010)

0912-00-389 HOUSTON-GALVESTON TRANSPORTATION MANAGEM

13697 VA VA

FY2010 2/1/2010

#### Year of Expenditure (YOE) Project Cost Information:

Fund Cat	Federal	State	Local	Total
 7	\$2,558,976		\$639,744	\$3,198,720
 YOE Cost:	\$2,558,976		\$639,744	\$3,198,720

MULTIPLE H-GAC 0912-00-395 HOUSTON-GALVESTON TRANSPORTATION MANAGEM

14548 VA VA FY2010 7/1/2010 ACCESS MANAGEMENT CORRIDOR STUDIES (INCLUDING BF 1960A FROM W OF LEE RD TO E OF HUMBLE), LIVABLE CENTERS INITIATIVE STUDIES AND SUB-REGIONAL PLANNING INITIATIVE STUDIES

#### Year of Expenditure (YOE) Project Cost Information:

Fund Cat	Federal	State	Local	Total
7	\$4,200,000		\$1,050,000	\$5,250,000
YOE Cost:	\$4,200,000		\$1,050,000	\$5,250,000

MULTIPLE METRO

METRO SERVICE AREA

11780 VA VA FY2009 8/1/2009 LIBERTY CAB PURCHASE OF 5 RAMP-EQUIPPED DODGE CARAVAN VEHICLES FOR PROVISION OF TAXICAB SERVICES TO ASA ELIGIBLE PATRONS. 3-YEAR OPERATING

Year of Expenditure (YOE) Project Cost Information:

Fund Cat	Federal	State	Local	Total
5317	\$191,529		\$69,720	\$261,249
YOE Cost:	\$191,529		\$69,720	\$261,249

MULTIPLE METRO PROJECT MANAGEMENT

METRO SERVICE AREA

14539 VA VA

FY2008 8/1/2008

# Year of Expenditure (YOE) Project Cost Information:

Total	Local	State	Federal	Fund Cat
\$50,000			\$50,000	5316
\$50,000			\$50,000	YOE Cost:

MULTIPLE METRO GULF COAST CENTER/CONNECT TRANSIT PARK&RIDE LOCATED: SH 288 @CR 59 SERVICE BETWEEN THE TEXAS

MEDICAL CENTER AND CITY OF PEARLAND

FY2009 8/1/2009

11774

AT CR 59

#### Year of Expenditure (YOE) Project Cost Information:

_	Fund Cat	Federal	State	Local	Total
	5316	\$1,847,431		\$1,023,040	\$2,870,471
	YOE Cost:	\$1,847,431		\$1,023,040	\$2,870,471

Houston-Galveston Area Council

14457

#### HOUSTON-GALVESTON MPO

2011-2014 TRANSPORTATION IMPROVEMENT PROGRAM PROGRESS FROM 2008-2011 TRANSPORTATION IMPROVEMENT PROGRAM

SPONSOR MULTIPLE COUNTY PROJECTS

COUNTY SPONSOR
CSJ NUMBER STREET
MPO ID FROM LIMIT
SPONSOR ID TO LIMIT
FISCAL YEAR LET DATE

Grouped by County and Sorted by Street, CSJ Number and MPOID

PROJECT DESCRIPTION

MULTIPLE TXDOT HOUSTON DISTRICT HOUSTON AMERICAN RED CROSS 3 TYPE 2 VEHICLE

TXDOT HOUSTON DISTRICT PURCHASE FOR THE ELDERLY & DISABLED PROGRAM (FY 2009)

VA 2

VA FY2009 9/1/2008

Year of Expenditure (YOE) Project Cost Information:

Fund Cat	Federal	State	Local	Total
5310	\$161,650		\$11,540	\$173,190
YOE Cost:	\$161,650		\$11,540	\$173,190

MULTIPLE TXDOT HOUSTON DISTRICT CORRIDOR STUDY, PE/EA, T&R ANALYSIS AND ROW MAPPING 0912-00-312 US 59N THRU MONTGOMERY AND HARRIS TO IH 10E T OF SH 6 (SEGMENTS H AND I-1)

14213 VA VA

FY2010 9/1/2009

Year of Expenditure (YOE) Project Cost Information:

	Fund Cat	Federal	State	Local	Total
	2		\$8,000,000		\$8,000,000
Y	DE Cost:		\$8,000,000		\$8,000,000

MULTIPLE H-GAC
0912-00-344 VARIOUS
11992 VA
VA
FY2008 9/1/2007

SIP VOLUNTARY MOBILE EMISSIONS REDUCTION PROGRAM:

CMAQ 100%

Year of Expenditure (YOE) Project Cost Information:

	Fund Cat	Federal	State	Local	Total
	5	\$8,377,285			\$8,377,285
_	YOE Cost:	\$8,377,285			\$8,377,285

MULTIPLE H-GAC
0912-00-354 VARIOUS
13587 VA
VA
FY2008 2/1/2008

PLANNING AND FEASIBILITY STUDIES FOR LIVABLE CENTERS

Year of Expenditure (YOE) Project Cost Information:

_	Fund Cat	Federal	State	Local	Total
_	7	\$1,500,000		\$375,000	\$1,875,000
_	YOE Cost:	\$1,500,000		\$375,000	\$1,875,000

MULTIPLE H-GAC
0912-00-356 VARIOUS
13629 VA
VA
FY2008 6/1/2008

3-YEAR VISIONING PLANNING STUDY TO DEVELOP SUB-REGIONAL TRANSPORTATION PLANS TO ACCOMMODATE

FUTURE GROWTH AND DEVELOPMENT

Year of Expenditure (YOE) Project Cost Information:

Fund Cat	Federal	State	Local	Total
7	\$1,500,000		\$375,000	\$1,875,000
YOE Cost:	\$1,500,000		\$375,000	\$1,875,000

# 2011-2014 TRANSPORTATION IMPROVEMENT PROGRAM PROGRESS FROM 2008-2011 TRANSPORTATION IMPROVEMENT PROGRAM

COUNTY	SPONSOR	MULTIPLE CO	UNTY PROJECTS			
CSJ NUMBER MPO ID SPONSOR ID FISCAL YEAR	STREET FROM LIMIT TO LIMIT LET DATE	Grouped by County and Sorted by Street, CSJ Number and MPOID  PROJECT DESCRIPTION				
MULTIPLE 0912-00-357 13705 FY2009	H-GAC VARIOUS VA VA 8/1/2009		CLEAN AIR AC	TION PROGRAM (F	Y 2009, FY 2010	, FY 2011)
		Year of Expendit	ure (YOE) Project Cost	Information:		
		Fund Cat	Federal	State	Local	Tota
		5	\$3,074,000			\$3,074,000
		YOE Cost:	\$3,074,000			\$3,074,000
MULTIPLE 0912-00-361 13703 FY2010	H-GAC VARIOUS VA VA 9/1/2009		CLEAN CITIES/	CLEAN VEHICLES	PROGRAM (FY 2	2010)
1 12010	9/1/2009	Year of Expendit	ure (YOE) Project Cost	Information:		
		Fund Cat	Federal	State	Local	Tota
		5	\$8,000,000			\$8,000,000
		YOE Cost:	\$8,000,000			\$8,000,000
MULTIPLE 0912-00-363	H-GAC VARIOUS		CLEAN CITIES/	CLEAN VEHICLES	PROGRAM (FY 2	2008)
			ure (YOE) Project Cost	Information:		
0912-00-363 13716	VARIOUS VA VA	Fund Cat	ure (YOE) Project Cost Federal		PROGRAM (FY 2	Tota
0912-00-363 13716	VARIOUS VA VA	Fund Cat	ure (YOE) Project Cost Federal \$8,000,000	Information:		Tota \$8,000,000
0912-00-363 13716 FY2009	VARIOUS VA VA	Fund Cat	wre (YOE) Project Cost Federal \$8,000,000 \$8,000,000	Information: State	Local 	Tota \$8,000,000 \$8,000,000
0912-00-363 13716	VARIOUS VA VA	Fund Cat  5  YOE Cost:	Federal \$8,000,000 \$8,000,000 COMMUTE SOI (FY 2010)	Information: State LUTIONS STAFF M	Local 	Tota \$8,000,000 \$8,000,000
0912-00-363 13716 FY2009 MULTIPLE 0912-00-365 13694	VARIOUS VA VA 9/1/2008  H-GAC VARIOUS VA VA	Fund Cat  5  YOE Cost:  Year of Expendit	Federal \$8,000,000 \$8,000,000 COMMUTE SOI (FY 2010)	Information: State LUTIONS STAFF M. Information:	Local 	Tota \$8,000,000 \$8,000,000 OUTREACH
0912-00-363 13716 FY2009 MULTIPLE 0912-00-365 13694	VARIOUS VA VA 9/1/2008  H-GAC VARIOUS VA VA	Fund Cat  5  YOE Cost:  Year of Expendit  Fund Cat	Federal \$8,000,000 \$8,000,000 COMMUTE SOI (FY 2010)  ure (YOE) Project Cost	Information: State LUTIONS STAFF M	Local 	Tota \$8,000,000 \$8,000,000 OUTREACH
0912-00-363 13716 FY2009 MULTIPLE 0912-00-365 13694	VARIOUS VA VA 9/1/2008  H-GAC VARIOUS VA VA	Fund Cat  5  YOE Cost:  Year of Expendit  Fund Cat  5	Federal \$8,000,000 \$8,000,000 COMMUTE SOI (FY 2010)  ure (YOE) Project Cost Federal \$945,000	Information: State LUTIONS STAFF M. Information:	Local ARKETING AND	Tota \$8,000,000 \$8,000,000 OUTREACH Tota \$945,000
0912-00-363 13716 FY2009 MULTIPLE 0912-00-365 13694	VARIOUS VA VA 9/1/2008  H-GAC VARIOUS VA VA	Fund Cat  5  YOE Cost:  Year of Expendit  Fund Cat	Federal \$8,000,000 \$8,000,000 COMMUTE SOI (FY 2010)  ure (YOE) Project Cost	Information: State LUTIONS STAFF M. Information: State	Local ARKETING AND Local	Tota \$8,000,000 \$8,000,000 OUTREACH Tota \$945,000
0912-00-363 13716 FY2009 MULTIPLE 0912-00-365 13694	VARIOUS VA VA 9/1/2008  H-GAC VARIOUS VA VA	Year of Expendit Fund Cat  5  YOE Cost:	ure (YOE) Project Cost Federal \$8,000,000 \$8,000,000 COMMUTE SOI (FY 2010)  ure (YOE) Project Cost Federal \$945,000 \$945,000	Information: State LUTIONS STAFF M.  Information: State LUTIONS PROGRA	Local ARKETING AND  Local	Tota \$8,000,000 \$8,000,000
MULTIPLE 0912-00-365 13694 FY2010  MULTIPLE 0912-00-365 13694 FY2010	VARIOUS VA VA 9/1/2008  H-GAC VARIOUS VA VA 9/1/2009  H-GAC VARIOUS VA VA VA	Year of Expendit Fund Cat  5  YOE Cost:	Federal \$8,000,000 \$8,000,000 COMMUTE SOI (FY 2010)  ure (YOE) Project Cost Federal \$945,000 \$945,000 COMMUTE SOI	Information: State LUTIONS STAFF M.  Information: State LUTIONS PROGRA	Local ARKETING AND  Local	Tota \$8,000,000 \$8,000,000 OUTREACH Tota \$945,000
MULTIPLE 0912-00-365 13694 FY2010  MULTIPLE 0912-00-365 13694 FY2010	VARIOUS VA VA 9/1/2008  H-GAC VARIOUS VA VA 9/1/2009  H-GAC VARIOUS VA VA VA	Year of Expendit  Fund Cat  5  YOE Cost:  Year of Expendit  Fund Cat  5  YOE Cost:	Federal \$8,000,000 \$8,000,000 COMMUTE SOI (FY 2010)  ure (YOE) Project Cost Federal \$945,000 \$945,000 COMMUTE SOI	Information: State LUTIONS STAFF M.  Information: State LUTIONS PROGRA  Information:	Local ARKETING AND  Local M (FY 2010)	Tota \$8,000,000 \$8,000,000 OUTREACH Tota \$945,000 \$945,000

Houston-Galveston Area Council June 30, 2010

FY2009

# HOUSTON-GALVESTON MPO 2011-2014 TRANSPORTATION IMPROVEMENT PROGRAM

PROGRESS FROM 2008-2011 TRANSPORTATION IMPROVEMENT PROGRAM

COUNTY SPONSOR
CSJ NUMBER STREET
MPO ID FROM LIMIT
SPONSOR ID TO LIMIT
FISCAL YEAR LET DATE

**MULTIPLE COUNTY PROJECTS** 

Grouped by County and Sorted by Street, CSJ Number and MPOID

PROJECT DESCRIPTION

MULTIPLE H-GAC 0912-00-371 VARIOUS 13699 VA VA

6/1/2009

REGIONAL VANPOOL PROGRAM (FY 2009) CMAQ

Year of Expenditure (YOE) Project Cost Information:

 Fund Cat
 Federal
 State
 Local
 Total

 5
 \$4,000,000
 -- -- \$4,000,000

 YOE Cost:
 \$4,000,000
 -- -- \$4,000,000

MULTIPLE H-GAC
0912-00-372 VARIOUS
13700 VA
VA
FY2010 9/1/2009

REGIONAL VANPOOL PROGRAM (FY 2010) CMAQ

#### Year of Expenditure (YOE) Project Cost Information:

 Fund Cat
 Federal
 State
 Local
 Total

 5
 \$2,000,000
 -- -- \$2,000,000

 YOE Cost:
 \$2,000,000
 -- -- \$2,000,000

MULTIPLE H-GAC
0912-00-388 VARIOUS
11985 VA
VA
FY2009 7/1/2009

ACCESS MANAGEMENT STUDIES ALONG SIGNIFICANT

CORRIDORS IN THE

REGION (2 OF 5 STUDIES FOR SH 6 FUNDED HEREIN)

#### Year of Expenditure (YOE) Project Cost Information:

 Fund Cat
 Federal
 State
 Local
 Total

 7
 \$800,000
 -- \$200,000
 \$1,000,000

 YOE Cost:
 \$800,000
 -- \$200,000
 \$1,000,000

MULTIPLE H-GAC
0912-00-391 VARIOUS
13630 VA
VA
FY2009 7/1/2009

TOUR-BASED DEMAND MODEL DEVELOPMENT

#### Year of Expenditure (YOE) Project Cost Information:

 Fund Cat
 Federal
 State
 Local
 Total

 7
 \$800,000
 -- \$200,000
 \$1,000,000

 YOE Cost:
 \$800,000
 -- \$200,000
 \$1,000,000

MULTIPLE H-GAC IH 69/HOUSTON TMA FREIGHT ANALYSIS

0912-00-398 VARIOUS LOCATIONS DISTRICTWIDE

14587 VA VA

FY2010 10/1/2009

#### Year of Expenditure (YOE) Project Cost Information:

	Fund Cat	Federal	State	Local	Total
	ARRA	\$2,500,000			\$2,500,000
•	YOE Cost:	\$2,500,000			\$2,500,000

# 2011-2014 TRANSPORTATION IMPROVEMENT PROGRAM PROGRESS FROM 2008-2011 TRANSPORTATION IMPROVEMENT PROGRAM

CSJ NUMBER STREET
MPO ID FROM LIMIT
SPONSOR ID TO LIMIT

**SPONSOR** 

**MULTIPLE COUNTY PROJECTS** 

Grouped by County and Sorted by Street, CSJ Number and MPOID

PROJECT DESCRIPTION

FISCAL YEAR LET DATE

COUNTY

MULTIPLE H-GAC
0912-72-189 VARIOUS LOCATIONS IN HARRIS COUNTY

13647 VA VA

FY2009 7/1/2009

Year of Expenditure (YOE) Project Cost Information:

	•	· / /			
	Fund Cat	Federal	State	Local	Total
_	7	\$640,000		\$160,000	\$800,000
-	YOE Cost:	\$640,000		\$160,000	\$800,000

H-GAC TRAVEL DEMAND MODELING SUPPORT

#### **HOUSTON-GALVESTON MPO** 2011-2014 TRANSPORTATION IMPROVEMENT PROGRAM

PROGRESS FROM 2008-2011 TRANSPORTATION IMPROVEMENT PROGRAM

**WALLER COUNTY PROJECTS** 

**SPONSOR** COUNTY **CSJ NUMBER** STREET FROM LIMIT MPO ID SPONSOR ID TO LIMIT **FISCAL YEAR** LET DATE

Grouped by County and Sorted by Street, CSJ Number and MPOID

PROJECT DESCRIPTION

TXDOT HOUSTON DISTRICT WALLER

0523-01-015 FM 1098 508 US 290 BU 290

FY2009 7/1/2009

Year of Expenditure (YOE) Project Cost Information:

**Fund Cat** Federal State Local Total **ARRA** \$3,930,000 \$3,930,000 YOE Cost: \$3,930,000 \$3,930,000

WIDEN TO 4-LANE DIVIDED URBAN SECTION

WIDEN TO 4-LANE DIVIDED URBAN SECTION

WALLER TXDOT HOUSTON DISTRICT

0523-01-025 FM 1098 11002 US 290

PRAIRIE VIEW A&M CAMPUS ENTRANCE

FY2008 12/1/2007

Year of Expenditure (YOE) Project Cost Information:

Fund Cat Federal State Local Total \$2,800,000 \$700,000 \$3,500,000 YOE Cost: \$2,800,000 \$700,000 \$3,500,000

WALLER TXDOT HOUSTON DISTRICT

FM 359

0527-02-015 FM 1458 14108

**BRAZOS RIVER** 

4/1/2009 FY2009

SUBGRADE WIDENING, SEAL COAT, ACP O/L AND PAVEMENT MARKINGS

Year of Expenditure (YOE) Project Cost Information:

Fund Cat	Federal	State	Local	Total
1	\$1,575,808	\$393,952		\$1,969,760
LOCAL CONT			\$1,433,448	\$1,433,448
YOE Cost:	\$1,575,808	\$393,952	\$1,433,448	\$3,403,208

WALLER TXDOT HOUSTON DISTRICT

1418-01-009 FM 1489 US 90 13901

IH 10 WB FRONTAGE ROAD

FY2008 9/1/2007 SEAL COAT, 1-1/2" OVERLAY AND PAVEMENT MARKINGS

Year of Expenditure (YOE) Project Cost Information:

**Fund Cat** Federal Total State Local 1 \$166,400 \$41,600 \$208,000 \$208,000 YOE Cost: \$166,400 \$41,600

SEAL COAT, OVERLAY AND PAVEMENT MARKINGS

WALLER TXDOT HOUSTON DISTRICT

1418-01-010 FM 1489

14565 IH 10 EB FRONTAGE RD

WALLER/FORT BEND C/L

FY2010 9/1/2009

Year of Expenditure (YOE) Project Cost Information:

Fund Cat Federal State Local Total **ARRA** \$777,940 \$777.940 YOE Cost: \$777,940 \$777.940

# 2011-2014 TRANSPORTATION IMPROVEMENT PROGRAM PROGRESS FROM 2008-2011 TRANSPORTATION IMPROVEMENT PROGRAM

COUNTY SPONSOR
CSJ NUMBER STREET
MPO ID FROM LIMIT
SPONSOR ID TO LIMIT
FISCAL YEAR LET DATE

**WALLER COUNTY PROJECTS** 

Grouped by County and Sorted by Street, CSJ Number and MPOID

PROJECT DESCRIPTION

WALLER TXDOT HOUSTON DISTRICT

0543-01-059 FM 359 14574 BU 290

FORT BEND C/L

FY2010 9/1/2009

Year of Expenditure (YOE) Project Cost Information:

Total	Local	State	Federal	Fund Cat
\$1,657,626			\$1,657,626	ARRA
\$1,657,626			\$1,657,626	YOE Cost:

ADD SHOULDERS AND ACP OVERLAY

SEAL COAT, OVERLAY AND PAVEMENT MARKINGS

WALLER TXDOT HOUSTON DISTRICT

0523-02-030 FM 362 10870 BU US 290

1.943 MI S OF BU 290H

FY2009 4/1/2009

Year of Expenditure (YOE) Project Cost Information:

Total	Local	State	Federal	Fund Cat
\$1,487,200		\$297,440	\$1,189,760	1
\$53,270	\$53,270			LOCAL CONT
\$1,540,470	\$53,270	\$297,440	\$1,189,760	YOE Cost:

REPLACE BRIDGE AND APPROACHES

WALLER TXDOT HOUSTON DISTRICT 0523-02-033 FM 362

11291 AT MOUND CREEK

FY2008

3/1/2008

Year of Expenditure (YOE) Project Cost Information:

_	Fund Cat	Federal	State	Local	Total
	6	\$690,560	\$172,640		\$863,200
_	YOE Cost:	\$690,560	\$172,640		\$863,200

WALLER TXDOT HOUSTON DISTRICT

0523-02-035 FM 362

12844 350' W OF FM 362

3,285' W OF FM 362

FY2008 10/1/2007

RESHAPING AND STABILIZE EROSION AT MILLER DRAINAGE EASEMENT

EASEMENT

Year of Expenditure (YOE) Project Cost Information:

Total	Local	State	Federal	Fund Cat	
\$572,000		\$114,400	\$457,600	1	_
\$572,000		\$114,400	\$457,600	YOE Cost:	_

WALLER TXDOT HOUSTON DISTRICT

0523-02-039 FM 362 13889 BU 290H

US 290

FY2010 12/1/2009

SEAL COAT, PFC OVERLAY AND PAVEMENT MARKINGS

Year of Expenditure (YOE) Project Cost Information:

Fund Cat	Federal	State	Local	Total
1	\$209,664	\$52,416		\$262,080
LOCAL CONT			\$15,045	\$15,045
YOE Cost:	\$209,664	\$52,416	\$15,045	\$277,125

Houston-Galveston Area Council June 30, 2010

2011-2014 TRANSPORTATION IMPROVEMENT PROGRAM PROGRESS FROM 2008-2011 TRANSPORTATION IMPROVEMENT PROGRAM

**WALLER COUNTY PROJECTS** 

COUNTY SPONSOR
CSJ NUMBER STREET
MPO ID FROM LIMIT
SPONSOR ID TO LIMIT
FISCAL YEAR LET DATE

Grouped by County and Sorted by Street, CSJ Number and MPOID

REPLACE BRIDGE

PROJECT DESCRIPTION

WALLER TXDOT HOUSTON DISTRICT

0523-02-041 FM 362

14560 0.5 MI N. OF CLAPP RD

FM 529 (E)

FY2009 4/1/2009

Year of Expenditure (YOE) Project Cost Information:

Fund Cat	Federal	State	Local	Total
1		\$1,100,000		\$1,100,000
YOE Cost:		\$1,100,000		\$1,100,000

SEAL COAT AND 1.5" OVERLAY, PAVEMENT MARKINGS

WALLER TXDOT HOUSTON DISTRICT

0912-56-028 GARRETT RD 9614 AT IRONS CREEK

FY2009 4/1/2009

Year of Expenditure (YOE) Project Cost Information:

Fund Cat	Federal	State	Local	Total
6	\$873,600	\$218,400		\$1,092,000
YOE Cost:	\$873,600	\$218,400		\$1,092,000

REPLACE BRIDGE AND APPROACHES (NBI# 12237AA0222001)

REPLACE BRIDGE AND APPROACHES (NBI# 12237AA0222002)

SEAL COAT, PFC OVERLAY AND PAVEMENT MARKINGS

WALLER WALLER COUNTY

0912-56-906 JOSEPH RD

14216 AT WALNUT CREEK

FY2009 1/1/2009

Year of Expenditure (YOE) Project Cost Information:

 Fund Cat	Federal	State	Local	Total
 LOCAL			\$759,696	\$759,696
YOE Cost:			\$759,696	\$759,696

WALLER WALLER COUNTY

0912-56-908 JOSEPH RD

14217 AT BRUSHY CREEK

FY2009 6/1/2009

Year of Expenditure (YOE) Project Cost Information:

_	Fund Cat	Federal	State	Local	Total
_	6			\$1,144,477	\$1,144,477
_	YOE Cost:			\$1,144,477	\$1,144,477

WALLER TXDOT HOUSTON DISTRICT

0114-11-075 US 290

13884 BLASINGAME RD

**BRAZOS RIVER BRIDGE** 

FY2010 12/1/2009

Year of Expenditure (YOE) Project Cost Information:


Total	Local	State	Federal	Fund Cat
\$3,815,760		\$763,152	\$3,052,608	1
\$579,414	\$579,414			LOCAL CONT
\$4,395,174	\$579,414	\$763,152	\$3,052,608	YOE Cost:

# 2011-2014 TRANSPORTATION IMPROVEMENT PROGRAM PROGRESS FROM 2008-2011 TRANSPORTATION IMPROVEMENT PROGRAM


**WALLER COUNTY PROJECTS** COUNTY **SPONSOR CSJ NUMBER** STREET Grouped by County and Sorted by Street, CSJ Number and MPOID MPO ID FROM LIMIT PROJECT DESCRIPTION SPONSOR ID TO LIMIT **FISCAL YEAR** LET DATE WALLER COLORADO VALLEY TRANSIT OPERATING EXPENDITURES FOR RURAL/NON-URBANIZED PUBLIC TRANSPORTATION IN WALLER COUNTY (FY WALLER COUNTY 2008);FED=\$98,245; ST=\$107,508; LOCAL=\$30,000; 12973 VA TTL=\$235.753 WILL BE PROGRAMMED IN STIP BY TXDOT PTN VA FY2008 10/1/2007 Year of Expenditure (YOE) Project Cost Information: **Fund Cat** Federal State Local Total 5311 YOE Cost: WALLER COLORADO VALLEY TRANSIT OPERATING EXPENDITURES FOR PUBLIC TRANSPORTATION IN WALLER COUNTY (FY 2009) WALLER COUNTY 14265 VA VA FY2009 9/1/2008 Year of Expenditure (YOE) Project Cost Information: Fund Cat Federal State Local Total 5311 YOE Cost: WALLER **COLORADO VALLEY TRANSIT** 1 TYPE 3 VEHICLE \$58K EACH FOR ELDERLY & DISABLED **PROGRAM** WALLER COUNTY 14643 VA VΑ FY2009 8/1/2009 Year of Expenditure (YOE) Project Cost Information:

			· , ,	•
Total	Local	State	Federal	Fund Cat
\$61,000			\$61,000	5310
\$61,000			\$61,000	YOE Cost:

Houston-Galveston Area Council June 30, 2010



# Appendix B Project Development



Appendix B B-3

## **Appendix B — Project Development**

#### Project Development for the TIP

The TIP Project Development Guidelines, as approved by the Transportation Policy Council (TPC) on September 24, 2004, state:

- Added capacity<sup>1</sup> roadway projects must complete preliminary engineering and environmental work as a precondition to selection for construction in the TIP. Projects must have 70% of right of way acquired and/or statement explaining conditions for purchasing remaining right of way; and
- Once a project is programmed into one TIP they are allowed to carry forward into one subsequent TIP. After that, a project must re-compete for funding for STP and CMAQ.
- Projects will not be considered if the federal requested amount is equal to or higher than half the expected funding for the effective funding category.
- Any project in the short range element of *Regional Transportation Plan 2035 RTP* (through 2017) may be programmed in the TIP for PE/EA if:
  - A local government/agency sponsor agrees to undertake the PE/EA with local funds;
     or
  - A local government/agency sponsor agrees to match available federal funds set aside for PE/EA.
- System upgrades, RCTSS, ATMS, interconnects, and other signalization system improvements are eligible for CMAQ funding. CMAQ funds will <u>not</u> be used for normal operations/maintenance projects or individual signalization projects in the TIP.
- For some accelerated construction projects (freeway widenings, etc.), associated signalization improvement projects may be considered for advancement to the Funded TIP.
- Air quality conformity exempt projects not included in the RTP Short Range listing may be considered for advancement to the Funded TIP.
- Construction of new projects <u>not</u> in a previous TIP may <u>not</u> be programmed in the first two years of a
  TIP until the completion of PE/EA. Projects which are undergoing PE/EA may be programmed in the
  third or fourth year of the TIP.
- TIP projects will be reviewed regularly to reassess project readiness. Recommendations may be made to accelerate other construction projects based on extended delays to one or more TIP projects.

#### Project Readiness for the TIP

The TIP is the implementation device for the Regional Transportation Plan. It details an implementation

<sup>&</sup>lt;sup>1</sup> Added capacity projects are defined as projects that result in an increase in single-occupancy vehicle (SOV) travel including new roadway construction and roadway widenings.



schedule for the first four years of projects in the RTP. Therefore, one of the important criteria for selection as a TIP project is "readiness". "Readiness" refers to the ability of a project to be ready for contract letting in the year in which it is programmed in the TIP. For federal-aid projects "readiness" is largely determined by the status of the following activities:

#### Environmental Analyses

All federal-aid projects must complete the National Environmental Protection Act (NEPA) process. A finding of no significant impacts (FONSI), a record of decision (ROD) or a categorical exclusion (CE) is necessary before federal funds can be expended on a project. One of the first steps in the NEPA process is completion of an environmental assessment (EA). The EA basically "flags" potential environmental problems should any exist. It indicates if any additional permits or analyses are required for a proposed project. If the EA results in a FONSI, then the project may move forward. If the EA indicates the potential for significant environmental impacts, then generally an environmental impact statement (EIS) will be required.

Projects proposed for construction on new locations requiring land acquisition are especially vulnerable to the possibility of needing an environmental impact statement (EIS). In addition to new roadways, construction of park and ride lots, high occupancy vehicle lanes, and transit stations on new locations are likely to need an EIS. It may take several years to complete the required environmental analyses for these types of projects. Other types of projects, such as roadway widenings or grade separations within existing right-of-way are less likely to have significant environmental impacts. Consequently, completion of the environmental process prior to selection as TIP project is not expected to result in delays in implementation.

#### Plans, Specifications & Estimates (P, S & E)

This phase of work entails the development of refined cost estimates based upon final design specifications. Cost estimates are important in determining readiness because they indicate the development status of projects. For example, if preliminary engineering is included in the cost estimate because it has not completed, the project is not likely to be ready for implementation in the TIP timeframe. In general, projects that do not have well-developed cost estimates are not far enough along in the development process to be considered ready for implementation.

#### Right-of-Way Acquistion

Because right-of-way acquisition is potentially litigious and time consuming, a significant amount of right-of-way should have already been acquired for projects that will require additional right-of-way. Significant is defined to mean that at least seventy percent of the necessary right-of-way has been acquired. If a project sponsor has agreements with landowners that would expedite the acquisition process, that information should be documented and submitted for consideration in the readiness determination.



Appendix B B-5

#### Other Factors Affecting Readiness

#### Local Commitment

Project sponsors must submit documentation to provide the local matching funds required for federal-aid projects. Generally, a minimum of twenty percent of the remaining eligible costs associated with a project is required. Project sponsors may choose to commit to a greater percentage of the project cost. Previous project expenditures by project sponsors are not reimbursable. However, commitment of local funds in the form of previous expenditures effectively lowers the cost of the project and increases its cost-effectiveness.


#### Public Involvement / Environmental Justice

Project sponsors must submit documentation regarding the project(s) level of public involvement. Sponsors are encouraged to provide comments, minutes, and meeting schedules to document level of public outreach. Sponsors are also encourage to list what sources of outreach were used, whether or not the meetings were held in a language other than English, and whether the meetings were held in transit accessible locations. Sponsors are also asked to document how minority and elderly communities were taken into consideration in the development of the project.


#### Air Quality Conformity

The Houston region is classified as a nonattainment area because it does not meet national ambient air quality standards for ground level ozone. The TIP is included in the air quality conformity determination for the regional transportation plan.

The Clean Air Act Amendments (CAAA) of 1990 states that no additional SOV capacity may be built in a nonattainment TMA unless the project complies with a congestion management system (CMS). A congestion management analysis (CMA) must be completed for projects that will result in significant increase in capacity for SOVs (i.e., adding general purpose lanes to an existing highway or constructing a new highway). The analysis must include an assessment of all reasonable travel demand reduction and operational management strategies for the corridor in which an added capacity project is proposed. It should be part of the environmental assessment for a proposed project. If it is not, then a separate CMA must be completed prior to programming the project. The requirement for a SOV justification has significant implications for project readiness.



# Appendix C Unified Transportation Program Funding Categories



# Appendix C — Unified Transportation Program Funding Categories

NO.	CATEGORY NAME	PROGRAMMING AUTHORITY	SUMMARY/RESTRICTIONS
1	ABBREVIATION  Preventative Maintenance &	USUAL FUNDING Texas Transportation	Preventive maintenance and rehabilitation of the
1 *	Rehabilitation	Commission allocation by formula. Allocation program to TxDOT Districts. Projects selected by Districts	existing state highway system. The rehabilitation funds may be used for rehabilitation of the Interstate Highway System main lanes, frontage roads, structures, signs, pavement markings, striping, etc. The Transportation Planning and
	PREV-M	Federal 90% State 10% Or Federal 80% State 20% Or State 100%	Programming Division may approve the use of rehabilitation funds for the construction of interchanges and high occupancy vehicle (HOV) lanes on the Interstate Highway System.  Rehabilitation funds may not be used for the construction of new single occupancy vehicle (SOV) lanes. Rehabilitation of an existing two-lane highway to a Super 2 highway may be funded within this category.
2	Metropolitan Area (TMA) Corridor Projects	Texas Transportation Commission approval. Allocation program – corridors selected by Metropolitan Planning Organizations (MPOs). Projects are recommended by districts based on corridors that are selected by MPOs through the Metropolitan Transportation Plan process.	Mobility and added capacity projects on major state highway system corridors which serve the mobility needs of the Metropolitan Areas (TMA) Metropolitan Planning Organizations (MPOs).  Mobility and added capacity projects within a Transportation Management Area (TMA) must have the concurrence and support of the Metropolitan Planning Organization (MPO). A TMA is a metropolitan planning area with a population of 200,000 or greater and is represented
	METRO-TMA	Federal 80% State 20% Or State 100% Or Federal; 80% Local 20%	by a Metropolitan Planning Organization (MPO).
3	Urban Area (Non TMA) Corridor Projects	Texas Transportation Commission approval. Allocation program – corridors selected by Metropolitan Planning Organizations (MPOs). Projects are recommended by districts based on corridors that are selected by MPOs through the Metropolitan Transportation Plan process.	Mobility and added capacity projects on major state highway system corridors which serve the mobility needs of the Urban Areas (non-TMA) MPOs.  Mobility and added capacity projects must have the concurrence and support of the Urban Area (Non-TMA) MPOs.
	URB-NON TMA	Federal 80% State 20% Or State 100% Or Federal; 80% Local 20%	



NO.	CATEGORY NAME	PROGRAMMING AUTHORITY	SUMMARY/RESTRICTIONS
	ABBREVIATION	USUAL FUNDING	
4	Statewide Connectivity Corridor Projects	Texas Transportation Commission approval. Project-specific Corridors selected statewide. Projects scheduled by consensus of districts	Mobility and added capacity projects on major state highway system corridors which serve the mobility needs of statewide connectivity between urban areas and corridors which serve mobility needs throughout the state. Composed of a highway connectivity network which includes:  • the Texas Trunk System  • the National Highway System (NHS)
	ST-WIDE	Federal 80% State 20% Or State 100%	and connections from Texas Trunk System or NHS to major ports on international borders or Texas water ports
5	Congestion Mitigation Air Quality Improvement	Texas Transportation Commission allocation. Allocation based on percent of population in non-attainment areas. Allocation program to districts. Projects selected by MPO in consultation with TxDOT and TCEQ.	Addresses attainment of national ambient air quality standard in the non-attainment areas (currently Dallas-Fort Worth, Houston, Beaumont and El Paso). Funds cannot be used to add capacity for single occupancy vehicles.
	CMAQ	Federal 80% State 20% Or Federal 80% Local 20%	
6	Structures – Federal Highway Bridge Replacement and Rehabilitation Program (HBRRP)	Texas Transportation Commission approval. Project-specific. HBRRP projects are selected statewide based on a prioritized listing developed by the Bridge Division.	Replaces or rehabilitates eligible bridges on and off the state highway system (functionally obsolete or structurally deficient). A minimum of 15% of the HBP funding must go toward replacement and rehabilitation of off-system bridges.
	BRIDGE	Federal 90% State 10% or Federal 80% State 20% Or Federal 80% State 10% Local 10% Or State 100%	
6	Structures – Federal Railroad Grade Separation Program (RGS)	Texas Transportation Commission approval. Project-specific. RGS projects are selected statewide based on a Cost-benefit index for at grade railroad crossing elimination projects and a Prioritization Ranking for railroad underpass replacement or rehabilitation projects by the Bridge Division.	Eliminates at-grade highway-railroad crossing through the construction of highway overpasses or railroad underpasses, and rehabilitates or replaces deficient railroad underpasses on the state highway system
	BRIDGE	Federal 80% State 20%	




NO.	CATEGORY NAME	PROGRAMMING AUTHORITY	SUMMARY/RESTRICTIONS	
	ABBREVIATION	USUAL FUNDING		
7	Metropolitan Mobility/Rehabilitation	Texas Transportation Commission allocation. Allocation based on population. Allocation program to districts. Projects selected by MPO in consultation with TxDOT.	Transportation needs within the Transportation Management Areas (TMAs). Projects selected by the Metropolitan Planning Organizations (MPOs).	
	STP-MM	Federal 80% State 20% Or Federal 80% Local 20% Or State 100%		
8	Safety Federal High Risk Rural Roads	Commission allocation. Statewide allocation program. Selected statewide by federally mandated safety indices.	Safety related construction and operational improvements on high risk rural roads. High risk rural roads are roadways functionally classified as rural major or minor collectors or rural local roads with a fatal and incapacitating injury crash rate above the statewide average for these functional classes of roadways; or likely to experience an increase in traffic volumes that leads to a crash rate in excess of the average statewide rate.	
8	Safety Highway Safety Improvement Program	Commission allocation. Statewide allocation program. Selected statewide by federally mandated safety indices.	Safety related projects - on and off state highway system. Projects are evaluated using three years of crash data, and ranked by Safety Improvement Index. Previously named the Federal Hazard Elimination Program.	
	SAFE	Federal 90% State 10% or State 100%		
8	Safety Federal Railway – Highway Safety Program	Texas Transportation Commission allocation. Statewide allocation program. Selected statewide by prioritized listing.	Installation of automatic railroad warning devices at railroad crossings on and off state highway system, selected from statewide inventory list which is prioritized by index (# of trains per day, train speed, ADT, school buses per day, type of	
	SAFE	Federal 90% State 10%	existing warning device, train-involved crashes within prior five years, etc.) Provide incentive payments to local governments for closing crossings. Improve signal preemption and coordination of train control signals. Improve passive warning devices to comply with new federal guidelines.	
8	Safety Safety Bond Program	Texas Transportation Commission allocation. Statewide allocation program. Selected statewide.	Allocations for the safety bond program are approved by the commission, with the program managed as an allocation program on a statewide basis.	
	SAFE	Federal 90% State 10% or State 100%		
8	Safety Federal Safe Routes to School Program	Texas Transportation Commission selection and approval. Project-specific- approved by separate Minute Order.	Safety related projects – on and off state highway system. Program designed to enable and encourage primary and secondary school children to walk and bicycle to school. Bother infrastructure-related and behavioral projects allowed.	




NO.	CATEGORY NAME	PROGRAMMING AUTHORITY	SUMMARY/RESTRICTIONS	
	ABBREVIATION	USUAL FUNDING		
	SAFE	Federal 100%		
9	Transportation Enhancements	Texas Transportation Commission selection and approval. Project specific approved by separate minute order.	Projects above and beyond what normally is expected for transportation enhancements – 12 general activities as outlined in TEA-21. Projects recommended by local government entities; reviewed and recommended by committee; selected	
	ENH	Federal 80% State 20% Or Federal 80% Local 20%	by Texas Transportation Commission as outlined in 43 TAC §11.204(c).	
9	Transportation Enhancements Safety Rest Area Program	Texas Transportation Commission allocation. Statewide allocation program selected statewide by the Maintenance Division	Funds to be used to renovate, build, and relocate safety rest areas along the state highway system. Small amount of program funds used for Safety Rest Area repairs. Other federal-aid or state funds may be used for non-qualifying repair activities.	
	ENH	Federal 80% State 20%		
10	Miscellaneous Supplemental Transportation Projects- Construction Landscape Programs	Texas Transportation Commission statewide allocation program. Projects selected by districts.	New landscape development and establishment projects such as typical right-of-way landscape development and establishment, aesthetic improvement (primarily in urban areas), rest	
	MISC	State 100%	area/picnic area landscape developments, and erosion control and environmental mitigation activities on the state highway system	
10	Miscellaneous Supplemental Transportation Projects- State Park Roads	Texas Transportation Commission statewide allocation program. Projects selected by Texas Parks and Wildlife Department (TPWD).	Construction and rehabilitation of roadways within or adjacent to state parks, fish hatcheries, etc. subject to Memorandum of Agreement between TxDOT and TPWD. Locations selected and prioritized by TPWD.	
	MISC	State 100%		
10	Miscellaneous Supplemental Transportation Projects- Railroad Grade Crossing Replanking Program	Texas Transportation Commission statewide allocation program .Selection based on conditions of riding surface.	Replacement of rough railroad crossing surfaces on the state highway system (approximately 140 installations per year statewide). Project selection based on conditions of the riding surface (highway, railroad and drainage) and cost per vehicle using	
	MISC	State 100%	the crossing.	
10	Miscellaneous Supplemental Transportation Projects- Railroad Signal Maintenance Program	Texas Transportation Commission statewide allocation program. Contributions to maintain signals.	Contributions to each railroad company based on number of state highway system crossings and type of automatic devices present at each crossing.	
	MISC	State 100%		
10	Miscellaneous Landscape Incentive Awards Program	Texas Transportation Commission statewide allocation program .	Program allows the department to negotiate and execute joint landscape development projects in nine locations based on population categories in association with the Keep Texas Beautiful Governor's Community Achievement Awards	
	MISC	State 100%	Program. The swards recognized participating cities or communities efforts in litter control, quality of life issues and beautification programs and projects.	



NO.	CATEGORY NAME	PROGRAMMING AUTHORITY	SUMMARY/RESTRICTIONS	
	ABBREVIATION	USUAL FUNDING		
10	Miscellaneous Supplemental Transportation Projects- Landscape Cost Sharing Programs	Statewide allocation program	Program allows the department to negotiate and execute joint landscape development projects through partnerships with local governments and support from civic associations, private businesses and developers for the aesthetic improvement of	
	MISC	State 100%	our state transportation system.	
10	Miscellaneous Supplemental Transportation Projects- Curb Ramp Program	Statewide allocation program	The program addresses construction or replacement of handicap accessible wheelchair ramps at onsystem intersections	
	MISC	State 100%		
10	Miscellaneous Supplemental Transportation Projects- Green Ribbon Landscape Improvement Program	Statewide allocation program to the districts with air quality non-attainment or near non-attainment counties.	Program allows the department to address new landscape development and establishment projects within districts that have air quality non-attainment or near non-attainment counties (projects to plant	
	MISC	State 100%	trees and shrubs to help mitigate the effects of air pollution).	
10	Miscellaneous Supplemental Transportation Projects- (Federal)	Texas Transportation Commission approval to participate. Federal allocations.	Federal programs such as Forest Highways, Indian Reservation Highways, Federal Lands Highways, and Ferry Boat Discretionary.	
	MISC	Federal 100% or Federal 80% State 20%		
11	District Discretionary	Texas Transportation Commission allocation by formula. Allocation program to districts. Projects selected by districts. Minimum \$2.5 million allocation to each district in compliance with 79 <sup>TH</sup> ®, SB1, VII, Rider 17	Projects selected at district's discretion.	
	ST DIST DISC	Federal 80% State 20% or Federal 80% Local 20% Or State 100%		
12	Strategic Priority	Texas Transportation Commission selection. Project specific.	Texas Transportation Commission selected projects which promote economic development, provide system continuity with adjoining states and	
	STRAT	Federal 80% State 20% Or State 100%	Mexico, increase efficiency on military deployment routes, or address other strategic needs as determined by the commission.	



# Appendix D Projects Undergoing Environmental Assessment



#### **Appendix D — Projects Undergoing Environmental Assessment**


The intent of this appendix is to identify projects that are undergoing preliminary engineering and environmental analysis (PE/EA) and feasibility project development. The Federal Highway Administration requires these projects to be referenced in the current TIP in order to facilitate the feasibility and PE/EA phases. This Appendix contains projects that are scheduled for beyond the three year TIP time frame, and it in no way implies that these projects are programmed in the 2011-2014 TIP nor are the cost estimates necessarily fully finalized.

#### **Organization of this Appendix**

Appendix D of the 2011-2014 TIP contains the projects undergoing environmental assessment. These projects are sorted by street name, and project limits. The details of each project are explained in **Table D-1**.

TABLE D-1 2011-2014 TRANSPORTATION IMPROVEMENT PROGRAM APPENDIX D ORGANIZATION

CSJ Number	The Control Section Job Number is TxDOT's statewide system for
	identifying a highway project on the state system with the control being
	the most general and section and job breakdown being more specific as to
	location. The CSJ is a unique identifying nine-digit number for a project.
MPO ID	Sequential number given to all projects used for identification by H-GAC
	that corresponds to the GIS networks, modeling networks and RTP.
County	The county where the project is located.
District	The district where the project is located.
Sponsor	Sponsor Agency usually the agency submitting project and providing
	matching funds.
Street	Street/Highway where project is located. If project is not located on a
	specific street then VA or N/A is listed for street.
Limits	Beginning limit and ending limit of the project.
Project Description	Scope of work or description of project as submitted by the sponsor.
Project Manager	TxDOT's Project Manager.
Length	Length of project in miles.
PS&E Comp Date	Estimated date for the project's PE/EA to be completed.
Fiscal Year	Fiscal Year of project in 2035 RTP.
Latest Cost	Estimated cost of project.



COUNTY MPO ID CSJ NUMBER	SPONSOR STREET FROM LIMIT TO LIMIT PROJECT DESCRIPTION	LENGTH FISCAL YEAR LATEST COST
CHAMBERS	CHAMBERS COUNTY	4.55
14573	FM 1409	2012
	FM 565 N OF IH 10	\$19,938,257
	FM 565 S OF IH 10	
	CONSTRUCTION OF NEW LOCATION FM ROADWAY EXTENSION AND BRIDGE/INTERCHANGE	
CHAMBERS	TXDOT BEAUMONT DISTRICT	2.869
201	IH 10 E	2013
0739-01-039	SH 73, EAST	\$11,617,314
	JEFFERSON C/L	
	WIDEN EXISTING FOUR LANE TO SIX LANE	
CHAMBERS	TXDOT BEAUMONT DISTRICT	2.06
4	SH 99	2011
3187-02-006	HARRIS C/L	\$26,201,402
	SH 99 @ FM 1405	
	SEG I-2: WIDEN TO 4-LANE TOLLWAY WITH TWO 2-LANE FRONTAGE ROADS AND INTERCHANGES	
CHAMBERS	TXDOT HOUSTON DISTRICT	0.7
14248	SH 99	2014
3187-02-010	AT IH 10 E	\$76,000,000
	CONSTRUCT 4 DIRECT CONNECTORS (TOLL) (SEGMENT I-2)	
CHAMBERS	TXDOT BEAUMONT DISTRICT	4.65
259	SH 99	2012
3510-10-001	LIBERTY C/L	\$107,000,000
	IH 10 E SEG I-1: CONSTRUCT 4-LANE TOLLWAY WITH LIMITED TWO 2-LANE FRONTAGE ROADS AND INTERCHANGES	
LIBERTY	TXDOT BEAUMONT DISTRICT	1.3
14633	SH 105	2016
0338-05-923	LIBERTY C/L	\$4,000,000
	SH 105 BYPASS	
LIDEDTY	WIDEN FROM 2 TO 4 LANES	10.10
LIBERTY	TXDOT BEAUMONT DISTRICT	10.18
353 3510-09-001	SH 99 HARRIS C/L	2012 \$144,000,000
3310-09-001	CHAMBERS C/L	\$144,000,000
	CONSTRUCT 4-LANE TOLLWAY WITH LIMITED TWO 2-LANE FRONTAGE ROADS AND INTERCHANGES	
LIBERTY	TXDOT HOUSTON DISTRICT	13.8
10122	SH 99	2015
3510-09-002	HARRIS C/L	\$157,000,000
	US 90	
	CONSTRUCT 4-LANE TOLLWAY WITH TWO NON-CONTINUOUS 2-LANE FRONTAGE ROAD AND INTERCHANGES SEG. H	
LIBERTY	TXDOT BEAUMONT DISTRICT	10
172	US 90	2012
0028-04-069	0.2 MI E OF FM 563, EAST	\$20,000,000
	SH 61	
	WIDEN AND RECONSTRUCT TO 4-LANE DIVIDED RURAL	

Houston-Galveston Area Council

COUNTY MPO ID CSJ NUMBER	SPONSOR STREET FROM LIMIT TO LIMIT PROJECT DESCRIPTION	LENGTH FISCAL YEAR LATEST COST
LIBERTY	TXDOT BEAUMONT DISTRICT	1.5
7189	US 90	2011
0028-05-045	SH 61 IN DEVERS	\$10,605,021
	1.5 MI E OF SH 61	
	WIDEN FROM 2 LANES TO 4 LANES WITH A CONTINUOUS LEFT TURN LANE	

COUNTY MPO ID CSJ NUMBER	SPONSOR STREET FROM LIMIT	LENGTH FISCAL YEAR LATEST COST
	TO LIMIT PROJECT DESCRIPTION	
BRAZORIA	TXDOT HOUSTON DISTRICT	0.54
1487	BS 288B	2009
0111-07-038	AT RAGSDALE & ROSEN CRK & BASTROP BAYOU	\$7,700,000
	REHABILITATE BRIDGES	
BRAZORIA	BRAZORIA COUNTY	0.001
11303	CR 101C (ALLEN RD)	2009
0912-31-189	AT BRAZORIA RIVER AUTHORITY CANAL	\$390,457
	REPLACE BRIDGE AND APPROACHES	
BRAZORIA	TXDOT HOUSTON DISTRICT	0.001
13968	CR 168	2010
0912-31-221	AT GULF COAST WATER CANAL	\$537,000
	REPLACE BRIDGE (NBI# 12020AA0848001)	
BRAZORIA	TXDOT HOUSTON DISTRICT	0.001
13969	CR 172	2010
0912-31-975	AT DRAINAGE DITCH	\$416,000
	REPLACE BRIDGE (NBI# 12020D00787001)	
BRAZORIA	CITY OF ALVIN	7.5
10581	CR 185	2016
	SH 6	\$11,995,659
	SH 35	
	RECONSTRUCT & WIDEN EXISTING 2-LANE RURAL TO 2-LANE RURAL WI SHOULDERS & NEW LOCATION 2-LANE RURAL SECTION	
BRAZORIA	BRAZORIA COUNTY	3.8
672	CR 220	2012
0912-31-195	SH 288	\$22,000,000
	FM 523	
	REPLACE AND WIDEN EXISTING 2-LANE ROADWAY WITH RURAL 4-LANE ASPHALTIC CONCRETE PAVEMENT SECTION FROM SH 288 TO APPROXIMATELY 2000 FT EAST OF BUS 288. EXTEND RURAL 4-LANE ROADWAY SECTION FROM 2000 FT EAST OF BUS 288 TO FM 523.	
BRAZORIA	BRAZORIA COUNTY	2.13
671	CR 403	2012
	CR 94	\$17,400,000
	FM 865	
	WIDEN 2-LANES TO 4-LANES, ADD MEDIAN & SHOULDERS, ADD SIDEWALKS	
BRAZORIA	BRAZORIA COUNTY	1.67
13584	CR 58	2012
	SH 288	\$5,600,000
	CR 48	
	DEVELOP 4-LANE ROADWAY WITH PEDESTRIAN TRAIL	
BRAZORIA	TXDOT HOUSTON DISTRICT	0.001
13967	CR 64	2010
0912-31-222	AT DRAINAGE DITCH	\$244,000
	REPLACE BRIDGE (NBI# 12020AA0529001)	

COUNTY MPO ID CSJ NUMBER	SPONSOR STREET FROM LIMIT TO LIMIT TO LIMIT	LENGTH FISCAL YEAR LATEST COST
	PROJECT DESCRIPTION	
BRAZORIA	CITY OF PEARLAND	0.83
11633	CULLEN BLVD SOUTHFORK DR	2017 \$7,930,320
	BAILEY RD	φ1, <del>9</del> 30,320
	WIDEN FROM 2 TO 4-LANES DIVIDED CURB AND GUTTER	
BRAZORIA	CITY OF PEARLAND	0.473
7628	FITE RD	2018
	MCLEAN RD	\$4,086,720
	VETERANS RD	
	CONSTRUCT 4-LANE UNDIVIDED	
BRAZORIA	TXDOT HOUSTON DISTRICT	0.001
11343	FM 1462	2011
1414-03-034	AT CHOCOLATE BAYOU	\$1,705,000
	(STR #10) REHABILITATE BRIDGE	
BRAZORIA	TXDOT HOUSTON DISTRICT	1.25
921	FM 2004	2013
	SH 332	\$7,049,220
	SH 288	
	WIDEN TO 4-LANE DIVIDED	
BRAZORIA	TXDOT HOUSTON DISTRICT	0.001
10147	FM 2004	2013
	AT HALLS BAYOU	\$810,825
	REHAB BRIDGE & APPROACHES	
BRAZORIA	TXDOT HOUSTON DISTRICT	0.001
10145	FM 2004	2013
2523-02-904	AT OYSTER CREEK	\$1,100,944
	REHABILITATE BRIDGE AND APPROACHES	
BRAZORIA	BRAZORIA COUNTY	2.3
669	FM 2351	2012
	SH 35	\$2,700,000
	GALVESTON C/L RECONSTRUCT TO A 4-LANE DIVIDED RURAL SECTION	
BRAZORIA	TXDOT HOUSTON DISTRICT	1.12
940	FM 517	2014
1002-01-006	GALVESTON C/L	\$8,000,000
	SH 35	<del></del>
	RECONSTRUCT AND WIDEN TO 4-LANES	
BRAZORIA	TXDOT HOUSTON DISTRICT	0.001
11295	FM 521	2011
0847-03-033	AT BRAZOS RIVER AND SH 332	\$5,421,504

COUNTY MPO ID CSJ NUMBER	SPONSOR STREET FROM LIMIT	LENGTH FISCAL YEAR LATEST COST
	TO LIMIT PROJECT DESCRIPTION	
BRAZORIA	BRAZORIA COUNTY	10.603
12423	FM 523	2012
	FM 2004	\$30,125,069
	SH 332	
	WIDEN TO 4-LANES	
BRAZORIA	TXDOT HOUSTON DISTRICT	1.4
512	FM 523	2013
1003-01-061	SH 332	\$11,100,000
	0.2 MI S OF FM 1495	
	WIDEN TO 4-LANE DIVIDED URBAN	
BRAZORIA	CITY OF ALVIN	1.12
7564	FM 528	2012
	SH 6	\$10,089,000
	WHEELER LN EXTEND FM 528 ACROSS GORDON ST (SH 35B) TO SH 6. INCLUDES 2-LANES ON NEW	
	LOCATION WITH A RAILROAD GRADE SEPARATION. NEW SIGNAL AT GORDON & SH 6.	
BRAZORIA	CITY OF ALVIN	3.69
10555	FM 528	2014
	DAVIS BEND RD	\$14,317,301
	FM 1462	
	EXTEND ROADWAY 2-LANES ON NEW LOCATION AND ALONG CR 284. NEW SIGNALS AT FM 1462 & CR 190.	
BRAZORIA	TXDOT HOUSTON DISTRICT	2.2
7565	FM 528	2013
1414-02-900	SH 35 BYPASS	\$9,800,000
	CR 179/180	
	CONSTRUCT 4-LANE DIVIDED ROAD	
BRAZORIA	TXDOT HOUSTON DISTRICT	0.211
15231	FM 865	2013
0976-02-089	HARRIS COUNTY LINE	\$2,500,000
	S OF HARRIS COUNTY LINE WIDEN FROM 2 TO 4 LANES WITH CURB AND GUTTER (PHASE 2 AFTER	
	0976-02-085, ETC)	
BRAZORIA	TXDOT HOUSTON DISTRICT	0.001
13958	FURNACE LN	2010
0912-31-215	AT MUSTANG BAYOU	\$415,000
	REPLACE BRIDGE (NBI# 12020W00185001)	
BRAZORIA	CITY OF PEARLAND	2
11639	HARKEY RD	2017
	BROADWAY	\$18,717,600
	BAILEY	, , ,
	WIDEN FROM 2 TO 4-LANES DIVIDED CURB AND GUTTER	
BRAZORIA	CITY OF ANGLETON	1.9
11611	HENDERSON RD	2012
	SH 35	\$26,250,000
	SH 288B	
	RECONSTRUCT & WIDEN TO A 3-LANE URBAN SECTION	

Houston-Galveston Area Council

COUNTY MPO ID CSJ NUMBER	SPONSOR STREET FROM LIMIT	LENGTH FISCAL YEAR LATEST COST
oos nomben	TO LIMIT PROJECT DESCRIPTION	EMEST SOOT
BRAZORIA	CITY OF PEARLAND	1.231
7625	HUGHES RANCH RD	2015
	STONE RD W	\$12,065,769
	GARDEN RD	
	CONSTRUCT 4-LANE ROADWAY	
BRAZORIA	TXDOT HOUSTON DISTRICT	0.001
13956	LOUISIANA ST	2009
0912-31-213	AT MUSTANG BAYOU	\$746,000
	REPLACE BRIDGE (NBI# 12020W00087001)	
BRAZORIA	CITY OF PEARLAND	1.99
11638	MANVEL RD	2016
	BROADWAY	\$19,624,896
	BAILEY RD	
	WIDEN FROM 2 TO 4-LANES DIVIDED CURB AND GUTTER	
BRAZORIA	CITY OF PEARLAND	0.7
11635	MAX RD	2018
	MCHARD RD	\$6,546,960
	HUGHES RANCH RD	
	WIDEN FROM 2 TO 4-LANES DIVIDED CURB AND GUTTER	
BRAZORIA	CITY OF PEARLAND	0.492
11636	MAX RD	2013
	HUGHES RANCH RD	\$5,963,958
	2700' S OF HUGHES RANCH RD	
	WIDEN FROM 2 TO 4-LANES DIVIDED CURB AND GUTTER	
BRAZORIA	CITY OF PEARLAND	0.5
13565	MAX RD	2018
	BROOKSIDE RD	\$4,715,999
	MCHARD RD	
	WIDEN FROM 2 TO 4-LANES UNDIVIDED CURB AND GUTTER	
BRAZORIA	CITY OF PEARLAND	3
7874	MCHARD RD	2013
	CULLEN	\$36,573,822
	MYKAWA	
	CONSTRUCT 4-LANE DIVIDED ON NEW LOCATION	
BRAZORIA	CITY OF PEARLAND	1
11652	MORRIS RD	2011
	BROADWAY	\$6,352,460
	SOUTHFORK DR	
	CONSTRUCT 4-LANE DIVIDED CURB AND GUTTER	
BRAZORIA	CITY OF PEARLAND	2.7
7602	MYKAWA RD	2013
	BW 8	\$22,335,723
	FM 518 WIDEN 2-LANE TO 4-LANE W/ RAISED MEDIAN (S OF MCHARD) & FLUSH MEDIAN (N OF MCHARD)	

LENGTH FISCAL YEAR LATEST COST	SPONSOR STREET FROM LIMIT TO LIMIT PROJECT DESCRIPTION	COUNTY MPO ID CSJ NUMBER
0.568 2015 \$5,957,184	CITY OF PEARLAND MYKAWA RD FM 518	BRAZORIA 7624
φ3,337,104	WALNUT ST W CONSTRUCT NEW 4-LANE DIVIDED TO CONNECT MYKAWA TO VETERANS	
1.93	CITY OF PEARLAND	BRAZORIA
2016	ODAY RD	11655
\$17,826,624	PEARLAND CITY LIMITS	
	BROADWAY WIDEN FROM 2 TO 4-LANE DIVIDED CURB AND GUTTER	
0.1	CITY OF PEARLAND	BRAZORIA
2016	ODAY RD	13566
\$895,680	BROOKSIDE RD	10000
*****	PEARLAND CITY LIMITS	
	WIDEN FROM 2 TO 4-LANES UNDIVIDED CURB AND GUTTER	
0.473	CITY OF PEARLAND	BRAZORIA
2012	ORANGE W ST	7631
\$4,636,156	ODAY RD	
	HATFIELD ST	
	CONSTRUCT 4-LANE UNDIVIDED	
0.5	CITY OF PEARLAND	BRAZORIA
2015	PEARLAND PKWY	7630
\$22,675,680	DIXIE FARM RD	
	GALVESTON C/L CONSTRUCT 4-LANE DIVIDED ON NEW LOCATION	
8	TXDOT HOUSTON DISTRICT	BRAZORIA
2013	SH 288	13765
\$295,218,436	BW 8	0598-02-903
	SH 6	
	CONSTRUCT 4 TOLL LANES	
0.001	TXDOT HOUSTON DISTRICT	BRAZORIA
2008	SH 288	14135
\$555,360	AT CR 44	0598-03-024
	INSTALL BOX CULVERT	
0.001	TXDOT HOUSTON DISTRICT	BRAZORIA
2012	SH 288	13605
\$10,000,000	AT CR 48	0598-03-900
	CONSTRUCT GRADE SEPARATION	
1.077	TXDOT HOUSTON DISTRICT	BRAZORIA
2010	SH 332	14172
\$1,307,944	3.550 MI E OF FM 521 TO BRAZOS RIVER	1524-01-075
	CONSTRUCT OUTFALL CHANNEL AND BOX CULVERT	

COUNTY MPO ID CSJ NUMBER	SPONSOR STREET FROM LIMIT TO LIMIT PROJECT DESCRIPTION	LENGTH FISCAL YEAR LATEST COST
BRAZORIA	TXDOT HOUSTON DISTRICT	2.5
12831	SH 35	2016
0178-02-082	BS 35C NORTH	\$35,500,000
	SH 6	
	4-LANE TOLLWAY (MOST FEASIBLE TOLL ALTERNATIVE)	
BRAZORIA	TXDOT HOUSTON DISTRICT	2
7867	SH 35	2018
0178-03-137	SH 6	\$38,700,000
	BS 35C SOUTH	
	4-LANE TOLLWAY (MOST FEASIBLE TOLL ALTERNATIVE)	
BRAZORIA	TXDOT HOUSTON DISTRICT	0.275
518	SH 35	2015
0179-01-033	BS 288B	\$2,520,000
	T. J. WRIGHT ST WIDEN FROM 2 LANES TO 2-LANE ONE-WAY PAIR WITH CURB & GUTTER	
BRAZORIA	TXDOT HOUSTON DISTRICT	1.246
251	SH 36	2012
0111-08-100	0.9 S OF THE BRAZOS RIVER	\$4,600,000
	FM 1495	
	WIDEN TO 4-LANE DIVIDED RURAL	
BRAZORIA	TXDOT HOUSTON DISTRICT	9.045
253	SH 36	2013
0188-03-019	FORT BEND C/L TO N OF WEST COLUMBIA	\$44,100,000
	S OF NEW SH 35 TO EXISTING SH 35	
	WIDEN TO 4-LANE DIVIDED RURAL	
BRAZORIA	TXDOT HOUSTON DISTRICT	4.318
252	SH 36	2012
0188-04-025	FM 522	\$24,064,458
	2.30 MI N OF SH 332 WIDEN TO 4-LANE DIVIDED RURAL (PTF CANDIDATE)	
	· /	4 =00
BRAZORIA 256	TXDOT HOUSTON DISTRICT	1.799 2012
0188-04-035	SH 36 SH 35	\$11,500,000
0100-04-033	FM 522	φ11,300,000
	WIDEN TO 4-LANE DIVIDED RURAL (PTF CANDIDATE)	
BRAZORIA	TXDOT HOUSTON DISTRICT	4
10109	SH 36	2013
0188-04-043	1.13 MI N OF SH 332	\$72,209,998
	S OF BRAZORIA	
	CONSTRUCT 4-LANES ON NEW LOCATION (BRAZORIA BYPASS)	
BRAZORIA	TXDOT HOUSTON DISTRICT	9.644
255	SH 36	2012
0188-05-027	S OF CR 310 IN CITY OF BRAZORIA	\$28,110,932
	S OF JONES CREEK BRIDGE	
	WIDEN TO 4-LANE DIVIDED WITH GRADE SEPARATION AT FM 2004	

COUNTY MPO ID CSJ NUMBER	SPONSOR STREET FROM LIMIT TO LIMIT	LENGTH FISCAL YEAR LATEST COST
	PROJECT DESCRIPTION	
BRAZORIA	TXDOT HOUSTON DISTRICT	2.941
254	SH 36	2012
0188-06-046	S OF JONES CREEK BRIDGE	\$9,784,000
	0.2 MI N OF BRAZOS RIV DIVERSION CHANNEL WIDEN TO 4-LANE DIVIDED RURAL (PTF CANDIDATE)	
BRAZORIA	TXDOT HOUSTON DISTRICT	12.5
257	SH 99	2011
3510-02-001	SH 288	\$363,000,000
3310-02-001	GALVESTON C/L	ψ303,000,000
	SEG B: CONSTRUCT 4-LANE TOLLWAY WITH NON-CONTINUOUS TWO 2-LANE FRONTAGE ROADS AND INTERCHANGES	
BRAZORIA	TXDOT HOUSTON DISTRICT	8.8
258	SH 99	2011
3510-02-002	SH 288	\$151,000,000
	FORT BEND C/L	
	SEG C-3: CONSTRUCT 4-LANE TOLLWAY WITH NON-CONTINUOUS TWO 2-LANE FRONTAGE ROADS AND INTERCHANGES	
BRAZORIA	TXDOT HOUSTON DISTRICT	0.5
14246	SH 99	2014
3510-02-901	AT SH 288	\$131,500,104
	CONSTRUCT 4 DIRECT CONNECTORS (TOLL) (SEGMENT C)	
BRAZORIA	CITY OF ANGLETON	1.8
11599	SHANKS RD	2012
	CEMENTARY RD	\$5,600,000
	SH 288B/AIRPORT RD	
	RECONSTRUCT TO 3-LANE URBAN SECTION	
BRAZORIA	CITY OF PEARLAND	1
11654	SMITH RANCH RD	2015
	HUGHES RANCH RD	\$8,979,489
	BROADWAY	
	WIDEN FROM 2 TO 4-LANE DIVIDED CURB AND GUTTER	
BRAZORIA	CITY OF PEARLAND	2.02
11640	VETERANS DR	2013
	WALNUT W	\$18,846,048
	BAILEY RD	
	WIDEN FROM 2 TO 4-LANES DIVIDED CURB AND GUTTER	
FORT BEND	FORT BEND COUNTY	4.51
434	AIRPORT BLVD W	2013
	SH 99	\$11,617,314
	0.25 MI E OF FM 1464	
	CONSTRUCT 4-LANE BLVD	
FORT BEND	FORT BEND COUNTY	0.88
5	BEECHNUT ST	2012
	LOBERA	\$761,827
	FM 1464	•
	CONSTRUCT / WIDEN TO 4-LANE CONCRETE CURB & GUTTER SECTION WITH STORM SEWER	

COUNTY MPO ID CSJ NUMBER	SPONSOR STREET FROM LIMIT	LENGTH FISCAL YEAR LATEST COST
OSS NOWBER	TO LIMIT PROJECT DESCRIPTION	EMESTOST
FORT BEND	FORT BEND COUNTY	0.75
6	BELLAIRE BLVD	2012
	FM 1464	\$3,402,000
	SAN PABLO	
	CONSTRUCT NEW 4-LANE ROAD	
FORT BEND	CITY OF STAFFORD	1.3
13585	BRAND LN	2012
	US 90A	\$3,500,000
	AVENUE E	
	WIDEN 2-LANE ASPHALT ROADWAY TO A 4-LANE CONCRETE UNDIVIDED ROADWAY WITH UNDERGROUND STORM SEWER	
FORT BEND	CITY OF SUGAR LAND	1.32
475	BURNEY RD B/P	2015
	N OF JESS PIRTLE BLVD	\$17,000,000
	US 90A (AT UNIVERSITY BLVD)	
	CONSTRUCT 4-LANE ROADWAY	
FORT BEND	CITY OF SUGAR LAND	1.28
11183	EAST/WEST ARTERIAL	2012
	BURNEY RD	\$4,500,000
	SH 6	
- <del></del>	CONSTRUCT 4-LANE BLVD WI SIDEWALKS	
FORT BEND	CITY OF MISSOURI CITY	1.25
13642	FM 1092	2016
	LEXINGTON BLVD	\$7,832,112
	CARTWRIGHT RD  Reconstruct 4-Lane Divided Roadway TO 6-Lane Divided Curb & Gutter Roadway With Closed  Storm Drains And Cross-Drainage Culverts.	
FORT BEND	CITY OF MISSOURI CITY	1.2
13745	FM 1092/MURPHY RD	2016
10740	CARTWRIGHT RD	\$2,729,701
	SH 6	ΨΞ,120,101
	WIDEN FROM 6 TO 8 LANES	
FORT BEND	CITY OF MISSOURI CITY	1.3
13746	FM 1092/MURPHY RD	2014
	LEXINGTON BLVD	\$2,811,050
	CARTWRIGHT	
	WIDEN 6 TO 8 LANES	
FORT BEND	CITY OF MISSOURI CITY	1.231
13641	FM 1092/MURPHY RD	2013
	US 90A	\$9,192,036
	LEXINGTON BLVD	
	Reconstruct 4-Lane Divided Roadway TO 6-Lane Divided Curb & Gutter Roadway With Closed Storm Drains And Cross-Drainage Culverts And Bridge Widening	
FORT BEND	CITY OF MISSOURI CITY	1.2
13643	FM 1092/MURPHY RD	2012
	CARTWRIGHT RD	\$9,914,231
	SH 6	
	Reconstruct 4-Lane Divided Roadway TO 6-Lane Divided Curb & Gutter Roadway With Closed Storm Drains And Cross-Drainage Culverts And Bridge Widening	

COUNTY MPO ID CSJ NUMBER	SPONSOR STREET FROM LIMIT TO LIMIT PROJECT DESCRIPTION	LENGTH FISCAL YEAR LATEST COST
FORT BEND	TXDOT HOUSTON DISTRICT	7.65
979	FM 1093	2019
1258-02-900	AUSTIN C/L	\$65,600,000
	FM 359	
	WIDEN TO 4-LANE DIVIDED RURAL ROAD	
FORT BEND	TXDOT HOUSTON DISTRICT	2.338
487	FM 1093	2013
1258-03-902	1.80 MI W OF FM 1463 SH 99	\$137,851,619
	WIDEN TO 4-LANES (EXTEND WESTPARK TOLL RD MAIN LANES) AND ADD FM 1093 FRONTAGE ROADS	
FORT BEND	TXDOT HOUSTON DISTRICT	3.782
13	FM 2218	2013
2093-01-010	US 59	\$28,200,000
	SH 36	
	WIDEN FROM 2 LANES TO 4-LANE DIVIDED	
FORT BEND	CITY OF MISSOURI CITY	1.4
980	FM 2234	2014
	US 90A LEXINGTON	\$3,239,855
	WIDEN FROM 4 TO 6 LANES UNDIVIDED	
FORT BEND		1
12804	TXDOT HOUSTON DISTRICT FM 2234	1 2013
12004	INDEPENDENCE	\$3,738,329
	CARTWRIGHT	ψο,700,020
	WIDEN FROM 2 TO 4-LANES	
FORT BEND	TXDOT HOUSTON DISTRICT	5.8
15	FM 2234	2010
2105-01-020	FM 3345	\$34,330,000
	FM 521	
	WIDEN 2 LANES TO 4-LANE DIVIDED RURAL SECTION	
FORT BEND	TXDOT HOUSTON DISTRICT	1
9419	FM 2234	2013
2105-01-034	0.38 MI N OF US 90A	\$27,500,000
	0.62 MI S OF US 90A	
	CONSTRUCT FM 2234 M/L DEPRESSED W/ AT-GRADE FRONTAGE ROAD	
FORT BEND	TXDOT HOUSTON DISTRICT	0.817
13507	FM 2759	2013
1415-03-008	0.1 MI S OF US 59	\$13,700,000
	0.9 MI S OF US 59	
	CONSTRUCT 2 3-LANE FRONTAGE ROADS WITH CONCRETE BOX CULVERT AT MIDDLE BAYOU (PHASE 1)	
FORT BEND	TXDOT HOUSTON DISTRICT	1.7
14711	FM 2759	2011
1415-03-010	US 59	\$1,000,000
	FM 762/FM 2759 ON CRABB RIVER RD	
	WIDEN TO 4-LANES WITH FLUSH MEDIAN	

COUNTY MPO ID CSJ NUMBER	SPONSOR STREET FROM LIMIT TO LIMIT	LENGTH FISCAL YEAR LATEST COST
	PROJECT DESCRIPTION	
FORT BEND	TXDOT HOUSTON DISTRICT	0.35
12855	FM 359	2010
0543-02-055	AT US 90A AND UP RR	\$11,800,000
	RAILROAD GRADE SEPARATION (ELEVATED T)	
FORT BEND	TXDOT HOUSTON DISTRICT	4.2
488	FM 359	2015
0543-02-901	FM 723	\$14,800,000
	FARMER RD	
	WIDEN FROM 2-LANE TO 4-LANE RURAL	
FORT BEND	TXDOT HOUSTON DISTRICT	0.001
12856	FM 361	2010
0838-03-023	SH 36	\$2,270,000
	FM 1994	
	REPLACE 2 BRIDGES	
FORT BEND	TXDOT HOUSTON DISTRICT	0.25
495	FM 521	2017
0111-03-031	HARRIS C/L	\$18,200,000
	FM 2234	
	WIDEN TO 4-LANE DIVIDED RURAL SECTION	
FORT BEND	TXDOT HOUSTON DISTRICT	8.7
981	FM 723	2013
0188-09-040	FM 1093	\$45,633,578
	N OF BRAZOS RIVER	
	WIDEN TO 4-LANE DIVIDED RURAL	
FORT BEND	TXDOT HOUSTON DISTRICT	1.7
14710	FM 762	2011
0543-03-067	FM 762/FM 2759	\$1,000,000
	S OF LCISD SCHOOL ON CRABB RIVER RD	
	WIDEN TO 4 LANES DIVIDED	
FORT BEND	FBCTRA	11
919	FORT BEND PKWY TOLL ROAD	2019
3585-02-900	SH 6	\$133,100,000
	SH 99	
	CONSTRUCT 4-LANE TOLL ROAD AND BRAZOS BRIDGE	
FORT BEND	FORT BEND COUNTY	2.8
13753	GASTON RD	2016
	KATY FLEWELLAN RD	\$17,530,191
	CINCO RANCH BLVD	
	RECONSTRUCT 2-LANE RURAL ROADWAY TO 4-LANE CURB & GUTTER WITH STORM SEWER	
FORT BEND	CITY OF MISSOURI CITY	0.001
13734	GESSNER DR S	2012
	AT CRAVENS	\$373,911
	ADDITION OF ONE NB AND ONE SB THROUGH LANE	

COUNTY MPO ID CSJ NUMBER	SPONSOR STREET FROM LIMIT	LENGTH FISCAL YEAR LATEST COST
	TO LIMIT PROJECT DESCRIPTION	
FORT BEND	CITY OF MISSOURI CITY	1.6
13743	GESSNER DR S	2013
	BW 8	\$3,369,021
	US 90A	
	WIDEN 4 TO 6-LANES	
FORT BEND	TXDOT HOUSTON DISTRICT	2.18
10334	IH 10 W	2015
0271-05-025	WALLER/FORT BEND COUNTY LINE	\$35,000,000
	FORT BEND / HARRIS COUNTY LINE WIDEN TO 6 MAIN LANES WITH 4 MANAGED LANES AND TWO 3-LANE FRONTAGE ROADS; RECONSTRUCT INTERCHANGES AT FM 1463 AND PIN OAK	
FORT BEND	TXDOT HOUSTON DISTRICT	0.001
11244	IH 10 W	2009
0271-05-029	IH 10 WB FR AT CANE BR OF BUFFALO BAYOU	\$434,000
	REHABILITATE BRIDGE AND APPROACHES	
FORT BEND	FORT BEND COUNTY	1.5
13756	KATY FLEWELLAN RD	2010
	PIN OAK RD	\$12,425,400
	GASTON RD	
	RECONSTRUCT EXISTING 2-LANE RURAL ROADWAY TO 4-LANE CURB & GUTTER WITH STORM SEWER	
FORT BEND	CITY OF MEADOWS PLACE	0.5
975	KIRKWOOD DR S	2011
	HARRIS C/L	\$1,500,000
	CITY LIMITS	
	2-LANE ROADWAY WITH ROUNDABOUTS	
FORT BEND	CITY OF STAFFORD	0.8
10003	KIRKWOOD DR S	2012
	US 59	\$2,719,355
	US 90A	
	WIDEN 4-LANE CONCRETE DIVIDED TO 6-LANE CONCRETE DIVIDED ROADWAY	
FORT BEND	CITY OF RICHMOND	0.25
7809	LAMAR DR	2015
	FM 1640	\$447,441
	FM 2218 CONSTRUCT 4-LANE ROADWAY ON NEW LOCATION	
FORT BEND	CITY OF MISSOURI CITY	2.65
7825	LEXINGTON BLVD	2016
	FM 1092	\$4,170,000
	STAFFORDSHIRE RD	
	WIDEN 2 TO 4-LANES (IN SECTIONS) AND REALIGNMENT	
FORT BEND	CITY OF MISSOURI CITY	2
445	MASON RD	2012
	FM 1093	\$24,927,427
	MORTIN RD	
	CONSTRUCT NEW 4-LANE DIVIDED EXTENSION	

COUNTY MPO ID CSJ NUMBER	SPONSOR STREET FROM LIMIT TO LIMIT PROJECT DESCRIPTION	LENGTH FISCAL YEAR LATEST COST
FORT BEND	CITY OF SUGAR LAND	0.71
11182	MEADOWCROFT BLVD	2010
	UNIVERSITY BLVD	\$2,225,000
	FIRST COLONY BLVD CONSTRUCT ROADWAY EXTENSION 1/2 OF THE BRIDGE AND 100% OF THE ROADWAY	
	SECTION	
FORT BEND	TXDOT HOUSTON DISTRICT	0.001
13973	MEYER RD	2014
0912-34-902	AT SNAKE CREEK	\$626,000
	REPLACE BRIDGE AND APPROACHES (NBI# 12080AA0970001)	
FORT BEND	FORT BEND COUNTY	0.001
2386	MULLINS-REYNOLDS ST	2016
	AT BESSIES CREEK	\$510,879
	REPLACE BRIDGE	
FORT BEND	CITY OF MISSOURI CITY	0.001
13721	MURPHY RD/FM 1092	2015
	AT 5TH ST	\$403,015
	ADDITION OF ONE NB AND ONE SB THROUGH LANE	
FORT BEND	CITY OF MISSOURI CITY	0.001
13724	MURPHY RD/FM 1092	2014
	AT EL DORADO	\$393,070
	ADDITION OF ONE NB AND ON SB THROUGH LANE	
FORT BEND	CITY OF MISSOURI CITY	0.001
13730	MURPHY RD/FM 1092	2013
	AT HAMPTON	\$383,371
	ADDITION OF ONE NB AND ONE SB THROUGH LANE	
FORT BEND	CITY OF SUGAR LAND	0.71
11197	NEW TERRITORY BLVD	2015
	LID 17	\$1,000,000
	UNIVERSITY BLVD WIDEN TO 6-LANE BLVD (PHASE II)	
FORT BEND	CITY OF SUGAR LAND	1.2
18	OILFIELD RD	2012
	COMMONWEALTH BLVD	\$3,000,000
	UNIVERSITY BLVD	
	RECONSTRUCT & WIDEN TO 4-LANE BLVD	
FORT BEND	CITY OF HOUSTON	1.4
13760	POST OAK RD S	2014
	BW 8 FM 2234	\$3,335,145
	1 IVI ZZOT	

COUNTY	SPONSOR	LENGTH
MPO ID CSJ NUMBER	STREET FROM LIMIT	FISCAL YEAR LATEST COST
	TO LIMIT	
	PROJECT DESCRIPTION	
FORT BEND	TXDOT HOUSTON DISTRICT	0.1
9430	SH 36	2010
0187-05-045	AT UP RR IN ROSENBERG	\$12,500,000
	REPLACE RAILROAD UNDERPASS	
FORT BEND	TXDOT HOUSTON DISTRICT	2.9
263	SH 36	2010
0188-01-016	US 59	\$17,200,000
	FM 2218	
	WIDEN TO 4-LANE DIVIDED RURAL	
FORT BEND	TXDOT HOUSTON DISTRICT	8.06
262	SH 36	2011
0188-02-029	0.43 MI N OF FM 2218	\$55,000,000
	0.284 MI S OF NEEDVILLE-FAIRCHILDS	
	WIDEN TO 4-LANE DIVIDED RURAL WITH GRADE SEPARATION	
FORT BEND	TXDOT HOUSTON DISTRICT	6.39
11562	SH 36	2011
0188-02-036	S OF NEEDVILLE	\$67,868,171
	BRAZORIA C/L WIDEN TO 4-LANE DIVIDED RURAL	
FORT BEND	CITY OF MISSOURI CITY	0.001
13731	SH 6 AT LAKE OLYMPIA PKWY	2012
	AT LAKE OLTMINA PRWT	\$328,588
	ADDITION OF ON WB RIGHT TURN LANE	
FORT BEND	TXDOT HOUSTON DISTRICT	7.618
266	SH 99	2011
3510-03-001	FM 762	\$235,100,000
	BRAZORIA C/L	
	SEG C-2: CONSTRUCT 4-LANE TOLLWAY WITH NON-CONTINUOUS TWO 2-LANE FRONTAGE ROADS AND INTERCHANGES	
FORT BEND	TXDOT HOUSTON DISTRICT	1.89
10128	SH 99	2011
3510-03-002	US 59	\$55,381,565
	FM 762	
	SEG C-1: CONSTRUCT 4-LANE TOLLWAY WITH NON-CONTINUOUS TWO 2-LANE FRONTAGE ROADS AND INTERCHANGES	
FORT BEND	TXDOT HOUSTON DISTRICT	0.7
14247	SH 99	2014
3510-03-004	AT US 59 S	\$57,000,000
	CONSTRUCT 3 DIRECT CONNECTORS (TOLL) (SEGMENT C)	
FORT BEND	TXDOT HOUSTON DISTRICT	0.971
14231	SH 99	2008
3510-04-028	FRY RD	\$2,000,000
	FM 1093	
	CONSTRUCT 2-LANE NORTHBOUND FRONTAGE ROADS	

COUNTY MPO ID CSJ NUMBER	SPONSOR STREET FROM LIMIT TO LIMIT	LENGTH FISCAL YEAR LATEST COST
	PROJECT DESCRIPTION	
FORT BEND	TXDOT HOUSTON DISTRICT	0.7
14239	SH 99	2012
3510-04-039	AT FM 1093/WESTPARK TOLLWAY	\$38,000,000
	CONSTRUCT 2 DIRECT CONNECTORS (TOLL) (WB-NB, NB-EB) (SEG. D)	
FORT BEND	CITY OF MISSOURI CITY	0.001
13722	SIENNA PKWY	2015
	AT SCANLIN TRACE	\$403,015
	ADDITION OF NB AND SB LEFT TURN LANES	
FORT BEND	CITY OF MISSOURI CITY	0.001
13723	SIENNA PKWY	2014
	AT SIENNA SPRINGS	\$393,070
	ADDITION OF NB AND SB LEFT TURN LANES	
FORT BEND	CITY OF MISSOURI CITY	0.001
13725	SIENNA PKWY	2014
	AT WATERS LAKE BLVD	\$393,070
	ADDITION OF NB AND SB LEFT TURN LANES	
FORT BEND	CITY OF MISSOURI CITY	0.001
13726	SIENNA PKWY	2013
	AT WATERS LAKE BLVD	\$383,371
	ADDITION OF EB AND WB LEFT TURN LANES	
FORT BEND	CITY OF MISSOURI CITY	0.001
13727	SIENNA PKWY	2013
	AT BEE'S PASSAGE	\$383,371
	ADDITION OF NB AND SB LEFT TURN LANES	
FORT BEND	CITY OF MISSOURI CITY	0.001
13729	SIENNA PKWY	2013
	AT WATTS PLANTATION	\$720,273
	ADDITION OF NB AND SB LEFT TURN LANE; ADDITION OF WB TURN LANE ON WATTS PLANTATION $% \left( 1,0\right) =0$	
FORT BEND	CITY OF MISSOURI CITY	0.001
13732	SIENNA PKWY	2012
	AT TRAMMEL FRESNO	\$702,500
	ADDITION OF NB AND SB LEFT TURN LANES. ADDITION OF WB LEFT TURN LANE ON TRAMMEL FRESNO.	
FORT BEND	CITY OF MISSOURI CITY	3.1
13719	SIENNA RANCH RD	2011
	SH 6	\$7,992,000
	W OF SIENNA PKWY	
	EXTEND 4-LANE ROADWAY	

COUNTY MPO ID CSJ NUMBER	SPONSOR STREET FROM LIMIT	LENGTH FISCAL YEAR LATEST COST
	TO LIMIT PROJECT DESCRIPTION	
FORT BEND	CITY OF MISSOURI CITY	2.5
13744	SIENNA SPRINGS BLVD	2012
	HAGERSON RD	\$7,546,212
	SIENNA PKWY	
	EXTEND 4-LANE ROADWAY	
FORT BEND	TXDOT HOUSTON DISTRICT	4.8
261	SP 10	2013
0187-05-036	SH 36 US 59	\$18,100,000
	WIDEN TO 4-LANE DIVIDED ROADWAY	
FORT BEND	TXDOT HOUSTON DISTRICT	4.75
9695	SP 10	2015
0187-05-048	US 59 S	\$21,100,000
	SH 36	
	WIDEN TO 4-LANE DIVIDED RURAL FACILITY (PHASE 2)	
FORT BEND	TXDOT HOUSTON DISTRICT	4.75
9692	SP 10	2015
0187-05-050	US 59 S	\$21,500,000
	SH 36	
	CONSTRUCT 2-LANE RURAL FACILITY ON A NEW LOCATION AND REMOVE EXISTING 2-LANE ON SP 10/HARTLEDGE ROAD (PHASE 1)	
FORT BEND	CITY OF STAFFORD	1.72
10005	STAFFORDSHIRE RD	2012
	FIFTH ST	\$9,000,000
	FM 2234	
	WIDEN 2-LANE ASPHALT ROADWAY TO 4-LANE CONCRETE BLVD SECTION ROADWAY WITH UNDERGROUND STORM SEWER	
FORT BEND	CITY OF MISSOURI CITY	1.3
13637	TEXAS PKWY/FM 2234	2015
	LEXINGTON BLVD	\$2,882,170
	CARTWRIGHT RD	
	WIDEN 4 TO 6 LANES DIVIDED	
FORT BEND	CITY OF MISSOURI CITY	0.001
13720	TEXAS PKWY/FM 2234	2016
	AT TURTLE CREEK	\$413,211
	ADDITION OF ONE EB AND ONE WB THROUGH-LANE	
FORT BEND	CITY OF MISSOURI CITY	0.001
13733	TEXAS PKWY/FM 2234	2012
	AT INDEPENDENCE BLVD	\$328,588
	ADDITION OF ON NB RIGHT TURN LANE	
FORT BEND	TXDOT HOUSTON DISTRICT	0.001
11314	TIERRA GRANDE DR	2013
0912-34-921	AT SNAKE CREEK	\$1,315,206
	REPLACE BRIDGE (NBI# 12080AA1100001)	

COUNTY MPO ID CSJ NUMBER	SPONSOR STREET FROM LIMIT TO LIMIT PROJECT DESCRIPTION	LENGTH FISCAL YEAR LATEST COST
FORT BEND 7053	CITY OF SUGAR LAND UNIVERSITY BLVD COMMONWEALTH BLVD SH 6	4.1 2015 \$5,808,657
	WIDEN TO 5-LANE & 6-LANE (PHASE 2)	
FORT BEND 11196	CITY OF SUGAR LAND UNIVERSITY BLVD US 59 SH 6 WIDEN 4-LANE TO 6-LANE (PHASE 2)	2 2014 \$2,904,328
FORT BEND 13803	CITY OF MISSOURI CITY UNIVERSITY BLVD SE CORNER OF BRAZOS LANDING SUBDIVISION OIL FIELD RD EXTEND 4-LANE ROADWAY	4.5 2014 \$14,591,259
FORT BEND 6048 0027-12-097	TXDOT HOUSTON DISTRICT US 59 S W OF FM 2759 W OF FM 762 WIDEN TO 8 ML, FRONTAGE ROADS, ITS & TMS	3.58 2015 \$89,406,219
FORT BEND	TXDOT HOUSTON DISTRICT	3.75
6049 0027-12-105	US 59 S W OF SH 36 W OF FM 762 WIDEN TO 6-LANE RURAL FREEWAY, FRONTAGE ROADS, ITS & TMS WITH GRADE SEPARATION	2016 \$66,400,000
FORT BEND 6050 0027-12-106	TXDOT HOUSTON DISTRICT US 59 S W OF SP 10 W OF SH 36 WIDEN TO 6-LANE RURAL FREEWAY, FRONTAGE ROADS, ITS & TMS	4.37 2016 \$112,300,000
FORT BEND 9912 0027-12-114	TXDOT HOUSTON DISTRICT US 59 S W OF FM 762 W OF FM 2759 CONSTRUCT 2-WAY HOV LANES	3.58 2012 \$8,100,000
FORT BEND 6051 0089-09-058	TXDOT HOUSTON DISTRICT US 59 S W OF SP 10 W OF HAMLINK RD WIDEN TO 6-MAIN LANES, GRADE SEPARATIONS, 2-LANE FRONTAGE ROADS, ITS & TMS	2 2016 \$39,600,000
FORT BEND 6052 0089-09-065	TXDOT HOUSTON DISTRICT US 59 S W OF FM 360 W OF HAMLINK RD WIDEN TO 6 MAIN LANES, W/ 2-LANE FRONTAGE ROADS, GRADE SEPARATIONS, ITS & TMS	2.5 2017 \$60,300,000

COUNTY MPO ID CSJ NUMBER	SPONSOR STREET FROM LIMIT TO LIMIT PROJECT DESCRIPTION	LENGTH FISCAL YEAR LATEST COST
FORT BEND	TXDOT HOUSTON DISTRICT	3.25
6053	US 59 S	2016
0089-09-066	W OF DARST RD	\$55,100,000
	W OF FM 360	
	WIDEN TO 6-MAINLANE FREEWAY W/ 2-LANE FRONTAGE ROADS, GRADE SEPARATIONS, ITS & TMS $$	
FORT BEND	TXDOT HOUSTON DISTRICT	0.4
6088	US 90A	2010
0027-06-046	AT UP RR IN ROSENBERG	\$27,700,000
	REPLACE RAILROAD UNDERPASS	
FORT BEND	TXDOT HOUSTON DISTRICT	0.059
9637	US 90A	2010
0027-07-032	AT WEST CITY LIMITS OF RICHMOND	\$19,200,000
	THE NORTHERN & SANTA FE RAILROAD	
	REPLACE RAILROAD UNDERPASS	
FORT BEND	TXDOT HOUSTON DISTRICT	0.059
10020 0027-07-037	US 90A AT RICHMOND C/L (W) & BNSF RAILROAD	2011 \$1,640,000
	RIGHT-OF-WAY ACQUISITION	
FORT BEND	TXDOT HOUSTON DISTRICT	1.399
10114	US 90A	2019
0027-08-146	LP 762	\$15,500,000
	FM 359	
	WIDEN TO 6 LANE DIVIDED (PHASE 3 OF 3)	
FORT BEND	TXDOT HOUSTON DISTRICT	3.519
10115	US 90A	2019
0027-08-147	FM 359	\$32,700,000
	SH 99 WIDEN TO 6 LANE DIVIDED (PHASE 2 OF 3)	
FORT BEND	TXDOT HOUSTON DISTRICT	0.001
11269	US 90A	2014
0027-08-161	US 90A WB AT BRAZOS RIVER	\$5,000,000
	REHABILITATE BRIDGE AND APPROACHES	
FORT BEND	TXDOT HOUSTON DISTRICT	0.001
11316	W ALKIRE LAKE RD	2010
0912-34-940	AT HORSESHOE LAKE	\$851,000
	. REPLACE BRIDGE AND APPROACHES	
FORT BEND	CITY OF MISSOURI CITY	2.3
13742	WATERS LAKES BLVD	2015
	EXISTING TERMINUS	\$5,202,561
	S OF SIENNA PARKWAY	
	EXTEND 4-LANE BOULEVARD	

COUNTY MPO ID CSJ NUMBER	SPONSOR STREET FROM LIMIT TO LIMIT	LENGTH FISCAL YEAR LATEST COST
	PROJECT DESCRIPTION	
FORT BEND	CITY OF SUGAR LAND	2.5
13624	WEST AIRPORT BLVD	2013
	DAIRY ASHFORD	\$145,216
	BURNEY RD SMART CORRIDOR PILOT PROGRAM: WI-FI PUSHES DATA TO HAND HELD IP DEVICES AS WELL AS IN-CAR NAVIGATION AND GPS SYSTEMS (TRAFFIC FLOW DATA, TRAVEL TIMES ETC) WI-FI ALSO ENABLES IMPLEMENTATION OF ADAPTIVE TRAFFIC TECHNOLOGY	
FORT BEND	CITY OF SUGAR LAND	0.318
978	WILLIAMS TRACE BLVD	2013
	US 59	\$14,339,639
	OYSTER CREEK	
	WIDEN TO 6-LANE DIVIDED	
FORT BEND	FORT BEND COUNTY	4.3
7806	WILLIAMS WAY BLVD	2016
	US 59	\$10,956,369
	FM 762 CONSTRUCT 4-LANE DIVIDED ROADWAY IN NEW LOCATION	
GALVESTON	CITY OF TEXAS CITY	1.7
7612	CENTURY BLVD	2012
7012	SH 3	\$4,000,000
	MALL OF THE MAINLAND	Ψ4,000,000
	WIDEN 2-LANE TO 4-LANE	
GALVESTON	TXDOT HOUSTON DISTRICT	0.03
11336	CHERRY DR	2010
0912-73-121	AT BENSON GULLY	\$478,400
	REPLACE BRIDGE	
GALVESTON	TXDOT HOUSTON DISTRICT	6.93
902	FM 2004	2015
	BRAZORIA C/L	\$44,130,629
	SH 6	
	WIDEN TO 4-LANE DIVIDED	
GALVESTON	TXDOT HOUSTON DISTRICT	1.547
10833	FM 2351 BRAZORIA C/L	2013
	FM 518	\$5,980,568
	WIDEN TO 4-LANE DIVIDED	
GALVESTON	CITY OF LEAGUE CITY	2.55
36	FM 270	2012
	FM 518	\$5,320,000
	FM 646	
	WIDEN TO 4-LANE DIVIDED	
GALVESTON	GALVESTON COUNTY	1.71
39	FM 517	2012
	FM 3436	\$12,208,000
	SH 146	
	WIDEN TO 4-LANE DIVIDED W/ CURB & GUTTER	

COUNTY MPO ID CSJ NUMBER	SPONSOR STREET FROM LIMIT TO LIMIT PROJECT DESCRIPTION	LENGTH FISCAL YEAR LATEST COST
GALVESTON	TXDOT HOUSTON DISTRICT	0.965
14221	FM 517	2013
0978-01-020	IH 45	\$26,374,984
	FM 646	
	WIDEN FROM TWO LANES TO 4-LANE DIVIDED CURB & GUTTER	
GALVESTON	TXDOT HOUSTON DISTRICT	7.25
38	FM 517	2013
1002-02-016	FM 646	\$55,000,000
	BRAZORIA C/L	
	RECONSTRUCT AND WIDEN TO 4-LANES	
GALVESTON	TXDOT HOUSTON DISTRICT	3.79
7578	FM 646	2012
	SH 6	\$33,486,034
	FM 2004	
	WIDEN TO 4-LANE DIVIDED	
GALVESTON	TXDOT HOUSTON DISTRICT	0.001
11340	FM 646	2009
0978-01-033	AT DICKINSON BAYOU	\$1,233,000
	REHABILITATE BRIDGE AND APPROACHES	
GALVESTON	TXDOT HOUSTON DISTRICT	1.4
13475	FM 646	2010
0978-01-034	FM 1764	\$12,700,000
	SH 6	
	WIDEN FROM 2 LANES TO 4-LANE DIVIDED	
GALVESTON	TXDOT HOUSTON DISTRICT	1
4052	FM 646	2013
0978-02-034	SH 146 N	\$11,700,000
	1.0 MI E OF SH 146 N WIDEN FROM 2 LANES TO 4-LANE DIVIDED	
GALVESTON	TXDOT HOUSTON DISTRICT	0.834
10144	FM 646	2011
0978-02-053	FM 3436	\$8,700,000
0370-02-033	SH 146	ψο,700,000
	WIDEN FROM 2-LANES TO 4-LANE DIVIDED	
GALVESTON	TXDOT HOUSTON DISTRICT	2.156
514	FM 646	2013
3049-01-022	EDMUNDS WAY	\$36,800,000
00.00.01	FM 1266	400,000,000
	WIDEN FROM 2 LANES TO 4-LANES DIVIDED WITH OVERPASS BRIDGE (PHASE II)	
GALVESTON	TXDOT HOUSTON DISTRICT	2.413
10920	FM 646	2013
3049-01-023	FM 3436	\$24,000,000
	FM 1266	
	WIDEN TO 4-LANE DIVIDED RURAL ROAD	

COUNTY MPO ID CSJ NUMBER	SPONSOR STREET FROM LIMIT TO LIMIT PROJECT DESCRIPTION	LENGTH FISCAL YEAR LATEST COST
GALVESTON 10610	CITY OF TEXAS CITY HOLLAND RD IH 45 ATTWATER AVE CONSTRUCT 4-LANE ROADWAY ON NEW LOCATION	3.7 2012 \$15,000,000
GALVESTON 280 0500-01-107	TXDOT HOUSTON DISTRICT IH 45 S 0.1 MI N OF CAUSEWAY S OF TEXAS CITY WYE RECONSTRUCT TO 8 MAIN LANES, TWO 2-LANE FRONTAGE ROADS	1.78 2018 \$89,100,000
GALVESTON 282 0500-01-119	TXDOT HOUSTON DISTRICT  IH 45 S  0.1 MI S OF CAUSEWAY  61ST ST  WIDEN TO 8 MAIN LANES, TWO 2-LANE FRONTAGE ROADS W/ SH 275 & 61ST ST  CONNECTIONS	2.61 2018 \$104,000,000
GALVESTON 6043 0500-04-096	TXDOT HOUSTON DISTRICT IH 45 S 0.452 MI S OF FM 518 N OF FM 517 WIDEN TO 8 MAIN LANES AND TWO 2-LANE FRONTAGE ROADS	3.76 2017 \$71,300,000
GALVESTON 6047 0500-04-103	TXDOT HOUSTON DISTRICT IH 45 S S OF TEXAS CITY WYE N OF TEXAS CITY WYE RECONSTRUCT IH 45/SH 146/SH 6 INTERCHANGE	2 2016 \$68,000,000
GALVESTON 6046 0500-04-104	TXDOT HOUSTON DISTRICT IH 45 S N OF TEXAS CITY WYE N OF FM 519 RECONSTRUCT TO 8 MAIN LANES & TWO 2-LANE FRONTAGE ROADS	3.283 2018 \$96,100,000
GALVESTON 6045 0500-04-105	TXDOT HOUSTON DISTRICT IH 45 S N OF FM 1764 N OF FM 519 RECONSTRUCT TO 8-MAIN LANES & TWO 2-LANE FRONTAGE ROADS	4.43 2018 \$121,600,000
GALVESTON 6044 0500-04-106	TXDOT HOUSTON DISTRICT IH 45 S N OF FM 1764 N OF FM 517 WIDEN TO 8 MAIN LANES & TWO 2-LANE FRONTAGE ROADS	3.79 2018 \$134,300,000
GALVESTON 11286 0500-04-111	TXDOT HOUSTON DISTRICT IH 45 S IH 45 NB FR AT DICKINSON BAYOU . REHABILITATE BRIDGE AND APPROACHES	0.001 2010 \$449,795

COUNTY MPO ID CSJ NUMBER	SPONSOR STREET FROM LIMIT TO LIMIT PROJECT DESCRIPTION	LENGTH FISCAL YEAR LATEST COST
GALVESTON	TXDOT HOUSTON DISTRICT	2.5
10612	IH 45 S	2015
0500-04-112	AT TEXAS CITY WYE	\$55,000,000
	CONSTRUCT TWO DIRECT CONNECTORS TO LP 197 (SB-EB & WB-NB) TO PORT OF TEXAS CITY AT SHOAL POINT	
GALVESTON	TXDOT HOUSTON DISTRICT	0.842
13836	IH 45 S	2016
0500-04-117	HARRIS C/L	\$31,500,000
	0.452 MI S OF FM 518 WIDEN TO 10 MAIN LANES, TWO 3-LANE FRONTAGE ROADS AND TWO HOV LANES	
GALVESTON	CITY OF LEAGUE CITY	2.5
398	LEAGUE CITY PKWY	2013
	FM 528	\$6,363,964
	MAPLE LEAF DR CONSTRUCT 4-LANE DIVIDED	
GALVESTON	PORT OF GALVESTON	0.001
11026	MALLORY RAIL YARDS	2017
	25TH & HARBORSIDE	\$3,209,590
	RELOCATE ALL RAIL FACILITIES CURRENTLY IN FRONT OF CRUISE SHIP TERMINALS TO AN ALTERNATE LOCATION ON THE PORT OF GALVESTON PROPERTY.	
GALVESTON	CITY OF LEAGUE CITY	0.001
14009	MCFARLAND RD	2010
0912-73-120	AT DICKINSON BAYOU	\$532,000
	REPLACE BRIDGE	
GALVESTON	TXDOT HOUSTON DISTRICT	0.7
467	SH 146	2011
0389-07-025	FM 519	\$35,900,000
	LP 197	
	CONSTRUCT RR OVERPASS	
GALVESTON	TXDOT HOUSTON DISTRICT	1.2
14629	SH 3	2012
0051-03-099	S OF TCT RR AT SH 146	\$5,500,000
	CONSTRUCT SB OVERPASS	
GALVESTON	TXDOT HOUSTON DISTRICT	0.001
11262	SH 87	2012
0367-04-076	AT S FERRY LANDING BRIDGE	\$586,087
	REHABILITATE BRIDGE AND APPROACHES	
GALVESTON	TXDOT HOUSTON DISTRICT	8
283	SH 99	2011
3510-01-001	IH 45 S	\$102,100,000
	BRAZORIA C/L SEG B: CONSTRUCT 4-LANE TOLLWAY WITH NON-CONTINUOUS TWO 2-LANE FRONTAGE RDS AND INTERCHANGES	

COUNTY MPO ID CSJ NUMBER	SPONSOR STREET FROM LIMIT TO LIMIT	LENGTH FISCAL YEAR LATEST COST
	PROJECT DESCRIPTION	
GALVESTON	TXDOT HOUSTON DISTRICT	0.7
14249	SH 99	2014
3510-01-900	AT IH 45 S	\$134,900,104
	CONSTRUCT 4 DIRECT CONNECTORS (TOLL) (SEGMENT B)	
HARRIS	TXDOT HOUSTON DISTRICT	2.3
532	AIRPORT BLVD	2011
0912-71-385	CHIMNEY ROCK	\$25,000,000
	HIRAM CLARKE RD CONSTRUCT 4-LANE DIVIDED (RAISED MEDIAN) URBAN STREET ON NEW LOCATION (PASS)	
HARRIS	TXDOT HOUSTON DISTRICT	2.474
529	AIRPORT BLVD W	2009
0912-71-386	HIRAM CLARKE	\$13,172,099
	FM 521	
	CONSTRUCT 4-LANE DIVIDED (RAISED MEDIAN) URBAN STREET ON NEW LOCATION	
HARRIS	HCTRA	0.75
7737	ALDINE MAIL ROUTE	2009
	SWEENEY RD	\$12,000,000
	REEVESTON RD	
	CONSTRUCT BRIDGE O/HARDY TOLL RD	
HARRIS	HARRIS COUNTY	2.25
10097	ALDINE MAIL ROUTE	2014
	AIRLINE DR	\$11,700,000
	ALDINE WESTFIELD RD CONSTRUCT 4-LANE CONCRETE BLVD SECTION W/CURB & GUTTER AND STORM SEWERS	
HARRIS	CITY OF PASADENA	1.93
11038	ALLEN GENOA	2012
11000	FAIRMONT PKWY	\$1,493,000
	GENOA-RED BLUFF	+ -,,
	DESIGN, ACQUIRE ROW & WIDEN TO 4-LANE DIVIDED ROADWAY INCLUDING DRAINAGE AND SIGNALS AT FAIRMONT	
HARRIS	CITY OF HOUSTON	0.5
13616	BAYOU DR	2012
	BURNETT RD EXT	\$2,545,000
	QUITMAN RD	
	ENGINEERING AND ROW AND CONSTRUCTION OF 48-FOOT WIDE CONCRETE PAVEMENT WITH CURBS SIDEWALKS STREET LIGHTING AND NECESSARY UNDERGROUND UTILITIES CONNECTOR TO NORTHSIDE INTERMODAL TRANSIT FACILITY	
HARRIS	HARRIS COUNTY	1
7654	BEAMER RD	2017
	TALL SHIPS LN	\$20,000,000
	BAY AREA BLVD	
	PHASE II: CONSTRUCT 4-LANE DIVIDED SECTION W/ CURB & GUTTER	
HARRIS	HARRIS COUNTY	1.4
7655	BEAMER RD	2012
	BAY AREA BLVD	\$9,900,000
	FM 528	
	PHASE III: CONSTRUCT 4-LANE DIVIDED W/ CURB & GUTTER, LEFT TURN LANES, STORM SEWERS, TRAFFIC SIGNALS & FUTURE BIKE/PED	

COUNTY MPO ID CSJ NUMBER	SPONSOR STREET FROM LIMIT TO LIMIT PROJECT DESCRIPTION	LENGTH FISCAL YEAR LATEST COST
HARRIS	CITY OF HOUSTON	2.1
2977	BELLAIRE BLVD	2015
	BW 8	\$9,186,244
	FONDREN	
	WIDEN TO 8-LANES	
HARRIS	HARRIS COUNTY	0.5
13815	BELLAIRE BLVD	2010
	MARCHENA DR	\$2,200,000
	SH 6	
	CONSTRUCT 6-LANE CONCRETE ROADWAY	
HARRIS	CITY OF HOUSTON	0.4
14183	BELLFORT W	2012
	US 90A	\$3,399,194
	BUFFALO SPDWY	
	EXTENSION OF 4-LANE BLVD	
HARRIS	TXDOT HOUSTON DISTRICT	4.3
53	BF 1960A	2011
1685-07-005	FM 1960 W OF LEE RD	\$6,329,988
	FM 1960 E OF HUMBLE	
	WIDEN AND IMPLEMENT ACCESS MANAGEMENT TREATMENTS	
HARRIS	CITY OF HOUSTON	2.6
12696	BISSONNET ST	2012
	DAIRY ASHFORD	\$12,745,136
	BW 8	
	WIDENING TO 6-LANES INCLUDING CONCRETE PAVEMENT, CURBS, DRAINAGE, NECESSARY UNDERGROUND UTILITIES AND TRAFFIC SIGNAL MODIFICATIONS	
HARRIS	HARRIS COUNTY	1.8
539	BOUDREAUX RD	2017
	0.76 KM W OF SH 249	\$1,000,000
	1.07 KM E OF SH 249	
	REALIGNMENT AND CONSTRUCTION OF TRANSITIONS TO INTERSECTION	
HARRIS	PORT OF HOUSTON AUTHORITY	0.5
7510	BROADWAY	2014
	BARBOURS CUT BLVD	\$2,632,382
	LSTN	
	WIDEN TO 4-LANE ROAD	
HARRIS	TXDOT HOUSTON DISTRICT	1.66
527	BS 146D	2013
0389-15-006	FAIRMONT PKWY	\$14,900,000
	SH 146	
	WIDEN TO 4-LANE DIVIDED	
HARRIS	TXDOT HOUSTON DISTRICT	1.1
60	BU 90-U	2009
0028-01-067	IH 610 NE	\$11,600,000
	E OF MESA RD	
	WIDEN TO 6-LANE DIVIDED URBAN (PHASE 2)	

COUNTY MPO ID CSJ NUMBER	SPONSOR STREET FROM LIMIT TO LIMIT	LENGTH FISCAL YEAR LATEST COST
	PROJECT DESCRIPTION	
HARRIS	CITY OF HOUSTON	0.4
14185	BUFFALO SPWY	2012
	FUQUA W	\$1,133,064
	CITY LIMIT	
	ROADWAY EXTENSION OF 4-LANES	
HARRIS	CITY OF HOUSTON	0.5
13615	BURNETT ST	2012
	FULTON AVE	\$2,575,000
	PROPOSED BAYOU DR	
	ENGINEERING DESIGN OF PROPOSED BURNETT STREET FROM FULTON AVENUE TO PROPOSED BAYOU DRIVE. ROADWAY IS REQUESTED BY METRO OF CITY OF HOUSTON FOR ACCESS AND MOBILITY IMPROVEMENTS AT THE METRO INTERMODAL FACILITY NORTH OF DOWNTOWN HOUSTON. PROJECT INCLUDES	
HARRIS	HCTRA	3.001
14226	BW 8	2012
3256-01-089	W OF US 59 S	\$100,000
	N OF US 90A	
	PE REVIEW TO WIDEN FROM 4 TO 6 MAIN LANES IN SECTIONS	
HARRIS	TXDOT HOUSTON DISTRICT	1.831
289	BW 8	2017
3256-02-040	0.8 MI W OF US 59 N	\$20,000,000
	0.3 MI E OF OLD HUMBLE RD	
	CONSTRUCT TO 6 MAIN LANES TOLL	
HARRIS	TXDOT HOUSTON DISTRICT	0.152
10874	BW 8	2006
3256-02-066	AT ALDINE-WESTFIELD	\$150,000
	PE FOR BRIDGE WIDENING	
HARRIS	TXDOT HOUSTON DISTRICT	1.4
14228	BW 8	2019
3256-03-047	UVALDE RD	\$15,569,000
	0.780 MI S OF NEW US 90	
	CONSTRUCT 3-LEVEL INTERCHANGE	
HARRIS	TXDOT HOUSTON DISTRICT	11.001
14227	BW 8	2010
3256-03-079	IH 10 E	\$100,000
	W OF IH 45 S	
	PE REVIEW TO WIDEN FROM 4 TO 6 MAIN LANES IN SECTIONS	
HARRIS	TXDOT HOUSTON DISTRICT	1.3
7703	BW 8	2011
3256-03-901	RED BLUFF	\$4,861,121
	SPENCER HIGHWAY RECONSTRUCT TWO 3-LANE FRONTAGE ROADS	
LIADE'S		<i>-</i> -
HARRIS	TXDOT HOUSTON DISTRICT	0.5
10592	BW 8	2010
3256-04-069	AT SH 288	\$2,250,000

COUNTY MPO ID CSJ NUMBER	SPONSOR STREET FROM LIMIT TO LIMIT	LENGTH FISCAL YEAR LATEST COST
	PROJECT DESCRIPTION	
HARRIS	HCTRA	16.001
14229	BW 8	2010
3256-04-070	PORT RD	\$100,000
	W OF IH 45 S	
	PE REVIEW TO WIDEN FROM 4 TO 6 MAIN LANES IN SECTIONS	
HARRIS	TXDOT HOUSTON DISTRICT	1
14245	BW 8	2014
3256-04-900	AT SH 288	\$316,040,000
	RECONSTRUCT MAIN LANES ON SH 288 AND ADD 8 DCS (TOLL)	
HARRIS	CITY OF HOUSTON	0.5
14186	CALVALCADE RD	2012
	HOMESTEAD RD	\$5,098,792
	LIBERTY RD	
	ROADWAY EXTENSION OF 4-LANES	
HARRIS	CITY OF BAYTOWN	3.77
10794	CEDAR BAYOU-LYNCHBURG RD	2012
	GARTH RD	\$24,306,800
	DECKER DR/ SP 330	
	WIDENING TO 4-LANES WITH CLTL	
HARRIS	CITY OF BAYTOWN	2.25
14580	CEDAR BAYOU-LYNCHBURG RD	2011
	JOHN MARTIN RD	\$6,000,000
	BARKULOO RD	
	WIDEN AND RECONSTRUCT ROADWAY	
HARRIS	CITY OF PASADENA	0.83
11039	CENTER	2015
	FAIRMONT PKWY	\$5,859,599
	GENOA-RED BLUFF	
	DESIGN, ACQUIRE ROW & CONSTRUCT 4-LANE DIVIDED ROADWAY INCLUDING DRAINAGE AND SIGNALS AT GENOA-RED BLUFF	
HARRIS	CITY OF PASADENA	2.35
11040	CHOATE RD	2017
	RED BLUFF RD	\$5,887,672
	BAY AREA BLVD	
	DESIGN, ACQUIRE ROW & CONSTRUCT 4-LANE DIVIDED ROADWAY INCLUDING DRAINAGE AND SIGNALS	
HARRIS	CITY OF HOUSTON	2
14699	CLAY RD	2010
0912-70-041	E OF FRY RD	\$2,267,789
	BARKER CYPRESS	
	ASPHALT OVERLAY	
HARRIS	CITY OF PEARLAND	0.9
7626	CR 48 (ALMEDA SCHOOL RD)	2015
	BW 8	\$8,791,200
	CLEAR CREEK	
	WIDEN 2-LANE TO 4-LANE DIVIDED	

COUNTY MPO ID CSJ NUMBER	SPONSOR STREET FROM LIMIT TO LIMIT PROJECT DESCRIPTION	LENGTH FISCAL YEAR LATEST COST
HARRIS	CITY OF PASADENA	0.27
11042	CRENSHAW RD	2014
	HOLLY BAY CT	\$1,191,123
	CENTER ST	
	DESIGN, ACQUIRE ROW & EXTEND 4-LANE DIVIDED ROADWAY INCLUDING DRAINAGE AND SIGNALS AT CENTER	
HARRIS	CITY OF PASADENA	0.72
11043	CRENSHAW RD	2012
	SPACE CENTER BLVD	\$1,551,165
	HOLLY BAY CT	
	DESIGN & CONTRUCT WESTBOUND ROADWAY	
HARRIS	HARRIS COUNTY	1.25
942	CYPRESS N HOUSTON RD	2012
	JONES RD	\$7,931,454
	PERRY RD CONSTRUCT 4-LANE RD	
HARRIS	CITY OF HOUSTON	
11873	DOWNTOWN HOUSTON	2016
	THEATER DISTRICT EAST	\$17,840,725
	US 59 IN THE NORTH END OF DOWNTOWN	
	ENGINEERING AND CONSTRUCTION TO UPGRADE ROADS WITH CONCRETE STREETS, CURBS AND SIDEWALKS TO IMPROVE THE EXISTING DOWNTOWN STREETS	
HARRIS	CITY OF HOUSTON	1.78
5036	EL DORADO BLVD	2013
	FM 2351	\$10,724,677
	HORSEPEN BAYOU	
	WIDEN TO 4-LANE DIVIDED ROADWAY	
HARRIS	HARRIS COUNTY	0.85
7901	FALVEL RD	2010
	SPRING STUEBNER	\$2,700,000
	FM 2920 WIDEN TO 4-LANE CONCRETE CURB & GUTTER RDWY	
HARRIS	TXDOT HOUSTON DISTRICT	0.001
14004	FLINTRIDGE RD	2010
0912-72-910	AT KENNEDY GULLY	\$616,425
	REPLACE BRIDGE (NBI# 12102AA3013001)	
HARRIS	TXDOT HOUSTON DISTRICT	0.663
10558	FM 1093	2014
1258-04-054	AT BW 8	\$23,900,000
	CONSTRUCT THREE-LEVEL INTERCHANGE	
HARRIS	TXDOT HOUSTON DISTRICT	8
13601	FM 1960	2012
0912-72-130	US 59 N	\$6,715,390
	IH 45 N	
	IMPLEMENT PHASE I ACCESS MANAGEMENT IMPROVEMENTS	

COUNTY MPO ID CSJ NUMBER	SPONSOR STREET FROM LIMIT TO LIMIT PROJECT DESCRIPTION	LENGTH FISCAL YEAR LATEST COST
HARRIS	TXDOT HOUSTON DISTRICT	0.001
14173	FM 1960	2015
1685-01-090	AT BNSF RR	\$34,550,000
	CONSTRUCT GRADE SEPARATION (DOT# 597 091H)	
HARRIS	TXDOT HOUSTON DISTRICT	0.72
11383	FM 1960	2017
1685-01-093	US 290	\$22,600,000
	N OF ELDRIDGE PKWY	
	RECONSTRUCT US 290/FM 1960 INTERCHANGE	
HARRIS	TXDOT HOUSTON DISTRICT	6.1
204	FM 1960	2018
1685-03-058	0.1 MI E OF HUMBLE	\$57,000,000
	0.3 MI W OF SAN JACINTO RIVER BR	
	WIDEN FROM 4-LANE TO 6-LANE DIVIDED WITH CURB AND GUTTER & TMS	
HARRIS	TXDOT HOUSTON DISTRICT	4.45
537	FM 2100	2012
1062-02-009	2.1 MI N OF WOLF RD	\$43,500,000
	FM 1960	
	WIDEN TO 4-LANE DIVIDED	
HARRIS	TXDOT HOUSTON DISTRICT	4.2
290	FM 2100	2014
1062-02-011	JCT W/ FM 1485 ALONG HUFFMAN-CLEVELAND RD	\$23,300,000
	2.1 MI N OF WOLF RD	
	EXTEND FM 2100 AS 2-LANE RURAL RD OVER EXISTING COUNTY RD	
HARRIS	TXDOT HOUSTON DISTRICT	7.67
538	FM 2100	2013
1062-04-022	FM 1960	\$22,900,000
	DIAMOND HEAD BLVD	
	WIDEN TO 4-LANE DIVIDED	
HARRIS	TXDOT HOUSTON DISTRICT	13
13606	FM 2920	2012
2941-02-900	IH 45 N	\$2,000,000
	SH 249	
	IMPLEMENT PHASE I ACCESS MANAGEMENT IMPROVEMENTS	
HARRIS	GALVESTON COUNTY	1.7
14564	FM 518 BYPASS	2011
	FM 518	\$6,000,000
	HEWITT ST	
	Improve Louisiana Street to 2-lane median divided roadway with parallel 10 ft multi-use path along the east side of the road.	
HARRIS	TXDOT HOUSTON DISTRICT	0.646
534	FM 521	2016
0111-01-067	BW 8	\$4,437,994
	FORT BEND C/L	
	WIDEN TO 4-LANE DIVIDED RURAL	

COUNTY MPO ID CSJ NUMBER	SPONSOR STREET FROM LIMIT	LENGTH FISCAL YEAR LATEST COST
	TO LIMIT PROJECT DESCRIPTION	
HARRIS	TXDOT HOUSTON DISTRICT	0.13
13492	FM 525	2013
1005-01-040	LEE RD	\$1,893,826
	US 59	
	WIDEN TO 4-LANES DIVIDED WITH CURBS AND GUTTERS	
HARRIS	TXDOT HOUSTON DISTRICT	4.25
72	FM 526	2013
	BW 8 E	\$20,572,616
	TIDWELL RD	
	WIDEN TO 4-LANE UNDIVIDED	
HARRIS	TXDOT HOUSTON DISTRICT	6.25
12041	FM 529	2017
	HARRIS/WALLER C/L	\$10,000,000
	SH 99	
	WIDEN TO 4-LANES	
HARRIS	TXDOT HOUSTON DISTRICT	1.18
535	FM 865	2013
0976-01-019	ALMEDA GENOA RD	\$12,600,000
	BW 8	
	WIDEN FROM 2-LANE TO 4-LANE DIVIDED WITH CURB AND GUTTER	
HARRIS	TXDOT HOUSTON DISTRICT	0.895
15230	FM 865	2013
0976-01-035	S OF BW 8	\$12,600,000
	BRAZORIA COUNTY LINE (CLEAR CREEK)	
	WIDEN FROM 2 TO 4 LANES WITH CURB AND GUTTER (PHASE 2 AFTER 0976-02-085, ETC)	
HARRIS	CITY OF HOUSTON	1.54
5024	FONDREN RD	2013
	HOUSTON CITY LIMITS	\$9,305,808
	WOODWAY	
	WIDEN TO 4-LANE DIVIDED	
HARRIS	HCTRA	1.7
11178	FORT BEND PKWY TOLL ROAD	2012
	W BELLFORT	\$45,000,000
	US 90 A	
	EXTENSION OF TOLL ROAD: RECONSTRUCT 4-LANE DIVIDED RDWY (IN SECTIONS) PHASE 2	
HARRIS		2.31
5000	CITY OF HOUSTON FULTON ST	2.31
3000	PARKER E	\$12,038,757
	CROSSTIMBERS E	ψ12,030,737
	WIDEN TO 4-LANE DIVIDED	
HARRIS	CITY OF PASADENA	1.29
11044	GENOA RED BLUFF RD	2017
	FAIRMONT PKWY	\$346,635
	RED BLUFF RD	<del>+0.10,000</del>
	DESIGN & CONSTRUCT EXTENSION OF 4-LANE DIVIDED ROADWAY INCLUDING DRAINAGE	

COUNTY MPO ID CSJ NUMBER	SPONSOR STREET FROM LIMIT TO LIMIT PROJECT DESCRIPTION	LENGTH FISCAL YEAR LATEST COST
HARRIS 13634	CITY OF HOUSTON GESSNER CLAY DR IH 10 MEDIAN ACCESS CONTROL AND RIGHT TURN LANE	2012 \$1,133,064
HARRIS 10439	CITY OF HOUSTON GESSNER DR S IH 10 BARRYKNOLL PROVIDE TRAFFIC IMPROVEMENTS INCL 8 LANE, W/ IMPROVEMENTS SIGNALIZATION & LEFT TURN LANES	0.428 2012 \$5,500,000
HARRIS 6016	HARRIS COUNTY GREENHOUSE RD HANSTON CT GREENWIND CHASE DR CONSTRUCT 4-LANE CONCRETE W/ STORM SEWERS	0.5 2013 \$1,452,164
HARRIS 7538	CITY OF HOUSTON GREENS RD LEE RD US 59 WIDEN TO 4-LANE DIVIDED	0.9 2012 \$1,189,718
HARRIS 7936 0912-72-158	CITY OF HOUSTON GREENS RD ALDINE-WESTFIELD JOHN F KENNEDY BLVD WIDEN TO 4-LANES, CURBS AND GUTTERS WITH UNDERGROUND FACILITIES	1.6 2012 \$13,800,000
HARRIS 78	HARRIS COUNTY GREENS RD W HOLLISTER DR BAMMEL N HOUSTON CONSTRUCT 4-LANE CONCRETE DIVIDED SECTION W/ CURB & GUTTER & STORM SEWERS	0.625 2015 \$4,274,405
HARRIS 222 8003-12-006	TXDOT HOUSTON DISTRICT GULF BANK RD IH 45 0.3 MI W OF HARDY ST CONSTRUCT 4-LANE DIVIDED (RAISED MEDIAN) URBAN STREET FACILITY (PASS)	2.4 2016 \$23,000,000
HARRIS 229 8003-12-007	TXDOT HOUSTON DISTRICT GULF BANK RD 0.3 MI W OF HARDY RD US 59 CONSTRUCT 4-LANE DIVIDED (RAISED MEDIAN) URBAN STREET FACILITY ON NEW LOCATION (PASS)	3.36 2016 \$31,600,000
HARRIS 14220 0912-72-137	TXDOT HOUSTON DISTRICT HEMPSTEAD RD SH 6 IH 610 PRELIMINARY ENGINEERING PENDING TOLL PROJECT FUNDING	13 2012 \$20,000,000

COUNTY MPO ID CSJ NUMBER	SPONSOR STREET FROM LIMIT TO LIMIT	LENGTH FISCAL YEAR LATEST COST
	PROJECT DESCRIPTION	
HARRIS	TXDOT HOUSTON DISTRICT	3.21
11373	HEMPSTEAD RD	2011
0912-72-925	W OF HUFFMEISTER	\$108,000,000
	JONES RD CONSTRUCT 4 MANAGED LANES	
HARRIS	TXDOT HOUSTON DISTRICT	1.421
13829	HEMPSTEAD RD	2016
0912-72-929	W OF SH 6	\$245,000,000
	SH 99	
	CONSTRUCT 4 MANAGED LANES	
HARRIS	FORT BEND COUNTY	0.5
13755	HIRAM CLARKE	2014
	HIRAM CLARKE TERMINUS	\$2,977,808
	BW 8 CONSTRUCT 4-LANE CURB & GUTTER WITH STORM SEWER	
HARRIS	CITY OF HOUSTON	0.1
13648	HOLCOMBE BLVD	2012
	MAIN ST	\$1,250,000
	HOLCOMBE	
	Widen NB and SB approaches to 3 lanes.	
HARRIS	CITY OF HOUSTON	2.25
5037	HOLLISTER DR	2013
	BREEN RD	\$9,293,851
	W LITTLE YORK CONSTRUCT 4-LANE BLVD W/ SEWERS, SIGNALS, TURN LANES	
HARRIS	CITY OF HOUSTON	1.46
86	HOLLISTER DR	2012
	CLAY RD	\$7,720,000
	HAMMERLY	
	WIDEN TO 4-LANE DIVIDED	
HARRIS	CITY OF HOUSTON	1.9
5008	HOLMES RD	2011
0912-72-183	MAIN ST	\$13,280,000
	KIRBY DR WIDEN TO 4-LANES	
HARRIS	TXDOT HOUSTON DISTRICT	0.001
13994	HOUSE-HAHL RD	2008
0912-72-061	AT BIG CYPRESS CREEK	\$729,000
	REPLACE BRIDGE (NBI# 12102AA0207001)	
HARRIS	CITY OF HOUSTON	0.4
10057	HUGE OAKS ST	2015
	MONTRIDGE	\$244,251
	LONG POINT	
	PAVING	

COUNTY MPO ID CSJ NUMBER	SPONSOR STREET FROM LIMIT TO LIMIT	LENGTH FISCAL YEAR LATEST COST
	PROJECT DESCRIPTION	
HARRIS	HARRIS COUNTY	0.75
13823	HUGHES RD	2010
	PEARLAND C/L	\$2,500,000
	SAGE BLOSSOM DR CONSTRUCT 4-LANE CONCRETE BLVD SECTION W/ STORM SEWER AND BRIDGE	
HARRIS	TXDOT HOUSTON DISTRICT	1
6002	IH 10 E	2009
0508-01-276	AT ELYSIAN ST UNDERPASS	\$41,200,000
	REPLACE BRIDGE AND APPROACHES	
HARRIS	TXDOT HOUSTON DISTRICT	0.001
11287	IH 10 E	2009
0508-01-313	WB FTG IH 10 AT CARPENTER BAYOU	\$528,000
	REHABILITATE BRIDGE AND APPROACHES	
HARRIS	TXDOT HOUSTON DISTRICT	0.001
11289	IH 10 E	2009
0508-01-315	IH 10 LT FT RD AT FRESHWATER BAYOU	\$2,310,000
	REHABILITATE BRIDGE AND APPROACHES	
HARRIS	TXDOT HOUSTON DISTRICT	10.71
13864	IH 10 W	2013
0271-06-117	FORT BEND C/L	\$17,300,000
	SH 6 RECONFIGURE TO REMOVE DIAMOND LANES AND ADD 4 MANAGED LANES	
HARRIS	TXDOT HOUSTON DISTRICT	13
10859	IH 10 W	2011
0271-07-228	IH 610 (W)	\$400,000
	1.0 MI W OF SH 6 (HOV LANE) CONGESTION PRICING FEASIBILITY STUDY	
HARRIS	TXDOT HOUSTON DISTRICT	0.04
11235	IH 10 W	2012
0271-07-276	SMITH ST EXIT AT BUFFALO BAYOU N BANK	\$1,135,161
	REHABILITATE BRIDGE AND APPROACHES	
HARRIS	TXDOT HOUSTON DISTRICT	0.001
11236	IH 10 W	2012
0271-07-277	AT IH 610 (CONN E)	\$1,573,039
	REHABILITATE BRIDGE & APPROACHES	
HARRIS	TXDOT HOUSTON DISTRICT	0.001
11280	IH 10 W	2009
0271-07-281	HOUSTON AVENUE AT WHITE OAK BAYOU	\$8,004,000
	REPLACE BRIDGE AND APPROACHES	

COUNTY MPO ID CSJ NUMBER	SPONSOR STREET FROM LIMIT	LENGTH FISCAL YEAR LATEST COST
C3J NOWIDER	TO LIMIT PROJECT DESCRIPTION	LATEST COST
HARRIS	TXDOT HOUSTON DISTRICT	0.242
13874	IH 10 W	2011
0271-07-293	AT HOGAN/CROCKETT & IH 45	\$10,700,000
	REHABILITATE BRIDGE	
HARRIS	TXDOT HOUSTON DISTRICT	0.43
14204	IH 10 W	2010
0271-07-297	0.43 MI W OF BARKER CYPRESS BARKER CYPRESS	\$170,000
	ENVIRONMENTAL DOCUMENT (CE) FOR CONSTRUCTING ACCELERATION/ DECELERATION LANES BY PERMIT	
HARRIS	DOWNTOWN MANAGEMENT DISTRICT	1.6
11700	IH 45 N	2015
	IH 10 INTERCHANGE	\$97,700,693
	PIERCE @ BRAZOS	
	ENGINEERING AND ROW OF NEW ALIGNMENT PLUS REDESIGN OF CONNECTIONS TO MAJOR ARTERIALS	
HARRIS	TXDOT HOUSTON DISTRICT	2.154
12725	IH 45 N	2016
0110-05-901	FM 2920	\$4,830,000
	FM 1960	
	RECONFIGURE TO CREATE 2 MANAGED LANES	
HARRIS	TXDOT HOUSTON DISTRICT	2.591
12724	IH 45 N	2015
0110-05-902	HARRIS/MONTGOMERY C/L	\$4,280,000
	FM 2920	
	RECONFIGURE TO CREATE 2 MANAGED LANES	
HARRIS	TXDOT HOUSTON DISTRICT	5
12800	IH 45 N	2016
0110-05-903	FM 1960	\$147,000,000
	N OF BW 8	
	RECONSTRUCT WITH TWO MANAGED/HOV LANES W/BRIDGES	
HARRIS	TXDOT HOUSTON DISTRICT	0.001
11267	IH 45 N	2016
0110-06-125	IH 45 SB FR AT HALLS BAYOU	\$782,599
	REHABILITATE BRIDGE AND APPROACHES	
HARRIS	TXDOT HOUSTON DISTRICT	0.001
11268	IH 45 N	2015
0110-06-126	IH 45 NB FR AT HALLS BAYOU	\$751,111
	REHABILITATE BRIDGE AND APPROACHES	
HARRIS	TXDOT HOUSTON DISTRICT	3.802
7415	IH 45 N	2016
0110-06-132	S OF GULF BANK N OF BW 8	\$151,000,000
	RECONSTRUCT MAIN LANES, FRONTAGE LANES AND CONSTRUCT 4 ADDITIONAL MANAGED LANES WITH AUXILIARY LANES	

	000000	. =
COUNTY MPO ID	SPONSOR STREET	LENGTH FISCAL YEAR
CSJ NUMBER	FROM LIMIT	LATEST COST
	TO LIMIT	
	PROJECT DESCRIPTION	
HARRIS	TXDOT HOUSTON DISTRICT	5.4
7429	IH 45 N	2013
0500-03-446	S OF GULF BANK RD	\$348,400,000
	HB&T RR	
	RECONSTRUCT MAIN LANES, FRONTAGE LANES AND AUXILIARY LANES; CONSTRUCT 4 ADDITIONAL MANAGED LANES	
HARRIS	TXDOT HOUSTON DISTRICT	2.45
7432	IH 45 N	2013
0500-03-560	NORTH ST	\$416,000,000
	HB&T RR	
	RECONSTRUCT INTERCHANGE AT IH 610 AND CONSTRUCT ADDITIONAL 4 MANAGED LANES	
HARRIS	TXDOT HOUSTON DISTRICT	4.5
7431	IH 45 N	2013
0500-03-561	NORTH ST	\$212,518,000
	US 59	
	RECONSTRUCT MAIN LANES WITH AUXILIARY LANES AND FRONTAGE ROADS AND CONSTRUCT 4 ADDITIONAL MANAGED LANES	
HARRIS	TXDOT HOUSTON DISTRICT	1.401
14709	IH 45 S	2017
0500-03-042	0.4808 MI S OF ELDORADO BLVD	\$56,336,000
	S OF MEDICAL CENTER BLVD	
	WIDEN AND RECONSTRUCT TO 10 MAIN LANES, TWO 3-LANE FRONTAGE ROADS AND 1 HOV REVERSIBLE LANE	
HARRIS	TXDOT HOUSTON DISTRICT	1.947
14708	IH 45 S	2017
0500-03-043	0.9884 MI S OF FM 2351	\$45,538,390
	0.4808 MI S OF OF ELDORADO BLVD	
	WIDEN AND RECONSTRUCT TO 10 MAIN LANES, TWO 3-LANE FRONTAGE ROADS AND 1 HOV REVERSIBLE LANE	
HARRIS	TXDOT HOUSTON DISTRICT	2.39
6042	IH 45 S	2016
0500-03-107	0.210 MI S OF NASA 1 BYPASS	\$25,300,000
	GALVESTON C/L	
	WIDEN TO 12 MAIN LANES, TWO 2-LANE FRONTAGE ROADS AND ONE HOV LANE	
HARRIS	TXDOT HOUSTON DISTRICT	0.001
11230	IH 45 S	2011
0500-03-529	IH 45 NB COLLECTOR AT BUFF BYU, ALLEN PK	\$7,500,000
	REHABILITATE BRIDGE AND APPROACHES	
HARRIS	TXDOT HOUSTON DISTRICT	0.001
11221	IH 45 S	2011
0500-03-531	AT JEFFERSON ST EXIT	\$1,588,254
	REHABILITATE BRIDGE AND APPROACHES	
HARRIS	TXDOT HOUSTON DISTRICT	0.001
11222	IH 45 S	2015
0500-03-532	IH 45 NB AT HOUSTON AVE EXIT	\$1,321,706
	REHABILITATE BRIDGE AND APPROACHES	

COUNTY MPO ID CSJ NUMBER	SPONSOR STREET FROM LIMIT TO LIMIT	LENGTH FISCAL YEAR LATEST COST
	PROJECT DESCRIPTION	
HARRIS	TXDOT HOUSTON DISTRICT	0.001
11257	IH 45 S	2010
0500-03-533	IH 45 SB FR RAMP AT ELGIN ST	\$1,486,564
	REHABILITATE BRIDGE AND APPROACHES	
HARRIS	TXDOT HOUSTON DISTRICT	0.001
11258	IH 45 S	2011
0500-03-534	IH 45 SB FR AT CALHOUN RD	\$9,700,000
	REHABILITATE BRIDGE AND APPROACHES	
HARRIS	TXDOT HOUSTON DISTRICT	0.001
11285	IH 45 S	2013
0500-03-537	AT BRAY'S BAYOU (STR # 86)	\$4,089,759
	(SOUTHBOUND FRTG RD)	
	REHABILITATE BRIDGE & APPROACHES	
HARRIS	TXDOT HOUSTON DISTRICT	2
10534	IH 45 S	2012
0500-03-543	IH 610 SOUTH LOOP	\$1,000,000
	PE/EA TO CONSTRUCT 2 DCS (IH 45 SB-WB AND IH 610 EB-NB)	
HARRIS	TXDOT HOUSTON DISTRICT	12.1
14205	IH 45 S	2012
0500-03-554	N OF BW 8	\$1,000,000
	US 59 N OF SCOTT ST	
	SCHEMATIC DEVELOPMENT, TRAFFIC STUDIES AND ENVIRONMENTAL DOCUMENT FOR WIDEN FROM 8 TO 12 LANES WITH AUXILIARY LANES	
HARRIS	TXDOT HOUSTON DISTRICT	0.001
455	IH 45 S	2016
0500-03-905	AT FM 1959	\$2,740,000
	CONSTRUCT DIAMOND INTERCHANGE AND ELIMINATE EXISTING CLOVER-LEAF INTERCHANGE	
HARRIS	TXDOT HOUSTON DISTRICT	1.421
11375	IH 610	2012
0271-14-218	W OF MANGUM/18TH ST ON HEMPSTEAD	\$136,199,445
	S OF OLD KATY RD ON IH 610	
	CONSTRUCT INTERCHANGE WITH MANAGED LANES AND DCS WITH TWO 2-LANE FRONTAGE ROADS	
HARRIS	TXDOT HOUSTON DISTRICT	2.992
14492	IH 610	2008
0271-14-220	ELLA	\$1,314
	IH 45	
	UTILITY ADJUSTMENTS	
HARRIS	TXDOT HOUSTON DISTRICT	0.587
14631	IH 610	2013
0271-14-900	N OF OLD KATY RD	\$25,600,000
	IH 10 CENTER MEDIAN E OF IH 610	
	IH 610 CONSTRUCT 2 DIRECT CONNECTORS WITH ENTRANCE AND EXIT RAMPS TO TRANSIT CENTER	

COUNTY MPO ID CSJ NUMBER	SPONSOR STREET FROM LIMIT TO LIMIT PROJECT DESCRIPTION	LENGTH FISCAL YEAR LATEST COST
HARRIS	TXDOT HOUSTON DISTRICT	0.001
11266	IH 610	2013
0271-15-079	IH 610 SB TO IH 10 EB AT 610/10 CONNECT	\$8,800,000
	REHABILITATE BRIDGE AND APPROACHES	
HARRIS	TXDOT HOUSTON DISTRICT	1.3
14544	IH 610	2016
0271-16-111	0.582 MI E OF SH 35	\$104,600,000
	0.718 MI W OF SH 35	
	CONSTRUCT INTERCHANGE WITH SH 35	
HARRIS	TXDOT HOUSTON DISTRICT	0.001
11271	IH 610	2010
0271-16-123	AT BRAYS BAYOU	\$1,066,357
	REHABILITATE BRIDGE & APPROACHES	
HARRIS	TXDOT HOUSTON DISTRICT	0.001
11272	IH 610	2010
0271-16-124	AT BRAYS BAYOU	\$1,066,357
	REHABILITATE BRIDGE & APPROACHES	
HARRIS	TXDOT HOUSTON DISTRICT	0.001
11225	IH 610	2010
0271-17-145	IH 610 (SB)	\$24,800,000
	AT US 59	
	REPLACE BRIDGE & APPROACHES	
HARRIS	TXDOT HOUSTON DISTRICT	0.001
11226	IH 610	2010
0271-17-146	IH 610 (NB)	\$24,800,000
	AT US 59 (STR #104)	
	REHABILITATE BRIDGE & APPROACHES	
HARRIS	TXDOT HOUSTON DISTRICT	0.001
11260	IH 610	2010
0271-17-147	IH 610 NB (CONN "B")	\$2,825,726
	US 59 WB	
	REHABILITATE BRIDGE AND APPROACHES	
HARRIS	TXDOT HOUSTON DISTRICT	2.64
11572	IH 610/US 290	2013
0271-14-213	W 34TH ST ON US 290	\$277,497,216
	N AND S OF US 290 ON IH 610	
	RECONSTRUCT US 290/IH 610 INTERCHANGE	
HARRIS	HARRIS COUNTY	0.25
105	IMPERIAL VALLEY DR	2014
	AIRTEX DR	\$850,000
	REMINGTON HEIGHTS DR	
	CONSTRUCT 4-LANE UNDIVIDED	

COUNTY MPO ID CSJ NUMBER	SPONSOR STREET FROM LIMIT TO LIMIT PROJECT DESCRIPTION	LENGTH FISCAL YEAR LATEST COST
HARRIS 11047	CITY OF PASADENA  JASMINE DR  SAN AUGUSTINE  PASADENA BLVD	0.49 2014 \$1,644,941
	DESIGN AND WIDEN TO 4-LANE UNDIVIDED WITH DRAINAGE, INTERSECTION REALIGNMENT AND SIGNALS AT RED BLUFF RD/ORREL	
HARRIS 10796	CITY OF BAYTOWN JOHN MARTIN RD JOHN MARTIN RD BUSH RD JOHN MARTIN REALIGNMENT	0.39 2012 \$2,650,000
HARRIS 13645	CITY OF BAYTOWN  JOHN MARTIN RD  CEDAR BAYOU-LYNCHBURG RD  IH 10  WIDEN TO 4 LANES WITH CONTINUOUS LEFT TURN LANE AND REALIGN TO INTERSECT WITH BUSH ROAD	1.5 2012 \$11,000,000
HARRIS 14696 0912-70-040	HARRIS COUNTY KATY HOCKLEY RD NW OF BECKER RD S OF JACK RD ASPHALT OVERLAY	2 2010 \$767,660
HARRIS 11872	CITY OF HOUSTON KINGWOOD DR WILLOW TERRACE MILLS BRANCH IMPROVEMENT OF STREETS IN THE KINGWOOD NEIGHBORHOOD INCLUDING: WIDENING KINGWOOD DR TO 6-LANES FROM WILLOW TERRACE TO MILLS BRANCH	0.6 2016 \$1,398,658
HARRIS 11825	CITY OF HOUSTON KIRBY DR BRAYS BAYOU IH 610 ENGINEERING AND CONSTRUCTION OF BOULEVARD SECTION WITH CONCRETE ROADWAYS WITH CURB, UTILITIES	1.25 2016 \$18,310,284
HARRIS 11614	HARRIS COUNTY KUYKENDAHL RD AUGUSTA PINES DR WILLOW CREEK WIDEN 2-LANES TO 4-LANES (SEGMENT B)	2.5 2010 \$5,200,000
HARRIS 11615	HARRIS COUNTY KUYKENDAHL RD SPRING CREEK (COUNTY LINE) AUGUSTA PINES DR WIDEN 2-LANES TO 4-LANES (SEGMENT C)	2.5 2010 \$8,100,000
HARRIS 111	HARRIS COUNTY LITTLE YORK RD W US 290 HOUSTON CITY LIMITS WIDEN TO 6-LANE DIVIDED	2.99 2012 \$6,160,000

COUNTY MPO ID CSJ NUMBER	SPONSOR STREET FROM LIMIT	LENGTH FISCAL YEAR LATEST COST
	TO LIMIT PROJECT DESCRIPTION	
HARRIS	TXDOT HOUSTON DISTRICT	0.582
114	LP 494	2011
0177-15-003	N OF SORTERS-MCCLELLAN RD	\$2,500,000
	MONTGOMERY C/L	
	RECONSTRUCT AND WIDEN TO 4-LANE DIVIDED URBAN SECTION (RAISED MEDIAN)	
HARRIS	TXDOT HOUSTON DISTRICT	0.1
9616	MARKET ST	2009
0912-71-078	AT HUNTING BAYOU	\$598,000
	REPLACE BRIDGE (EAST BOUND)	
HARRIS	TXDOT HOUSTON DISTRICT	0.001
11327	MARKET ST	2009
0912-71-079	AT HUNTING BAYOU	\$598,000
	REPLACE BRIDGE AND APPROACHES (WEST BOUND)	
HARRIS	CITY OF HOUSTON	0.5
116	MARKET ST	2010
0912-72-182	N WAYSIDE DR	\$6,000,000
	MCCARTY RD	
	RECONSTRUCT AND WIDEN TO 4-LANES, CURB AND GUTTER SIDEWALKS AND LIGHTING	
HARRIS	CITY OF HOUSTON	0.6
115	MARTIN LUTHER KING BLVD	2014
	ALMEDA-GENOA FUQUA	\$8,560,817
	WIDEN TO 4-LANE UNDIVIDED	
HARRIS	HARRIS COUNTY	1.048
9187	MEMORIAL DR	2012
	DUCHESNE	\$3,399,194
	VOSS	
	RECONSTRUCT 2-LANE RDWY	
HARRIS	TXDOT HOUSTON DISTRICT	0.1
9931	MICHIGAN-CANNIFF	2015
0912-71-626	AT HCFCD DITCH	\$339,000
	REPLACE BRIDGE	
HARRIS	TXDOT HOUSTON DISTRICT	1
6064	NASA RD 1 BYPASS	2019
0981-01-096	IH 45	\$8,600,000
	FM 528 CONSTRUCT 4-LANE DIVIDED ROADWAY ON NEW LOCATION	
HARRIS	CITY OF BAYTOWN	0.001
14582	NORTH MAIN/WALLISVILLE RD	2010
<del>-</del>	I-10 (N. Main); Garth (Wallisville)L	\$12,000,000
	FM 1942 (N. Main); N. Main (Wallisville)	. ,,
	WIDEN AND RECONSTRUCT ROADWAY	

COUNTY MPO ID CSJ NUMBER	SPONSOR STREET FROM LIMIT	LENGTH FISCAL YEAR LATEST COST
	TO LIMIT PROJECT DESCRIPTION	
HARRIS	CITY OF HOUSTON	0.9
13633	NORTH PARK DR	2012
	WEST LAKE HOUSTON PKWY	\$1,250,000
	MAPLE PARK WAY	
	WIDEN FROM 2 TO 4 LANE Divided in sections	
HARRIS	CITY OF HOUSTON	2.6
329	OATES RD	2013
	N CITY LIMIT	\$23,234,628
	WALLISVILLE RD	
	CONSTRUCT 4-LANE UNDIVIDED (IN SECTIONS)	
HARRIS	TXDOT HOUSTON DISTRICT	1.19
125	OLD SPANISH TRAIL	2013
	M L KING BLVD	\$3,868,266
	WAYSIDE DR	
	WIDEN TO 6-LANES	
HARRIS	CITY OF PASADENA	0.74
11048	PANSY ST	2015
	PINE ST	\$4,089,995
	SPENCER HWY	
	DESIGN AND WIDEN TO 4-LANE UNDIVIDED WITH DRAINAGE AND SIGNALS AT SPENCER AND LEFT TURN LANES AT PINE	
HARRIS	CITY OF HOUSTON	3.08
129	PARKER RD	2015
	US 59 N	\$6,961,174
	HOMESTEAD	
	WIDEN TO 4-LANE DIVIDED	
HARRIS	CITY OF PASADENA	0.9
11129	PASADENA BLVD	2016
	SOUTHMORE	\$5,955,616
	STRAWBERRY DESIGN, ACQUIRE ROW, RECONSTRUCT & WIDEN TO 4-LANE & DRAINAGE	
LIADDIC		4
HARRIS 14703	CITY OF PASADENA	1 2010
0912-70-042	PASADENA BLVD HARRIS AVE	\$2,912,400
0312-70-042	SH 255	ΨΖ,912,400
	MILL AND OVERLAY	
HARRIS	CITY OF HOUSTON	1.71
5025	PATTERSON RD	2013
0020	SH 6	\$6,273,349
	ELDRIDGE PKWY N	, , , , , , ,
	WIDEN TO 4-LANE DIVIDED	
HARRIS	CITY OF PASADENA	0.74
11051	PINE ST	2012
	BW 8	\$1,978,000
	RANDOLPH ST	
	DESIGN & WIDEN TO 4-LANE UNDIVIDED W/ DRAINAGE & SIGNALS AT RED BLUFF & LEFT TURN LANES AT JANA	

COUNTY MPO ID CSJ NUMBER	SPONSOR STREET FROM LIMIT TO LIMIT	LENGTH FISCAL YEAR LATEST COST
	PROJECT DESCRIPTION	
HARRIS	CITY OF PASADENA	0.95
11052	PINE ST	2012
	PRESTON ST	\$2,544,000
	BW 8	
	DESIGN AND WIDEN TO 4-LANE UNDIVIDED WITH DRAINAGE AND SIGNALS AT PANSY	
HARRIS	CITY OF PINEY POINT VILLAGE	0.001
9133	PINEY POINT RD	2016
	OVER SOLDIER'S CREEK	\$793,867
	HEDWIG BRIDGE - RECONSTRUCT 2-LANE BRIDGE	
HARRIS	CITY OF PASADENA	0.81
11050	RANDOLPH ST	2012
	RED BLUFF RD	\$22,125,000
	SPENCER HWY	
	DESIGN AND CONSTRUCT EXTENSION OF 4-LANE DIVIDED INCL DRAINAGE, INTERSECTION REDESIGN AND SIGNALS AT PINE & RED BLUFF RD	
HARRIS	CITY OF HOUSTON	1.62
5027	RANKIN RD	2013
	LEE RD	\$9,778,764
	US 59	
	WIDEN TO 4-LANE DIVIDED	
HARRIS	CITY OF PASADENA	1.12
11057	RED BLUFF RD	2015
	SPENCER HWY	\$3,636,908
	CENTER ST	
	DESIGN, ACQUIRE ROW AND WIDEN TO 6-LANE DIVIDED ROADWAY INCL SIGNALS AT CENTER AND FAIRMONT	
HARRIS	CITY OF PASADENA	1
11058	RED BLUFF RD	2012
	SH 225	\$3,146,000
	BEARLE ST	
	DESIGN, ACQUIRE ROW AND WIDEN TO 6-LANE DIVIDED ROADWAY INCL DRAINAGE AND SIGNALS AT SH 225, BEARLE AND THOMAS	
HARRIS	CITY OF PASADENA	1.97
11059	RED BLUFF RD	2015
	BW 8	\$7,875,897
	SPENCER HWY	
	DESIGN, ACQUIRE ROW AND WIDEN TO 6-LANE DIVIDED ROADWAY INCL DRAINAGE AND SIGNALS AT RANDOLPH (JANA), KINGSDALE AND SPENCER HWY	
HARRIS	CITY OF PASADENA	1.1
11060	RED BLUFF RD	2012
	BEARLE ST	\$2,793,000
	SOUTH ST	
	DESIGN, ACQUIRE ROW AND WIDEN TO 6-LANE DIVIDED ROADWAY INCL DRAINAGE AND SIGNALS AT BURKE/GRAND, HARRIS/NORTH, PRESTON AND SOUTH	
HARRIS	CITY OF PASADENA	1.02
11061	RED BLUFF RD	2012
	SOUTH ST	\$3,164,650
	BW 8	
	DESIGN, ACQUIRE ROW AND WIDEN TO 6-LANE DIVIDED ROADWAY INCL DRAINAGE AND SIGNALS AT SAN AUGUSTINE/ORREL AND BW 8	

COUNTY MPO ID CSJ NUMBER	SPONSOR STREET FROM LIMIT TO LIMIT	LENGTH FISCAL YEAR LATEST COST
	PROJECT DESCRIPTION	
HARRIS	CITY OF HOUSTON	0.7
134	RICHMOND AVE	2015
	W OF ROGERDALE	\$1,526,573
	WILCREST	
	WIDEN TO 6-LANES	
HARRIS	UPTOWN HOUSTON DISTRICT	0.45
10999	RICHMOND AVE	2012
	IH 610	\$7,512,939
	SAGE	
	RECONSTRUCT 8-LANE DIVIDED ROADWAY WITH UTILITY IMPROVEMENTS	
HARRIS	UPTOWN HOUSTON DISTRICT	0.59
11000	RICHMOND AVE	2012
	SAGE	\$7,000,000
	CHIMNEY ROCK	
	WIDEN FROM 6 TO 8 LANES	
HARRIS	UPTOWN HOUSTON DISTRICT	0.86
11003	SAGE RD	2013
	SAN FELIPE	\$2,567,672
	WOODWAY	
	RECONSTRUCT ROADWAY ELIMINATING OPEN DITCH, ADDING CURB & GUTTER, SIDEWALKS AND TURNING LANES	
HARRIS	UPTOWN HOUSTON DISTRICT	1.16
11004	SAGE RD	2013
	WESTPARK	\$8,000,000
	600' N OF WESTHEIMER	
	WIDEN FROM 4 TO 6-LANES IN SECTIONS, INCLUDING ROW ACQUISITION	
HARRIS	HARRIS COUNTY	1.33
11053	SCARBOROUGH	2015
	LAWNDALE	\$740,000
	SOUTHMORE W	
	DESIGN, ACQUIRE ROW AND CONSTRUCT 4-LANE UNDIVIDED ROADWAY INCL DRAINAGE & LEFT TURN LANES AT SOUTHMORE	
HARRIS	CITY OF PASADENA	0.49
11054	SCARBOROUGH LN	2015
	SOUTHMORE	\$1,259,117
	ALLENDALE	
	DESIGN, ACQUIRE ROW AND CONSTRUCT 4-LANE UNDIVIDED ROADWAY INCL DRAINAGE WITH SIGNALS & LEFT TURN LANES AT ALLENDALE	
HARRIS	PORT OF HOUSTON AUTHORITY	0.53
7521	SH 146	2016
	SH 146 SB	\$11,517,000
	SOUTHERN ACCESS RD	
	CONSTRUCT DIRECT CONNECTOR FROM SB LANES OF SH 146	
HARRIS	TXDOT HOUSTON DISTRICT	1
13103	SH 146	2015
0389-05-097	UPRR DOT 758 824W	\$125,902
	@ SH 146	
	INSTALL NEW RR CONCRETE PANELS	

COUNTY MPO ID	SPONSOR STREET	LENGTH FISCAL YEAR
CSJ NUMBER	FROM LIMIT	LATEST COST
	TO LIMIT PROJECT DESCRIPTION	
HARRIS	TXDOT HOUSTON DISTRICT	1
13104	SH 146	2015
0389-05-098	UP RR DOT 755 671K	\$56,040
	@ SH 146 INSTALL RR CONCRETE PANELS	
HARRIS	TXDOT HOUSTON DISTRICT	1.02
14632	SH 146	2016
0389-05-116	NASA RD 1	\$73,475,000
	GALVESTON/HARRIS CL	
	WIDEN TO 6-LANE ARTERIAL WITH 4-LANE EXPRESS LANES	
HARRIS	TXDOT HOUSTON DISTRICT	0.57
14549	SH 146	2012
0389-05-904	AT WHARTON WEEMS BLVD	\$12,000,000
	CONSTRUCT GRADE SEPARATION (PHASE 2)	
HARRIS	CITY OF BAYTOWN	0.87
536	SH 146	2012
0389-13-039	W ELVINTA	\$21,900,000
	FERRY RD	
	CONSTRUCT 6 MAINLANES AND GRADE SEPARATION (G.S. @ BS 146 E, MAINLANES & APPROACHES)	
HARRIS	TXDOT HOUSTON DISTRICT	0.95
10276	SH 146	2010
0389-13-047	SP RR	\$200,000
	CHAMBERS C/L	
	PE FOR REHAB STRATEGY	
HARRIS	TXDOT HOUSTON DISTRICT	1.179
339	SH 249	2013
0720-03-074	BROWN RD	\$20,000,000
	MONTGOMERY C/L CONSTRUCT TWO 3-LANE FRONTAGE ROADS	
HARRIS	TXDOT HOUSTON DISTRICT	2.016
307	SH 249	2010
0720-03-102	BROWN RD	\$54,900,000
	WILLOW CREEK	
	CONSTRUCT 6-LANE TOLLWAY WITH BRIDGES AT WILLOW CREEK, HOLDERRIETH RD, TOMBALL PKWY AND ALICE RD WITH TSM	
HARRIS	TXDOT HOUSTON DISTRICT	3.8
216	SH 249	2010
0720-03-103	WILLOW CREEK	\$56,000,000
	1.5 MI N OF SPRING CYPRESS RD	
	CONSTRUCT 6-LANE TOLLWAY AND TSM (PHASE 2) WITH GRADE SEPARATIONS AT WESBOURNE, BOUDREAUX & SH 99	
HARRIS	HCTRA	1
13804	SH 249	2009
0720-03-120	AT BW 8	\$9,700,000

COUNTY MPO ID CSJ NUMBER	SPONSOR STREET FROM LIMIT TO LIMIT PROJECT DESCRIPTION	LENGTH FISCAL YEAR LATEST COST
HARRIS	TXDOT HOUSTON DISTRICT	1.179
913	SH 249	2013
0720-03-123	MONTGOMERY C/L	\$34,500,000
	BROWN RD RECONSTRUCT 6-LANE TOLLWAY WITH WITH GRADE SEPARATIONS AT BROWN, BAKER AND ZION ROADS	
HARRIS	TXDOT HOUSTON DISTRICT	5.7
10941	SH 288	2006
0598-01-066	BW 8	\$200,000
	IH 610	
	PE FOR REHABILITATION STRATEGY	
HARRIS	TXDOT HOUSTON DISTRICT	0.001
11293	SH 288	2014
0598-01-076	SB FR AT BRAYS BAYOU	\$4,200,000
	REHABILITATE BRIDGE AND APPROACHES	
HARRIS	TXDOT HOUSTON DISTRICT	0.001
11294	SH 288	2014
0598-01-077	NB FR AT BRAYS BAYOU	\$3,900,000
	REHABILITATE BRIDGE AND APPROACHES	
HARRIS	TXDOT HOUSTON DISTRICT	6
13856	SH 288	2012
0598-01-900	IH 610	\$527,489,523
	BW 8 CONSTRUCT 4 INTERIM TOLL LANES	
HARRIS	TXDOT HOUSTON DISTRICT	4
10568	SH 288	2012
0598-01-901	US 59	\$329,681,065
	IH 610	
	CONSTRUCT 4 TOLL LANES WITH INTERIM IH 610 INTERCHANGE	
HARRIS	TXDOT HOUSTON DISTRICT	2
14255	SH 288	2012
0598-01-904	AT BW 8	\$97,000,000
	CONSTRUCT TOLL LANES WITH BW 8 INTERCHANGE	
HARRIS	TXDOT HOUSTON DISTRICT	3.3
310	SH 35	2019
0178-09-016	BELLFORT	\$110,000,000
	N OF ALMEDA-GENOA CONSTRUCT 6-LANE TOLLWAY WITH TWO 2-LANE FRONTAGE ROADS	
HARRIS	TXDOT HOUSTON DISTRICT	2.2
202	SH 35	2013
0178-09-018	IH 45	\$55,000,000
	GRIGGS RD 8-LANE TOLLWAY ON NEW LOCATION AND TRAFFIC MANAGEMENT SYSTEM (MOST	
	FEASIBLE TOLL ALTERNATIVE)	

COUNTY MPO ID CSJ NUMBER	SPONSOR STREET FROM LIMIT TO LIMIT PROJECT DESCRIPTION	LENGTH FISCAL YEAR LATEST COST
HARRIS	TXDOT HOUSTON DISTRICT	0.4
210	SH 35	2013
0178-09-019	0.27 MI N OF WAYSIDE	\$27,000,000
	0.13 MI S OF WAYSIDE	
	CONSTRUCT 8-LANE TOLLWAY ON NEW LOCATION WITH GRADE SEPARATION	
HARRIS	TXDOT HOUSTON DISTRICT	0.64
209	SH 35	2016
0178-09-020	0.13 MI S OF S WAYSIDE	\$25,700,000
	BELLFORT	
	8-LANE TOLLWAY ON NEW LOCATION & TRAFFIC MANAGEMENT SYSTEM	
HARRIS	TXDOT HOUSTON DISTRICT	1
471	SH 35	2016
0178-09-023	AT BW 8 I/C	\$200,000,000
	CONSTRUCT INTERCHANGE ON NEW LOCATION (TOLL)	
HARRIS	TXDOT HOUSTON DISTRICT	1.5
309	SH 35	2016
0178-09-024	N OF ALMEDA-GENOA	\$51,000,000
	HARRIS C/L	
	CONSTRUCT 6-LANE TOLLWAY WITH TWO 2-LANE FRONTAGE ROADS ON NEW LOCATION	
HARRIS	TXDOT HOUSTON DISTRICT	0.947
1653	SH 35	2018
0178-09-028	N OF GRIGGS	\$70,000,000
	0.270 MI N OF WAYSIDE DR	
	CONSTRUCT 8-LANE TOLLWAY ON NEW LOCATION	
HARRIS	TXDOT HOUSTON DISTRICT	0.001
7851	SH 6	2012
	AT CLAY RD	\$1,838,720
	CONSTRUCT ADDITIONAL TURN LANES IN EACH DIRECTION AT THE INTERSECTION	
HARRIS	TXDOT HOUSTON DISTRICT	18
13604	SH 6	2012
0912-00-342	SH 35	\$18,000,000
	IH 45 S	
	IMPLEMENTATION OF ACCESS MANAGEMENT (PHASE I)	
HARRIS	TXDOT HOUSTON DISTRICT	0.72
14252	SH 6	2017
1685-05-098	S OF HEMPSTEAD TOLL ROAD	\$3,600,000
	US 290	
	RECONSTRUCT US 290/SH 6 INTERCHANGE	
HARRIS	TXDOT HOUSTON DISTRICT	0.826
10441	SH 99	2011
3187-01-005	BS 146-E	\$16,100,000
	CHAMBERS C/L	
	SEG I-2: WIDEN TO 4-LANE TOLLWAY WITH TWO 2-LANE FRONTAGE ROADS AND INTERCHANGES	

COUNTY MPO ID CSJ NUMBER	SPONSOR STREET FROM LIMIT TO LIMIT PROJECT DESCRIPTION	LENGTH FISCAL YEAR LATEST COST
HARRIS	TXDOT HOUSTON DISTRICT	3.02
14264	SH 99	2014
3187-01-009	BS 146 W	\$58,578,189
	SH 146	
	CONSTRUCT 4-LANE TOLL WAY WITH TWO 2-LANE FRONTAGE ROADS AND INTERCHANGES (SEG I-2)	
HARRIS	TXDOT HOUSTON DISTRICT	0.25
10591	SH 99	2011
3510-05-017	AT IH 10	\$76,000,000
	CONSTRUCT 4 DIRECT CONNECTORS	
HARRIS	TXDOT HOUSTON DISTRICT	1.51
314	SH 99	2011
3510-06-001	IH 45 N	\$45,700,000
	MONTGOMERY C/L @ W END SPRING CRK BRDG	
	CONSTRUCT 4-LANE TOLLWAY WITH NON-CONTINUOUS TWO 2-LANE FRONTAGE ROADS AND INTERCHANGES	
HARRIS	TXDOT HOUSTON DISTRICT	0.7
14242	SH 99	2012
3510-06-007	AT SH 249	\$76,000,000
	CONSTRUCT 4 DIRECT CONNECTORS (TOLL) (SEGMENT F-1)	
HARRIS	TXDOT HOUSTON DISTRICT	1.99
315	SH 99	2015
3510-08-001	MONTGOMERY C/L	\$21,200,000
	LIBERTY C/L CONSTRUCT 4-LANE TOLLWAY WITH TWO NON-CONTINUOUS 2-LANE FRONTAGE ROADS	
	AND INTERCHANGES SEG. H	
HARRIS	CITY OF PINEY POINT VILLAGE	0.534
13653	SMITHDALE	2012
	NORTH PINEY POINT RD	\$2,250,000
	HEDWIG RD	
	SMITHDALE - CONSTRUCT 6' WIDE SIDEWALKS ON BOTH SIDES OF THE STREET TO IMPROVE PEDESTRIAN MOBILITY IN CITY; MEMORIAL DRIVE ELEM. SCHOOL IN ON SMITHDALE. IN ORDER TO INSTALL SIDEWALKS THE CITY MUST REMOVE THE EXISTING ASPHALT ROAD AND CONSTRUCT A CONCRETE	
HARRIS	PORT OF HOUSTON AUTHORITY	2.501
7524	SOUTHERN ACCESS RD	2018
	OLD SH 146	\$5,716,418
	BAYPORT CRUISE TERMINAL	
	WIDEN TO 4-LANE DIVIDED WITH RAISED MEDIAN	
HARRIS	PORT OF HOUSTON AUTHORITY	2.21
7522	SOUTHERN ACCESS RD	2014
	OLD SH 146	\$12,251,000
	TODVILLE RD CONNECTION	
	CONSTRUCT 2-LANE W/ RAISED MEDIAN	
HARRIS	PORT OF HOUSTON AUTHORITY	0.5
10454	SOUTHERN ACCESS RD	2016
	WB SOUTHERN ACCESS RD	\$10,870,000
	NB SH 146	
	CONSTRUCT DIRECT CONNECTOR WB SOUTHERN ACCESS RD 146 TO NB SH 146	

COUNTY MPO ID CSJ NUMBER	SPONSOR STREET FROM LIMIT	LENGTH FISCAL YEAR LATEST COST
	TO LIMIT PROJECT DESCRIPTION	
HARRIS	PORT OF HOUSTON AUTHORITY	0.33
10532	SPENCER HWY	2016
	AT MAINLINE DOUBLE-RAILTRACK	\$10,776,000
	CONSTRUCT GRADE SEPARATION OVER MAINLINE DOUBLE-RAIL TRACK	
HARRIS	HARRIS COUNTY	1
6022	SPRING CYPRESS RD	2015
	FAULKEY GULLEY	\$10,000,000
	SH 249	
	WIDEN TO 4-LANE UNDIVIDED ASPHALT W/ DITCHES AND W/ CENTER LEFT TURN LANE	
HARRIS	HARRIS COUNTY	2
8042	SPRING CYPRESS RD	2016
	TELGE RD	\$9,000,000
	FAULKEY GULLEY	
	WIDEN TO 5-LANE UNDIVIDED ASPHALT W/ DITCHES	
HARRIS	CITY OF PASADENA	0.64
11032	STRAWBERRY RD	2016
0912-72-926	PASADENA BLVD	\$7,814,748
	HARRIS	
	DESIGN, ACQUIRE ROW & CONSTRUCT 4-LANE UNDIVIDED ROADWAY & DRAINAGE, INCLUDING LEFT TURN LANES & SIGNALS AT PASADENA BLVD	
HARRIS	TXDOT HOUSTON DISTRICT	1.86
144	T C JESTER BLVD W	2010
8139-12-003	W OF GULF BANK	\$10,534,943
	VICTORY DR	
	CONSTRUCT 4-LN DIVIDED (RAISED MEDIAN) URBAN STREET FACILITY ON NEW LOCATION (PASS)	
HARRIS	CITY OF HOUSTON	1.25
5007	TANNER RD	2011
0912-71-695	TRIWAY LN	\$10,000,000
	HEMPSTEAD	
	WIDEN TO 4-LANE DIVIDED	
HARRIS	CITY OF PASADENA	1.67
11046	TOWN SQUARE	2012
	HOUSTON -W HOUSTON-MIAMI	\$2,820,000
	SOUTHMORE-STRAWBERRY	
	CONTRUCT 4-LANE DIVIDED "TOWN SQUARE"	
HARRIS	TXDOT HOUSTON DISTRICT	0.1
1668	TURNEY RD	2008
0912-71-406	AT HALLS BAYOU	\$416,000
	REPLACE BRIDGE	
HARRIS	HARRIS COUNTY	2.41
147	UNDERWOOD RD	2013
	FAIRMONT PKWY	\$5,611,162
	RED BLUFF	
	DESIGN, ACQUIRE ROW AND CONSTRUCT 6-LANE ROADWAY, INCLUDING DRAINAGE AND SIGNALS AT UNDERWOOD	

COUNTY MPO ID CSJ NUMBER	SPONSOR STREET FROM LIMIT	LENGTH FISCAL YEAR LATEST COST
	TO LIMIT PROJECT DESCRIPTION	
HARRIS	TXDOT HOUSTON DISTRICT	2.576
11576	US 290	2019
0050-08-086	W OF ELDRIDGE PKWY W OF FM 529	\$54,800,000
	WIDEN TO 10 MAIN LANES WITH AUXILIARY LANES & TWO 2-LANE FRONTAGE ROADS & GRADE SEPARATION	
HARRIS	TXDOT HOUSTON DISTRICT	4.886
14195	US 290	2015
0050-08-903	FM 529	\$2,322,852
	HUFFMEISTER RD	
	TRAFFIC SYSTEM MANAGEMENT IMPROVEMENTS	
HARRIS	TXDOT HOUSTON DISTRICT	3.561
11574	US 290	2016
0050-09-070	E OF W LITTLE YORK	\$61,330,000
	W OF FAIRBANKS N HOUSTON RECONSTRUCT AND WIDEN TO 10 MAIN LANES WITH AUXILIARY LANES, TWO 2-LANE FRONTAGE ROADS & GRADE SEPARATION & BRIDGE REPLACEMENT (SEGMENT 5)	
HARRIS	TXDOT HOUSTON DISTRICT	1.894
14750	US 290	2015
0050-09-080	W OF FM 529	\$53,500,000
	E OF W LITTLE YORK CONSTRUCT 10 MAIN LANES WITH AUXILIARY LANES & TWO 2-LANE FRONTAGE ROADS & GRADE SEPARATIONS (SEGMENT 6 OUTBOUND ONLY)	
HARRIS	TXDOT HOUSTON DISTRICT	0.59
14196	US 290	2015
0050-09-909	DACOMA	\$2,322,848
	IH 610 TRAFFIC SYSTEM MANAGEMENT IMPROVEMENTS	
HARRIS	TXDOT HOUSTON DISTRICT	3.2
14197 0050-09-910	US 290 PINEMONT	2015 \$2,322,851
0030-09-910	DACOMA	Ψ2,322,031
	TRAFFIC SYSTEM MANAGEMENT IMPROVEMENTS	
HARRIS	TXDOT HOUSTON DISTRICT	4.71
14198	US 290	2015
0050-09-911	BW 8	\$2,322,851
	PINEMONT	
	TRAFFIC SYSTEM MANAGEMENT IMPROVEMENTS	
HARRIS	TXDOT HOUSTON DISTRICT	0.8
14199	US 290	2015
0050-09-912	FM 529	\$2,322,848
	BW 8	
==:-	TRAFFIC SYSTEM MANAGEMENT IMPROVEMENTS	
HARRIS	TXDOT HOUSTON DISTRICT	0.73
9833 0177-07-096	US 59 N AT WILL CLAYTON PKWY	2013 \$60,000,000
0111-01-090	AT WILL GLATTON FRANT	φου,υυυ,υυυ
	CONSTRUCT 4 DIRECT CONNECTORS (EB-SB, NB-WB, EB-NB, SB-WB)	

COUNTY	SPONSOR	LENGTH
MPO ID CSJ NUMBER	STREET FROM LIMIT	FISCAL YEAR LATEST COST
C33 NOWBER	TO LIMIT	LATEST COST
	PROJECT DESCRIPTION	
HARRIS	TXDOT HOUSTON DISTRICT	0.001
11227	US 59 N	2013
0177-11-142	US 59 SB FR AT HALLS BAYOU	\$967,176
	REHABILITATE BRIDGE AND APPROACHES	
HARRIS	TXDOT HOUSTON DISTRICT	0.001
11218	US 59 S	2015
0027-13-186	SB FRONTAGE RD AT KEEGAN'S BAYOU	\$845,000
	REHABILITATE BRIDGE AND APPROACHES	
HARRIS	TXDOT HOUSTON DISTRICT	1
7428	US 59 S	2012
0027-13-200	IH 45	\$367,800,000
	SH 288 WIDEN TO 8 AND 10 MAIN LANES WITH MANAGED LANES AND US 59/IH 45 INTERCHANGE	
HARRIS	TXDOT HOUSTON DISTRICT	0.707
155	US 59 S	2013
0027-13-201	SH 288	\$132,000,000
	SP 527	
	RECONSTRUCT TO 6 MAINLANES WITH AUXILIARY LANES AND 4 MANAGED LANES	
HARRIS	TXDOT HOUSTON DISTRICT	0.469
7451	US 59 S	2016
0027-13-XXX	AT SH 288	\$99,138
	IMPROVEMENTS TO INTERCHANGE AT SH 288 WITH MANAGED LANES	
HARRIS	TXDOT HOUSTON DISTRICT	2.5
13802	US 59 S	2018
0177-11-900	IH 45 S	\$89,000,000
	IH 10 E	
	WIDEN FROM 10 TO 12 LANES	
HARRIS	TXDOT HOUSTON DISTRICT	0.001
14119	US 90	2009
0028-02-083	AT OATES ROAD AND MERCURY DRIVE	\$8,300,000
	ACCESS ROADS, EXIT RAMPS, U-TURNS AND DRAINAGE/DETENTION	
HARRIS	CITY OF HOUSTON	0.8
9256	VOSS RD	2016
	IH 10 W	\$250,431
	WESTVIEW POINT REPAIR & ASPHALT OVERLAY 2-LANE OPEN DITCH ASPHALT RDWY	
HARRIS	HARRIS COUNTY	1.25
14705	WAR MEMORIAL DR	2010
0912-70-043	CLAY RD	\$990,459
		, ,
	ELDRIDGE PKWY	

HARRIS L 11013 V II F	TO LIMIT PROJECT DESCRIPTION  UPTOWN HOUSTON DISTRICT WESTHEIMER IH 610 POST OAK BLVD WIDEN FROM 8 TO 9 LANES  UPTOWN HOUSTON DISTRICT	0.2 2012 \$1,600,000
11013 V II F V	WESTHEIMER IH 610 POST OAK BLVD WIDEN FROM 8 TO 9 LANES	2012
II F V	IH 610 POST OAK BLVD WIDEN FROM 8 TO 9 LANES	
F V	POST OAK BLVD WIDEN FROM 8 TO 9 LANES	\$1,600,000
V	WIDEN FROM 8 TO 9 LANES	
HARRIS L	UPTOWN HOUSTON DISTRICT	
		0.99
11012 V	WESTHEIMER RD	2014
F	POST OAK BLVD	\$4,958,000
(	CHIMNEY ROCK	
F	RECONSTRUCT ROADWAY	
HARRIS (	CITY OF LA PORTE	0.3
7604 V	WHARTON WEEMS BLVD	2012
F	POWELL RD	\$6,180,000
5	SH 146	
	CONSTRUCT NEW 4-LANE DIVIDED ARTERIAL CONCRETE CURB & GUTTER & UNDERGROUND STORM SEWER	
HARRIS (	CITY OF HOUSTON	0.5
7546 V	WHEELER ST	2012
5	SH 35	\$17,274,707
(	OLD SPANISH TRAIL	
	ROW ACQ, ENGR & CONSTRUCT OF BRIDGES OVER BRAYS BAYOU W/ TWO 24' CONCRETE ROADWAYS W/ CURBS, SIDEWALKS & UNDERGROUND UTILITIES	
HARRIS (	CITY OF HOUSTON	4.74
165 V	WILCREST DR	2015
Ņ	MEMORIAL DR	\$7,950,393
E	BELLAIRE BLVD	
V	WIDEN TO 6-LANES	
MONTGOMERY (	CITY OF CONROE	1.45
174	1ST ST	2012
Ç	SH 105	\$4,282,985
F	FOSTER DR	
V	WIDEN TO 4-LANE UNDIVIDED	
MONTGOMERY (	CITY OF CONROE	0.85
356	7TH ST	2012
F	FOSTER DR	\$3,090,000
Ş	S LOOP 336	
(	CONSTRUCT NEW 4-LANE UNDIVIDED	
MONTGOMERY (	CITY OF CONROE	2.5
474	CRIGHTON RD	2012
0912-37-192 I	IH 45	\$23,879,298
F	FM 1314	
V	WIDEN TO 4-LANES WITH CURBS AND GUTTER	
MONTGOMERY T	TXDOT HOUSTON DISTRICT	0.001
	DACUS JOHNSON RD	2012
	AT LAKE CREEK	\$302,000
r	REPLACE BRIDGE AND APPROACHES (NBI# 12170AA0150001)	

COUNTY MPO ID CSJ NUMBER	SPONSOR STREET FROM LIMIT TO LIMIT PROJECT DESCRIPTION	LENGTH FISCAL YEAR LATEST COST
MONTGOMERY	CITY OF ANGLETON	0.915
11600	E MILLER/WALKER RD	2012
	VALDERAS	\$3,000,000
	WALKER & ALONG WALKER FROM MILLER TO LIVE OAK RD	
	RECONSTRUCT TO 3-LANE URBAN SECTION	
MONTGOMERY	TXDOT HOUSTON DISTRICT	7.63
949	FM 1097	2019
1259-01-900	BENTWATER DR	\$97,600,000
	IH 45	
	RECONSTRUCT PAVEMENT TO WIDEN TO 4-LANES WITH BRIDGE AT LAKE CONROE	
MONTGOMERY	TXDOT HOUSTON DISTRICT	8.07
923	FM 1485	2013
	FM 3083	\$27,242,602
	US 59	
	WIDEN TO 4-LANE DIVIDED	
MONTGOMERY	TXDOT HOUSTON DISTRICT	0.423
10140	FM 1485	2013
1062-03-900	E OF CONROE AT TIBR RR	\$4,900,000
	CONSTRUCT RAILROAD-HIGHWAY GRADE SEPARATION (DOT# 024 365A)	
MONTGOMERY	TXDOT HOUSTON DISTRICT	0.423
10245	FM 1488	2009
0523-09-016	IN MAGNOLIA AT BNSF RR	\$10,000,000
	CONSTRUCT RAILROAD-HIGHWAY GRADE SEPARATION	
MONTGOMERY	TXDOT HOUSTON DISTRICT	1.04
13718	FM 1488	2009
0523-10-034	W OF FM 149	\$36,500,000
	E OF FM 149	
	CONSTRUCT RAILROAD GRADE SEPARATION OVER FM 149 AND BNSF RR AT MOSTYN (DOT# 597 112Y)	
MONTGOMERY	TXDOT HOUSTON DISTRICT	4.746
502	FM 1774	2010
1400-04-011	0.348 MI S OF FM 1488	\$42,802,200
	FM 149	
	WIDEN TO 4-LANE DIVIDED RURAL	
MONTGOMERY	TXDOT HOUSTON DISTRICT	3.47
10159	FM 1774	2009
1400-04-021	WALLER C/L	\$46,391,474
	0.348 MI S OF FM 1488	
	WIDEN TO 4-LANE DIVIDED RURAL WITH RAILROAD GRADE SEPARATION	
MONTGOMERY	TXDOT HOUSTON DISTRICT	2.2
503	FM 2854	2013
2744-01-011	LP 336	\$10,037,087
	IH 45	, ,,,,-0.

COUNTY MPO ID CSJ NUMBER	SPONSOR STREET FROM LIMIT TO LIMIT PROJECT DESCRIPTION	LENGTH FISCAL YEAR LATEST COST
MONTGOMERY 906 3050-02-901	TXDOT HOUSTON DISTRICT FM 2978 FM 1488 CONROE HUFFSMITH WIDEN FROM 2 TO 4-LANES	6.501 2015 \$54,100,000
MONTGOMERY 10160 3158-01-016	TXDOT HOUSTON DISTRICT FM 3083 SH 105 IH 45 WIDEN TO 4-LANE DIVIDED RURAL ROADWAY (PHASE 2)	2.1 2013 \$15,100,000
MONTGOMERY 14178 3158-01-031	TXDOT HOUSTON DISTRICT FM 3083 AT UPRR  CONSTRUCT GRADE SEPARATION (DOT# 448 431H)	0.5 2011 \$13,500,000
MONTGOMERY 7551 3158-01-032	TXDOT HOUSTON DISTRICT FM 3083 IH 45 N LP 336 NE WIDEN TO 4-LANE DIVIDED RURAL	3.8 2013 \$19,500,000
MONTGOMERY 381	CITY OF CONROE GLADSTELL RD SGT. ED HOLCOMBE BLVD W OF GRAND LAKE CREEK WIDEN ROADWAY TO 4-LANES CONCRETE CURB AND GUTTER WITH STORM SEWER FROM 2-LANE ASPHALT OPEN DITCH	0.84 2012 \$4,500,000
MONTGOMERY 14701 0912-37-215	MONTGOMERY COUNTY GROGANS MILL RD RESEARCH FOREST DR WOODLANDS PKWY REPLACE PAVEMENT AND SHOULDER	1.75 2010 \$6,481,755
MONTGOMERY 14702 0912-37-216	MONTGOMERY COUNTY GROGANS MILL RD WOODLANDS PKWY SAWDUST RD REPLACE PAVEMENT AND SHOULDER	2010 \$9,804,760
MONTGOMERY 14700 0912-37-214	MONTGOMERY COUNTY HARDIN STORE RD SH 249 FM 2978 FULL DEPTH REHABILITATION	4.25 2010 \$850,319
MONTGOMERY 14628 0110-04-184	METRO IH 45 N FM 1488 LOOP 336 S HOV LANE PAVEMENT MARKINGS	0.001 2012 \$1,656,050

COLINTY	CONCOR	LENCTH
COUNTY MPO ID	SPONSOR STREET	LENGTH FISCAL YEAR
CSJ NUMBER	FROM LIMIT	LATEST COST
	TO LIMIT PROJECT DESCRIPTION	
MONTGOMERY	TXDOT HOUSTON DISTRICT	5.628
12599	IH 45 N	2016
0110-04-900	SH 242	\$9,720,000
	HARRIS/MONTGOMERY CL	
	RECONFIGURE TO CREATE 2 MANAGED LANES	
MONTGOMERY	TXDOT HOUSTON DISTRICT	4.35
1013	IH 45 N	2013
0675-08-071	N OF CREIGHTON RD	\$2,610,000
	LP 336 N	
	INSTALL COMPUTERIZED TRANSPORTATION MANAGEMENT SYSTEM	
MONTGOMERY	TXDOT HOUSTON DISTRICT	3.63
14614	IH 45 N	2011
0675-08-903	WALKER C/L	\$65,142,500
	N OF CALVARY RD	
	WIDEN TO 6 MAINLANES & CONSTRUCT INTERSECTION AT SHEPARD HILLS ROAD	
MONTGOMERY	MONTGOMERY COUNTY	4.44
7055	KUYKENDAHL RD	2012
	FM 1488	\$11,890,000
	WOODLANDS PKWY	
	PH 2: WIDEN 2 TO 4-LANE DIVIDED (IN SECTIONS)	
MONTGOMERY	MONTGOMERY COUNTY	0.672
7054	KUYKENDAHL RD	2010
0912-37-140	FM 1488 TO N VILLA OAKS	\$3,129,900
	AND ALDEN BRIDGE TO CROWN RIDGE	
	PHASE 1: CONSTRUCT 2-LANE ROADWAY (MISSING SEGMENTS)	
MONTGOMERY	TXDOT HOUSTON DISTRICT	0.001
13983	LEXINGTON DR	2012
0912-37-912	AT CARTERS SLOUGH	\$303,033
	REPLACE BRIDGE AND APPROACHES (NBI# 12170AA1352055)	
MONTGOMERY	TXDOT HOUSTON DISTRICT	3.197
187	LP 336	2016
0338-11-028	0.06 MI E OF IH 45	\$30,700,000
	FM 3083	
	RECONSTRUCT PAVEMENT 4 LANES TO 6-LANES DIVIDED	
MONTGOMERY	TXDOT HOUSTON DISTRICT	0.925
188	LP 494	2011
0177-14-010	N OF KINGWOOD DR	\$14,200,000
	HARRIS C/L	
	RECONSTRUCT AND WIDEN TO 4-LANE DIVIDED URBAN SECTION (FLUSH MEDIAN)	
MONTGOMERY	MONTGOMERY COUNTY	2.38
2925	RESEARCH FOREST DR	2012
	GOSLING RD	\$4,608,000
	IH 45	
	WIDEN TO 6-LANE DIVIDED	

COUNTY MPO ID CSJ NUMBER	SPONSOR STREET FROM LIMIT TO LIMIT PROJECT DESCRIPTION	LENGTH FISCAL YEAR LATEST COST
MONTGOMERY 11702	TXDOT HOUSTON DISTRICT SH 105 SH 105 EB IH 45 SB CONSTRUCT ELECTRONICALLY TOLLED DIRECT CONNECTOR FROM EB SH 105 TO SB IH 45	0.001 2016 \$37,148,691
MONTGOMERY 504 0338-04-060	TXDOT HOUSTON DISTRICT SH 105 FM 1314 LP 336 E WIDEN TO 4-LANE DIVIDED RURAL	2.08 2019 \$21,400,000
MONTGOMERY 10125 0338-04-065	TXDOT HOUSTON DISTRICT SH 105 LP 336 E FM 1484 E WIDEN TO 4-LANE DIVIDED RURAL	4.6 2019 \$50,600,000
MONTGOMERY 10124 0338-04-066	TXDOT HOUSTON DISTRICT SH 105 FM 1484 SAN JACINTO C/L WIDEN TO 4-LANE DIVIDED RURAL	6.098 2019 \$52,200,000
MONTGOMERY 7705 0338-06-011	TXDOT HOUSTON DISTRICT SH 105 MONTGOMERY C/L MONTGOMERY C/L WIDEN TO 4-LANE DIVIDED RURAL	0.899 2019 \$10,000,000
MONTGOMERY 7706 0338-07-019	TXDOT HOUSTON DISTRICT SH 105 SAN JACINTO C/L LIBERTY C/L RECONSTRUCT PAVEMENT TO 4-LANE DIVIDED RURAL	3.489 2019 \$29,600,000
MONTGOMERY 14232 3538-01-032	TXDOT HOUSTON DISTRICT SH 242 IH 45 US 59 PE TO WIDEN FROM 2 TO 4 LANES	13 2012 \$200,000
MONTGOMERY 967 3538-01-034	TXDOT HOUSTON DISTRICT SH 242 FM 1488 IH 45 N WIDEN FROM 4 TO 6-LANES	4.5 2017 \$13,500,000
MONTGOMERY 968 3538-01-035	TXDOT HOUSTON DISTRICT SH 242 NEEDHAM DR FM 1314 WIDEN FROM 2 TO 4-LANES	3.8 2017 \$48,100,000

COUNTY MPO ID CSJ NUMBER	SPONSOR STREET FROM LIMIT TO LIMIT PROJECT DESCRIPTION	LENGTH FISCAL YEAR LATEST COST
MONTGOMERY	TXDOT HOUSTON DISTRICT	2.41
14524	SH 249	2013
0720-02-072	MONTGOMERY COUNTY LINE FM 1774 IN TODD MISSION CONSTRUCT 4-LANE TOLLWAY (REDESIGNATE NL TO GRIMES COUNTY)	\$46,100,000
MONTGOMERY	TXDOT HOUSTON DISTRICT	12.18
11570	SH 249	2013
0720-02-073	GRIMES COUNTY LINE	\$200,000,000
	FM 1774/FM 149 IN PINEHURST	,,,
	CONSTRUCT 4-LANE TOLLWAY IN SECTIONS	
MONTGOMERY	TXDOT HOUSTON DISTRICT	3.6
914	SH 249	2013
0720-02-074	FM 1774/FM 149 IN PINEHURST	\$82,800,000
	SPRING CREEK/HARRIS C/L	
	CONSTRUCT 6-LANE TOLLWAY WITH GRADE SEPARATIONS AT STAGECOACH RD AND WOODLANDS PARKWAY	
MONTGOMERY	TXDOT HOUSTON DISTRICT	1
507	SH 75	2014
0110-04-129	GLADSTELL ST	\$3,510,932
	IH 45 UNDERPASS	
	WIDEN 2 LANE TO 4-LANE DIVIDED IN SECTIONS	
MONTGOMERY	TXDOT HOUSTON DISTRICT	12.225
218	SH 99	2011
3510-07-001	HARRIS C/L AT W END SPRING CREEK BR US 59	\$237,800,000
	SEG G-2: CONSTRUCT 4-LANE TOLLWAY WITH NON-CONTINUOUS TWO 2-LANE FRONTAGE ROADS AND INTERCHANGES	
MONTGOMERY	TXDOT HOUSTON DISTRICT	6.85
367	SH 99	2013
3510-07-003	US 59 N	\$111,400,000
	HARRIS C/L SEG H: CONSTRUCT 4-LANE TOLLWAY WITH NON-CONTINUOUS TWO 2-LANE FRONTAGE ROADS AND INTERCHANGES	
MONTGOMERY	TXDOT HOUSTON DISTRICT	0.7
14244	SH 99	2014
3510-07-005	AT US 59 N	\$57,000,000
	CONSTRUCT 3 DIRECT CONNECTORS (TOLL) (SEGMENT G)	
MONTGOMERY	MONTGOMERY COUNTY	5.82
191	SORTERS RD	2012
	FM 1314	\$13,920,000
	US 59	
MONTOOMERY	WIDEN TO 4-LANE UNDIVIDED	4.007
MONTGOMERY	TXDOT HOUSTON DISTRICT	1.327
10161 0177-05-093	US 59 N N OF FM 2090	2010 \$4,077,000
0111-00-090	S OF EAST RIVER	Ψ <del>-</del> 7,077,000
	CONSTRUCT NEW 2-LANE FRONTAGE ROAD	

COUNTY MPO ID CSJ NUMBER	SPONSOR STREET FROM LIMIT	LENGTH FISCAL YEAR LATEST COST
	TO LIMIT PROJECT DESCRIPTION	
MONTGOMERY	MONTGOMERY COUNTY	
14704	WALDEN RD	2010
0912-37-217	DEL LAGO BLVD	\$1,288,591
	SH 105	
	REPLACE PAVEMENT AND SHOULDER	
MONTGOMERY	CITY OF CONROE	1.333
7556	WILSON RD	2012
	SH 105	\$4,852,577
	SH 75	
	WIDEN TO 4-LANE	
MONTGOMERY	MONTGOMERY COUNTY	1.94
193	WOODLAND HILLS DR	2012
	FORD RD	\$1,690,000
	NORTH PARK	
	CONSTRUCT NEW 2-LANE UNDIVIDED	
MULTIPLE	TXDOT HOUSTON DISTRICT	40
7386	FM 1093	2012
0912-71-752	ALONG FM 1093 CORRIDOR	\$339,904
	CONDUCT TRAFFIC CIRCULATION STUDY (ALL ON-SYSTEM LOCATIONS)	
MULTIPLE	CITY OF FRIENDSWOOD	1.09
383	FRIENDSWOOD LINK RD	2015
	FM 518	\$4,634,252
	BLACKHAWK BLVD	
	WIDEN TO 4-LANE DIVIDED ROADWAY WITH RAISED MEDIAN	
MULTIPLE	TXDOT HOUSTON DISTRICT	14.5
10905	SH 249	2013
0912-00-144	FM 149 IN PINEHURST	\$600,000
	FM 1774 AT TODD MISSION IN GRIMES	
	MULTIMODAL TRANSPORTATION CORRIDOR FEASIBILITY STUDY	
MULTIPLE	TXDOT HOUSTON DISTRICT	36
14212	SH 99	2016
0912-00-311	US 59 N	\$8,000,000
	IH 10 E	
	FEASIBILITY STUDY, ENVIRONMENTAL STUDIES, PRELIMINARY ENGINEERING, TRAFFIC & REVENUE STUDY & ROW MAPPING (SEGMENTS H AND I-1)	
WALLER	TXDOT HOUSTON DISTRICT	0.001
11321	CLEMONS SWITCH RD	2013
0912-56-901	AT BESSIES CREEK	\$392,000
	REPLACE BRIDGE	
WALLER	TXDOT HOUSTON DISTRICT	1.53
11066	FM 1488	2013
	OLD US 290	\$4,925,607
	NEW US 290	
	WIDEN FROM 2-LANE TO 4-LANE DIVIDED RURAL RDWY	

June 30, 2010


## HOUSTON-GALVESTON MPO 2011-2014 TRANSPORTATION IMPROVEMENT PROGRAM PROJECTS UNDERGOING ENVIRONMENTAL ASSESSMENT TXDOT DISTRICT: HOUSTON

COUNTY MPO ID CSJ NUMBER	SPONSOR STREET FROM LIMIT	LENGTH FISCAL YEAR LATEST COST
	TO LIMIT PROJECT DESCRIPTION	
WALLER	TXDOT HOUSTON DISTRICT	0.001
10832	FM 1488	2015
0523-04-900	AT GIBONEY SCHOOL	\$1,162,767
	CONSTRUCT LEFT TURN LANE WITH FLASHING SIGNALS	
WALLER	TXDOT HOUSTON DISTRICT	1.647
7407	FM 1774	2009
1400-03-006	GRIMES C/L	\$13,454,833
	MONTGOMERY C/ L	
	WIDEN TO 4-LANE DIVIDED RURAL	
WALLER	TXDOT HOUSTON DISTRICT	0.472
10950	FM 359	2012
0543-01-054	IH 10	\$2,623,327
	US 90	
	WIDEN TO 4-LANES DIVIDED URBAN ROADWAY WITH CTWLTL	
WALLER	TXDOT HOUSTON DISTRICT	0.8
6073	FM 359	2013
0543-01-055	0.5 MI N OF IH 10	\$3,300,000
	0.3 MI S OF IH 10	
	WIDEN INTERSECTION AND RECONSTRUCT TO 4-LANES	
WALLER	TXDOT HOUSTON DISTRICT	0.71
11951	FM 359	2015
0543-01-900	FM 1488	\$4,160,000
	US 290	
	CONSTRUCT FM 359 EXTENSION	
WALLER	TXDOT HOUSTON DISTRICT	0.001
11322	HEISE RD	2012
0912-56-905	AT ROCKY CREEK	\$411,000
	REPLACE BRIDGE AND APPROACHES (NBI# 12237AA0265002)	
WALLER	TXDOT HOUSTON DISTRICT	5.775
6056	IH 10 W	2014
0271-04-070	FM 359	\$111,500,000
	WALLER-FORT BEND C/L	
	WIDEN TO 6-MAIN LANES WITH 4 MANAGED LANES AND RECONSTRUCT INTERCHANGE AT WOODS, IGLOO AND PEDERSON ROADS	
WALLER	TXDOT HOUSTON DISTRICT	5.319
916	IH 10 W	2015
0271-04-071	FM 359	\$38,221,041
	BRAZOS RIVER	
	WIDEN TO 4 MAIN LANES WITH 4 MANAGED LANES, RECONSTRUCT FRONTAGE ROADS FROM FM 1489 TO FM 359	
WALLER	TXDOT HOUSTON DISTRICT	0.001
11324	LANEVIEW RD	2010
0912-56-907	AT CLEAR CREEK	\$315,000
	REPLACE BRIDGE AND APPROACHES	

Houston-Galveston Area Council

COUNTY MPO ID CSJ NUMBER	SPONSOR STREET FROM LIMIT TO LIMIT PROJECT DESCRIPTION	LENGTH FISCAL YEAR LATEST COST
WALLER	WALLER COUNTY	2.1
241	WOODS RD	2014
	MORTON RD	\$9,525,600
	US 90	
	CONSTRUCT NEW 2-LANE UNDIVIDED RDWY	

COUNTY MPO ID CSJ NUMBER	SPONSOR STREET FROM LIMIT TO LIMIT PROJECT DESCRIPTION	LENGTH FISCAL YEAR LATEST COST
AUSTIN	TXDOT HOUSTON DISTRICT	7.16
14203	IH 10 W	2013
0271-03-046	SH 36 IN SEALY	\$250,000,000
	BRAZOS RIVER	
	**INFORMATION ONLY** PROJECT CONSISTENT WITH WALLER CO. PROJECTS IN PLAN (MPOIDS 916 and 6056). WIDEN TO 4 MAIN LANES, WITH 4 MANAGED LANES, CONSTRUCT CONTINUOUS TWO 2-LANE FRONTAGE ROADS (AUSTIN CO.)	



# **Appendix E Resolutions**

Resolutions APPENDIX E **E-2** 

This page left blank intentionally.

Resolutions APPENDIX E E-3



CERTIFYING THAT THE 2035 REGIONAL TRANSPORTATION PLAN AND THE 2008-2011 TRANSPORTATION IMPROVEMENT PROGRAM ARE IN CONFORMITY WITH THE CLEAN AIR ACT OF 1990, AS AMENDED, AND THE SAFE, ACCOUNTABLE, FLEXIBLE AND EFFICIENT TRANSPORTATION EQUITY ACT – A LEGACY FOR USERS OF 2005.

WHEREAS, it has become necessary to certify that the 2035 Regional Transportation Plan and the 2008-2011 Transportation Improvement Program were found to be in conformity for VOC and NOx motor vehicle emissions budgets contained in *Revisions to the State Implementation Plan for the Control of Ozone Air Pollution, Houston/Galveston/Brazoria Ozone Nonattainment Area*; and

WHEREAS, the 2035 Regional Transportation Plan (RTP) and the 2008-2011 Transportation Improvement Program (TIP) have met the requirements set forth in the Conformity State Implementation Plan issued jointly by the U.S. Department of Transportation and the Environmental Protection Agency (EPA); and

WHEREAS, vehicle emissions estimates resulting from the implementation of the transportation facility and service improvements recommended in the 2035 Regional Transportation Plan and the 2008-2011 Transportation Improvement Program provide for expeditious implementation of transportation control measures in its applicable implementation plan; and

WHEREAS, the 2035 Regional Transportation Plan and the 2008-2011 Transportation Improvement Program contribute to annual emissions reductions consistent with Sections 182 (b)(1) and 187 (a)(7) of the Clean Air Act, as amended; and

WHEREAS, implementation of the transportation facilities and services recommended in the 2035 Regional Transportation Plan Update and the 2008-2011 Transportation Improvement Program would result in lower total vehicle emissions than the 1990 base year emissions and the motor vehicles emissions budget (MVEB); and

NOW THEREFORE, be it resolved by the Transportation Policy Council for the Houston-Galveston Transportation Management Area that the 2035 Regional Transportation Plan and the 2008-2011 Transportation Improvement Program are in conformity with the 1990 U.S. Clean Air Act as amended, and the Safe Accountable Flexible and Efficient Transportation Equity Act – A Legacy for Users of 2005.

PASSED AND APPROVED this 28<sup>th</sup> day of August 2009 at a regularly scheduled meeting of the Transportation Policy Council for the Houston-Galveston Transportation Management Area.

APPROVED:

James Patterson, Chairman Transportation Policy Council ATTEST:

Tom Reid, Secretary

Transportation Policy Council

Resolutions APPENDIX E **E-5** 



APPROVING THE 2011-2014 TRANSPORTATION IMPROVEMENT PROGRAM FOR THE HOUSTON-GALVESTON TRANSPORTATION MANAGEMENT AREA:

WHEREAS, the Safe, Accountable, Flexible, Efficient Transportation Equity Act – A Legacy For Users (SAFETEA-LU) was enacted on August 10, 2005 and authorizes the Federal surface transportation programs for highways, highway safety, and transit and was extended through calendar year 2010 at 2009 apportionment levels; and

WHEREAS, Title I (Surface Transportation Program) and Title III (Public Transportation Program) of SAFETEA-LU establish requirements for metropolitan planning organizations for the development of Transportation Improvement Programs (TIPs); and

WHEREAS, the Transportation Policy Council (TPC) as the Policy Board for the Metropolitan Planning Organization (MPO), has adopted procedures for the selection and prioritization of projects, and has considered the planning requirements of SAFETEA-LU, and

WHEREAS, the 2011-2014 Transportation Improvement Program was developed in cooperation with state and local governments, local transit operators and grant recipients authorized under various titles of the SAFETEA-LU; and

WHEREAS, opportunity for public comment has been provided per the policies established by the *Public Participation Plan* adopted by the Transportation Policy Council in July 2007; and

WHEREAS, the 2011 – 2014 Transportation Improvement Program includes statewide project groupings developed in accordance with the Metropolitan Planning regulations and in cooperation with the Texas Department of Transportation; and

WHEREAS, the 2011-2014 Transportation Improvement Program includes a financial summary that demonstrates its compliance with federal regulations regarding financial constraint; and

WHEREAS, the 2035 Regional Transportation Plan, the long-range transportation plan for the Houston-Galveston Transportation Management Area, was adopted in October, 2007 by the Transportation Policy Council; and

WHEREAS, the 2011-2014 Transportation Improvement Program was developed from, and is consistent with the 2035 Regional Transportation Plan and its air quality conformity determination as approved in November 2007.

NOW, THEREFORE, BE IT RESOLVED BY THE TRANSPORTATION POLICY COUNCIL FOR THE HOUSTON-GALVESTON TRANSPORTATION MANAGEMENT AREA, THAT THE 2011-2014 TRANSPORTATION IMPROVEMENT PROGRAM IS HEREBY APPROVED FOR SUBMITTAL TO THE TEXAS DEPARTMENT OF TRANSPORTATION FOR INCLUSION IN THE STATEWIDE TRANSPORTATION IMPROVEMENT PROGRAM.

PASSED AND APPROVED this 25th day of June 2010, at a regularly called meeting of the Transportation Policy Council.

APPROVED:


James Patterson, Chairman Transportation Policy Council

ATTEST:

Tom Reid, Secretary

Transportation Policy Council

# Appendix F Acronyms



Appendix F F-3

3-C	Continuing, Comprehensive, & Coordinated - 3-C planning process required by TxDOT
AADT	Annual Average Daily Traffic
	American Association of State Highway and Transportation Officials
AASHTO	American Community Survey
ACS	Americans with Disabilities Act
ADA	Average Daily Traffic
ADT	Annual Element
AE	
AERCO	Area Emissions Reduction Credit Organization
APO	Average Passenger Occupancy
APTA	American Public Transportation Association
AQC	Air Quality Compliance
AQCRs	Air Quality Control Regions
AQMA	Air Quality Maintenance Area - Areas noted by the EPA that have a potential for, or that presently exceed, the National Ambient Air Quality Standards
ATOM 2	A modified version of the Atomistic ModelDisaggregate Trip Distribution Model of the TTDP
AVL	Authorized Vehicle Lane
AVN	Division of Aviation, TxDOT
AVO	Average Vehicle Occupancy
BMS	Bridge Management System
BNSF	Burlington Northern & Santa Fe Railroad Company
BRINSAP	Bridge Inventory, Inspection, and Appraisal Program
BWC	Best Workplace for Commuters
CAA	Clean Air Act (and its related amendments)
CAGR	Compound Annual Growth Rate
CBD	Central Business District
CDP	Census Designated Places
CEI	Cost Effectiveness Index
CFR	Code of Federal Regulations
CIP	Capital Improvement Program
CMA	Congestion Mitigation Analysis (formerly known as SOV Analysis)
CMAQ	Congestion Mitigation Air Quality Improvement Program
CMS	Congestion Management System
CMSA	Consolidated Metropolitan Statistical Area - The Houston-Galveston-Brazoria CMSA consists of the Houston PMSA (Fort Bend, Harris, Liberty, Montgomery, and Waller Counties), the Galveston-Texas City PMSA (Galveston County), and the Brazoria PMSA (Brazoria County)
CNG	Compressed Natural Gas
СО	Carbon Monoxide
COG	Council of Government
CPTED	Crime Prevention Through Environmental Design
CRIS	Crash Records Information System
CRP	Consolidated Road Program
СТ	Census Tract
CTMS	Computerized Traffic Management System
СТРР	Census Transportation Planning Package
CTR	Center for Transportation Research, University of Texas at Austin
DEIS	Draft Environmental Impact Statement
	•



DEMO	Demonstration grant - funding of an experimental program
	Discrete Emission Reduction Credit
DERC	Dual Independent Map Encoding - A technique of creating a geographic base file (replaced by
DIME	TIGER files)
DOT	Department of Transportation
E+C	Existing Plus Committed
EA	Environmental Assessment
EIS	Environmental Impact Statement
EPA	Environmental Protection Agency
ERC	Emissions Reduction Credit
ERP	Emissions Reduction Plan
ETR	Employer Trip Reduction
FAA	Federal Aviation Administration
FAHPM	Federal Aid Highway Program Manual (replaced by FAPG)
FAI	Federal Aid Interstate
FAP	Federal Aid Primary
FAPG	Federal Aid Policy Guide (Replaces FHPM)
FAS	Federal Aid Secondary System
FAU	Federal Aid Urban System
FBI	Federal Bureau of Investigation
FCFF	Federal Clean Fuel Fleet
FHWA	Federal Highway Administration
FMA	Federal Maritime Administration
FMVCP	Federal Motor Vehicle Control Program
FONSI	Finding of No Significant Impact
FRA	Federal Railroad Administration
FTA	Federal Transit Administration (formerly UMTA)
GCSPR	Gulf Coast State Planning Region
GIS	Geographic Information Systems
GRH	Guaranteed Ride Home
GSU	Geographic Statistical Unit
HAOS	Houston Area Oxidant Study
нв&т	Houston Belt & Terminal Railroad Company
HBW	Home-Based Work
нс	Hydrocarbons
H-GAC	Houston-Galveston Area Council
H-GRTS	Houston-Galveston Regional Transportation Study
НОТ	High Occupany Toll
HOV	High Occupancy Vehicle
HPMS	Highway Performance Monitoring System
HPR	Highway Planning Research
HRT	Heavy Rail Transit
HUD	U.S. Department of Housing and Urban Development
I/M	Inspection/Maintenance Program (of vehicular emission controls)
IH	Interstate Highway
IMS	Intermodal Management System



IPG	Intermodal Planning Group
ISTEA	Intermodal Surface Transportation Efficiency Act of 1991
ITS	Intelligent Transportation System
IVHS	Intelligent Vehicle Highway System
LEV	Low Emission Vehicle
LMRT	Local Match for Rural Transit
LMT	Local Match for Transit
LNG	Liquified Natural Gas
LOM	Level of Mobility
LOS	Level of Service
LRP	Long Range Transportation Plan
LRT	Light Rail Transit
MCS	Major Corridor Study (replaced MIS—Major Investment Study)
MEC	Major Employment Center
MEC	Mobile Emission Reduction Credit
METRO	Metropolitan Transit Authority of Harris County
	Major Investment Study
MIS MOBIL5a	EPA's Mobile Emissions Factor Model (X=5)
	EPA's Mobile Emissions Factor Model (X=6)
MOBIL6	Mobile Source Emissions Reduction Strategy (Methodology for TCM quantification)
MoSERS	Metropolitan Planning Organization
MPO	Metropolitan Transportation Plan (formerly Long Range Transportation Plan)
MTP	Motor Vehicle Emissions Budget
MVEB	National Ambient Air Quality Standards
NAAQS	North American Free Trade Agreement
NAFTA	National Association of Regional Councils
NARC	National Airport System Plan
NASP	National Environmental Policy Act
NEPA	National Highway System
NHS	National Highway Traffic Safety Administration
NHTSA	Nitrogen Oxide
NOX	Notice of Proposed Rule Making
NPRM	Origin and Destination
O&D	Organ and Destination Operation and Maintenance
O&M	Ozone Ozone
03	Overall Program Design - A budgetary document of H-GAC
OPD	Preservation and Maintenance
P&M	Park and Pool
P&P	Park and Ride
P&R	Principal Arterial Street System (TxDOT)
PASS	Project Development Plan now Unified Transportation Program (UTP)
PDP	Project Development Plan now Unitied Transportation Program (UTP)  Preliminary Engineering
PE	Public Information
PI	
PIP	Public Involvement Plan now Public Participation Plan (PPP)
PL	FHWA Planning Funds
PM	Particulate Matter (suspended solids)




77.50	Pavement Management System
PMS	
PMSA	Primary Metropolitan Statistical Area
PMT	Personal Miles Traveled (daily or annually)
PPM	Parts Per Million
PPP	Public Participation Plan
PRT	Personal Rapid Transit
PS&E	Plans, Specifications and Estimates
PTF	Pass-Through Financing Agreement
PTMS	Public Transportation Facilities and Equipment Management System
PTN	Division of Public Transportation, TxDOT
PTRA	Port Terminal Railroad Authority
RAP	Reliever Airport Plan
RAQPC	Regional Air Quality Planning Committee
RASP	Regional Airport System Plan
RCAP	Regional Commute Alternatives Program
RCTSS	Regional Computerized Traffic Signalization System
RFP	Request for Proposal
RFQ	Request for Qualification
RMP	Regional Mobility Plan
ROW	Right-of-Way
RSAS	Regional Strategic Arterial System
RSC	Regional Safety Council
RTNA	Regional Transportation Needs Assessment
RTP	Regional Transportation Plan (formerly Metropolitan Transportation Plan)
SAFETEA-LU	Safe, Accountable, Flexible, and Efficient Transportation Equity Act-A Legacy for Users
SH	State Highway
SIP	State Implementation Plan - Required of TCEQ by the EPA through the CAAs of 1972 and 1977. Plan to meet NAAQS by 2007 (for ozone) through controls on all emission sources
	(includes TCPs)
SMP	Statewide Mobility Porgram (Build-it Section of TxDOT's UTP)
SMS	Safety Managment System
SO2	Sulphur Dioxide
SOV	Single Occupancy Vehicle
SPP	Statewide Preservation Program (Maintain-it Section of TxDOT's UTP)
STEP	Selective Traffic Enforcement Program
STFI	Summary Tape File 1
STIP	Statewide Transportation Improvement Program
STOL	Short Takeoff and Landing Aircraft
STP	Surface Transportation Program
STRAHNET	Strategic Highway Network
TAC	Technical Advisory Committee to the Transportation Policy Council
TACB	Texas Air Control Board (replaced by Texas Natural Resource Conservation Commission)
TAFF	Texas Alternative Fuel Fleet Program
TASP	Texas Airport System Plan
TCAA	Texas Clean Air Act
TCEQ	Texas Commission on Environmental Quality (formerly Texas Natural Resource Conservation




Appendix F F-7

TCMs	Transportation Control Measures
TCP	Transportation Control Plan - As envisioned by the EPA to reduce mobile source emissions
ICP	enough by 1982 or 1987 to meet NAAQS
TDM	Travel Demand Modeling; also Transportation Demand Management
TDP	Transit Development Program
TEA-21	Transportation Equity Act for the 21st Century (Enacted June 9, 1998)
TERP	Texas Emissions Reduction Plan
THTS	Texas Highway Trunk System
TIGER	Topologically Integrated Geographic Encoding and Referencing
TIP	Transportation Improvement Program
TIRZ	Tax Increment Reinvestment Zone
TMAs	Transportation Management Areas
TMOs	Transportation Management Organizations
TMS/H	Traffic Management System for Highways
TNRCC	Texas Natural Resource Conservation Commission
TOPICS	Traffic Operations to Increase Capacity and Safety
TP&P	Division of Transportation Planning and Programming, TxDOT
TPC	Transportation Policy Council for the Houston-Galveston Transportation Management Area
TPD/Y	Tons per day/year
TPIP	Transportation Public Involvement Plan
TRACS	Texas Review and Comment System
TRC	Texas Railroad Commission
TSM	Transportation Systems Management
TTC	Texas Transportation Commission
TTDP	Texas Travel Demand Package
TTI	Texas Transportation Institute - A division of Texas A&M University
TxDOT	Texas Department of Transportation
UA/UZA	Urbanized Area
UPRR	Union Pacific Railroad
UPWP	Unified Planning Work Program
USDOT	United States Department of Transportation
UTP	Unified Transportation Plan made up of SMP and SPP
UTPS	Urban Transportation Planning System - Computer programs for transportation planning
V/C	Volume to Capacity
VHT	Vehicle Hours Traveled
VMEP	Voluntary Mobile Emissions Reduction Program
VMT	Vehicle Miles Traveled (daily or annually)
VOC	Volatile Organic Compound



# **Appendix G Public Comments**



# **Appendix G — Public Comments**

#### Public Involvement Process for 2011–2014 TIP

The public comment period for the Draft 2011-2014 TIP began on May 25, 2010 and concluded on June 24, 2010. Staff gave nine presentations on the Draft TIP at public meetings in Humble, Houston, Tomball, Katy, Rosenberg, Brazoria, and League City (as shown in Table G-1).

In addition to public meetings, e-mail, and notices, the use of the H-GAC website was available with updated information throughout the TIP development process. The website includes a webpage for the development of the 2008-2011 TIP. This section contains the Draft 2008-2011 TIP documents, as well as information on the TIP Subcommittee, development timeline, frequently asked questions and links to contact H-GAC staff or make public comments.

During the public comment period, staff received 33 comments from citizens and organizations. Those comments have been grouped into main topics.

#### Grand Parkway (for)

Staff received three comments supporting the Grand Parkway and proposed corrections to project descriptions from Grand Parkway Association.

**Response:** Staff will review the project descriptions in the Draft 2011-2014 TIP to ensure consistency with proposed scopes of work.

#### **Grand Parkway** (against)

Staff received eight comments opposing the Grand Parkway.

**Response:** The Grand Parkway has been in H-GAC's long-range transportation for more than 20 years. It is a regionally-significant project that is expected to be constructed using local toll authority revenues. At this time additional federal or state participation is unlikely.

#### **Unfunded Roadway Projects**

Staff received comments regarding several roadway projects that are not in the Draft 2011-2014 TIP. These projects include US 290, Hempstead Highway, FM 1960, FM 1463 and Katy Gaston in the Katy area; FM 865 in Pearland and SH 146 in Seabrook/Kemah.

**Response:** Due to projected state and federal funding shortfalls, many roadway projects cannot be funded for implementation at this time. At funding is identified, projects may be added to the TIP at a later date subject to air quality conformity and fiscal constraints.

#### US 290

Staff received one comment concerning the US 290 FEIS noise issues

**Response:** Staff will review the comments. TXDOT has previously received these comments.



#### Schiller Road and SH 6

Staff received a request for a traffic light and left turn lane at the intersection of Schiller Road and State Highway 6.

**Response:** Staff will forward this request to the TXDOT Houston District for consideration.

#### Transit

Staff received two comments supporting mass transportation.

**Response:** The Draft 2011-2014 TIP programs more than \$3 billion in transit projects. The transit projects include construction of the North, East End, Southeast, University and Uptown lines identified in METRO Solutions. In addition, the Draft TIP includes an alternatives analysis for high-capacity transit along the US 90A corridor.

#### <u>Livable Centers and Bicycle/Pedestrian Projects</u>

Staff received one comment supporting Livable Centers and Bicycle/Pedestrian projects.


**Response:** The Draft 2011-2014 TIP includes \$39 million for Livable Centers projects and \$62.5 million for bicycle and pedestrian improvements.

These comments were presented to the Transportation Policy Council at its June 25, 2010 meeting for its consideration prior to adoption of the 2011-2014 TIP. All comments received by H-GAC related to specific transportation projects or services will be forwarded to the appropriate local or state agency for its consideration.



#### TABLE G-1 Public Meetings for the 2011–2014 TIP

	jor ine 2011–2014 TIP
June 8 – 4:00-6:00 p.m.	Lake Houston Chamber of Commerce Transportation Committee 110 W. Main Street Humble, TX 77338
June 9 – 11:45 a.m1:00 p.m.	West Houston Association Transportation Committee 820 Gessner Road 17 <sup>th</sup> Floor, Innovation Center Room 2 Houston, TX 77024
June 10 – 8:00-10:00 a.m.	Tomball Chamber of Commerce Transportation & Mobility Committee Chamber Building Board Room, 2 <sup>nd</sup> Floor 29201 Quinn Road Tomball, TX 77375
June 10 – 11:00 a.m. – Noon	North Houston Association Transportation & Environment Committees Greenspoint Club, Oak Room 16925 Northchase Drive Houston, TX 77060
June 15 – 6:00 – 8:00 p.m.	Katy Chamber of Commerce Transportation & Mobility Committee Merrell Center 301 S. Stadium Lane Katy, TX 77494
June 16 – 8:00 – 9:15 a.m.	Central Fort Bend Chamber Alliance Infrastructure Committee 4120 Avenue H (Hwy 90) Rosenberg, TX 77475
June 16 – 6:00 – 7:00 p.m.	Sweeney and West Columbia Chambers of Commerce Brazoria Civic Center 202 West Smith Street Brazoria, TX 77422
June 17 – 10:00 a.m. – Noon	City of League City Chamber of Commerce Transportation Committee Johnny Alfaro Civic Center 300 West Walker League City, TX 77573
June 17 – 5:30 p.m. – 7:00 p.m.	H-GAC Offices 3555 Timmons Lane 2nd Floor Conference Room A Houston, TX 77027



# Appendix H Air Quality Conformity

This page left blank intentionally.



Air Quality Conformity H-3

### **Executive Summary**

#### Milestones and Background

On September 30, 2008, the Federal Highway Administration certified that the Houston-Galveston area's 2035 Metropolitan Transportation Plan (MTP) Update and the 2008-2011 Transportation Improvement Program (TIP) conformed to the requirements of the State Implementation Plan for the Houston-Galveston ozone nonattainment area. The September 30, 2008 conformity finding was established with the Revisions to the State Implementation Plan for the Control of Ozone Air Pollution, Houston/Galveston/Brazoria Ozone Nonattainment Area (hereafter referred to as the "RFP SIP"). This SIP did not have an Attainment Demonstration for the 1997 8-hour Ozone standard; it had a Reasonable Further Progress portion to which it was conformed using its 2008 Motor Vehicle Emission Budgets (MVEBs). The EPA found these MVEBs adequate on March 21 2008 and approved them on April 22 2009.

This conformity is necessary to fulfill the need to update the *Regional Transportation Plan* (RTP) and the *Transportation Improvement Program* (TIP). Since the last conformity, a few projects already included in the transportation plan have changed in scope and/or timing. In some cases, the projects were originally modeled incorrectly in the travel demand model analysis for the RTP. Some changes were significant enough to warrant a new conformity determination for the RTP and TIP. Following is the list of all projects that were changed on this conformity determination:

- IH 45N HOV lanes from FM 1960 to LP (loop) 336 S change milestone year; advance from 2025 to 2019.
  - FM 1960 to FM 2920 (MPO ID# 12725)
  - FM 2920 to Harris/Montgomery county line (MPO ID# 12724)
  - ➤ Montgomery county line to SH 242 (MPO ID# 12599)
  - SH 242 to LP 336 S Add new project to database (MPO ID# 14109 & 14628)
- BF (Business Farm to Market Road) 1960 from FM 1960 west of Humble to FM 1960 east of Humble rescope from added capacity to access management treatments.
   Modeled under (MPO ID# 53 & 54)
- Allendale Extension: Oaks Rd. and Judy St. remove project from RTP; local sponsor has withdrawn the project (MPO ID# 13611)
- Little York between Airline and Hardy Toll Road change from 6 lanes (in 2025 and 2035) to 4 lanes (in 2019, 2025 and 2035). Cancel MPO ID#14590 (6 lanes) from database Modeled under MPO ID#4098.
- Dulles Ave from SH 6 to US 90A project incorrectly modeled as widening from 4 to 6 lanes; project will reconstruct 4 through lanes and add 2 auxiliary lanes (MPO ID# 11184).

- FM 2234 from FM 521 to SH 288 modeled as widening to 6 lanes (MPO ID# 12758); project is to widen from 2 to 4 lanes.
- SH 105 Cleveland Bypass modeled as widening to 6 lanes; project is to widen to 4 lanes in 2025 (MPO ID# 14633)
- SH 105 in Montgomery County modeled as 6 lanes; project should be 4 lanes; revise limits as Walden Road to Old River Road (0.870 miles) as 6 lanes in 2025 (MPO ID#7704)
- SH 146 modeling has been modified according to project description:
  - From Red Bluff to NASA 1: Widen to 8-lane with GS at major intersections and 4-lane frontage roads (MPO ID# 139)
  - From NASA 1 to Harris/Galveston County line: Widen to 6-lane arterial with 4-lane express lanes (MPO ID# 14632)
  - From Harris/Galveston County line to FM 518: Widen to 6-lane arterial with 4-lane express lanes (MPO ID#13842)
- SH 87 Galveston Ferry Landing to Bolivar Ferry Landing Toll Bridge remove from RTP (MPO ID#12435 (model), MPO ID#13866 (RTP))
- SH 242 @ IH 45 Direct Connectors project delayed due to funding shortfall remove from 2009 network (MPO ID#13513)
- FM 646 from IH 45 to FM 517 Widen from 2 to 4 lanes remove from 2009 network (MPO ID#9708)
- FM 1314 S of Gene Campbell Blvd to 2.6 MI NW of LP 494 Widen to 4 lanes remove from 2009 network (MPO ID#11558)
- FM 1314 1.0 MI S of SH 242 to S of Gene Campbell Blvd Widen to 4 lanes remove from 2009 network (MPO ID#496)
- FM 1484 FM 3083 to FM 2432 Widen to 4 lanes remove from 2009 network (MPO ID#11186)

The new TIP and RTP are scheduled for consideration and approval by the Transportation Policy Council (TPC) in August and by the Federal Highway Administration (FHWA) in September.

### Conformity Requirements

The Clean Air Act Amendments of 1990 (CAAA) require transportation plans, programs, and projects in nonattainment areas, which are funded or approved by the FHWA or the Federal Transit Administration (FTA), to conform to the MVEBs established in the SIP. This ensures that transportation plans, programs, and projects do not produce new air quality violations, worsen existing violations, or delay timely attainment of the National Ambient Air Quality Standards (NAAQS). Conformity analysis requirements include:

Air Quality Conformity H-5

- Use of the latest planning assumptions
- Analysis based on the latest emission estimation model available
- Interagency consultation, as well as a public involvement process, must be conducted during the analysis (found in Sections 7 and 8, respectively)
- Timely implementation of Transportation Control Measures (TCMs)
- An RTP and TIP that are consistent with the MVEBs established in the applicable SIP
- Include all regionally significant projects expected in the nonattainment area in the RTP and TIP

#### Regional Inventory

H-GAC conducts regional emission analyses of transportation plans to ensure that these activities are consistent with the air quality goals identified in the RFP SIP. This conformity analysis of the Houston-Galveston-Brazoria (HGB) nonattainment area accounts for emissions resulting from the nonattainment area's transportation plans, including all regionally significant projects and the effects of emission control programs.

#### Motor Vehicle Emission Budgets

The budgets established in the RFP SIP are as follows:

Table 1: RFP Review Motor Vehicle Emission Budgets

Reasonable Further Progress Budget (tpd)					
Year NOx VOC					
2008	186.13	86.77			

Source: RFP SIP, TCEQ

These MVEBs represent the maximum allowable amount of emissions that may be produced by on-road sources as a result of the implementation of the RTP and TIP. These budgets are developed based on the emission inventories and the analysis conducted for the development of the RFP SIP and include emission reduction benefits from federal and state control programs.

### Conformity Tests

As specified by the Code of Federal Regulations (40 CFR §93.109[c], as amended by 62 FR 43807, Aug. 15, 1997) all ozone nonattainment areas designated moderate and above must pass a motor vehicle emissions budget test if an approved SIP budget exists. The HGB area has been designated as "Severe"

for the 1997 eight-hour standard with an attainment year of 2019. As noted earlier, the budget test must be satisfied using the MVEBs established in the RFP SIP. Specifically, this test is satisfied when emissions of the ozone pollutant's precursors (VOC and NOx) for each analysis year are less than or equal to the MVEBs established in the SIP. For the test, the regional emission analysis may be performed for any years within the timeframe of the transportation plan, provided they are not more than ten years apart, the attainment year (2019) and the plan horizon year (2035). To meet this analysis requirement then, the years 2009, 2019, 2025 and 2035 were selected.

#### Modeling

Two modeling suites were used in this process in order to obtain total emissions. The Travel Demand Modeling at H-GAC used the EMME/2 model with a special post-mode choice speed model in order to establish the region's total vehicle miles traveled (VMT). The TTI suite of emissions software was used in conjunction with the latest version of EPA's MOBILE6 model to replicate the on-road modeling performed in the SIP and obtain the appropriate emissions factors. The data used in this conformity analysis is consistent with what was used in the SIP, except where more recent planning assumptions have been developed. Total emissions were then calculated by multiplying the VMT by the emission factors for each of the analysis years.

#### Conformity Analysis Results

The results of this conformity determination show that the 2035 Regional Transportation Plan and the 2008-2011 Transportation Improvement Program for the HGB Transportation Management Area meet the requirements of the SIP for the Houston-Galveston ozone nonattainment area, as submitted to EPA on May 30, 2007, and in accordance with the Clean Air Act (42 U.S.C. 7504, 7506 (c) and (d)), as amended on November 15, 1990, and the final conformity rule (40 CFR Parts 51 and 93).

Table 2: Conformity Analysis Summary

Analysis Year	VOC Emissions (tons/day)	VOC Budget (tons/day)	NOx Emissions (tons/day)	NOx Budget (tons/day)
2009	78.74	86.77	154.32	186.13
2019	46.14	86.77	50.09	186.13
2025	42.65	86.77	39.70	186.13
2035	51.03	86.77	43.05	186.13

Air Quality Conformity H-7

Figure 1: VOC Emissions Summary

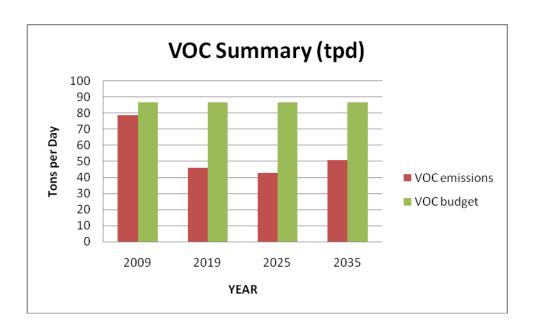
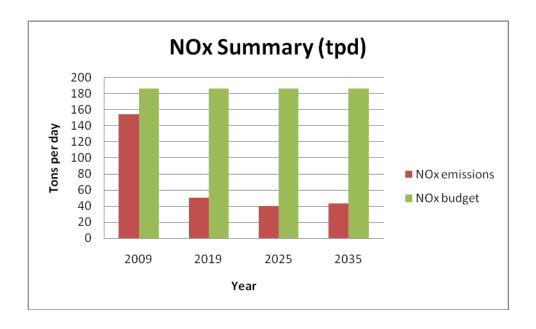


Figure 2: NOx Emission Summary



### **Background Information on Conformity**

More information on what conformity is and the regulations that apply to it can be found at: <a href="http://www.fhwa.dot.gov/environment/conform.htm">http://www.fhwa.dot.gov/environment/conform.htm</a>. This conformity determination involved a preanalysis review discussion with the review agencies (Section 7) and a public comment period (Section 8).

Air Quality Conformity H-9

# **Appendix 1**

# **Conformity Endorsements/Resolutions**





CERTIFYING THAT THE 2035 REGIONAL TRANSPORTATION PLAN AND THE 2008-2011 TRANSPORTATION IMPROVEMENT PROGRAM ARE IN CONFORMITY WITH THE CLEAN AIR ACT OF 1990, AS AMENDED, AND THE SAFE, ACCOUNTABLE, FLEXIBLE AND EFFICIENT TRANSPORTATION EQUITY ACT – A LEGACY FOR USERS OF 2005.

WHEREAS, it has become necessary to certify that the 2035 Regional Transportation Plan and the 2008-2011 Transportation Improvement Program were found to be in conformity for VOC and NOx motor vehicle emissions budgets contained in *Revisions to the State Implementation Plan for the Control of Ozone Air Pollution, Houston/Galveston/Brazoria Ozone Nonattainment Area*; and

WHEREAS, the 2035 Regional Transportation Plan (RTP) and the 2008-2011 Transportation Improvement Program (TIP) have met the requirements set forth in the Conformity State Implementation Plan issued jointly by the U.S. Department of Transportation and the Environmental Protection Agency (EPA); and

WHEREAS, vehicle emissions estimates resulting from the implementation of the transportation facility and service improvements recommended in the 2035 Regional Transportation Plan and the 2008-2011 Transportation Improvement Program provide for expeditious implementation of transportation control measures in its applicable implementation plan; and

WHEREAS, the 2035 Regional Transportation Plan and the 2008-2011 Transportation Improvement Program contribute to annual emissions reductions consistent with Sections 182 (b)(1) and 187 (a)(7) of the Clean Air Act, as amended; and

WHEREAS, implementation of the transportation facilities and services recommended in the 2035 Regional Transportation Plan Update and the 2008-2011 Transportation Improvement Program would result in lower total vehicle emissions than the 1990 base year emissions and the motor vehicles emissions budget (MVEB); and

Air Quality Conformity H-11

TPC Agenda Item 7 Mailout - 08/21/09

NOW THEREFORE, be it resolved by the Transportation Policy Council for the Houston-Galveston Transportation Management Area that the 2035 Regional Transportation Plan and the 2008-2011 Transportation Improvement Program are in conformity with the 1990 U.S. Clean Air Act as amended, and the Safe Accountable Flexible and Efficient Transportation Equity Act – A Legacy for Users of 2005.

PASSED AND APPROVED this 28<sup>th</sup> day of August 2009 at a regularly scheduled meeting of the Transportation Policy Council for the Houston-Galveston Transportation Management Area.

APPROVED:

ATTEST:

James Patterson, Chairman Transportation Policy Council

Transportation Policy Council



#### U.S. DEPARTMENT OF TRANSPORTATION FEDERAL TRANSIT ADMINISTRATION 819 TAYLOR STREET, ROOM 8A36 FORT WORTH, TEXAS 76102-9003

#### FEDERAL HIGHWAY ADMINISTRATION 300 E. 8TH STREET, ROOM 826 **AUSTIN, TEXAS 78701-3255**

November 13, 2009

Refer to: HPP-TX

Houston-Galveston FY 2008-2011 Transportation Improvement Program and 2035 Regional Transportation Plan Amendments Conformity Determination

Mr. Amadeo Saenz Jr., P.E. **Executive Director** Texas Department of Transportation 125 E. 11<sup>th</sup> Street Austin, Texas 78701

Dear Mr. Saenz:

We have reviewed the documentation supporting the transportation conformity determination for the 2009 amendments to the Houston-Galveston Area Council's (H-GAC) 2035 Regional Transportation Plan (RTP) and the FY 2008-2011 Transportation Improvement Program (TIP). adopted by H-GAC's Transportation Policy Council on August 28, 2009. Based upon our review and consultation with the U.S. Environmental Protection Agency (EPA), the Texas Commission on Environmental Quality (TCEQ), and the Texas Department of Transportation (TxDOT), we hereby find that subject to the enclosed, the amendments to the 2035 RTP and FY 2008-2011 TIP meet all the requirements for making a joint conformity determination under the Clean Air Act Amendments of 1990. In their letters of October 27, 2009, November 4, 2009, and November 9, 2009, TCEQ, EPA and TxDOT, respectively, indicate that they have no unresolved issues concerning this conformity determination. The conformity determination and procedures used to make this determination are in accordance with the provisions of the transportation conformity rule (40 CFR Parts 51 and 93), dated August 15, 1997, as amended.

The Federal Highway Administration (FHWA) acts as executive agent for the Federal Transit Administration (FTA) on Plan and TIP air quality conformity determinations. Accordingly, this letter will serve as the joint FHWA/FTA conformity determination. Please provide copies of this joint FHWA/FTA conformity determination to H-GAC, the Metropolitan Transit Authority of Harris County (METRO), Island Transit and TCEQ.



2

Mr. Amadeo Saenz, Jr. November 13, 2009 Page 2

Please note that this action does not restart the Houston-Galveston area's four-year RTP and corresponding conformity determination update cycle. Should you have any questions concerning this action, please contact Mr. Jose Campos at (512) 536-5932.

Sincerely,

Janice Weingart Brown Division Administrator

#### Enclosure

cc: Peggy Crist, FTA-Region 6 Laura Wallace, FTA-Region 6 Jeff Riley, US EPA-Region 6

#### **ENCLOSURE**

SH 105 Cleveland Bypass: The amended 2035 RTP project listing includes projects ID numbers 12007 and 14633. It is noted that the project location and limits indicated in the amended 2035 RTP project listing for these projects is the same. However, it is understood the correct location and limits for project ID number 12007 is the SH 105 Cleveland Bypass, between SH 105 West of Cleveland and SH 321 East of Cleveland. This project location and limits is consistent with the transportation modeling used to conduct the regional emissions analysis for the amendments to the 2035 RTP and FY 2008-2011 TIP. H-GAC has determined that a formal revision to the 2035 RTP to correct the discrepancy in the project location and limits for ID number 12007 is required and has initiated this process. This revision to the 2035 RTP will need to be completed prior to further federal action (e.g., final NEPA document action, project authorization, etc.) concerning project ID 12007.

# Appendix J Statewide Programs

Appendix J J-2

This page left blank intentionally.

Appendix J J-3

# Appendix J — Statewide Programs

## **Statewide Programs**

In cooperation with the Federal Highway Administration, TxDOT developed statewide programs identified by statewide CSJs to maximize the provisions for grouping projects that are not determined to be regionally significant in one line item, as allowed for in Title 23 USC Section 135 Statewide Planning. A table of the eligible funding categories and corresponding statewide CSJs can be found in **Table J-1**.

The use of statewide CSJs for these categories will provide a more efficient method of programming and letting projects, and decrease the necessity for TIP/STIP revisions. It is important to note that non-attainment areas will not have any added capacity projects, phases of added capacity projects, or CMAQ projects funded under statewide CSJs. It is important to note that due to the use or reference of statewide CSJs, some TxDOT districts list only a few projects individually, and therefore show a zero dollar amount on their corresponding financial summary.

#### TABLE J-1 2011-2014 TRANSPORTATION IMPROVEMENT PROGRAM STATEWIDE CSJs

CSJ	STATEWIDE PROGRAM	DEFINITION
5000-00-916	Bicycle and Pedestrian	Construction or rehabilitation of bicycle and pedestrian lanes, paths and facilities.
5000-00-953	Bridge Replacement and Rehabilitation	Projects to replace and/or rehabilitate functionally obsolete or structurally deficient bridges.
5800-00-915	Intelligent Transportation Systems Deployment	Highway traffic operation improvement projects including the installation of ramp metering control devices, variable message signs, traffic monitoring equipment and projects in the Federal ITS/IVHS programs.
5000-00-956 5000-00-915	Landscaping	Project consisting of typical right-of-way landscape development, establishment and aesthetic improvements to include any associated erosion control and environmental mitigation activities.
5000-00-950	PE – Preliminary Engineering	Preliminary Engineering for any project that is not added capacity in a non-attainment area. Includes activities which do not involve or lead directly to construction such as planning and technical studies, grants for training and research programs.
5000-00-952 5000-00-957 5000-00-958	Preventive Maintenance and Rehabilitation	Projects to include pavement repair to preserve existing pavement so that it may achieve its designed loading. Includes seal coats, overlays, resurfacing, restoration and rehabilitation done with existing ROW. Also includes modernization of a highway by reconstruction, adding shoulders or adding auxiliary lanes (e.g., parking, weaving, turning, climbing, non-added capacity).
5000-00-954	Railroad Grade Separations	Projects to construct or replace existing highway-railroad grade crossings and to rehabilitate and/or replace deficient railroad underpasses, resulting in no added capacity.
5000-00-951	Right of Way Acquisition	Right of Way acquisition for any project that is not added capacity in a non-attainment area. Includes relocation assistance, hardship acquisition and protective buying.
5800-00-950	Safety	Projects to include the construction or replacement/rehabilitation of guard rails, median barriers, crash cushions, pavement markings, skid treatments, medians, lighting improvements, railroad/highway crossing warning devices, fencing, intersection improvements (e.g., turn lanes), signalization projects and interchange modifications. Also includes projects funded via the Federal Hazard Elimination Program and the Federal Railroad Signal Safety Program.
5000-00-917	Safety Rest Areas and Truck Weigh Stations	Construction and improvement of rest areas and truck weigh stations.
5000-00-918	Transit Improvements	Projects include the construction and improvement of small passenger shelters and information kiosks. Also includes the construction and improvement of rail storage maintenance facilities bus transfer facilities where minor amounts of additional land are required and there is not a substantial increase in the number of users.



Appendix J J-5

## **Organization of this Appendix**

Appendix J of the 2011-2014 TIP contains the project listing that identifies individual projects for the Statewide Programs in the TIP. This project listing is separated by each statewide program then sorted by the street name/highway name then the project limits. The details of each project are explained in **Table J-2**.

TABLE J-2 2011-2014 TRANSPORTATION IMPROVEMENT PROGRAM APPENDIX J ORGANIZATION

<b>C</b> .				
County	County were the project is located.			
MPO ID	Sequential number given to all projects used for identification by H-GAC			
	that corresponds to the GIS and modeling networks and RTP.			
CSJ Number	The Control Section Job Number is TxDOT's statewide system for			
	identifying a highway project on the state system with the control being			
	the most general and section and job breakdown being more specific as to			
	location. The CSJ is a unique identifying nine-digit number for a project.			
Sponsor ID	Number sponsor assigns their projects such as a Capital Improvement			
	Program (CIP) number.			
Let Date	Estimated date for project to be let to contract.			
Sponsor	Sponsor Agency usually the agency submitting project and providing			
	matching funds.			
Street	Street/Highway where project is located. If project is not located on a			
	specific facility then VA or N/A is listed for street.			
From Limit	Beginning limit of the project.			
To Limit	Ending limit of the project.			
Project Description	Scope of work or description of project as submitted by the sponsor.			
Phases	A code to indicate the project's phase in the TIP/STIP. Valid codes are			
	"C" = Construction, "E" = Preliminary Engineering, "R" = Right-of-Way			
	and "T" = Transfer of funds.			
Funding	The source of funds: See Appendix C for detailed descriptions of funding			
	categories.			
Federal	Federal funds programmed for that funding category			
State	State funds programmed for that funding category			
Local	Local funds programmed for that funding category (match)			
Total	Amount programmed for that funding category			
Project Totals:				
Federal	Total Federal funds programmed for the project			
State	Total State funds programmed for the project			
Local	Total Local funds programmed for the project			
Total	Total programmed for the project			

Appendix J J-6

# 2011-2014 Transportation Improvement Program Appendix J (Constrained Statewide) Funding Summary

Funding Category	FY 2011	FY 2012	FY 2013	FY 2014	<b>Grand Total</b>
1-PREV-M	\$56,281,439	\$89,055,344	\$102,895,898	\$79,517,000	\$327,749,681
2-METRO-TMA	\$	\$4,759,040	\$	\$	\$4,759,040
6-BRIDGE	\$39,378,686	\$4,792,000	\$20,728,207	\$50,261,032	\$115,159,925
7-STP-MM	\$2,610,010	\$	\$	\$	\$2,610,010
8-SAFE	\$2,724,528	\$9,377,060	\$5,218,281	\$2,361,205	\$19,681,074
10-MISC	\$10,359,025	\$135,000	\$	\$320,474	\$10,814,499
11-ST DIST DISC	\$1,040,000	\$	\$373,454	\$	\$1,413,454
12-STRATEGIC	\$	\$800,000	\$	\$	\$800,000
<b>Local Contribution</b>	\$1,293,672	\$	\$	\$5,879,775	\$7,173,447
Grand Totals	\$113,687,360	\$108,918,444	\$129,215,840	\$138,339,486	\$490,161,130

Funding Category	Federal	State	Local	Grand Total
1-PREV-M	\$228,129,852	\$99,619,829	\$	\$327,749,681
2-METRO-TMA	\$3,807,232	\$951,808	\$	\$4,759,040
6-BRIDGE	\$92,127,537	\$22,737,682	\$294,706	\$115,159,925
7-STP-MM	\$2,088,008	\$522,002	\$	\$2,610,010
8-SAFE	\$17,808,313	\$1,853,492	\$19,269	\$19,681,074
10-MISC	\$7,000,969	\$987,000	\$2,826,530	\$10,814,499
11-ST DIST DISC	\$1,130,763	\$282,691	\$	\$1,413,454
12-STRATEGIC	\$640,000	\$160,000	\$	\$800,000
<b>Local Contribution</b>	\$	\$	\$7,173,447	\$7,173,447
Grand Totals	\$352,732,674	\$127,114,504	\$10,313,952	\$490,161,130

# HOUSTON-GALVESTON MPO 2011-2014 TRANSPORTATION IMPROVEMENT PROGRAM BICYCLE AND PEDESTRIAN FY2011 PROJECTS TXDOT DISTRICT: HOUSTON

COUNTY SPONSOR
CSJ NUMBER STREET
MPO ID FROM LIMIT
SPONSOR ID TO LIMIT
PHASE LET DATE

Grouped by District, Statewide Program, Fiscal Year and Sorted by Street and CSJ Number

CONSTRUCT PEDESTRIAN TRAIL

PROJECT DESCRIPTION

HARRIS CITY OF HOUSTON

0912-70-010 ALIEF COMMUNITY PARK

13534

C 3/1/2011

Total Project Cost Information: Year of Expenditure (YOE) Project Cost Information:

Preliminary Engineering	\$13,232	Fund Cat	F
ROW Purchase:	\$13,502	10	\$2
Construction Engineering:	\$24,304		<b>φ</b> Ζ:
Construction Cost:	\$270,041	LOCAL CONT	
Contingencies:	\$27,004	YOE Cost:	\$2
Indirect Costs:	\$13,718		

 Fund Cat
 Federal
 State
 Local
 Total

 10
 \$259,655
 -- -- \$259,655

 LOCAL CONT
 -- -- \$10,386
 \$10,386

 YOE Cost:
 \$259,655
 -- \$10,386
 \$270,041

MEDIAN, SIDEWALK REPAIR AND SPECIAL PAVING

Total Project Cost \$361,801

BRAZORIA TXDOT HOUSTON DISTRICT

0179-02-082 SH 35 14755 S OF FM 1301

E OF 14TH STREET IN WEST COLUMBIA

C 12/1/2010

Total Project Cost Information: Year of Expenditure (YOE) Project Cost Information:

		. ou. o. =xpo				
Preliminary Engineering	\$50,960	Fund Cat	Federal	State	Local	Total
ROW Purchase:	\$260,000	11	\$832.000	\$208.000		\$1,040,000
Construction Engineering:	\$62,400		Ψ032,000	Ψ200,000		Ψ1,040,000
Construction Cost:	\$1,040,000	YOE Cost:	\$832,000	\$208,000		\$1,040,000
Contingencies:	\$104,000					
Indirect Costs:	\$52,832					

Total Project Cost \$1,570,192

HARRIS CITY OF HOUSTON

CONSTRUCT PEDESTRIAN/BICYCLE TRAIL

0912-72-067 SUNNYSIDE AREA HIKE & BIKE TRAIL

13526 IN SCOTTCREST PARK

F-0630-01-2

C 3/1/2011

Total Project Cost Information: Year of Expenditure (YOE) Project Cost Information:

Preliminary Engineering	\$38,337	Fund Cat	Federal	State	Local	Total
ROW Purchase:	\$39,120	10	\$600.885		\$150.221	\$751,106
Construction Engineering:	\$70,415		Ψ000,000		·,	
Construction Cost:	\$782,392	LOCAL CONT			\$31,286	\$31,286
Contingencies:	\$78,239	YOE Cost:	\$600,885		\$181,507	\$782,392
Indirect Costs:	\$39,746					
Total Project Cost	\$1,048,249					

Houston-Galveston Area Council June 30, 2010

Local

Total

# **HOUSTON-GALVESTON MPO** 2011-2014 TRANSPORTATION IMPROVEMENT PROGRAM **BRIDGE REPLACEMENT AND REHABILITATION FY2011 PROJECTS**

COUNTY **SPONSOR CSJ NUMBER** STREET MPO ID FROM LIMIT SPONSOR ID TO LIMIT PHASE LET DATE

**TXDOT DISTRICT: HOUSTON** 

Grouped by District, Statewide Program, Fiscal Year and Sorted by Street and CSJ Number

PROJECT DESCRIPTION

**BRAZORIA** TXDOT HOUSTON DISTRICT

0912-31-167 ARNOLD RD

AT S. FORK MARYS CREEK 13921

REPLACE BRIDGE (NBI# 12020AA0570001)

С 10/1/2010

**Total Project Cost Information:** 

Year of Expenditure (YOE) Project Cost Information: Preliminary Engineering \$17,052 Fund Cat Federal State

**ROW Purchase:** \$17,400 Construction Engineering: \$31,320 Construction Cost: \$348,000 Contingencies: \$34,800 Indirect Costs: \$17,678

\$278,400 \$69,600 6 \$348,000 \$348,000 YOE Cost: \$278,400 \$69,600

\$466,250 **Total Project Cost** 

TXDOT HOUSTON DISTRICT REPLACE BRIDGE (NBI# 12085AA0017001) **GALVESTON** 

0912-73-119 **BAY ST** 14008 AT LAGOON

10/1/2010

**Total Project Cost Information:** Year of Expenditure (YOE) Project Cost Information:

Preliminary Engineering \$28,910 **ROW Purchase:** \$29,500 Construction Engineering: \$53,100 \$590,000 Construction Cost: \$59,000 Contingencies: Indirect Costs: \$29,972 \$790,482

Fund Cat Federal State Local Total 6 \$472,000 \$118,000 \$590,000 YOE Cost: \$472,000 \$118,000 \$590,000

**Total Project Cost GALVESTON** TXDOT HOUSTON DISTRICT

REPLACE BRIDGE AND APPROACHES

0912-73-113 **BIRCH ST** 

11337 AT CLEAR LAKE SHORE CANAL

С 2/1/2011

**Total Project Cost Information:** Year of Expenditure (YOE) Project Cost Information:

\$23,340 Preliminary Engineering \$23,816 **ROW Purchase:** Construction Engineering: \$42,869 Construction Cost: \$476,320 Contingencies: \$47,632 Indirect Costs: \$24,197

Total	Local	State	Federal	Fund Cat
\$476,320		\$95,264	\$381,056	6
\$476,320		\$95,264	\$381,056	YOE Cost:

\$638,174 **Total Project Cost** 

REPLACE BRIDGE AND APPROACHES

0912-71-076 **CONGRESS AVE** 11332 SMITH ST

LOUISIANA ST

TXDOT HOUSTON DISTRICT

8/1/2010

**HARRIS** 

**Total Project Cost Information:** Year of Expenditure (YOE) Project Cost Information:

Preliminary Engineering	\$150,171
ROW Purchase:	\$153,236
Construction Engineering:	\$183,883
Construction Cost:	\$3,064,715
Contingencies:	\$306,472
Indirect Costs:	\$155,688
Total Project Cost	\$4 014 164

	Fund Cat	Federal	State	Local	Total
-	6	\$2,451,772	\$612,943		\$3,064,715
-	YOE Cost:	\$2,451,772	\$612,943		\$3,064,715

# **HOUSTON-GALVESTON MPO** 2011-2014 TRANSPORTATION IMPROVEMENT PROGRAM **BRIDGE REPLACEMENT AND REHABILITATION FY2011 PROJECTS**

COUNTY **SPONSOR** CSJ NUMBER **STREET** MPO ID FROM LIMIT SPONSOR ID TO LIMIT

**TXDOT DISTRICT: HOUSTON** 

Grouped by District, Statewide Program, Fiscal Year and Sorted by Street and CSJ Number

PROJECT DESCRIPTION

PHASE LET DATE

**BRAZORIA** TXDOT HOUSTON DISTRICT 0912-31-197 CR 105

13944 AT HICKORY SLOUGH REPLACE BRIDGE (NBI# 12020M00385001)

#### С 11/1/2010

#### **Total Project Cost Information:**

#### Year of Expenditure (YOE) Project Cost Information:

Total Project Cost	\$466,250	
Indirect Costs:	\$17,678	
Contingencies:	\$34,800	
Construction Cost:	\$348,000	
Construction Engineering:	\$31,320	=
ROW Purchase:	\$17,400	-
Preliminary Engineering	\$17,052	

Fund Cat Federal Local Total \$348,000 \$278,400 \$69,600

\$69,600 YOE Cost: \$278,400 \$348,000

REPLACE BRIDGE (NBI# 12020AA0707003)

**BRAZORIA** TXDOT HOUSTON DISTRICT

0912-31-172 CR 144

13926 AT DRAINAGE DITCH

#### 10/1/2010

Proliminary Engineering

#### **Total Project Cost Information:**

#### Year of Expenditure (YOE) Project Cost Information:

Total Project Cost	\$535,920
Indirect Costs:	\$20,320
Contingencies:	\$40,000
Construction Cost:	\$400,000
Construction Engineering:	\$36,000
ROW Purchase:	\$20,000
Freinninary Engineening	\$ 19,000

\$10,600

	YOE Cost:	\$320,000	\$80,000		\$400,000
-	6	\$320,000	\$80,000		\$400,000
_	Fund Cat	Federal	State	Local	Total

**BRAZORIA** TXDOT HOUSTON DISTRICT

REPLACE BRIDGE (NBI# 12020AA0707002)

0912-31-171 CR 541

13925 AT CHIGGER CREEK

#### С 10/1/2010

#### **Total Project Cost Information:**

#### Year of Expenditure (YOE) Project Cost Information:

Total Project Cost	\$562.716
Indirect Costs:	\$21,336
Contingencies:	\$42,000
Construction Cost:	\$420,000
Construction Engineering:	\$37,800
ROW Purchase:	\$21,000
Preliminary Engineering	\$20,580

	Fund Cat	Federal	State	Local	Total
	6	\$336,000	\$84,000		\$420,000
-	YOE Cost:	\$336,000	\$84,000		\$420,000

REPLACE BRIDGE (NBI# 12170AA1164047)

MONTGOMERY TXDOT HOUSTON DISTRICT

CRIGHTON RD

AT STEWARTS CREEK

# 12/1/2010

0912-37-185

13979

#### **Total Project Cost Information:**

#### Year of Expenditure (YOE) Project Cost Information:

Preliminary Engineering	\$26,964	Fund Cat	Federal	State	Local	Total	
ROW Purchase:	\$27,514	6	\$440.228	\$110.057		\$550.285	
Construction Engineering:	\$49,526	0	φ <del>44</del> 0,220	\$110,037		\$550,265	
Construction Cost:	\$550,285	YOE Cost:	\$440,228	\$110,057		\$550,285	
Contingencies:	\$55,029						
Indirect Costs:	\$27,954						
Total Project Cost	\$737,272						

Houston-Galveston Area Council

**HARRIS** 

# **HOUSTON-GALVESTON MPO** 2011-2014 TRANSPORTATION IMPROVEMENT PROGRAM **BRIDGE REPLACEMENT AND REHABILITATION FY2011 PROJECTS**

COUNTY **SPONSOR CSJ NUMBER STREET** MPO ID FROM LIMIT SPONSOR ID TO LIMIT PHASE LET DATE

**TXDOT DISTRICT: HOUSTON** 

Grouped by District, Statewide Program, Fiscal Year and Sorted by Street and CSJ Number

PROJECT DESCRIPTION

TXDOT HOUSTON DISTRICT

0912-72-001 EL CAMINO REAL AT COW BYU/CAN 11333

REPLACE BRIDGE AND APPROACHES

С 9/1/2010

**Total Project Cost Information:** 

Year of Expenditure (YOE) Project Cost Information:

Total Project Cost	\$2 043 288
Indirect Costs:	\$79,248
Contingencies:	\$156,000
Construction Cost:	\$1,560,000
Construction Engineering:	\$93,600
ROW Purchase:	\$78,000
Preliminary Engineering	\$76,440

Fund Cat Federal State Local Total \$1,248,000 6 \$312,000 \$1,560,000 YOE Cost: \$1,248,000 \$312,000 \$1,560,000

REPLACE BRIDGE (NBI# 12102B20595001)

**HARRIS** TXDOT HOUSTON DISTRICT

0912-72-126 **GROESCHKE RD** 13999 AT MAYDE CREEK

10/1/2010

**Total Project Cost Information:** Year of Expenditure (YOE) Project Cost Information:

Preliminary Engineering \$17,945 **ROW Purchase:** \$18,312 Construction Engineering: \$32,961 Construction Cost: \$366,233 Contingencies: \$36,623 Indirect Costs: \$18,605 \$490,679

**Fund Cat** Federal State Local Total \$292,986 \$73,247 \$366,233

YOE Cost: \$292,986 \$73,247 \$366,233

FORT BEND TXDOT HOUSTON DISTRICT

0912-34-136 **GUTTENBERGER RD** 13972 AT SNAKE CREEK TRIB REPLACE BRIDGE (NBI# 12080AA0958001)

С 10/1/2010

**Total Project Cost** 

**Total Project Cost Information:** 

Year of Expenditure (YOE) Project Cost Information:

Total Project Cost	\$322.892
Indirect Costs:	\$12,243
Contingencies:	\$24,100
Construction Cost:	\$241,000
Construction Engineering:	\$21,690
ROW Purchase:	\$12,050
Preliminary Engineering	\$11,809

	Fund Cat	Federal	State	Local	Total
-	6	\$192,800	\$48,200		\$241,000
	YOE Cost:	\$192,800	\$48,200		\$241,000

**BRAZORIA** TXDOT HOUSTON DISTRICT

0912-31-198 HATFIELD RD

13945 AT HICKORY SLOUGH REPLACE BRIDGE (NBI# 12020M01095001)

11/1/2010

**Total Project Cost Information:** 

Year of Expenditure (YOE) Project Cost Information:

-	
Preliminary Engineering	\$19,943
ROW Purchase:	\$20,350
Construction Engineering:	\$36,630
Construction Cost:	\$407,000
Contingencies:	\$40,700
Indirect Costs:	\$20,676
Total Project Cost	\$545,299

_	Fund Cat	Federal	State	Local	Total
_	6	\$325,600	\$81,400		\$407,000
	YOE Cost:	\$325,600	\$81,400		\$407,000
_					

# HOUSTON-GALVESTON MPO 2011-2014 TRANSPORTATION IMPROVEMENT PROGRAM BRIDGE REPLACEMENT AND REHABILITATION FY2011 PROJECTS

COUNTY SPONSOR
CSJ NUMBER STREET
MPO ID FROM LIMIT
SPONSOR ID TO LIMIT

TXDOT DISTRICT: HOUSTON

Grouped by District, Statewide Program, Fiscal Year and Sorted by Street and CSJ Number

PROJECT DESCRIPTION

PHASE LET DATE

HARRIS TXDOT HOUSTO 0912-72-057 HEGAR RD

TXDOT HOUSTON DISTRICT REPLACE BRIDGE (NBI# 12102AA0233001)

C 10/1/2010

13992

Total Project Cost Information: Year of Expenditure (YOE) Project Cost Information:

Preliminary Engineering	\$31,827	Fund Cat	Federal	State	Local	Total
ROW Purchase:	\$32,476	6	\$519,623	\$129,906	\$120.00G	\$649,529
Construction Engineering:	\$58,458				\$129,900	
Construction Cost:	\$649,529	YOE Cost:	\$519,623		\$129,906	\$649,529
Contingencies:	\$64,953					
Indirect Costs:	\$32,996					
Total Project Cost	\$870,239					

HARRIS TXDOT HOUSTON DISTRICT REHABILITATE BRIDGE AND APPROACHES

0271-14-209 IH 610

11242 IH 610 WB FR AT WHITE OAK BAYOU

AT SPRING CREEK

C 5/1/2011

Total Project Cost Information: Year of Expenditure (YOE) Project Cost Information:

Preliminary Engineering	\$63,742	Fund Cat	Federal	State	Local	Total
ROW Purchase:	\$65,043	7	\$1,040,693	\$260.173		\$1,300,866
Construction Engineering:	\$78,052		ψ1,0 <del>4</del> 0,093	Ψ200,173		
Construction Cost:	\$1,300,866	YOE Cost:	\$1,040,693	\$260,173		\$1,300,866
Contingencies:	\$130,087					
Indirect Costs:	\$66,084					

HARRIS TXDOT HOUSTON DISTRICT REHABILITATE BRIDGE AND APPROACHES

0271-14-210 IH 610

**Total Project Cost** 

11243 IH 610 EB FR AT WHITE OAK BAYOU

\$1,703,874

\$1,714,717

C 5/1/2011

Total Project Cost Information: Year of Expenditure (YOE) Project Cost Information:

Preliminary Engineering	\$64,148	Fund Cat	Federal	State	Local	Total
ROW Purchase:	\$65,457	7	\$1.047.315	\$261.829		\$1,309,144
Construction Engineering:	\$78,549	· ·	Ψ1,047,313	Ψ201,029		ψ1,503,144
Construction Cost:	\$1,309,144	YOE Cost:	\$1,047,315	\$261,829		\$1,309,144
Contingencies:	\$130,914					
Indirect Costs:	\$66,505					

BRAZORIA TXDOT HOUSTON DISTRICT REPLACE BRIDGE (NBI# 12020M00367001)

0912-31-207 MILLER RANCH RD 13953 AT HICKORY SLOUGH

C 10/1/2010

**Total Project Cost** 

Total Project Cost Information: Year of Expenditure (YOE) Project Cost Information:

Preliminary Engineering	\$12,005	Fund Cat	Federal	State	Local	Total
ROW Purchase:	\$12,250	6	\$196.000	\$49.000		\$245.000
Construction Engineering:	\$22,050		\$190,000	φ49,000		\$243,000
Construction Cost:	\$245,000	YOE Cost:	\$196,000	\$49,000		\$245,000
Contingencies:	\$24,500					
Indirect Costs:	\$12,446					
Total Project Cost	\$328 251					

Houston-Galveston Area Council June 30, 2010

# **HOUSTON-GALVESTON MPO** 2011-2014 TRANSPORTATION IMPROVEMENT PROGRAM **BRIDGE REPLACEMENT AND REHABILITATION FY2011 PROJECTS**

COUNTY **SPONSOR** CSJ NUMBER **STREET** MPO ID FROM LIMIT SPONSOR ID TO LIMIT PHASE LET DATE

**TXDOT DISTRICT: HOUSTON** 

Grouped by District, Statewide Program, Fiscal Year and Sorted by Street and CSJ Number

REPLACE BRIDGE (NBI# 12020M01820001)

PROJECT DESCRIPTION

**BRAZORIA** TXDOT HOUSTON DISTRICT

0912-31-208 O'DAY ROAD

13954 AT HICKORY SLOUGH

С 10/1/2010

**Total Project Cost Information:** Year of Expenditure (YOE) Project Cost Information:

Total Project Cost	\$478 300
Indirect Costs:	\$18,136
Contingencies:	\$35,700
Construction Cost:	\$357,000
Construction Engineering:	\$32,130
ROW Purchase:	\$17,850
Preliminary Engineering	\$17,493

Fund Cat Federal Local Total \$285,600 \$71,400 \$357,000 \$357,000

REPLACE BRIDGE AND APPROACHES

YOE Cost: \$285,600 \$71,400

**BRAZORIA** TXDOT HOUSTON DISTRICT

0912-31-130 OLD ALVIN RD

7161 AT HICKORY SLOUGH

10/1/2010

**Total Project Cost Information:** Year of Expenditure (YOE) Project Cost Information:

Total Project Cost	\$1,058,443
Indirect Costs:	\$40,132
Contingencies:	\$79,000
Construction Cost:	\$790,001
Construction Engineering:	\$71,100
ROW Purchase:	\$39,500
Preliminary Engineering	\$38,710

Total	Local	State	Federal	Fund Cat
\$790,001		\$158,000	\$632,001	6
\$790,001		\$158,000	\$632,001	YOE Cost:

TXDOT HOUSTON DISTRICT

REHABILITATE BRIDGE

0912-73-117 SEAWOLF PKWY

14007 AT PELICAN ISLAND CHNL

С 11/1/2010

**GALVESTON** 

Year of Expenditure (YOE) Project Cost Information: **Total Project Cost Information:** 

Preliminary Engineering	\$251,742
ROW Purchase:	\$256,880
Construction Engineering:	\$256,880
Construction Cost:	\$5,137,600
Contingencies:	\$513,760
Indirect Costs:	\$260,990
Total Project Cost	\$6,677,852

_	Fund Cat	Federal	State	Local	Total
-	6	\$4,110,080	\$1,027,520		\$5,137,600
-	YOE Cost:	\$4,110,080	\$1,027,520		\$5,137,600
-					

REHABILITATE BRIDGE AND APPROACHES (NON-LET)

**BRAZORIA BRAZORIA COUNTY** 

1524-01-076 SH 332

15238 AT BRAZOS RIVER AND FM 521

8/1/2011

**Total Project Cost Information:** Year of Expenditure (YOE) Project Cost Information:

Total Project Cost	\$656,502
Indirect Costs:	\$24,892
Contingencies:	\$49,000
Construction Cost:	\$490,000
Construction Engineering:	\$44,100
ROW Purchase:	\$24,500
Preliminary Engineering	\$24,010

_	Fund Cat	Federal	State	Local	Total
_	6	\$392,000	\$98,000		\$490,000
-  -	YOE Cost:	\$392,000	\$98,000		\$490,000

# HOUSTON-GALVESTON MPO 2011-2014 TRANSPORTATION IMPROVEMENT PROGRAM BRIDGE REPLACEMENT AND REHABILITATION FY2011 PROJECTS

COUNTY SPONSOR
CSJ NUMBER STREET
MPO ID FROM LIMIT
SPONSOR ID TO LIMIT

**TXDOT DISTRICT: HOUSTON** 

Grouped by District, Statewide Program, Fiscal Year and Sorted by Street and CSJ Number

PROJECT DESCRIPTION

PHASE LET DATE

HARRIS TXDOT HOUSTON DISTRICT 0912-72-058 SHAW RD

AT FAULKEY GULLY

REPLACE BRIDGE (NBI# 12102AA0725001)

C 10/1/2010

13993

**Total Project Cost Information:** 

Year of Expenditure (YOE) Project Cost Information:

-	
Preliminary Engineering	\$12,195
ROW Purchase:	\$12,444
Construction Engineering:	\$22,399
Construction Cost:	\$248,879
Contingencies:	\$24,888
Indirect Costs:	\$12,643
Total Project Cost	\$333,448

 Fund Cat
 Federal
 State
 Local
 Total

 6
 \$199,103
 \$49,776
 -- \$248,879

 YOE Cost:
 \$199,103
 \$49,776
 -- \$248,879

REPLACE BRIDGE (NBI# 12102002710064 SB)

**YOE Cost:** \$199,103 \$49,776 --

HARRIS TXDOT HOUSTON DISTRICT

0027-10-064 US 90A

11231 SB AT CLINTON DR AND UPRR

C 9/1/2010

Total Project Cost Information: Year of Expenditure (YOE) Project Cost Information:

Preliminary Engineering	\$259,700
ROW Purchase:	\$265,000
Construction Engineering:	\$265,000
Construction Cost:	\$5,300,000
Contingencies:	\$530,000
Indirect Costs:	\$269,240
Total Project Cost	\$6.888.940

Fund Cat	Federal	State	Local	Total
6	\$4,240,000	\$1,060,000		\$5,300,000
YOE Cost:	\$4,240,000	\$1,060,000		\$5,300,000

REPLACE BRIDGE (NBI# 12102002710258 NB)

**YOE Cost:** \$4,240,000 \$1,060,000 --- \$5,300,000

HARRIS TXDOT HOUSTON DISTRICT

0027-10-065 US 90A

11232 NB AT CLINTON DR AND AT UPRR

C 9/1/2010

Total Project Cost Information: Year of Expenditure (YOE) Project Cost Information:

Preliminary Engineering	\$254,800
ROW Purchase:	\$260,000
Construction Engineering:	\$260,000
Construction Cost:	\$5,200,000
Contingencies:	\$520,000
Indirect Costs:	\$264,160
Total Project Cost	\$6,758,960

Fund Cat	Federal	State	Local	Total
6	\$4,160,000	\$1,040,000		\$5,200,000
YOE Cost:	\$4,160,000	\$1,040,000	\$1,040,000	

HARRIS TXDOT HOUSTON DISTRICT

TADOT HOUSTON DISTRICT

REPLACE BRIDGE (NBI# 12102B71393001)

June 30, 2010

0912-72-127 WYNNWOOD LN 14000 AT HCFCD DITCH

C 10/1/2010

Total Project Cost Information: Year of Expenditure (YOE) Project Cost Information:

Preliminary Engineering	\$18,918	Fund Cat	Federal	State	Local	Total
ROW Purchase:	\$19,304	6	\$308.870	\$77.218		\$386,088
Construction Engineering:	\$34,748	U	φ300,070	\$11,210	<b></b>	φ300,000
Construction Cost:	\$386,088	YOE Cost:	\$308,870	\$77,218		\$386,088
Contingencies:	\$38,609					
Indirect Costs:	\$19,613					
Total Project Cost	\$517 281					

Houston-Galveston Area Council

# **HOUSTON-GALVESTON MPO** 2011-2014 TRANSPORTATION IMPROVEMENT PROGRAM **BRIDGE REPLACEMENT AND REHABILITATION FY2012 PROJECTS**

COUNTY **SPONSOR** CSJ NUMBER **STREET** MPO ID FROM LIMIT SPONSOR ID TO LIMIT PHASE LET DATE

**TXDOT DISTRICT: HOUSTON** 

Grouped by District, Statewide Program, Fiscal Year and Sorted by Street and CSJ Number

PROJECT DESCRIPTION

REPLACE BRIDGE

TXDOT HOUSTON DISTRICT **HARRIS** 0912-72-229 ALDINE WESTFIELD RD

AT HCFCD DITCH 15010

REPLACE BRIDGE AND APPROACHES

С 10/1/2011

**Total Project Cost Information:** 

Year of Expenditure (YOE) Project Cost Information:

Preliminary Engineering	\$21,315
ROW Purchase:	\$21,750
Construction Engineering:	\$39,150
Construction Cost:	\$435,000
Contingencies:	\$43,500
Indirect Costs:	\$22,098
Total Project Cost	\$582 813

Fund Cat Federal Local Total \$87,000 6 \$348,000 \$435,000 YOE Cost: \$348,000 \$87,000 \$435,000

FORT BEND TXDOT HOUSTON DISTRICT

0912-34-154 **BRAXTON RD** 

7163 AT BROOKS BRANCH

С 10/1/2011

Year of Expenditure (YOE) Project Cost Information: **Total Project Cost Information:** 

Total Project Cost	\$434,095
Indirect Costs:	\$16,459
Contingencies:	\$32,400
Construction Cost:	\$324,000
Construction Engineering:	\$29,160
ROW Purchase:	\$16,200
Preliminary Engineering	\$15,876

Fund Cat	Federal	State	Local	Total
6	\$259,200	\$64,800		\$324,000
YOE Cost:	\$259,200	\$64,800		\$324,000

**BRAZORIA** TXDOT HOUSTON DISTRICT REPLACE BRIDGE (NBI# 12020U00050001)

0912-31-240 CR 67

13965 AT DRAINAGE DITCH

С 10/1/2011

Year of Expenditure (YOE) Project Cost Information: **Total Project Cost Information:** 

Total Project Cost	\$426.056
Indirect Costs:	\$16,154
Contingencies:	\$31,800
Construction Cost:	\$318,000
Construction Engineering:	\$28,620
ROW Purchase:	\$15,900
Preliminary Engineering	\$15,582

Fund Cat	Federal	State	Local	Total
6	\$254,400	\$31,800	\$31,800	\$318,000
YOE Cost:	\$254,400	\$31,800	\$31,800	\$318,000

**GALVESTON** TXDOT HOUSTON DISTRICT

0686-02-024 FM 1765

13914 AT DRAINAGE DITCH NO. 9 REPLACE BRIDGE AND APPROACHES (NBI# 12085068602003)

10/1/2011

**Total Project Cost Information:** Year of Expenditure (YOE) Project Cost Information:

Total Project Cost	\$535,920
Indirect Costs:	\$20,320
Contingencies:	\$40,000
Construction Cost:	\$400,000
Construction Engineering:	\$36,000
ROW Purchase:	\$20,000
Preliminary Engineering	\$19,600

_	Fund Cat	Federal	State	Local	Total
_	6	\$320,000	\$80,000		\$400,000
_	YOE Cost:	\$320,000	\$80,000		\$400,000
_					

# **HOUSTON-GALVESTON MPO** 2011-2014 TRANSPORTATION IMPROVEMENT PROGRAM **BRIDGE REPLACEMENT AND REHABILITATION FY2012 PROJECTS**

COUNTY SPONSOR **CSJ NUMBER STREET** MPO ID FROM LIMIT SPONSOR ID TO LIMIT PHASE LET DATE

**TXDOT DISTRICT: HOUSTON** 

Grouped by District, Statewide Program, Fiscal Year and Sorted by Street and CSJ Number

PROJECT DESCRIPTION

**GALVESTON** TXDOT HOUSTON DISTRICT

FRENCH TOWN RD 0912-73-151 15011 AT HORSESHOE LAKE REPLACE BRIDGE AND APPROACHES

С 10/1/2011

**Total Project Cost Information:** 

Preliminary Engineering	\$15,925
ROW Purchase:	\$16,250
Construction Engineering:	\$29,250
Construction Cost:	\$325,000
Contingencies:	\$32,500
Indirect Costs:	\$16,510
Total Project Cost	\$435,435

Year of Expenditure (YOE) Project Cost Information:

Federal

\$65,000 \$325,000 6 \$260,000 YOE Cost: \$260,000 \$65,000 \$325,000

Local

Total

June 30, 2010

Fund Cat

MONTGOMERY TXDOT HOUSTON DISTRICT

0912-37-205 HARDIN STORE RD 15008 AT DECKER BRANCH REPLACE BRIDGE & APPROACHES

С 10/1/2011

**Total Project Cost Information:** 

Year of Expenditure (YOE) Project Cost Information:

Total Project Cost	\$1,279,509
Indirect Costs:	\$48,514
Contingencies:	\$95,500
Construction Cost:	\$955,000
Construction Engineering:	\$85,950
ROW Purchase:	\$47,750
Preliminary Engineering	\$46,795

Fund Cat	Federal	State	Local	lotai
6	\$764,000	\$191,000		\$955,000
YOE Cost:	\$764,000	\$191,000		\$955,000

**REPLACE BRIDGE & APPROACHES** 

MONTGOMERY TXDOT HOUSTON DISTRICT

0912-37-206 LEXINGTON DR 15009 AT CARTERS SLOUGH

С 10/1/2011

**Total Project Cost Information:** 

Year of Expenditure (YOE) Project Cost Information:

Total Project Cost	\$288 057
Indirect Costs:	\$10,922
Contingencies:	\$21,500
Construction Cost:	\$215,000
Construction Engineering:	\$19,350
ROW Purchase:	\$10,750
Preliminary Engineering	\$10,535

Fund Cat	Federal	State	Local	Total
6	\$172,000	\$43,000		\$215,000
YOE Cost:	\$172,000	\$43,000		\$215,000

MONTGOMERY TXDOT HOUSTON DISTRICT

0177-14-031 LP 494

15007 AT WHITE OAK CREEK REPLACE BRIDGE AND APPROACHES

10/1/2011

**Total Project Cost Information:** 

Year of Expenditure (YOE) Project Cost Information:

Preliminary Engineering	\$64,974
ROW Purchase:	\$66,300
Construction Engineering:	\$79,560
Construction Cost:	\$1,326,000
Contingencies:	\$132,600
Indirect Costs:	\$67,361
Total Project Cost	\$1.736.795

.	Fund Cat	Federal	State	Local	Total
-	6	\$1,060,800	\$265,200		\$1,326,000
.	YOE Cost:	\$1,060,800	\$265,200		\$1,326,000

Houston-Galveston Area Council

# HOUSTON-GALVESTON MPO 2011-2014 TRANSPORTATION IMPROVEMENT PROGRAM BRIDGE REPLACEMENT AND REHABILITATION FY2012 PROJECTS

COUNTY SPONSOR
CSJ NUMBER STREET
MPO ID FROM LIMIT
SPONSOR ID TO LIMIT

TXDOT DISTRICT: HOUSTON

Grouped by District, Statewide Program, Fiscal Year and Sorted by Street and CSJ Number

PROJECT DESCRIPTION

PHASE LET DATE

0912-31-237

BRAZORIA TXDOT HOUSTON DISTRICT

NORTH 2ND ST

REPLACE BRIDGE (NBI# 12020D01100001)

13963 AT MUSTANG BAYOU

C 10/1/2011

# **Total Project Cost Information:**

Year of Expenditure	(YOE)	Project	Cost Information:

\$24,206	Fund Cat	Federal	State	Local	Total
\$24,700	6	\$305,200	\$40,400	\$40,400	\$494,000
\$44,460		φ393,200	φ49,400	φ <del>4</del> 9,400	Ψ <del>494,000</del>
\$494,000	YOE Cost:	\$395,200	\$49,400	\$49,400	\$494,000
\$49,400					
\$25,095					
\$661,861					
	\$24,700 = \$44,460 = \$494,000 \$49,400 \$25,095	\$24,700 \$44,460 \$494,000 \$49,400 \$25,095	\$24,700 \$44,460 \$494,000 \$49,400 \$25,095	\$24,700 \$44,460 \$494,000 \$49,400 \$25,095	\$24,700 \$44,460 \$494,000 \$49,400 \$25,095

# **HOUSTON-GALVESTON MPO** 2011-2014 TRANSPORTATION IMPROVEMENT PROGRAM **BRIDGE REPLACEMENT AND REHABILITATION FY2013 PROJECTS**

COUNTY **SPONSOR CSJ NUMBER STREET** MPO ID FROM LIMIT SPONSOR ID TO LIMIT

**TXDOT DISTRICT: HOUSTON** 

Grouped by District, Statewide Program, Fiscal Year and Sorted by Street and CSJ Number

REPLACE BRIDGE AND APPROACHES

PROJECT DESCRIPTION

PHASE LET DATE

FORT BEND TXDOT HOUSTON DISTRICT

0912-34-157 BAREK RD

15012 AT MOUND CREEK

С 10/1/2012

**Total Project Cost Information:** 

Year of Expenditure (YOE) Project Cost Information:

Total Project Cost	\$530,030	
Indirect Costs:	\$20,472	
Contingencies:	\$40,300	
Construction Cost:	\$403,000	
Construction Engineering:	\$36,270	=
ROW Purchase:	\$20,150	-
Preliminary Engineering	\$19,747	

Fund Cat Federal State Local Total \$322,400 \$80,600 \$403,000 \$403,000

YOE Cost: \$322,400 \$80,600

REPLACE BRIDGE AND APPROACHES (NBI# 12102002801007)

**HARRIS** TXDOT HOUSTON DISTRICT

0028-01-094 BU 90-U

14996 AT SAN JACINTO RIVER RELIEF

10/1/2012

Year of Expenditure (YOE) Project Cost Information: **Total Project Cost Information:** 

Total Project Cost	\$3,583,613
Indirect Costs:	\$138,989
Contingencies:	\$273,600
Construction Cost:	\$2,736,000
Construction Engineering:	\$164,160
ROW Purchase:	\$136,800
Preliminary Engineering	\$134,064

	Fund Cat	Federal	State	Local	Total
-	6	\$2,188,800	\$547,200		\$2,736,000
	YOE Cost:	\$2,188,800	\$547,200		\$2,736,000

REPLACE BRIDGE (NBI# 12020D00561001)

**BRAZORIA** TXDOT HOUSTON DISTRICT

0912-31-203 CR 149

13949 AT MUSTANG BAYOU

С 10/1/2012

Year of Expenditure (YOE) Project Cost Information: **Total Project Cost Information:** 

Total Project Cost	\$679.279
Indirect Costs:	\$25,756
Contingencies:	\$50,700
Construction Cost:	\$507,000
Construction Engineering:	\$45,630
ROW Purchase:	\$25,350
Preliminary Engineering	\$24,843

Fund Cat	Federal	State	Local	Total
 6	\$405,600	\$101,400		\$507,000
YOE Cost:	\$405,600	\$101,400		\$507,000

**BRAZORIA** TXDOT HOUSTON DISTRICT

REPLACE BRIDGE (NBI# 12020U00010001)

0912-31-960 CR 48

13964 AT W FORK CHOCOLATE BAYOU

10/1/2012

**Total Project Cost Information:** Year of Expenditure (YOE) Project Cost Information:

Preliminary Engineering	\$30,527	Fund Cat	Federal	State	Local	Total
ROW Purchase:	\$31,150	6	\$498.400	\$124.600		\$623.000
Construction Engineering:	\$56,070	0	φ <del>4</del> 90,400	\$124,000		\$023,000
Construction Cost:	\$623,000	YOE Cost:	\$498,400	\$124,600		\$623,000
Contingencies:	\$62,300					
Indirect Costs:	\$31,648					
Total Project Cost	\$834,695					

Houston-Galveston Area Council

# **HOUSTON-GALVESTON MPO** 2011-2014 TRANSPORTATION IMPROVEMENT PROGRAM **BRIDGE REPLACEMENT AND REHABILITATION FY2013 PROJECTS**

COUNTY **SPONSOR CSJ NUMBER STREET** MPO ID FROM LIMIT SPONSOR ID TO LIMIT

**TXDOT DISTRICT: HOUSTON** 

Grouped by District, Statewide Program, Fiscal Year and Sorted by Street and CSJ Number

PROJECT DESCRIPTION

PHASE LET DATE

**BRAZORIA** TXDOT HOUSTON DISTRICT 0912-31-956 CR 51

REPLACE BRIDGE (NBI# 12020D00946001)

13962 AT AUSTIN BAYOU

С 10/1/2012

**Total Project Cost Information:** 

Year of Expenditure (YOE) Project Cost Information:

Preliminary Engineering	\$11,466	Fund Ca
ROW Purchase:	\$11,700	
Construction Engineering:	\$21,060	
Construction Cost:	\$234,000	YOE Cost
Contingencies:	\$23,400	
Indirect Costs:	\$11,887	
Total Project Cost	\$313 513	

TXDOT HOUSTON DISTRICT

Federal State Local Total 6 \$187,200 \$46,800 \$234,000 \$187,200 \$46,800 \$234,000 st:

REPLACE BRIDGE (NBI# 12020AA0519002)

0912-31-164 CR 54

**BRAZORIA** 

0912-31-969

13918 AT CHOC BYU WATER CO CANAL

С 9/1/2012

**Total Project Cost Information:** 

Year of Expenditure (YOE) Project Cost Information:

<b>Total Project Cost</b>	\$500,354
Indirect Costs:	\$18,971
Contingencies:	\$37,345
Construction Cost:	\$373,454
Construction Engineering:	\$33,611
ROW Purchase:	\$18,673
Preliminary Engineering	\$18,299

**Fund Cat** Federal State Local Total 11 \$298,763 \$74,691 \$373,454 YOE Cost: \$298,763 \$74,691 \$373,454

**BRAZORIA** TXDOT HOUSTON DISTRICT CR 963

REPLACE BRIDGE (NBI# 12020M00605001)

13966 AT DRAINAGE DITCH

С 10/1/2012

**Total Project Cost Information:** 

Year of Expenditure (YOE) Project Cost Information:

Total Project Cost	\$589 512
Indirect Costs:	\$22,352
Contingencies:	\$44,000
Construction Cost:	\$440,000
Construction Engineering:	\$39,600
ROW Purchase:	\$22,000
Preliminary Engineering	\$21,560

-	Fund Cat	Federal	State	Locai	lotai
-	6	\$352,000	\$88,000		\$440,000
-	YOE Cost:	\$352,000	\$88,000		\$440,000

**HARRIS** TXDOT HOUSTON DISTRICT 0912-72-908 CYPRESS ROSEHILL RD

REPLACE BRIDGE (NBI# 12102AA0597005)

14003 AT HCFCD DITCH

10/1/2012

**Total Project Cost Information:** Year of Expenditure (YOE) Project Cost Information:

Preliminary Engineering	\$14,994	Fund Cat	Federal	State	Local	Total
ROW Purchase:	\$15,300	6	\$244.800	\$61.200		\$306.000
Construction Engineering:	\$27,540	0	Ψ244,000	ψ01,200		Ψ300,000
Construction Cost:	\$306,000	YOE Cost:	\$244,800	\$61,200		\$306,000
Contingencies:	\$30,600					
Indirect Costs:	\$15,545					
Total Project Cost	\$409,979					

# **HOUSTON-GALVESTON MPO** 2011-2014 TRANSPORTATION IMPROVEMENT PROGRAM **BRIDGE REPLACEMENT AND REHABILITATION FY2013 PROJECTS**

COUNTY **SPONSOR CSJ NUMBER** STREET MPO ID FROM LIMIT SPONSOR ID TO LIMIT

**TXDOT DISTRICT: HOUSTON** 

Grouped by District, Statewide Program, Fiscal Year and Sorted by Street and CSJ Number

PROJECT DESCRIPTION

PHASE LET DATE

FORT BEND TXDOT HOUSTON DISTRICT 0912-34-158 FENSKE LN

15017 AT FAIRCHILDS CREEK REPLACE BRIDGE AND APPROACHES (NBI# 12080AA0962002)

С 5/1/2013

**Total Project Cost Information:** 

Year of Expenditure (YOE) Project Cost Information:

Total Project Cost	\$479,648
Indirect Costs:	\$18,186
Contingencies:	\$35,800
Construction Cost:	\$358,000
Construction Engineering:	\$32,220
ROW Purchase:	\$17,900
Preliminary Engineering	\$17,542

Fund Cat Federal State Local Total \$286,400 \$71,600 \$358,000 YOE Cost: \$286,400 \$71,600 \$358,000

REPLACE BRIDGE AND APPROACHES

WALLER TXDOT HOUSTON DISTRICT

0912-56-040 LANEVIEW RD 15015 AT CLEAR CREEK

С 10/1/2012

**Total Project Cost Information:** Year of Expenditure (YOE) Project Cost Information:

Total Project Cost	\$419,357
Indirect Costs:	\$15,900
Contingencies:	\$31,300
Construction Cost:	\$313,000
Construction Engineering:	\$28,170
ROW Purchase:	\$15,650
Preliminary Engineering	\$15,337

_	Fund Cat	Federal	State	Local	Total
_	6	\$250,000	\$63,000		\$313,000
_	YOE Cost:	\$250,000	\$63,000		\$313,000

TXDOT HOUSTON DISTRICT

REPLACE BRIDGE AND APPROACHES (NBI# 12237AA0177001)

0912-56-904 MOUNT ZION ROAD 13987 AT IRONS CREEK

С 10/1/2012

WALLER

Year of Expenditure (YOE) Project Cost Information: **Total Project Cost Information:** 

Total Project Cost	\$770.385
Indirect Costs:	\$29,210
Contingencies:	\$57,500
Construction Cost:	\$575,000
Construction Engineering:	\$51,750
ROW Purchase:	\$28,750
Preliminary Engineering	\$28,175

Fund Cat	Federal	State	Local	Total
6	\$460,000	\$115,000		\$575,000
YOE Cost:	\$460,000	\$115,000		\$575,000

**BRAZORIA** TXDOT HOUSTON DISTRICT

REPLACE BRIDGE (NBI# 12020D00920001)

0912-31-205 OLD GALVESTON RD 13951 AT MUSTANG BAYOU

10/1/2012

**Total Project Cost Information:** Year of Expenditure (YOE) Project Cost Information:

Preliminary Engineering	\$36,603	Fund Cat	Federal	State	Local	Total
ROW Purchase:	\$37,350	6	\$597.600	\$149.400		\$747.000
Construction Engineering:	\$67,230	U	φ391,000	\$ 149,400	<b></b>	\$747,000
Construction Cost:	\$747,000	YOE Cost:	\$597,600	\$149,400		\$747,000
Contingencies:	\$74,700					
Indirect Costs:	\$37,948					
Total Project Cost	\$1 000 831					

# HOUSTON-GALVESTON MPO 2011-2014 TRANSPORTATION IMPROVEMENT PROGRAM BRIDGE REPLACEMENT AND REHABILITATION FY2013 PROJECTS

COUNTY SPONSOR
CSJ NUMBER STREET
MPO ID FROM LIMIT
SPONSOR ID TO LIMIT
PHASE LET DATE

**TXDOT DISTRICT: HOUSTON** 

Grouped by District, Statewide Program, Fiscal Year and Sorted by Street and CSJ Number

PROJECT DESCRIPTION

WALLER TXDOT HOUSTON DISTRICT

0912-56-903 QUALLS RD

13986 AT WALNUT CREEK

REPLACE BRIDGE (NBI# 12237AA0257001)

C 10/1/2012

**Total Project Cost Information:** 

Year of Expenditure (YOE) Project Cost Information:

	rour or Exponente	(	ot innormation.		
\$15,435	Fund Cat	Federal	State	Local	Total
\$15,750	6	\$252,000	\$63,000		\$315,000
\$28,350	U	Ψ232,000	Ψ03,000		ψ313,000
\$315,000	YOE Cost:	\$252,000	\$63,000		\$315,000
\$31,500					
\$16,002					
\$422,037					
	\$15,750 \$28,350 \$315,000 \$31,500 \$16,002	\$15,435 \$15,750 \$28,350 \$315,000 \$31,500 \$16,002	\$15,435   Fund Cat Federal   \$15,750   \$28,350   \$315,000   \$31,500   \$16,002	\$15,750 \$28,350 \$315,000 \$31,500 \$16,002	\$15,435   Fund Cat Federal State Local \$15,750   \$28,350   \$315,000   \$16,002   \$16,002   \$16,002   \$15,750   \$15,750   \$16,002   \$15,750   \$15,75

MONTGOMERY TXDOT HOUSTON DISTRICT

0912-37-183 QUINLAN N LAKE DR 13977 AT MCRAE CREEK REPLACE BRIDGE (NBI# 12170AA1953001)

REPLACE BRIDGE (NBI# 12237AA0204001)

C 10/1/2012

**Total Project Cost Information:** 

Year of Expenditure (YOE) Project Cost Information:

Preliminary Engineering	\$19,600	Fund Cat	Federal	State	Local	Total
ROW Purchase:	\$20,000	6	\$320.000	\$80.000		\$400,000
Construction Engineering:	\$36,000	<u> </u>	Ψ020,000	ΨΟΟ,ΟΟΟ		Ψ+00,000
Construction Cost:	\$400,000	YOE Cost:	\$320,000	\$80,000		\$400,000
Contingencies:	\$40,000					
Indirect Costs:	\$20,320					
Total Project Cost	\$535,920					

WALLER TXDOT HOUSTON DISTRICT

0912-56-902 ROBINSON RD

13985 AT THREEMILE CREEK

C 10/1/2012

Total Project Cost Information: Year of Expenditure (YOE) Project Cost Information:

Preliminary Engineering	\$18,081	Fund Cat	Federal	State	Local	Total
ROW Purchase:	\$18,450	6	\$295,200	\$73.800		\$369,000
Construction Engineering:	\$33,210	0	Ψ233,200	Ψ7 0,000		Ψ303,000
Construction Cost:	\$369,000	YOE Cost:	\$295,200	\$73,800		\$369,000
Contingencies:	\$36,900					
Indirect Costs:	\$18,745					
Total Project Cost	\$494,386					

BRAZORIA TXDOT HOUSTON DISTRICT

0178-03-145 SH 35

15005 AT AUSTIN BAYOU

REPLACE BRIDGE & APPROACHES

C 10/1/2012

Total Project Cost Information: Year of Expenditure (YOE) Project Cost Information:

Preliminary Engineering	\$53,900	Fund Cat	Federal	State	Local	Total
ROW Purchase:	\$55,000	6	\$880.000	\$220.000		\$1.100.000
Construction Engineering:	\$66,000		Ψ000,000	Ψ220,000		Ψ1,100,000
Construction Cost:	\$1,100,000	YOE Cost:	\$880,000	\$220,000		\$1,100,000
Contingencies:	\$110,000					
Indirect Costs:	\$55,880					
Total Project Cost	\$1,440,780					

J-21 Statewide Programs

# **HOUSTON-GALVESTON MPO** 2011-2014 TRANSPORTATION IMPROVEMENT PROGRAM **BRIDGE REPLACEMENT AND REHABILITATION FY2013 PROJECTS**

COUNTY **SPONSOR CSJ NUMBER** STREET MPO ID FROM LIMIT SPONSOR ID TO LIMIT

**TXDOT DISTRICT: HOUSTON** 

Grouped by District, Statewide Program, Fiscal Year and Sorted by Street and CSJ Number

PROJECT DESCRIPTION

PHASE LET DATE

**BRAZORIA** TXDOT HOUSTON DISTRICT

0178-03-146 SH 35

15006

AT DRAINAGE DITCH

С 10/1/2012

**Total Project Cost Information:** Year of Expenditure (YOE) Project Cost Information:

Preliminary Engineering	\$11,074
ROW Purchase:	\$11,300
Construction Engineering:	\$20,340
Construction Cost:	\$226,000
Contingencies:	\$22,600
Indirect Costs:	\$11,481
Total Project Cost	\$302,795

Fund Cat Federal State Local Total \$180,800 6 \$45,200 \$226,000 \$226,000

REHABILITATE BRIDGE AND APPROACHES

REPLACE BRIDGE & APPROACHES

YOE Cost: \$180,800 \$45,200

**HARRIS** TXDOT HOUSTON DISTRICT

0912-72-050 SOUTH JENSEN DR 11325 AT BUFFALO BAYOU

С 9/1/2012

Year of Expenditure (YOE) Project Cost Information: **Total Project Cost Information:** 

Preliminary Engineering \$333,690 **ROW Purchase:** \$340,500 Construction Engineering: \$340,500 Construction Cost: \$6,810,000 Contingencies: \$681,000 Indirect Costs: \$345,948 \$8,851,638 **Total Project Cost** 

**Fund Cat** Federal State Local Total \$5,448,000 \$1,362,000 \$6,810,000 YOE Cost: \$5,448,000 \$1,362,000 \$6,810,000

REPLACE BRIDGE AND APPROACHES (NBI# 12080AA0905001)

FORT BEND TXDOT HOUSTON DISTRICT

0912-34-159 WALKER RD 13974 AT TURKEY CREEK

С 5/1/2013

Year of Expenditure (YOE) Project Cost Information: **Total Project Cost Information:** 

Total Project Cost	\$435.435
Indirect Costs:	\$16,510
Contingencies:	\$32,500
Construction Cost:	\$325,000
Construction Engineering:	\$29,250
ROW Purchase:	\$16,250
Preliminary Engineering	\$15,925

Fund Cat	Federal	State	Local	Total
6	\$260,000	\$65,000		\$325,000
YOE Cost:	\$260,000	\$65,000		\$325,000

WALLER TXDOT HOUSTON DISTRICT

REPLACE BRIDGE

0912-56-900 WALTON RD

11320 AT CLEAR CREEK DRAW

10/1/2012

**Total Project Cost Information:** Year of Expenditure (YOE) Project Cost Information: £40 740

Total Project Cost	\$348,348
Indirect Costs:	\$13,208
Contingencies:	\$26,000
Construction Cost:	\$260,000
Construction Engineering:	\$23,400
ROW Purchase:	\$13,000
Preliminary Engineering	\$12,740

	Fund Cat	Federal	State	Local	Total
_	6	\$208,000	\$52,000		\$260,000
_	YOE Cost:	\$208,000	\$52,000		\$260,000

Houston-Galveston Area Council June 30, 2010 PHASE

# **HOUSTON-GALVESTON MPO** 2011-2014 TRANSPORTATION IMPROVEMENT PROGRAM **BRIDGE REPLACEMENT AND REHABILITATION FY2013 PROJECTS**

COUNTY **SPONSOR** CSJ NUMBER **STREET** FROM LIMIT MPO ID TO LIMIT SPONSOR ID

**TXDOT DISTRICT: HOUSTON** 

Grouped by District, Statewide Program, Fiscal Year and Sorted by Street and CSJ Number

PROJECT DESCRIPTION

MONTGOMERY TXDOT HOUSTON DISTRICT

**LET DATE** 

0912-37-209 WINDMILL LANE 15014 AT DRAW

REPLACE BRIDGE AND APPROACHES

С 10/1/2012

**Total Project Cost Information:** 

Year of Expenditure (YOE) Project Cost Information: Preliminary Engineering \$12,740 Fund Cat **ROW Purchase:** \$13,000 6 Construction Engineering: \$23,400 YOE Cost: Construction Cost: \$260,000 Contingencies: \$26,000 Indirect Costs: \$13,208 \$348,348 **Total Project Cost** 

Federal State Local Total \$52,000 \$260,000 \$208,000 \$260,000

\$208,000 \$52,000

REPLACE BRIDGE

MONTGOMERY TXDOT HOUSTON DISTRICT

0912-37-910 WOODBRANCH DR 13982 AT PEACH CREEK

С 10/1/2012

**Total Project Cost Information:** Year of Expenditure (YOE) Project Cost Information:

Preliminary Engineering \$71,050 **Fund Cat** Total Federal State Local **ROW Purchase:** \$72,500 \$1,160,000 \$290,000 \$1,450,000 Construction Engineering: \$87,000 YOE Cost: \$1,160,000 \$290,000 \$1,450,000 \$1,450,000 Construction Cost: Contingencies: \$145,000 Indirect Costs: \$73,660 **Total Project Cost** \$1,899,210

# **HOUSTON-GALVESTON MPO** 2011-2014 TRANSPORTATION IMPROVEMENT PROGRAM **BRIDGE REPLACEMENT AND REHABILITATION FY2014 PROJECTS**

COUNTY **SPONSOR CSJ NUMBER STREET** MPO ID FROM LIMIT SPONSOR ID TO LIMIT

**TXDOT DISTRICT: HOUSTON** 

Grouped by District, Statewide Program, Fiscal Year and Sorted by Street and CSJ Number

PROJECT DESCRIPTION

PHASE LET DATE

**BRAZORIA** TXDOT HOUSTON DISTRICT

0912-31-201 ADOUE E ST 13947 AT MUSTANG BAYOU REPLACE BRIDGE (NBI# 12020D00060001)

С 10/1/2013

**Total Project Cost Information:** 

Year of Expenditure (YOE) Project Cost Information:

Preliminary Engineering	\$44,846
ROW Purchase:	\$45,762
Construction Engineering:	\$82,371
Construction Cost:	\$915,232
Contingencies:	\$91,523
Indirect Costs:	\$46,494
Total Project Cost	\$1,226,228

Fund Cat Federal State Local Total 6 \$732,186 \$183,046 \$915,232 YOE Cost: \$732,186 \$183,046 \$915,232

REPLACE BRIDGE (NBI# 12102C00091001)

**HARRIS** TXDOT HOUSTON DISTRICT

ANTHONY LN 14005 AT ARMAND BAYOU TRIB B113

С 10/1/2013

0912-72-915

**Total Project Cost Information:** Year of Expenditure (YOE) Project Cost Information:

Preliminary Engineering	\$20,384
ROW Purchase:	\$20,800
Construction Engineering:	\$37,440
Construction Cost:	\$416,000
Contingencies:	\$41,600
Indirect Costs:	\$21,133
Total Project Cost	\$557,357

Fund Cat	Federal	State	Local	Total
6	\$332,800	\$83,200		\$416,000
YOE Cost:	\$332,800	\$83,200		\$416,000

**BRAZORIA** TXDOT HOUSTON DISTRICT

REPLACE BRIDGE AND APPROACHES (NBI# 12020AA0862005)

0912-31-900 CR 210

13960 AT DRAINAGE DITCH

С 10/1/2013

Year of Expenditure (YOE) Project Cost Information: **Total Project Cost Information:** 

Preliminary Engineering	\$23,030
ROW Purchase:	\$23,500
Construction Engineering:	\$42,300
Construction Cost:	\$470,000
Contingencies:	\$47,000
Indirect Costs:	\$23,876
Total Project Cost	\$629,706

Fund Cat	Federal	State	Local	Total
6	\$376,000	\$47,000	\$47,000	\$470,000
YOE Cost:	\$376,000	\$47,000	\$47,000	\$470,000

**BRAZORIA** TXDOT HOUSTON DISTRICT **REPLACE BRIDGE & APPROACHES** 

0587-01-060 FM 1495

15003 AT OLD BRAZOS RIVER/E 2ND /R

10/1/2013

**Total Project Cost Information:** Year of Expenditure (YOE) Project Cost Information:

Preliminary Engineering	\$588,000	Fund Cat	Federal	State	Local	Total
ROW Purchase:	\$600,000	6	\$9,600,000	\$2,400,000		\$12,000,000
Construction Engineering:	\$600,000	0	φ9,000,000	\$2,400,000		\$12,000,000
Construction Cost:	\$12,000,000	YOE Cost:	\$9,600,000	\$2,400,000		\$12,000,000
Contingencies:	\$1,200,000					
Indirect Costs:	\$609,600					
Total Project Cost	\$15,597,600					

Houston-Galveston Area Council June 30, 2010

# **HOUSTON-GALVESTON MPO** 2011-2014 TRANSPORTATION IMPROVEMENT PROGRAM **BRIDGE REPLACEMENT AND REHABILITATION FY2014 PROJECTS**

COUNTY SPONSOR CSJ NUMBER **STREET** MPO ID FROM LIMIT SPONSOR ID TO LIMIT PHASE LET DATE

**TXDOT DISTRICT: HOUSTON** 

Grouped by District, Statewide Program, Fiscal Year and Sorted by Street and CSJ Number

PROJECT DESCRIPTION

FORT BEND TXDOT HOUSTON DISTRICT

0912-34-169 FOSTER SCHOOL RD 15016 AT FAIRCHILDS CREEK REPLACE BRIDGE AND APPROACHES

С 10/1/2013

**Total Project Cost Information:** 

Year of Expenditure (YOE) Project Cost Information:

Total Project Cost	\$332,002
Indirect Costs:	\$12,588
Contingencies:	\$24,780
Construction Cost:	\$247,800
Construction Engineering:	\$22,302
ROW Purchase:	\$12,390
Preliminary Engineering	\$12,142

Fund Cat Federal Local Total \$198,240 \$49,560 \$247,800 \$49,560 YOE Cost: \$198,240 \$247,800

**REPLACE BRIDGE & APPROACHES** 

**HARRIS** TXDOT HOUSTON DISTRICT

0500-03-044 IH 45 N

15004 AT WHITE OAK BAYOU NB

С 10/1/2013

**Total Project Cost Information:** 

Year of Expenditure (YOE) Project Cost Information:

Total Project Cost	\$23,396,400
Indirect Costs:	\$914,400
Contingencies:	\$1,800,000
Construction Cost:	\$18,000,000
Construction Engineering:	\$900,000
ROW Purchase:	\$900,000
Preliminary Engineering	\$882,000

Total	Local	State	Federal	Fund Cat
\$18,000,000		\$3,600,000	\$14,400,000	6
\$18,000,000		\$3,600,000	\$14,400,000	YOE Cost:

FORT BEND TXDOT HOUSTON DISTRICT

0912-34-903 KING RD

15013 AT BROOKS BRANCH REPLACE BRIDGE AND APPROACHES (NBI# 12080AA0893001)

С 10/1/2013

**Total Project Cost Information:** 

Year of Expenditure (YOE) Project Cost Information:

Preliminary Engineering	\$17,934
ROW Purchase:	\$18,300
Construction Engineering:	\$32,940
Construction Cost:	\$366,000
Contingencies:	\$36,600
Indirect Costs:	\$18,593
Total Project Cost	\$490,367

\$292,800	\$36,600	\$36,600	\$366,000
\$292,800	\$36,600	\$36,600	\$366,000
	\$292,800 \$292,800	,	<del>, , , , , , , , , , , , , , , , , , , </del>

**FORT BEND** TXDOT HOUSTON DISTRICT

REPLACE BRIDGE AND APPROACHES (NBI# 12080AA0970002)

0912-34-910 MEYER RD

15019 AT SNAKE CREEK TRIBUTARY

12/1/2013

**Total Project Cost Information:** Year of Expenditure (YOE) Project Cost Information:

Preliminary Engineering	\$16,023	Fund Cat	Federal	State	Local	Total
ROW Purchase:	\$16,350	6	\$261.600	\$65.400		\$327,000
Construction Engineering:	\$29,430	0	\$201,000	φυ <b>υ</b> ,4υυ		\$327,000
Construction Cost:	\$327,000	YOE Cost:	\$261,600	\$65,400		\$327,000
Contingencies:	\$32,700					
Indirect Costs:	\$16,612					
Total Project Cost	\$438,115					

# **HOUSTON-GALVESTON MPO** 2011-2014 TRANSPORTATION IMPROVEMENT PROGRAM **BRIDGE REPLACEMENT AND REHABILITATION FY2014 PROJECTS**

COUNTY **SPONSOR CSJ NUMBER** STREET MPO ID FROM LIMIT SPONSOR ID TO LIMIT PHASE LET DATE

**TXDOT DISTRICT: HOUSTON** 

Year of Expenditure (YOE) Project Cost Information:

Grouped by District, Statewide Program, Fiscal Year and Sorted by Street and CSJ Number

PROJECT DESCRIPTION

**MONTGOMERY** TXDOT HOUSTON DISTRICT

0912-37-913 MILLMAC RD 13984 AT CANEY CREEK REPLACE BRIDGE AND APPROACHES (NBI# 12170AA1952002)

Total \$1,036,000 \$1,036,000

С 10/1/2013

**Total Project Cost Information:** 

•		•	· , ,		
Preliminary Engineering	\$50,764	Fund Cat	Federal	State	Local
ROW Purchase:	\$51,800	6	\$828.800	\$207.200	
Construction Engineering:	\$62,160		Ψ020,000	\$201,200	
Construction Cost:	\$1,036,000	YOE Cost:	\$828,800	\$207,200	
Contingencies:	\$103,600				
Indirect Costs:	\$52.629				

MONTGOMERY TXDOT HOUSTON DISTRICT

\$1,356,953

REPLACE BRIDGE AND APPROACHES (NBI# 12170AA0435001)

0912-37-909 MOUNT MIRIAH RD 13981 AT LAKE CREEK

10/1/2013

**Total Project Cost** 

<b>Total Project Cost Information:</b>		Year of Expenditu	re (YOE) Project Cos	st Information:		
Preliminary Engineering	\$21,413	Fund Cat	Federal	State	Local	Total
ROW Purchase:	\$21,850	6	\$349.600	\$87.400		\$437,000
Construction Engineering:	\$39,330	0	φ349,000	φοτ,400		φ437,000
Construction Cost:	\$437,000	YOE Cost:	\$349,600	\$87,400		\$437,000
Contingencies:	\$43,700					

Indirect Costs: \$22,200 **Total Project Cost** \$585,493

TXDOT HOUSTON DISTRICT

REPLACE BRIDGE (NBI# 12020D01180002)

0912-31-206 SOUTH ST

**BRAZORIA** 

13952 AT MUSTANG BAYOU

10/1/2013

**Total Project Cost Information:** 

			· ( · , · ., · .			
Preliminary Engineering	\$38,710	Fund Cat	Federal	State	Local	Total
ROW Purchase:	\$39,500	6	\$632.000	\$158.000		\$790.000
Construction Engineering:	\$71,100	U	Ψ032,000	Ψ100,000		Ψ730,000
Construction Cost:	\$790,000	YOE Cost:	\$632,000	\$158,000		\$790,000
Contingencies:	\$79,000					
Indirect Costs:	\$40,132					
Total Project Cost	\$1,058,442					

TXDOT HOUSTON DISTRICT **FORT BEND** 

0912-34-170 TIERRA GRANDE DR 15018 AT SNAKE CREEK

REPLACE BRIDGE AND APPROACHES (NBI# 12080AA1100001)

С 10/1/2013

**Total Project Cost Information:** Year of Expenditure (YOE) Project Cost Information:

Preliminary Engineering	\$37,044	Fund Cat	Federal	State	Local	Total
ROW Purchase:	\$37,800	6	\$604.800	\$151.200		\$756.000
Construction Engineering:	\$68,040	0	<b>Φ</b> 004,600	\$131,200	<b></b>	\$750,000
Construction Cost:	\$756,000	YOE Cost:	\$604,800	\$151,200		\$756,000
Contingencies:	\$75,600					
Indirect Costs:	\$38,405					
Total Project Cost	\$1 012 889					

Houston-Galveston Area Council June 30, 2010

# HOUSTON-GALVESTON MPO 2011-2014 TRANSPORTATION IMPROVEMENT PROGRAM BRIDGE REPLACEMENT AND REHABILITATION FY2014 PROJECTS

COUNTY SPONSOR
CSJ NUMBER STREET
MPO ID FROM LIMIT
SPONSOR ID TO LIMIT

TXDOT DISTRICT: HOUSTON

Grouped by District, Statewide Program, Fiscal Year and Sorted by Street and CSJ Number

PROJECT DESCRIPTION

PHASE LET DATE

HARRIS TXDOT HOUSTON DISTRICT 0027-10-062 US 90A

REPLACE TWO BRIDGES (NBI# 12102002710257 &

12102002710065)

7148 US 90A NB & SB AT HB&T RR

C 2/1/2014

Total Project Cost Information:

Year of Expenditure (YOE) Project Cost Information:

			, ,			
Preliminary Engineering	\$686,000	Fund Cat	Federal	State	Local	Total
ROW Purchase:	\$700,000	6	\$11,200,000	\$2.800.000		\$14,000,000
Construction Engineering:	\$700,000	U	Ψ11,200,000	Ψ2,000,000		Ψ14,000,000
Construction Cost:	\$14,000,000	YOE Cost:	\$11,200,000	\$2,800,000		\$14,000,000
Contingencies:	\$1,400,000					
Indirect Costs:	\$711,200					
Total Project Cost	\$18,197,200					

HARRIS TXDOT HOUSTON DISTRICT

REPAIR BRIDGE APPROACH SLABS

0912-70-053 VA

15189 VARIOUS LOCATIONS IN HARRIS COUNTY

C 4/1/2014

Total Project Cost Information: Year of Expenditure (YOE) Project Cost Information:

rotar r rojout out miormation	••	rour or Exponent		oot iiiioiiiiatioiii		
Preliminary Engineering	\$249,900	Fund Cat	Federal	State	Local	Total
ROW Purchase:	\$255,000	1	\$4.080.000	\$1,020,000		\$5,100,000
Construction Engineering:	\$255,000	I	Ψ4,000,000	Ψ1,020,000		ψ5, 100,000
Construction Cost:	\$5,100,000	YOE Cost:	\$4,080,000	\$1,020,000		\$5,100,000
Contingencies:	\$510,000					
Indirect Costs:	\$259,080					
Total Project Cost	\$6,628,980					

# HOUSTON-GALVESTON MPO

# 2011-2014 TRANSPORTATION IMPROVEMENT PROGRAM INTELLIGENT TRANSPORTATION SYSTEMS DEPLOYMENT FY2012 PROJECTS

COUNTY SPONSOR CSJ NUMBER STREET

**TXDOT DISTRICT: HOUSTON** 

Grouped by District, Statewide Program, Fiscal Year and Sorted by Street and CSJ Number

PROJECT DESCRIPTION

PHASE LET DATE

HARRIS TXDOT HOUSTON DISTRICT

FROM LIMIT

TO LIMIT

ITS-MAINTENANCE (NON-LETTING)

0912-00-445 VA

MPO ID

SPONSOR ID

15078 VARIOUS LOCATIONS DISTRICTWIDE

C 9/1/2011

# Total Project Cost Information:

# Year of Expenditure (YOE) Project Cost Information:

Preliminary Engineering	\$147,000	Fund Cat	Federal	State	Local	Total
ROW Purchase:	\$0	1	\$2.400.000	\$600.000		\$3,000,000
Construction Engineering:	\$180,000	ļ	\$2,400,000	φουσ,σου		\$3,000,000
Construction Cost:	\$3,000,000	YOE Cost:	\$2,400,000	\$600,000		\$3,000,000
Contingencies:	\$300,000					
Indirect Costs:	\$152,400					
<b>Total Project Cost</b>	\$3,779,400					

# HOUSTON-GALVESTON MPO 2011-2014 TRANSPORTATION IMPROVEMENT PROGRAM INTELLIGENT TRANSPORTATION SYSTEMS DEPLOYMENT FY2013 PROJECTS PONSOR TXDOT DISTRICT: HOUSTON

COUNTY SPONSOR
CSJ NUMBER STREET
MPO ID FROM LIMIT

Grouped by District, Statewide Program, Fiscal Year and Sorted by Street and CSJ Number

PROJECT DESCRIPTION

PHASE LET DATE

HARRIS TXDOT HOUSTON DISTRICT

TO LIMIT

REHABILITATE SATELLITE BUILDING POWER SYSTEMS

0912-00-418 VA

SPONSOR ID

15121 VARIOUS LOCATIONS DISTRICTWIDE

C 9/1/2012

Total Pr	roject C	Cost Info	rmation:
----------	----------	-----------	----------

Year of Expenditure	(YOE)	Project Cos	st Information:
---------------------	-------	-------------	-----------------

Preliminary Engineering	\$49,000	Fund Cat	Federal	State	Local	Total
ROW Purchase:	\$0	1	\$800.000	\$200.000		\$1,000,000
Construction Engineering:	\$60,000	Į.	φουυ,υυυ	\$200,000		\$1,000,000
Construction Cost:	\$1,000,000	YOE Cost:	\$800,000	\$200,000		\$1,000,000
Contingencies:	\$100,000					
Indirect Costs:	\$50,800					
<b>Total Project Cost</b>	\$1,259,800					

# **HOUSTON-GALVESTON MPO**

# 2011-2014 TRANSPORTATION IMPROVEMENT PROGRAM

**INTELLIGENT TRANSPORTATION SYSTEMS DEPLOYMENT FY2014 PROJECTS TXDOT DISTRICT: HOUSTON** 

COUNTY **SPONSOR CSJ NUMBER** STREET MPO ID FROM LIMIT SPONSOR ID TO LIMIT

Grouped by District, Statewide Program, Fiscal Year and Sorted by Street and CSJ Number

PROJECT DESCRIPTION

**INSTALL CTMS** 

**INSTALL CTMS** 

PHASE LET DATE

TXDOT HOUSTON DISTRICT **HARRIS** 

0508-01-034 IH 10 E SP 330 15178

CHAMBERS COUNTY LINE

С 2/1/2014

#### **Total Project Cost Information:**

#### Year of Expenditure (YOE) Project Cost Information:

Preliminary Engineering	\$98,000	
ROW Purchase:	\$0	-
Construction Engineering:	\$120,000	=
Construction Cost:	\$2,000,000	
Contingencies:	\$200,000	
Indirect Costs:	\$101,600	
Total Project Cost	\$2 519 600	

Fund Cat Federal State Local Total \$1,600,000 \$400,000 \$2,000,000

YOE Cost: \$1,600,000 \$400,000 \$2,000,000

FORT BEND TXDOT HOUSTON DISTRICT

0027-12-134 US 59 15176 SH<sub>6</sub> SH 99

С 12/1/2013

# **Total Project Cost Information:**

#### Year of Expenditure (YOE) Project Cost Information:

Total Project Cost	\$1,574,750
Indirect Costs:	\$63,500
Contingencies:	\$125,000
Construction Cost:	\$1,250,000
Construction Engineering:	\$75,000
ROW Purchase:	\$0
Preliminary Engineering	\$61,250

_	Fund Cat	Federal	State	Local	Total
-	1	\$1,000,000	\$250,000		\$1,250,000
	YOE Cost:	\$1,000,000	\$250,000		\$1,250,000

TXDOT HOUSTON DISTRICT

REPLACE 6 AGING DYNAMIC MESSAGE SIGNS

0912-00-442

**HARRIS** 

15174 VARIOUS LOCATIONS

С 11/1/2013

#### **Total Project Cost Information:**

# Year of Expenditure (YOE) Project Cost Information:

Preliminary Engineering	\$24,500
ROW Purchase:	\$0
Construction Engineering:	\$45,000
Construction Cost:	\$500,000
Contingencies:	\$50,000
Indirect Costs:	\$25,400
Total Project Cost	\$644,900

_	Fund Cat	Federal	State	Local	Total
_	1	\$400,000	\$100,000		\$500,000
	YOE Cost:	\$400,000	\$100,000		\$500,000

**HARRIS** TXDOT HOUSTON DISTRICT

0912-00-443

INSTALL SUPPLEMENTAL CCTV CAMERAS AT CRITICAL **LOCAITONS** 

15177 VARIOUS LOCATIONS

12/1/2013

#### **Total Project Cost Information:**

#### Year of Expenditure (YOE) Project Cost Information:

Preliminary Engineering	\$12,250	Fund Cat	Federal	State	Local	Total
ROW Purchase:	\$0	1	\$200.000	\$50.000		\$250.000
Construction Engineering:	\$22,500	I	Ψ200,000	Ψ50,000		Ψ230,000
Construction Cost:	\$250,000	YOE Cost:	\$200,000	\$50,000		\$250,000
Contingencies:	\$25,000					
Indirect Costs:	\$12,700					
Total Project Cost	\$322 450					

Local

Local

Total

Total

\$500,000

\$500,000

С

# HOUSTON-GALVESTON MPO 2011-2014 TRANSPORTATION IMPROVEMENT PROGRAM LANDSCAPING FY2011 PROJECTS TXDOT DISTRICT: HOUSTON

COUNTY SPONSOR
CSJ NUMBER STREET
MPO ID FROM LIMIT
SPONSOR ID TO LIMIT
PHASE LET DATE

Grouped by District, Statewide Program, Fiscal Year and Sorted by Street and CSJ Number

PROJECT DESCRIPTION

LANDSCAPE DEVELOPMENT

HARRIS TXDOT HOUSTON DISTRICT

0912-70-907 BW 8 15237 SH 249 US 59

8/1/2011

**Total Project Cost Information:** 

Year of Expenditure (YOE) Project Cost Information:

Federal

\$400,000

\$400,000

Federal

-		•	•
Preliminary Engineering	\$24,500	Fund Cat	
ROW Purchase:	\$25,000	10	
Construction Engineering:	\$45,000	10	
Construction Cost:	\$500,000	YOE Cost:	
Contingencies:	\$50,000		
Indirect Costs:	\$25,400		
Total Project Cost	\$669.900		

TXDOT HOUSTON DISTRICT

TXDOT HOUSTON DISTRICT

CHANNEL REHABILITATION (WEST ROAD CHANNEL #4)

State

\$100,000

\$100,000

(FALLBROOK CHANNEL #3)

3256-01-090 BW 8

**HARRIS** 

**HARRIS** 

С

15052 AT WEST ROAD AND FALLBROOK

C 11/1/2010

Total Project Cost Information: Year of Expenditure (YOE) Project Cost Information:

Fund Cat

Total Project Cost	\$1 317 659
Indirect Costs:	\$51,105
Contingencies:	\$100,600
Construction Cost:	\$1,006,000
Construction Engineering:	\$60,360
ROW Purchase:	\$50,300
Preliminary Engineering	\$49,294

1 \$804,800 \$201,200 --- \$1,006,000 YOE Cost: \$804,800 \$201,200 --- \$1,006,000

State

LANDSCAPE DEVELOPMENT

1685-01-097 FM 1960 15239 MILLS RD

> IH 45 1/1/2011

**Total Project Cost Information:** 

Year of Expenditure (YOE) Project Cost Information:

Preliminary Engineering	\$7,865
ROW Purchase:	\$8,025
Construction Engineering:	\$14,445
Construction Cost:	\$160,500
Contingencies:	\$16,050
Indirect Costs:	\$8,153
Total Project Cost	\$215,038

Fund Cat	Federal	State	Local	Total
10	\$1,050		\$9,450	\$10,500
LOCAL CONT			\$150,000	\$150,000
YOE Cost:	\$1,050		\$159,450	\$160,500
	10 LOCAL CONT	10 \$1,050 LOCAL CONT	10 \$1,050 LOCAL CONT	10 \$1,050 \$9,450  LOCAL CONT \$150,000

Total Project Cost \$215,038

HARRIS TXDOT HOUSTON DISTRICT

LANDSCAPE DEVELOPMENT

0508-01-901 IH 10 E

14238 SAN JACINTO RIVER

HARRIS COUNTY LINE

C,E,R 8/1/2011

Total Project Cost Information: Year of Expenditure (YOE) Project Cost Information:

<b>Total Project Cost</b>	\$954,191
Indirect Costs:	\$38,785
Contingencies:	\$76,348
Construction Cost:	\$763,475
Construction Engineering:	\$0
ROW Purchase:	\$38,174
Preliminary Engineering	\$37,410

_	Fund Cat	Federal	State	Local	Total
-	10	\$800,000	\$200,000		\$1,000,000
-	YOE Cost:	\$800,000	\$200,000		\$1,000,000

J-31 Statewide Programs

# **HOUSTON-GALVESTON MPO** 2011-2014 TRANSPORTATION IMPROVEMENT PROGRAM **LANDSCAPING FY2011 PROJECTS TXDOT DISTRICT: HOUSTON**

COUNTY SPONSOR **CSJ NUMBER** STREET MPO ID FROM LIMIT SPONSOR ID TO LIMIT PHASE LET DATE

Grouped by District, Statewide Program, Fiscal Year and Sorted by Street and CSJ Number

PROJECT DESCRIPTION

TXDOT HOUSTON DISTRICT **HARRIS** 

0912-70-904 IH 10 E AT IH 610 15235

LANDSCAPE DEVELOPMENT

С 8/1/2011

<b>Total Project Cost Information:</b>		Year of Expenditure (YOE) Project Cost Information:				
Preliminary Engineering	\$73,500	Fund Cat	Federal	State	Local	Total
ROW Purchase:	\$75,000	10	\$1.200.000	\$300.000		\$1,500,000
Construction Engineering:	\$90,000	10	\$1,200,000	φ300,000		\$1,500,000
Construction Cost:	\$1,500,000	YOE Cost:	\$1,200,000	\$300,000		\$1,500,000
Contingencies:	\$150,000					
Indirect Costs:	\$76,200					

**LANDSCAPING HARRIS** TXDOT HOUSTON DISTRICT

\$1,964,700

\$401,940

\$254,562

0271-06-118 IH 10 W

**Total Project Cost** 

12947 FT. BEND COUNTY LINE

E OF MEMORIAL BROOK

1/1/2011

Year of Expenditure (YOE) Project Cost Information: **Total Project Cost Information:** 

-		•	` '			
Preliminary Engineering	\$14,700	Fund Cat	Federal	State	Local	Total
ROW Purchase:	\$15,000	10	\$270.000	\$30.000		\$300.000
Construction Engineering:	\$27,000	10	Ψ270,000	Ψ30,000		Ψ300,000
Construction Cost:	\$300,000	YOE Cost:	\$270,000	\$30,000		\$300,000
Contingencies:	\$30,000					
Indirect Costs:	\$15,240					

**HARRIS** TXDOT HOUSTON DISTRICT Landscape Development

0110-06-129 IH 45 14706 AT BW 8

**Total Project Cost** 

С 1/1/2011

Year of Expenditure (YOE) Project Cost Information: **Total Project Cost Information:** 

Preliminary Engineering	\$9,310	Fund Cat	Federal	State	Local	Total
ROW Purchase:	\$9,500	10	\$90.000	\$10.000		\$190.000
Construction Engineering:	\$17,100		ψ90,000	Ψ10,000		Ψ190,000
Construction Cost:	\$190,000	YOE Cost:	\$90,000	\$10,000		\$190,000
Contingencies:	\$19,000					
Indirect Costs:	\$9,652					

**HARRIS** TXDOT HOUSTON DISTRICT LANDSCAPE DEVELOPMENT

0912-70-906 IH 610 15236 US 290 IH 10

**Total Project Cost** 

8/1/2011

**Total Project Cost Information:** Year of Expenditure (YOE) Project Cost Information:

Preliminary Engineering	\$49,000	Fund Cat	Federal	State	Local	Total
ROW Purchase:	\$50,000	10	\$800.000	\$200.000		\$1,000,000
Construction Engineering:	\$60,000	10	φουσ,σου	\$200,000		\$1,000,000
Construction Cost:	\$1,000,000	YOE Cost:	\$800,000	\$200,000		\$1,000,000
Contingencies:	\$100,000					
Indirect Costs:	\$50,800					
Total Project Cost	\$1.309.800					

# HOUSTON-GALVESTON MPO 2011-2014 TRANSPORTATION IMPROVEMENT PROGRAM LANDSCAPING FY2011 PROJECTS TXDOT DISTRICT: HOUSTON

COUNTY SPONSOR
CSJ NUMBER STREET
MPO ID FROM LIMIT
SPONSOR ID TO LIMIT
PHASE LET DATE

Grouped by District, Statewide Program, Fiscal Year and Sorted by Street and CSJ Number

PROJECT DESCRIPTION

HARRIS TXDOT HOUSTON DISTRICT

0912-70-901 US 59 15234 AT IH 10 LANDSCAPE DEVELOPMENT

C 1/1/2011

**Total Project Cost Information:** 

Year of Expenditure (YOE) Project Cost Information:

State	Local	Total
\$120.000		\$600,000
Ψ120,000		Ψ000,000
\$120,000		\$600,000

# **HOUSTON-GALVESTON MPO** 2011-2014 TRANSPORTATION IMPROVEMENT PROGRAM **LANDSCAPING FY2012 PROJECTS TXDOT DISTRICT: HOUSTON**

COUNTY SPONSOR **CSJ NUMBER** STREET MPO ID FROM LIMIT SPONSOR ID TO LIMIT PHASE LET DATE

Grouped by District, Statewide Program, Fiscal Year and Sorted by Street and CSJ Number

PROJECT DESCRIPTION

LANDSCAPE DEVELOPMENT

**BRAZORIA BRAZORIA COUNTY** 

0912-31-227 **BRAZORIA COUNTY** 

14735 VA VA

С 9/1/2011

# Year of Expenditure (YOE) Project Cost Information:

<b>Total Project Cost Information:</b>	Year of Expenditure (YOE) Project Cost Information:					
Preliminary Engineering	\$6,615	Fund Cat	Federal	State	Local	Tota
ROW Purchase:	\$6,750	10	\$108.000	\$27.000		¢125 000
Construction Engineering:	\$12,150	10	\$ 100,000	\$27,000		\$135,000
Construction Cost:	\$135,000	YOE Cost:	\$108,000	\$27,000		\$135,000
Contingencies:	\$13,500					
Indirect Costs:	\$6,858					
Total Project Cost	\$180,873					

TXDOT HOUSTON DISTRICT **BRAZORIA UPGRADE DRAINAGE STRUCTURES** 

1004-01-052 FM 524

14169 FM 521 TO UPRR

С 11/1/2011

Year of Expenditure (YOE) Project Cost Information: **Total Project Cost Information:** 

	:=		( <del></del>			
Preliminary Engineering	\$13,426	Fund Cat	Federal	State	Local	Total
ROW Purchase:	\$0	1	\$219.200	\$54.800		\$274,000
Construction Engineering:	\$24,660	ı	Ψ219,200	Ψ3 <del>+</del> ,000		Ψ214,000
Construction Cost:	\$274,000	YOE Cost:	\$219,200	\$54,800		\$274,000
Contingencies:	\$27,400					
Indirect Costs:	\$13,919					
Total Project Cost	\$353,405					

**HARRIS** TXDOT HOUSTON DISTRICT CONSTRUCT DETENTION CHANNEL (PHASE 1 OF 2)

8170-12-004 HEMPSTEAD RD

7175 UNION PACIFIC RAILROAD UNDERPASS

WHITE OAK BAYOU

С 9/1/2011

**Total Project Cost** 

Year of Expenditure (YOE) Project Cost Information: **Total Project Cost Information:** 

-		•	` <i>'</i>			
Preliminary Engineering	\$219,395	Fund Cat	Federal	State	Local	Total
ROW Purchase:	\$223,872	2	\$2.941.952	\$735.488		\$3,677,440
Construction Engineering:	\$268.646	2	Ψ2,541,552	ψ100,400		Ψυ,υττ, του
		12	\$640,000	\$160,000		\$800,000
Construction Cost:	\$4,477,440		. ,			
Contingencies:	\$447,744	YOE Cost:	\$3,581,952	\$895,488		\$4,477,440
Indirect Costs:	\$227,454					
Total Project Cost	\$5,864,551					

# **HOUSTON-GALVESTON MPO** 2011-2014 TRANSPORTATION IMPROVEMENT PROGRAM **LANDSCAPING FY2013 PROJECTS TXDOT DISTRICT: HOUSTON**

COUNTY SPONSOR **CSJ NUMBER** STREET MPO ID FROM LIMIT SPONSOR ID TO LIMIT PHASE **LET DATE** 

Grouped by District, Statewide Program, Fiscal Year and Sorted by Street and CSJ Number

PROJECT DESCRIPTION

**INSTALL JETTY PANELS** 

FORT BEND TXDOT HOUSTON DISTRICT

1414-05-013 FM 1462

AT BRAZOS RIVER 14171

С 9/1/2012

**Total Project Cost Information:** Year of Expenditure (YOE) Project Cost Information:

Preliminary Engineering	\$54,047	Fund Cat	Federal	State	Local	Total
ROW Purchase:	\$0	1	\$882.400	\$220.600		\$1,103,000
Construction Engineering:	\$66,180	ı	\$002,400	φ220,000		\$1,103,000
Construction Cost:	\$1,103,000	YOE Cost:	\$882,400	\$220,600		\$1,103,000
Contingencies:	\$110,300					
Indirect Costs:	\$56,032					
Total Project Cost	\$1.389.559					

**HARRIS** TXDOT HOUSTON DISTRICT FM 1960

REPLACEMENT OF EMBANKMENT, ARTICULATED BLOCK

MATS, RIPRAP AND CONSTRUCTION OF TOE WALL

14174 AT MCKAY BRIDGE OVER LAKE HOUSTON

1/1/2013

1685-03-086

Total Project Cost Information: Year of Expenditure (YOE) Project Cost Information:

Total Project Cost Illiorniation	1.	real of Experiorate (10E) Project cost information.				
Preliminary Engineering	\$147,000	Fund Cat	Federal	State	Local	Total
ROW Purchase:	\$0	1	\$2,400,000	\$600.000		\$3,000,000
Construction Engineering:	\$180,000		Ψ2,400,000	Ψ000,000		ψ5,000,000
Construction Cost:	\$3,000,000	YOE Cost:	\$2,400,000	\$600,000		\$3,000,000
Contingencies:	\$300,000					
Indirect Costs:	\$152,400					
Total Project Cost	\$3,779,400					

# HOUSTON-GALVESTON MPO 2011-2014 TRANSPORTATION IMPROVEMENT PROGRAM LANDSCAPING FY2014 PROJECTS TXDOT DISTRICT: HOUSTON

COUNTY SPONSOR
CSJ NUMBER STREET
MPO ID FROM LIMIT
SPONSOR ID TO LIMIT
PHASE LET DATE

Grouped by District, Statewide Program, Fiscal Year and Sorted by Street and CSJ Number

PROJECT DESCRIPTION

HARRIS TXDOT HOUSTON DISTRICT

0912-00-314 HOUSTON REGION

13459 VA VA

C 9/1/2013

LANDSCAPING ALONG FREEWAYS & INTERCHANGES

### **Total Project Cost Information:**

Preliminary Engineering	\$0	Γ
ROW Purchase:	\$0	-
Construction Engineering:	\$0	1
Construction Cost:	\$2	
Contingencies:	\$0	
Indirect Costs:	\$0	
Total Project Cost	\$3	

Year of Expenditure	(YOE)	Project (	Cost I	nformation:
---------------------	-------	-----------	--------	-------------

Fund Cat	Federal	State	Local	Total
10	\$2			\$2
YOE Cost:	\$2			\$2

# HOUSTON-GALVESTON MPO 2011-2014 TRANSPORTATION IMPROVEMENT PROGRAM PE – PRELIMINARY ENGINEERING FY2012 PROJECTS TXDOT DISTRICT: HOUSTON

COUNTY SPONSOR
CSJ NUMBER STREET
MPO ID FROM LIMIT
SPONSOR ID TO LIMIT
SPONSOR ID TO LIMIT

Grouped by District, Statewide Program, Fiscal Year and Sorted by Street and CSJ Number

PROJECT DESCRIPTION

PHASE LET DATE

HARRIS TXDOT HOUSTON DISTRICT

NEW TRAFFIC SIGNALS

0912-00-380 VA

15076 VARIOUS LOCATIONS DISTRICTWIDE

C 9/1/2011

# **Total Project Cost Information:**

# Year of Expenditure (YOE) Project Cost Information:

Preliminary Engineering	\$86,240	Fund Cat	Federal	State	Local	Total
ROW Purchase:	\$88,000	1	\$1.408.000	\$352.000		\$1,760,000
Construction Engineering:	\$105,600	1	\$1,400,000	φ332,000		\$1,700,000
Construction Cost:	\$1,760,000	YOE Cost:	\$1,408,000	\$352,000		\$1,760,000
Contingencies:	\$176,000					
Indirect Costs:	\$89,408					
Total Project Cost	\$2,305,248					

# HOUSTON-GALVESTON MPO 2011-2014 TRANSPORTATION IMPROVEMENT PROGRAM PREVENTIVE MAINTENANCE AND REHABILITATION FY2011 PROJECTS

COUNTY SPONSOR
CSJ NUMBER STREET
MPO ID FROM LIMIT
SPONSOR ID TO LIMIT

TXDOT DISTRICT: HOUSTON

Grouped by District, Statewide Program, Fiscal Year and Sorted by Street and CSJ Number

PROJECT DESCRIPTION

PHASE LET DATE

0912-72-065

HARRIS CITY OF HOUSTON

ELLA BLVD / WHEATLEY ST

4099 GULF BANK W N-000533 LITTLE YORK W C 8/1/2011 RECONSTRUCT ELLA/WHEATLEY

#### **Total Project Cost Information:**

-	
Preliminary Engineering	\$66,248
ROW Purchase:	\$338,000
Construction Engineering:	\$81,120
Construction Cost:	\$1,352,000
Contingencies:	\$135,200
Indirect Costs:	\$68,682
Total Project Cost	\$2,041,250

Year of Expenditure (YOE) Project Cost Information:

		( . , ,			
-	Fund Cat	Federal	State	Local	Total
	10	\$1,000,000		\$250,000	\$1,250,000
	LOCAL CONT			\$102,000	\$102,000
	YOE Cost:	\$1,000,000		\$352,000	\$1,352,000

MONTGOMERY TXDOT HOUSTON DISTRICT SEAL COAT

1706-03-007 FM 1097

15069 6.257 MI N OF FM 149 (EOM)

FM 149

C 8/1/2011

# Total Project Cost Information: Year of Expenditure (YOE) Project Cost Information:

Preliminary Engineering	\$29,400
ROW Purchase:	\$150,000
Construction Engineering:	\$54,000
Construction Cost:	\$600,000
Contingencies:	\$60,000
Indirect Costs:	\$30,480
Total Project Cost	\$923.880

Fund Cat	Federal	State	Local	Total
1	\$480,000	\$120,000		\$600,000
YOE Cost:	\$480,000	\$120,000		\$600,000

PLANING, SEAL COAT & ACP OVERLAY

HARRIS TXDOT HOUSTON DISTRICT

1685-01-094 FM 1960 15050 US 290 SH 249

C 9/1/2010 **Total Project Cost Information:** 

# Year of Expenditure (YOE) Project Cost Information:

Preliminary Engineering	\$215,600
ROW Purchase:	\$1,100,000
Construction Engineering:	\$264,000
Construction Cost:	\$4,400,000
Contingencies:	\$440,000
Indirect Costs:	\$223,520
Total Project Cost	\$6,643,120

Fund Cat	Federal	State	Local	Total
1	\$3,520,000	\$880,000		\$4,400,000
YOE Cost:	\$3,520,000	\$880,000		\$4,400,000
	1	1 \$3,520,000	1 \$3,520,000 \$880,000	1 \$3,520,000 \$880,000

HARRIS TXDOT HOUSTON DISTRICT

CRACK SEAL

3058-01-006 FM 2553 15070 IH 45

SH 3 8/1/2011

C 8/1/2011

Total Project Cost Information:

#### Year of Expenditure (YOE) Project Cost Information:

<b>Total Project Cost</b>	\$143,201
Indirect Costs:	\$4,724
Contingencies:	\$9,300
Construction Cost:	\$93,000
Construction Engineering:	\$8,370
ROW Purchase:	\$23,250
Preliminary Engineering	\$4,557

_	Fund Cat	Federal	State	Local	Total
_	1	\$74,400	\$18,600		\$93,000
_	YOE Cost:	\$74,400	\$18,600		\$93,000

Houston-Galveston Area Council June 30, 2010

15051

# HOUSTON-GALVESTON MPO 2011-2014 TRANSPORTATION IMPROVEMENT PROGRAM PREVENTIVE MAINTENANCE AND REHABILITATION FY2011 PROJECTS

COUNTY SPONSOR
CSJ NUMBER STREET
MPO ID FROM LIMIT
SPONSOR ID TO LIMIT

**TXDOT DISTRICT: HOUSTON** 

Grouped by District, Statewide Program, Fiscal Year and Sorted by Street and CSJ Number

PROJECT DESCRIPTION

PHASE LET DATE

GALVESTON TXDOT HOUSTON DISTRICT 0051-09-024 FM 3005

INSTALL CROSS CULVERTS, DRIVEWAY ADJUSTMENTS,

OVERLAY AND STRIPING (PHASE 2)

SAN LUIS PASS

WEST END OF GALVESTON'S SEAWALL

C 11/1/2010

#### **Total Project Cost Information:**

#### Year of Expenditure (YOE) Project Cost Information:

			,			
Preliminary Engineering	\$147,000	Fund Cat	Federal	State	Local	Total
ROW Purchase:	\$750,000	1	\$2,400,000	\$600.000		\$3,000,000
Construction Engineering:	\$180,000	!	Ψ2, <del>4</del> 00,000	Ψ000,000		ψ3,000,000
Construction Cost:	\$3,000,000	YOE Cost:	\$2,400,000	\$600,000		\$3,000,000
Contingencies:	\$300,000					
Indirect Costs:	\$152,400					
Total Project Cost	\$4.529.400					

FORT BEND TXDOT HOUSTON DISTRICT

0838-02-019 FM 442 15057 SH 36 FM 1236

6/1/2011

#### **Total Project Cost Information:**

#### Year of Expenditure (YOE) Project Cost Information:

SEAL COAT

Preliminary Engineering	\$12,446	Fund Cat	Federal	State	Local	Total
ROW Purchase:	\$63,500	1	\$203.200	\$50.800		\$254.000
Construction Engineering:	\$22,860	'	Ψ203,200	Ψ50,000		Ψ23 <del>4</del> ,000
Construction Cost:	\$254,000	YOE Cost:	\$203,200	\$50,800		\$254,000
Contingencies:	\$25,400					
Indirect Costs:	\$12.903					

Total Project Cost \$391,109

TXDOT HOUSTON DISTRICT

BASE REPAIR, MILLING & ACP OVERLAY

0976-03-096 FM 518 15048 IH 45 FM 270 C 9/1/2010

**GALVESTON** 

**Total Project Cost Information:** 

# Year of Expenditure (YOE) Project Cost Information:

Preliminary Engineering	\$166,600	Fund Cat	Federal	State	Local	Total
ROW Purchase:	\$850,000	1	\$2,720,000	\$680.000		\$3,400,000
Construction Engineering:	\$204,000	· · · · · · · · · · · · · · · · · · ·	Ψ2,720,000	Ψ000,000		ψ3,+00,000
Construction Cost:	\$3,400,000	YOE Cost:	\$2,720,000	\$680,000		\$3,400,000
Contingencies:	\$340,000					
Indirect Costs:	\$172,720					
Total Project Cost	\$5,133,320					

HARRIS TXDOT HOUSTON DISTRICT CRACK SEAL

0111-01-090 FM 521

15063 VARIOUS LOCATIONS ON FM 521

C 8/1/2011

# **Total Project Cost Information:**

#### Year of Expenditure (YOE) Project Cost Information:

-		•	` <i>'</i>			
Preliminary Engineering	\$7,252	Fund Cat	Federal	State	Local	Total
ROW Purchase:	\$37,000	1	\$118.400	\$29.600		\$148,000
Construction Engineering:	\$13,320		Ψ110,400	Ψ25,000		Ψ1+0,000
Construction Cost:	\$148,000	YOE Cost:	\$118,400	\$29,600		\$148,000
Contingencies:	\$14,800					
Indirect Costs:	\$7,518					
Total Project Cost	\$227,890					

> **HOUSTON-GALVESTON MPO** 2011-2014 TRANSPORTATION IMPROVEMENT PROGRAM PREVENTIVE MAINTENANCE AND REHABILITATION FY2011 PROJECTS

COUNTY **SPONSOR CSJ NUMBER** STREET

**TXDOT DISTRICT: HOUSTON** 

Grouped by District, Statewide Program, Fiscal Year and Sorted by Street and CSJ Number

PROJECT DESCRIPTION

PHASE LET DATE

MPO ID

15062

SPONSOR ID

**BRAZORIA** TXDOT HOUSTON DISTRICT 1004-01-055 FM 521

ACP OVERLAY WITH HOT RUBBER ASPHALT SURFACE

**TREATMENT** 

SH 36

SAN BERNARD RIVER

С 7/1/2011

**Total Project Cost Information:** 

Year of Expenditure (YOE) Project Cost Information:

Preliminary Engineering	\$28,126
ROW Purchase:	\$143,500
Construction Engineering:	\$51,660
Construction Cost:	\$574,000
Contingencies:	\$57,400
Indirect Costs:	\$29,159
Total Project Cost	\$883,845

FROM LIMIT

TO LIMIT

Fund Cat Federal State Local Total 1 \$459,200 \$114,800 \$574,000 YOE Cost: \$459,200 \$574,000 \$114,800

TXDOT HOUSTON DISTRICT **GALVESTON** 

0912-73-172 **GALVESTON COUNTY** 

15047 VA VA

С 9/1/2010

**Total Project Cost Information:** 

Year of Expenditure (YOE) Project Cost Information:

Preliminary Engineering	\$7,350
ROW Purchase:	\$7,500
Construction Engineering:	\$13,500
Construction Cost:	\$150,000
Contingencies:	\$15,000
Indirect Costs:	\$7,620
Total Project Cost	\$200,970

	<u> </u>				
50	Fund Cat	Federal	State	Local	Total
00	1	\$120,000	\$30,000		\$150,000
00	YOE Cost:	\$120,000	\$30,000		\$150,000

CLEAN AND SEAL BRIDGE JOINTS

RE-STABILIZATION OF LITTLE WHITE OAK BAYOU

0500-03-559

**HARRIS** 

15055 AT LITTLE WHITE OAK BAYOU

TXDOT HOUSTON DISTRICT

С 2/1/2011

**Total Project Cost Information:** 

Year of Expenditure (YOE) Project Cost Information:

Preliminary Engineering	\$49,000
ROW Purchase:	\$50,000
Construction Engineering:	\$60,000
Construction Cost:	\$1,000,000
Contingencies:	\$100,000
Indirect Costs:	\$50,800
Total Project Cost	\$1,309,800

Fund Cat	Federal	State	Local	Total
1	\$800,000	\$200,000		\$1,000,000
YOE Cost:	\$800,000	\$200,000		\$1,000,000

**HARRIS** TXDOT HOUSTON DISTRICT ARMOR JOINT AND WIDE FLANGE BEAM REPAIRS

June 30, 2010

0500-03-553 IH 45 N

14130 AT PARKER & LITTLE YORK ROADS

9/1/2010

**Total Project Cost Information:** Year of Expenditure (YOE) Project Cost Information:

<u>-</u>		•	` <i>'</i>			
Preliminary Engineering	\$22,491	Fund Cat	Federal	State	Local	Total
ROW Purchase:	\$0	1	\$413.100	\$45.900		\$459,000
Construction Engineering:	\$41,310	<u>'</u>	ψ+13,100	Ψ+3,900		Ψ+39,000
Construction Cost:	\$459,000	YOE Cost:	\$413,100	\$45,900		\$459,000
Contingencies:	\$45,900					
Indirect Costs:	\$23,317					
Total Project Cost	\$592,018					

Houston-Galveston Area Council

# **HOUSTON-GALVESTON MPO** 2011-2014 TRANSPORTATION IMPROVEMENT PROGRAM PREVENTIVE MAINTENANCE AND REHABILITATION FY2011 PROJECTS

COUNTY SPONSOR **CSJ NUMBER** STREET MPO ID FROM LIMIT SPONSOR ID TO LIMIT

**TXDOT DISTRICT: HOUSTON** 

Grouped by District, Statewide Program, Fiscal Year and Sorted by Street and CSJ Number

PROJECT DESCRIPTION

PHASE LET DATE

0271-15-084 14127

TXDOT HOUSTON DISTRICT **HARRIS** 

IH 610/SH 225 INTERCHANGE

SHOULDER, GORE REPAIR AND FULL DEPTH REPAIR

С 9/1/2010

**Total Project Cost Information:** 

Year of Expenditure (YOE) Project Cost Information:

•			•	· , ,			
Preliminary En	gineering	\$63,700	Fund Cat	Federal	State	Local	Total
ROW Purchase: \$0		\$0	1	\$1.040.000	\$260.000		\$1,300,000
Construction E	ngineering:	\$78,000 =	I	Ψ1,040,000	Ψ200,000		Ψ1,300,000
Construction Cost: \$1,300,000		\$1,300,000	YOE Cost:	\$1,040,000	\$260,000		\$1,300,000
Contingencies: \$130,000		\$130,000					
Indirect Costs: \$66,040		\$66,040					
Total Project (	Cost	\$1,637,740					
HARRIS TXDOT HOUSTON DISTRICT			REMOVE PAI	INT/REPAINT (INCLU	DING LEAD PAIN	T) 6 BRIDGES	

0271-17-144 IH 610

10751 S OF WESTPARK

N OF RICHMOND

С 9/1/2010

**Total Project Cost Information:** Year of Expenditure (YOF) Project Cost Information:

		. ou. opo				
Preliminary Engineering	\$49,000	Fund Cat	Federal	State	Local	Total
ROW Purchase:	\$50,000	1		\$1.000.000		\$1,000,000
Construction Engineering:	\$60,000	I	<b></b>	\$1,000,000	<b></b>	\$1,000,000
Construction Cost:	\$1,000,000	YOE Cost:		\$1,000,000		\$1,000,000
Contingencies:	\$100,000					

Indirect Costs: \$50,800 **Total Project Cost** \$1.309.800

TXDOT HOUSTON DISTRICT

RECONSTRUCTION OF ROADWAY

RICH BOTTOM LAYER REPAIR, SEAL COAT, 1" RICH BOTTOM

LAYER OVERLAY AND 2" PERMEABLE FRICTION COURSE

IN IH 610/US 59 INTERCHANGE

0912-71-902 LONG POINT RD

15020 VA VA

**HARRIS** 

С 8/1/2011

Year of Expenditure (YOE) Project Cost Information: **Total Project Cost Information:** 

Preliminary Engineering	\$36,015	Fund Cat	Federal	State	Local	Total
ROW Purchase:	\$183,750	10	\$735.000			\$735.000
Construction Engineering:	\$66,150	10	φτ 33,000			\$733,000
Construction Cost:	\$735,000	YOE Cost:	\$735,000			\$735,000
Contingencies:	\$73,500					
Indirect Costs:	\$37,338					

\$1,131,753 **Total Project Cost** 

**HARRIS TXDOT HOUSTON DISTRICT** 0389-03-036 SH 146 15064 **FERRY ROAD** 

CHAMBERS C/L

C 8/1/2011

Total Project Cost Information:		Year of Expenditure (YOE) Project Cost Information:				
Preliminary Engineering	\$29,400	Fund Cat	Federal	State	Local	Total
ROW Purchase:	\$150,000		\$480.000	\$120.000		\$600,000
Construction Engineering:	\$54,000	-	<b>Φ400,000</b>	\$120,000		φουσ,σου
Construction Cost:	\$600,000	YOE Cost:	\$480,000	\$120,000		\$600,000
Contingencies:	\$60,000					
Indirect Costs:	\$30,480					
Total Project Cost	\$923,880					

> **HOUSTON-GALVESTON MPO** 2011-2014 TRANSPORTATION IMPROVEMENT PROGRAM PREVENTIVE MAINTENANCE AND REHABILITATION FY2011 PROJECTS

COUNTY **SPONSOR CSJ NUMBER** STREET MPO ID FROM LIMIT **TXDOT DISTRICT: HOUSTON** 

Grouped by District, Statewide Program, Fiscal Year and Sorted by Street and CSJ Number

PROJECT DESCRIPTION

PHASE LET DATE

SPONSOR ID

15065

С

TXDOT HOUSTON DISTRICT **HARRIS** 0389-13-053 SH 146

RICH BOTTOM LAYER REPAIR, SEAL COAT, 1" RICH BOTTOM LAYER OVERLAY AND 2" PERMEABLE FRICTION COURSE

**BS 146E** FERRY RD

TO LIMIT

8/1/2011 **Total Project Cost Information:** 

Year of Expenditure (YOE) Project Cost Information:

Preliminary Engineering	\$39,200
ROW Purchase:	\$200,000
Construction Engineering:	\$72,000
Construction Cost:	\$800,000
Contingencies:	\$80,000
Indirect Costs:	\$40,640
Total Project Cost	\$1,231,840

Fund Cat Federal State Local Total \$160,000 \$640,000 \$800,000 YOE Cost: \$640,000 \$160,000 \$800,000

**SEAL COAT & ACP OVERLAY** 

**BRAZORIA** TXDOT HOUSTON DISTRICT

0598-02-050 SH 288

15044 HAYES CREEK

0.35 MILES SOUTH OF FM 1462

TXDOT HOUSTON DISTRICT

9/1/2010

**Total Project Cost Information:** Year of Expenditure (YOE) Project Cost Information:

Total Project Cost	\$4,358,793
Indirect Costs:	\$146,660
Contingencies:	\$288,700
Construction Cost:	\$2,887,000
Construction Engineering:	\$173,220
ROW Purchase:	\$721,750
Preliminary Engineering	\$141,463

	Fund Cat	Federal	State	Local	Total
-	1	\$2,309,600	\$577,400		\$2,887,000
=	YOE Cost:	\$2,309,600	\$577,400		\$2,887,000

**SEAL COAT & ACP OVERLAY** 

0598-03-025 SH 288

**BRAZORIA** 

15045 0.35 MILES SOUTH OF FM 1462

> BS 288B 9/1/2010

С **Total Project Cost Information:** 

Year of Expenditure (YOE) Project Cost Information:

Preliminary Engineering	\$291,746
ROW Purchase:	\$1,488,500
Construction Engineering:	\$297,700
Construction Cost:	\$5,954,000
Contingencies:	\$595,400
Indirect Costs:	\$302,463
Total Project Cost	\$8,929,809

_	Fund Cat	Federal	State	Local	Total
-	1	\$4,763,200	\$1,190,800		\$5,954,000
-	YOE Cost:	\$4,763,200	\$1,190,800		\$5,954,000

**GALVESTON** TXDOT HOUSTON DISTRICT

BASE REPAIR AND OVERLAY

0051-04-060 SH 87 15042 **59TH STREET** SEAWALL BLVD

9/1/2010

**Total Project Cost Information:** Year of Expenditure (YOE) Project Cost Information:

Preliminary Engineering	\$224,126	Fund Cat	Federal	State	Local	Total
ROW Purchase:	\$1,143,500	1	\$3.659.200	\$914.800		\$4,574,000
Construction Engineering:	\$274,440	ı	ψ3,039,200	ψ914,000		ψ <del>4</del> ,574,000
Construction Cost:	\$4,574,000	YOE Cost:	\$3,659,200	\$914,800		\$4,574,000
Contingencies:	\$457,400					
Indirect Costs:	\$232,359					
Total Project Cost	\$6 905 825					

# HOUSTON-GALVESTON MPO 2011-2014 TRANSPORTATION IMPROVEMENT PROGRAM PREVENTIVE MAINTENANCE AND REHABILITATION FY2011 PROJECTS

COUNTY SPONSOR
CSJ NUMBER STREET
MPO ID FROM LIMIT
SPONSOR ID TO LIMIT

**TXDOT DISTRICT: HOUSTON** 

Grouped by District, Statewide Program, Fiscal Year and Sorted by Street and CSJ Number

REALIGN NB FRONTAGE ROAD

PROJECT DESCRIPTION

PHASE LET DATE

FORT BEND TXDOT HOUSTON DISTRICT 0027-12-135 US 59

15054 0.45 MI N OF WILLIAMS WAY

0.85 MI N OF WILLIAMS WAY

C 1/1/2011

**Total Project Cost Information:** 

Year of Expenditure (YOE) Project Cost Information:

Preliminary Engineering	\$18,718
ROW Purchase:	\$19,100
Construction Engineering:	\$34,380
Construction Cost:	\$382,000
Contingencies:	\$38,200
Indirect Costs:	\$19,406
Total Project Cost	\$511 804

 Fund Cat
 Federal
 State
 Local
 Total

 1
 \$305,600
 \$76,400
 -- \$382,000

 YOE Cost:
 \$305,600
 \$76,400
 -- \$382,000

OVERLAY JOINTED CONCRETE, PLANING, SHOULDERS AND

PAVEMENT MARKINGS AND SHOULDER TEXTURE

FORT BEND TXDOT HOUSTON DISTRICT

0089-09-079 US 59 S

14664 N OF WHARTON COUNTY LINE

S OF SPUR 10

C 9/1/2010

**Total Project Cost Information:** 

Year of Expenditure (YOE) Project Cost Information:

Total Project Cost	\$9,598,720
Indirect Costs:	\$325,120
Contingencies:	\$640,000
Construction Cost:	\$6,400,000
Construction Engineering:	\$320,000
ROW Purchase:	\$1,600,000
Preliminary Engineering	\$313,600

		· , ,	
tate Local Total	State	Federal	Fund Cat
000 \$6,400,000	\$1,280,000	\$5,120,000	1
000 \$6,400,000	\$1,280,000	\$5,120,000	YOE Cost:

HARRIS TXDOT HOUSTON DISTRICT ADD RAMP REVERSAL

0028-02-082 US 90

13553 SB EXIT RAMP AT FM 2100

C 12/1/2010

**Total Project Cost Information:** 

Year of Expenditure (YOE) Project Cost Information:

Preliminary Engineering	\$29,400
ROW Purchase:	\$150,000
Construction Engineering:	\$54,000
Construction Cost:	\$600,000
Contingencies:	\$60,000
Indirect Costs:	\$30,480
Total Project Cost	\$923,880

Fund Cat	Federal	State	Local	Total
1	\$480,000	\$120,000		\$600,000
YOE Cost:	\$480,000	\$120,000		\$600,000

BRAZORIA TXDOT HOUSTON DISTRICT SPALL REPAIR

0912-31-238 VA

15061 VARIOUS LOCATIONS

C 7/1/2011

Total Project Cost Information: Year of Expenditure (YOE) Project Cost Information:

-	
Preliminary Engineering	\$12,250
ROW Purchase:	\$62,500
Construction Engineering:	\$22,500
Construction Cost:	\$250,000
Contingencies:	\$25,000
Indirect Costs:	\$12,700
Total Project Cost	\$384,950

_	Fund Cat	Federal	State	Local	Total
_	1	\$200,000	\$50,000		\$250,000
-	YOE Cost:	\$200,000	\$50,000		\$250,000
_					

## HOUSTON-GALVESTON MPO 2011-2014 TRANSPORTATION IMPROVEMENT PROGRAM PREVENTIVE MAINTENANCE AND REHABILITATION FY2011 PROJECTS

COUNTY SPONSOR
CSJ NUMBER STREET
MPO ID FROM LIMIT
SPONSOR ID TO LIMIT

**TXDOT DISTRICT: HOUSTON** 

Grouped by District, Statewide Program, Fiscal Year and Sorted by Street and CSJ Number

PROJECT DESCRIPTION

PHASE LET DATE

MONTGOMERY TXDOT HOUSTON DISTRICT

CRACK SEAL AND BASE REPAIR

0912-37-208 VA

15066 VARIOUS LOCATIONS IN MONTGOMERY CO

C 8/1/2011

**Total Project Cost Information:** 

Year of Expenditure (YOE) Project Cost Information:

**CRACK SEAL** 

\$12,250	Fund Cat	Federal	State	Local	Total
\$62,500	1	000 0002	\$50,000		\$250,000
\$22,500	ı	\$200,000	φ50,000		\$250,000
\$250,000	YOE Cost:	\$200,000	\$50,000		\$250,000
\$25,000					
\$12,700					
\$384,950					
	\$62,500 \$22,500 \$250,000 \$25,000 \$12,700	\$62,500 \$22,500 \$250,000 \$25,000 \$12,700	\$62,500 \$22,500 \$250,000 \$25,000 \$12,700	\$62,500 \$22,500 \$250,000 \$25,000 \$12,700	\$62,500 \$22,500 \$250,000 \$250,000 \$12,700

WALLER TXDOT HOUSTON DISTRICT

0912-56-043 VA

15067 VARIOUS LOCATIONS IN WALLER COUNTY

C 8/1/2011

Total Project Cost Information: Year of Expenditure (YOE) Project Cost Information:

		. can or =xportant	( , ,			
Preliminary Engineering	\$12,250	Fund Cat	Federal	State	Local	Total
ROW Purchase:	\$62,500	1	\$200.000	\$50.000		\$250.000
Construction Engineering:	\$22,500		Ψ200,000	Ψ30,000		Ψ230,000
Construction Cost:	\$250,000	YOE Cost:	\$200,000	\$50,000		\$250,000
Contingencies:	\$25,000					
Indirect Costs:	\$12,700					

HARRIS TXDOT HOUSTON DISTRICT

ADMINISTRATION TO OPERATIONS BRIDGE

GENERAL MAINTENANCE FOR CENTRAL HOUSTON AREA

0912-71-589 VA

**Total Project Cost** 

15046 AT HOUSTON DISTRICT AND TRANSTAR

\$384,950

C 9/1/2010

Total Project Cost Information: Year of Expenditure (YOE) Project Cost Information:

Preliminary Engineering	\$980	Fund Cat	Federal	State	Local	Total
ROW Purchase:	\$1,000	1		\$20.000		\$20,000
Construction Engineering:	\$1,800			Ψ20,000		Ψ20,000
Construction Cost:	\$20,000	YOE Cost:		\$20,000		\$20,000
Contingencies:	\$2,000					
Indirect Costs:	\$1,016					
Total Project Cost	\$26,796					

HARRIS TXDOT HOUSTON DISTRICT

Δ ROADWAY SYSTEM

15053 VARIOUS LOCATIONS

C 12/1/2010

0912-72-116

Total Project Cost Information: Year of Expenditure (YOE) Project Cost Information:

Preliminary Engineering	\$107,800	Fund Cat	Federal	State	Local	Total
ROW Purchase:	\$550,000	1		\$2.200.000		\$2,200,000
Construction Engineering:	\$132,000	ļ .		φ2,200,000		\$2,200,000
Construction Cost:	\$2,200,000	YOE Cost:		\$2,200,000		\$2,200,000
Contingencies:	\$220,000					
Indirect Costs:	\$111,760					
Total Project Cost	\$3 321 560					

Houston-Galveston Area Council

## HOUSTON-GALVESTON MPO 2011-2014 TRANSPORTATION IMPROVEMENT PROGRAM PREVENTIVE MAINTENANCE AND REHABILITATION FY2011 PROJECTS

COUNTY SPONSOR
CSJ NUMBER STREET
MPO ID FROM LIMIT

TXDOT DISTRICT: HOUSTON

Grouped by District, Statewide Program, Fiscal Year and Sorted by Street and CSJ Number

PROJECT DESCRIPTION

PHASE LET DATE

GALVESTON TXDOT HOUSTON DISTRICT

TO LIMIT

CRACK SEAL

0912-73-146 VA

SPONSOR ID

15068 VARIOUS LOCATIONS IN GALVESTON CO.

C 8/1/2011

### **Total Project Cost Information:**

#### Year of Expenditure (YOE) Project Cost Information:

\$12.250	Fund Cat	Fadaral	Ctoto	Local	Total
	Fund Cat	Federal	State	Local	Total
	1	\$200,000	\$50,000		\$250,000
\$22,500		<u> </u>			
\$250,000	YOE Cost:	\$200,000	\$50,000		\$250,000
\$25,000					
\$12,700					
\$384,950					
	\$25,000 \$12,700	\$62,500 \$22,500 \$250,000 \$25,000 \$12,700	\$62,500 \$22,500 \$250,000 \$25,000 \$12,700	\$62,500 \$22,500 \$250,000 \$25,000 \$12,700	\$62,500 \$22,500 \$250,000 \$250,000 \$12,700

## **HOUSTON-GALVESTON MPO** 2011-2014 TRANSPORTATION IMPROVEMENT PROGRAM PREVENTIVE MAINTENANCE AND REHABILITATION FY2012 PROJECTS

COUNTY SPONSOR **CSJ NUMBER** STREET MPO ID FROM LIMIT SPONSOR ID TO LIMIT

PHASE

С

**TXDOT DISTRICT: HOUSTON** 

Grouped by District, Statewide Program, Fiscal Year and Sorted by Street and CSJ Number

PROJECT DESCRIPTION

LET DATE TXDOT HOUSTON DISTRICT FORT BEND

9/1/2011

1257-01-046 FM 1092 **US 90A** 15083 SH 6

BASE REPAIR AND OVERLAY

**Total Project Cost Information:** 

Preliminary Engineering	\$88,200
ROW Purchase:	\$450,000
Construction Engineering:	\$108,000
Construction Cost:	\$1,800,000
Contingencies:	\$180,000
Indirect Costs:	\$91,440
Total Project Cost	\$2,717,640

Year of Expenditure (YOE) Project Cost Information:

Total	Local	State	Federal	Fund Cat
\$1,800,000		\$1,800,000		1
\$1,800,000		\$1,800,000		YOE Cost:

TXDOT HOUSTON DISTRICT FORT BEND SEAL COAT

1418-03-016 FM 1489 15084 FM 1093 FM 1952 С 9/1/2011

**Total Project Cost Information:** 

#### Year of Expenditure (YOE) Project Cost Information:

-		•	· , •			
Preliminary Engineering	\$21,364	Fund Cat	Federal	State	Local	Total
ROW Purchase:	\$109,000	1		\$436.000		\$436.000
Construction Engineering:	\$39,240			Ψ+30,000		Ψ430,000
Construction Cost:	\$436,000	YOE Cost:		\$436,000		\$436,000
Contingencies:	\$43,600					
Indirect Costs:	\$22,149					

\$671,353 WALLER TXDOT HOUSTON DISTRICT SEAL COAT

1687-01-016 FM 1736 15112 US 290

**Total Project Cost** 

SOUTH OF HENSON ROAD

С 8/1/2012 **Total Project Cost Information:** 

Year of Expenditure (YOE) Project Cost Information:

-		•	` <i>'</i>			
Preliminary Engineering	\$15,141	Fund Cat	Federal	State	Local	Total
ROW Purchase:	\$77,250	1	\$247.200	\$61.800		\$309,000
Construction Engineering:	\$27,810		ΨΖ+1,200	ΨΟ1,000		ψ505,000
Construction Cost:	\$309,000	YOE Cost:	\$247,200	\$61,800		\$309,000
Contingencies:	\$30,900					
Indirect Costs:	\$15,697					
Total Project Cost	\$475,798					

**GALVESTON** TXDOT HOUSTON DISTRICT MILLING, OCST & ACP OVERLAY

1607-01-049 FM 1764 15096 SH 146

14TH STREET

2/1/2012 **Total Project Cost Information:** 

#### Year of Expenditure (YOE) Project Cost Information:

June 30, 2010

•		-	` '			
Preliminary Engineering	\$76,195	Fund Cat	Federal	State	Local	Total
ROW Purchase:	\$388,750	1		\$1.555.000		\$1,555,000
Construction Engineering:	\$93,300			Ψ1,555,666		Ψ1,000,000
Construction Cost:	\$1,555,000	YOE Cost:		\$1,555,000		\$1,555,000
Contingencies:	\$155,500					
Indirect Costs:	\$78,994					
Total Project Cost	\$2,347,739					

Houston-Galveston Area Council

PHASE

15097

## **HOUSTON-GALVESTON MPO** 2011-2014 TRANSPORTATION IMPROVEMENT PROGRAM PREVENTIVE MAINTENANCE AND REHABILITATION FY2012 PROJECTS

COUNTY **SPONSOR CSJ NUMBER** STREET MPO ID FROM LIMIT SPONSOR ID TO LIMIT

**TXDOT DISTRICT: HOUSTON** 

Grouped by District, Statewide Program, Fiscal Year and Sorted by Street and CSJ Number

MILLING, OCST & ACP OVERLAY

PROJECT DESCRIPTION

**GALVESTON** TXDOT HOUSTON DISTRICT 1607-02-021 FM 1764

WEST OF IH 45

LET DATE

CONCRETE SECTION

С 2/1/2012

**Total Project Cost Information:** 

#### Year of Expenditure (YOE) Project Cost Information:

Preliminary Engineering	\$19,061	
ROW Purchase:	\$97,250	_
Construction Engineering:	\$35,010	=
Construction Cost:	\$389,000	
Contingencies:	\$38,900	
Indirect Costs:	\$19,761	
Total Project Cost	\$598,982	

Fund Cat Federal State Local Total 1 \$311,200 \$77,800 \$389,000 YOE Cost: \$311,200 \$77,800 \$389,000

**GALVESTON** TXDOT HOUSTON DISTRICT

0686-02-025 FM 1765 15105 IH 45 FM 2004

С 7/1/2012

**Total Project Cost Information:** 

#### Year of Expenditure (YOE) Project Cost Information:

SEAL COAT

Total Project Cost	\$480,418
Indirect Costs:	\$15,850
Contingencies:	\$31,200
Construction Cost:	\$312,000
Construction Engineering:	\$28,080
ROW Purchase:	\$78,000
Preliminary Engineering	\$15,288

Fund Cat Federal State Local Total \$249,600 \$62,400 \$312,000 YOE Cost: \$249,600 \$62,400 \$312,000

TXDOT HOUSTON DISTRICT

OVERLAY, BASE REPAIR, AND SEAL COAT

1844-01-026 FM 1959 15090 W. OF IH 45

**HARRIS** 

SH 3

С 10/1/2011 **Total Project Cost Information:** 

#### Year of Expenditure (YOE) Project Cost Information:

Preliminary Engineering	\$16,023
ROW Purchase:	\$81,750
Construction Engineering:	\$29,430
Construction Cost:	\$327,000
Contingencies:	\$32,700
Indirect Costs:	\$16,612
Total Project Cost	\$503,515

Total	Local	State	Federal	Fund Cat
\$327,000		\$65,400	\$261,600	1
\$327,000		\$65,400	\$261,600	YOE Cost:

TXDOT HOUSTON DISTRICT **MONTGOMERY** 

BASE REPAIR, OCST AND HOT MIX

2744-01-028 FM 2854 15098 SH 105

SH 75 2/1/2012

**Total Project Cost Information:** 

#### Year of Expenditure (YOE) Project Cost Information:

Preliminary Engineering	\$200,900	Fund Cat	Federal	State	Local	Total
ROW Purchase:	\$1,025,000	1	\$3.280.000	\$820.000		\$4,100,000
Construction Engineering:	\$246,000	ı	ψ3,200,000	Ψ020,000		Ψ+, 100,000
Construction Cost:	\$4,100,000	YOE Cost:	\$3,280,000	\$820,000		\$4,100,000
Contingencies:	\$410,000					
Indirect Costs:	\$208,280					
Total Project Cost	\$6,190,180					

June 30, 2010 Houston-Galveston Area Council

> **HOUSTON-GALVESTON MPO** 2011-2014 TRANSPORTATION IMPROVEMENT PROGRAM PREVENTIVE MAINTENANCE AND REHABILITATION FY2012 PROJECTS

COUNTY **SPONSOR CSJ NUMBER** STREET MPO ID FROM LIMIT **TXDOT DISTRICT: HOUSTON** 

Grouped by District, Statewide Program, Fiscal Year and Sorted by Street and CSJ Number

PLANE, ACP OVERLAY AND PAVEMENT MARKINGS

PROJECT DESCRIPTION

PHASE LET DATE

SPONSOR ID

GALVESTON TXDOT HOUSTON DISTRICT

TO LIMIT

0051-09-025 FM 3005 15071 **61ST STREET** 

**END OF MAINTENANCE** 

С 9/1/2011

**Total Project Cost Information:** 

Year of Expenditure (YOE) Project Cost Information:

Total Project Cost	\$4 378 420
Indirect Costs:	\$147,320
Contingencies:	\$290,000
Construction Cost:	\$2,900,000
Construction Engineering:	\$174,000
ROW Purchase:	\$725,000
Preliminary Engineering	\$142,100

Fund Cat Federal State Local Total \$2,320,000 \$580,000 \$2,900,000 YOE Cost: \$2,320,000 \$580,000 \$2,900,000

BASE REPAIR AND OVERLAY

FORT BEND TXDOT HOUSTON DISTRICT

0543-02-062 FM 359 15108 FM 1093

WALLER C/L

С 8/1/2012

**Total Project Cost Information:** Year of Expenditure (YOE) Project Cost Information:

Total Project Cost	\$1,721,172
Indirect Costs:	\$57,912
Contingencies:	\$114,000
Construction Cost:	\$1,140,000
Construction Engineering:	\$68,400
ROW Purchase:	\$285,000
Preliminary Engineering	\$55,860

	Fund Cat	Federal	State	Local	Total
-	1	\$912,000	\$228,000		\$1,140,000
-	YOE Cost:	\$912,000	\$228,000		\$1,140,000

FORT BEND

TXDOT HOUSTON DISTRICT SEAL COAT

0527-06-018 FM 360 15099 FM 1236

VINCIK-EHLERT ROAD

С 5/1/2012

Year of Expenditure (YOE) Project Cost Information: **Total Project Cost Information:** 

Preliminary Engineering	\$15,043
ROW Purchase:	\$76,750
Construction Engineering:	\$27,630
Construction Cost:	\$307,000
Contingencies:	\$30,700
Indirect Costs:	\$15,596
Total Project Cost	\$472,719

_	Fund Cat	Federal	State	Local	Total
-	1	\$245,600	\$61,400		\$307,000
-	YOE Cost:	\$245,600	\$61,400		\$307,000

**WALLER** TXDOT HOUSTON DISTRICT ACP OVERLAY, BASE REPAIR AND WIDEN SHOULDERS

0523-02-032 FM 362

12843 1.9 MI S OF BU 290H

0.25 MIS OF DAVIS RD

9/1/2011

**Total Project Cost Information:** Year of Expenditure (YOE) Project Cost Information:

-	
Preliminary Engineering	\$243,530
ROW Purchase:	\$1,242,500
Construction Engineering:	\$298,200
Construction Cost:	\$4,970,000
Contingencies:	\$497,000
Indirect Costs:	\$252,476
Total Project Cost	\$7,503,706

Fund Cat	Federal	State	Local	Total
1	\$3,976,000	\$994,000		\$4,970,000
YOE Cost:	\$3,976,000	\$994,000		\$4,970,000
	1	1 \$3,976,000	1 \$3,976,000 \$994,000	1 \$3,976,000 \$994,000

Houston-Galveston Area Council June 30, 2010

## **HOUSTON-GALVESTON MPO** 2011-2014 TRANSPORTATION IMPROVEMENT PROGRAM PREVENTIVE MAINTENANCE AND REHABILITATION FY2012 PROJECTS

COUNTY **SPONSOR CSJ NUMBER** STREET MPO ID FROM LIMIT SPONSOR ID TO LIMIT

**TXDOT DISTRICT: HOUSTON** 

Grouped by District, Statewide Program, Fiscal Year and Sorted by Street and CSJ Number

PROJECT DESCRIPTION

SEAL COAT

PHASE LET DATE

WALLER TXDOT HOUSTON DISTRICT 0944-02-009 FM 362

15111 **GRIMES COUNTY LINE** 

FM 1488

С 8/1/2012

**Total Project Cost Information:** 

#### Year of Expenditure (YOE) Project Cost Information:

Preliminary Engineering	\$27,636	
ROW Purchase:	\$141,000	
Construction Engineering:	\$50,760	=
Construction Cost:	\$564,000	
Contingencies:	\$56,400	
Indirect Costs:	\$28,651	
Total Project Cost	\$868,447	

Fund Cat Federal State Local Total \$112,800 \$564,000 \$451,200 YOE Cost:

\$451,200 \$112,800 \$564,000

**CULVERT REPAIR GALVESTON** TXDOT HOUSTON DISTRICT

1002-02-017 FM 517

15107 WEST OF MCFARLAND **DICKINSON BAYOU** 

С 7/1/2012

#### Year of Expenditure (YOE) Project Cost Information: **Total Project Cost Information:**

Total Project Cost	\$267,960
Indirect Costs:	\$10,160
Contingencies:	\$20,000
Construction Cost:	\$200,000
Construction Engineering:	\$18,000
ROW Purchase:	\$10,000
Preliminary Engineering	\$9,800

	Fund Cat	Federal	State	Local	Total
_	1	\$160,000	\$40,000		\$200,000
_	YOE Cost:	\$160,000	\$40,000		\$200,000

**BRAZORIA** TXDOT HOUSTON DISTRICT SEAL COAT

0977-01-013 FM 522 15082 CR 842 CR 911

С 9/1/2011 **Total Project Cost Information:** 

#### Year of Expenditure (YOE) Project Cost Information:

Preliminary Engineering	\$2,940
ROW Purchase:	\$15,000
Construction Engineering:	\$5,400
Construction Cost:	\$60,000
Contingencies:	\$6,000
Indirect Costs:	\$3,048
Total Project Cost	\$92,388

_	Fund Cat	Federal	State	Local	Total
-	1		\$60,000		\$60,000
	YOE Cost:		\$60,000		\$60,000

REGRADE DITCHES AND ADJUST DRIVEWAYS

**GALVESTON** TXDOT HOUSTON DISTRICT 0978-02-054 FM 646

10845 **HL&P COOLING CANAL** 

FM 517

10/1/2011

### **Total Project Cost Information:**

#### Year of Expenditure (YOE) Project Cost Information:

-	
Preliminary Engineering	\$156,604
ROW Purchase:	\$799,000
Construction Engineering:	\$191,760
Construction Cost:	\$3,196,000
Contingencies:	\$319,600
Indirect Costs:	\$162,357
Total Project Cost	\$4,825,321

_	Fund Cat	Federal	State	Local	Total
-	1	\$2,556,800	\$639,200		\$3,196,000
-	YOE Cost:	\$2,556,800	\$639,200		\$3,196,000

June 30, 2010 Houston-Galveston Area Council

### **HOUSTON-GALVESTON MPO** 2011-2014 TRANSPORTATION IMPROVEMENT PROGRAM PREVENTIVE MAINTENANCE AND REHABILITATION FY2012 PROJECTS

COUNTY SPONSOR CSJ NUMBER STREET MPO ID FROM LIMIT SPONSOR ID TO LIMIT

**TXDOT DISTRICT: HOUSTON** 

Grouped by District, Statewide Program, Fiscal Year and Sorted by Street and CSJ Number

REGRADE DITCHES AND ADJUST DRIVEWAYS

PROJECT DESCRIPTION

PHASE LET DATE

0978-02-065

14167

GALVESTON TXDOT HOUSTON DISTRICT

> FM 646 GRAND AVE

> > TO STA 154+00 (DIVERSION CHANNEL)

С 10/1/2011

**Total Project Cost Information:** 

Year of Expenditure (YOE) Project Cost Information:

Total Project Cost	\$2 474 825
Indirect Costs:	\$99,795
Contingencies:	\$196,446
Construction Cost:	\$1,964,459
Construction Engineering:	\$117,868
ROW Purchase:	\$0
Preliminary Engineering	\$96,258

Total	Local	State	Federal	Fund Cat
\$1,964,459		\$392,892	\$1,571,567	1
\$1,964,459		\$392,892	\$1,571,567	YOE Cost:

BASE REPAIR, OCST AND OVERLAY

**GALVESTON** TXDOT HOUSTON DISTRICT

0978-02-066 FM 646 15086 FM 3436 SH 146

С 9/1/2011

**Total Project Cost Information:** 

Year of Expenditure (YOE) Project Cost Information:

Preliminary Engineering	\$14,700
ROW Purchase:	\$75,000
Construction Engineering:	\$27,000
Construction Cost:	\$300,000
Contingencies:	\$30,000
Indirect Costs:	\$15,240
Total Project Cost	\$461 940

0	Fund Cat	Federal	State	Local	Total
0	1		\$300,000		\$300,000
0	YOE Cost:		\$300,000		\$300,000

TXDOT HOUSTON DISTRICT

BASE REPAIR, OCST AND OVERLAY

3049-01-028 FM 646 15085 SH 3 FM 3436 С 9/1/2011

**GALVESTON** 

Year of Expenditure (YOE) Project Cost Information: **Total Project Cost Information:** 

Preliminary Engineering	\$78,400
ROW Purchase:	\$400,000
Construction Engineering:	\$96,000
Construction Cost:	\$1,600,000
Contingencies:	\$160,000
Indirect Costs:	\$81,280
Total Project Cost	\$2,415,680

Total	Local	State	Federal	Fund Cat
\$1,600,000		\$1,600,000		1
\$1,600,000		\$1,600,000		YOE Cost:

**GALVESTON** TXDOT HOUSTON DISTRICT

BASE REPAIR, OCST & ACP OVERLAY

3049-01-029 FM 646 15091 **GRAND AVE** 

9TH ST

10/1/2011 **Total Project Cost Information:** 

Year of Expenditure (YOE) Project Cost Information:

Preliminary Engineering	\$73,500	Fund Cat	Federal	State	Local	Total
ROW Purchase:	\$375,000	1	\$1,200,000	\$300.000		\$1,500,000
Construction Engineering:	\$90,000	ı ı	\$1,200,000	Ψ300,000		Ψ1,300,000
Construction Cost:	\$1,500,000	YOE Cost:	\$1,200,000	\$300,000		\$1,500,000
Contingencies:	\$150,000					
Indirect Costs:	\$76,200					
Total Project Cost	\$2,264,700					

Houston-Galveston Area Council

15089

## **HOUSTON-GALVESTON MPO** 2011-2014 TRANSPORTATION IMPROVEMENT PROGRAM PREVENTIVE MAINTENANCE AND REHABILITATION FY2012 PROJECTS

COUNTY **SPONSOR CSJ NUMBER** STREET MPO ID FROM LIMIT SPONSOR ID TO LIMIT

**TXDOT DISTRICT: HOUSTON** 

Grouped by District, Statewide Program, Fiscal Year and Sorted by Street and CSJ Number

PROJECT DESCRIPTION

**FULL DEPTH REPAIR** 

PHASE LET DATE

**BRAZORIA** TXDOT HOUSTON DISTRICT 1043-01-010 FM 655

FM 521

**END OF MAINTENANCE** 

С 10/1/2011

**Total Project Cost Information:** 

Year of Expenditure (YOE) Project Cost Information:

Preliminary Engineering	\$24,206
ROW Purchase:	\$123,500
Construction Engineering:	\$44,460
Construction Cost:	\$494,000
Contingencies:	\$49,400
Indirect Costs:	\$25,095
Total Project Cost	\$760,661

Fund Cat Federal State Local Total \$494,000 1 \$494,000 YOE Cost: \$494,000 \$494,000

**HARRIS** TXDOT HOUSTON DISTRICT

0508-01-331 IH 10 E 15074 AT WAYSIDE INSTALLATION OF EAST/WEST U-TURNS, CONCRETE PAVING, RETAINING WALLS, RIPRAP AND STORM SEWER

С 9/1/2011

**Total Project Cost Information:** 

Year of Expenditure (YOE) Project Cost Information:

Preliminary Engineering	\$47,383
ROW Purchase:	\$0
Construction Engineering:	\$87,030
Construction Cost:	\$967,000
Contingencies:	\$96,700
Indirect Costs:	\$49,124
Total Project Cost	\$1 247 237

_	Fund Cat	Federal	State	Local	Total
	1	\$773,600	\$193,400		\$967,000
-	YOE Cost:	\$773,600	\$193,400		\$967,000

TXDOT HOUSTON DISTRICT

MILLING, SEAL COAT, RBL, PFC AND PAVEMENT MARKINGS

0500-03-564 IH 45

**HARRIS** 

15092 N OF AIRLINE DR

N OF HB&T RR

С 11/1/2011 **Total Project Cost Information:** 

Year of Expenditure (YOE) Project Cost Information:

Indirect Costs:	\$178,867 \$5,316,006
Contingencies:	\$352,100
Construction Cost:	\$3,521,000
Construction Engineering:	\$211,260
ROW Purchase:	\$880,250
Preliminary Engineering	\$172,529

-	Fund Cat	Federal	State	Local	Total
-	1	\$2,817,000	\$704,000		\$3,521,000
-	YOE Cost:	\$2,817,000	\$704,000		\$3,521,000

**MONTGOMERY TXDOT HOUSTON DISTRICT** 

HOV LANE PAVEMENT MARKINGS

0110-04-182 IH 45 N 14109 FM 1488

HARRIS C/L

8/1/2012 **Total Project Cost Information:** 

Year of Expenditure (YOE) Project Cost Information:

			( . , ,			
Preliminary Engineering	\$98,000	Fund Cat	Federal	State	Local	Total
ROW Purchase:	\$0	1	\$1.600.000	\$400.000		\$2,000,000
Construction Engineering:	\$120,000	<u> </u>	Ψ1,000,000	Ψ+00,000		Ψ2,000,000
Construction Cost:	\$2,000,000	YOE Cost:	\$1,600,000	\$400,000		\$2,000,000
Contingencies:	\$200,000					
Indirect Costs:	\$101,600					
Total Project Cost	\$2,519,600					

June 30, 2010

## HOUSTON-GALVESTON MPO 2011-2014 TRANSPORTATION IMPROVEMENT PROGRAM PREVENTIVE MAINTENANCE AND REHABILITATION FY2012 PROJECTS

COUNTY SPONSOR
CSJ NUMBER STREET
MPO ID FROM LIMIT
SPONSOR ID TO LIMIT

**TXDOT DISTRICT: HOUSTON**Grouped by District, Statewide Program, Fiscal Year and Sorted by Street and CSJ Number

PROJECT DESCRIPTION

DRAINAGE IMPROVEMENTS

MONTGOMERY TXDOT HOUSTON DISTRICT

LET DATE

0177-14-030 LP 494

PHASE

15100 AT EVANS GULLY

C 6/1/2012

**Total Project Cost Information:** 

Year of Expenditure (YOE) Project Cost Information:

Preliminary Engineering	\$24,500
ROW Purchase:	\$25,000
Construction Engineering:	\$45,000
Construction Cost:	\$500,000
Contingencies:	\$50,000
Indirect Costs:	\$25,400
Total Project Cost	\$669,900

 Fund Cat
 Federal
 State
 Local
 Total

 1
 \$400,000
 \$100,000
 -- \$500,000

 YOE Cost:
 \$400,000
 \$100,000
 -- \$500,000

**CLEAN OUTFALL CHANNELS** 

MONTGOMERY TXDOT HOUSTON DISTRICT

0912-37-168 MONTGOMERY COUNTY

12893 VA VA

C 10/1/2011

Total Project Cost Information: Year of Expenditure (YOE) Project Cost Information:

Preliminary Engineering	\$73,500
ROW Purchase:	\$75,000
Construction Engineering:	\$90,000
Construction Cost:	\$1,500,000
Contingencies:	\$150,000
Indirect Costs:	\$76,200
Total Project Cost	\$1,964,700

	Fund Cat Federal		State	Local	Total
_	1	\$1,200,000	\$300,000		\$1,500,000
_	YOE Cost:	\$1,200,000	\$300,000		\$1,500,000

ASPHALT CONCRETE PAVEMENT OVERLAY

BASE REPAIR, ONE COURSE SURFACE TREATMENT AND

0338-04-077 SH 105 15113 LP 336

MONTGOMERY

SAN JACINTO COUNTY LINE

TXDOT HOUSTON DISTRICT

C 8/1/2012

Total Project Cost Information: Year of Expenditure (YOE) Project Cost Information:

Total Project Cost	\$6,011,420
Indirect Costs:	\$202,265
Contingencies:	\$398,160
Construction Cost:	\$3,981,600
Construction Engineering:	\$238,896
ROW Purchase:	\$995,400
Preliminary Engineering	\$195,098

Fund Cat	Federal	State	Local	Total
1	\$2,320,000	\$580,000		\$2,900,000
2	\$865,280	\$216,320		\$1,081,600
YOE Cost:	\$3,185,280	\$796,320		\$3,981,600

HARRIS TXDOT HOUSTON DISTRICT

0389-05-114 SH 146

15073 AT TAYLOR BAYOU

WRAP CRACKED BEAMS ON BRIDGE TO PREVENT FURTHER DETERIORATION

C 9/1/2011

Total Project Cost Information: Year of Expenditure (YOE) Project Cost Information:

Preliminary Engineering	\$16,219	Fund Cat	Federal	State	Local	Total
ROW Purchase:	\$16,550	1	\$264.800	\$66.200		\$331,000
Construction Engineering:	\$29,790	<u> </u>	\$204,000	\$00,200	<b></b>	\$331,000
Construction Cost:	\$331,000	YOE Cost:	\$264,800	\$66,200		\$331,000
Contingencies:	\$33,100					
Indirect Costs:	\$16,815					
Total Project Cost	\$443,474					

15095

## **HOUSTON-GALVESTON MPO** 2011-2014 TRANSPORTATION IMPROVEMENT PROGRAM PREVENTIVE MAINTENANCE AND REHABILITATION FY2012 PROJECTS

COUNTY **SPONSOR CSJ NUMBER** STREET MPO ID FROM LIMIT SPONSOR ID TO LIMIT

**TXDOT DISTRICT: HOUSTON** 

Grouped by District, Statewide Program, Fiscal Year and Sorted by Street and CSJ Number

PROJECT DESCRIPTION

SEAL COAT

PHASE LET DATE

WALLER TXDOT HOUSTON DISTRICT 0409-02-027 SH 159

BU 290 H

**BRAZOS RIVER** 

С 2/1/2012

**Total Project Cost Information:** 

Year of Expenditure (YOE) Project Cost Information:

Preliminary Engineering	\$29,302	
ROW Purchase:	\$149,500	-
Construction Engineering:	\$53,820	=
Construction Cost:	\$598,000	
Contingencies:	\$59,800	
Indirect Costs:	\$30,378	
Total Project Cost	\$920,800	

Fund Cat Federal State Local Total \$478,400 1 \$119,600 \$598,000 YOE Cost: \$478,400 \$119,600 \$598,000

DRAINAGE IMPROVEMENTS (PHASE V) **HARRIS** TXDOT HOUSTON DISTRICT

0051-02-091 SH<sub>3</sub>

12870 HORSEPEN BAYOU (500' N OF FM 2351)

GALVESTON C/L

С 8/1/2012

**Total Project Cost Information:** Year of Expenditure (YOE) Project Cost Information:

Total Project Cost	\$1,309,800
Indirect Costs:	\$50,800
Contingencies:	\$100,000
Construction Cost:	\$1,000,000
Construction Engineering:	\$60,000
ROW Purchase:	\$50,000
Preliminary Engineering	\$49,000

		<u> </u>			
0	Fund Cat	Federal	State	Local	Total
ว า	1	\$800,000	\$200,000		\$1,000,000
)	YOE Cost:	\$800,000	\$200,000		\$1,000,000

**BRAZORIA** TXDOT HOUSTON DISTRICT INSTALL 48" RCP AND PLUG AND FILL EXISTING 48"RCP

0586-01-063 SH 332

15075 AT 3300 FT N OF INTRACOASTAL CANAL

С 9/1/2011

Year of Expenditure (YOE) Project Cost Information: **Total Project Cost Information:** 

Preliminary Engineering	\$9,996
ROW Purchase:	\$51,000
Construction Engineering:	\$18,360
Construction Cost:	\$204,000
Contingencies:	\$20,400
Indirect Costs:	\$10,363
Total Project Cost	\$314,119

_	Fund Cat	Federal	State	Local	Total
-	1	\$163,200	\$40,800		\$204,000
-	YOE Cost:	\$163,200	\$40,800		\$204,000

TXDOT HOUSTON DISTRICT

ACP OVERLAY (IN SECTIONS)

SH 36 0912-31-239 15080 VA VA

**BRAZORIA** 

9/1/2011

**Total Project Cost Information:** Year of Expenditure (YOE) Project Cost Information:

			, ,			
Preliminary Engineering	\$490,000	Fund Cat	Federal	State	Local	Total
ROW Purchase:	\$2,500,000	1	\$8.000.000	\$2.000.000		\$10.000.000
Construction Engineering:	\$500,000	ı	ψο,οοο,οοο	Ψ <b>2</b> ,000,000		\$10,000,000
Construction Cost:	\$10,000,000	YOE Cost:	\$8,000,000	\$2,000,000		\$10,000,000
Contingencies:	\$1,000,000					
Indirect Costs:	\$508,000					
Total Project Cost	\$14,998,000					

June 30, 2010

## HOUSTON-GALVESTON MPO 2011-2014 TRANSPORTATION IMPROVEMENT PROGRAM PREVENTIVE MAINTENANCE AND REHABILITATION FY2012 PROJECTS

COUNTY SPONSOR
CSJ NUMBER STREET
MPO ID FROM LIMIT
SPONSOR ID TO LIMIT

TXDOT DISTRICT: HOUSTON

Grouped by District, Statewide Program, Fiscal Year and Sorted by Street and CSJ Number

BASE REPAIR, SEAL COAT & ACP OVERLAY

BASE REPAIR, OCST AND HOT MIX

PROJECT DESCRIPTION

PHASE LET DATE

GALVESTON TXDOT HOUSTON DISTRICT 0192-04-102 SH 6

SH 6 FM 1764

**BRAZORIA COUNTY LINE** 

C 7/1/2012

15104

**Total Project Cost Information:** 

Year of Expenditure (YOE) Project Cost Information:

· · · · · · · · · · · · · · · · · · ·			,			
Preliminary Engineering	\$98,000	Fund Cat	Federal	State	Local	Total
ROW Purchase:	\$500,000	1	\$1,600,000	\$400.000		\$2,000,000
Construction Engineering:	\$120,000	ı	ψ1,000,000	Ψ+00,000		\$2,000,000
Construction Cost:	\$2,000,000	YOE Cost:	\$1,600,000	\$400,000		\$2,000,000
Contingencies:	\$200,000					
Indirect Costs:	\$101,600					
Total Project Cost	\$3,019,600					

MONTGOMERY TXDOT HOUSTON DISTRICT

0720-05-006 SP 149 15110 FM 149

FM 1488

C 8/1/2012

Total Project Cost Information:

Year of Expenditure (YOE) Project Cost Information:

rotai i roject oost iiioiiiiatioii.		real of Expendit		ot illiorillation.		
Preliminary Engineering	\$13,720	Fund Cat	Federal	State	Local	Total
ROW Purchase:	\$70,000	1	\$224.000	\$56.000		\$280.000
Construction Engineering:	\$25,200		ΨΖΖΨ,000	Ψου,υου		Ψ200,000
Construction Cost:	\$280,000	YOE Cost:	\$224,000	\$56,000		\$280,000
Contingencies:	\$28,000					
Indirect Costs:	\$14,224					

Total Project Cost\$431,144HARRISTXDOT HOUSTON DISTRICT

TXDOT HOUSTON DISTRICT
TXDOT HOUSTON DISTRICT

\$1,889,700

14136 VARIOUS LOCATIONS DISTRICTWIDE

C 9/1/2011

0912-00-283

**Total Project Cost Information:** 

Year of Expenditure (YOE) Project Cost Information:

Preliminary Engineering	\$73,500	Fund Cat	Federal	State	Local	Total
ROW Purchase:	\$0	1	\$1,200,000	\$300.000		\$1.500.000
Construction Engineering:	\$90,000		\$1,200,000	Ψ300,000		ψ1,500,000
Construction Cost:	\$1,500,000	YOE Cost:	\$1,200,000	\$300,000		\$1,500,000
Contingencies:	\$150,000					
Indirect Costs:	\$76,200					

HARRIS TXDOT HOUSTON DISTRICT

EXIT RAMP RELOCATION

TSM MAINTENANCE

0177-06-080 US 59 15072 AT FM 1960

C 9/1/2011

**Total Project Cost** 

Total Project Cost Information: Year of Expenditure (YOE) Project Cost Information:

Preliminary Engineering	\$39,200	Fund Cat	Federal	State	Local	Total
ROW Purchase:	\$200,000	1	\$640.000	\$160.000		\$800.000
Construction Engineering:	\$72,000	I	φ0 <del>4</del> 0,000	\$100,000		\$600,000
Construction Cost:	\$800,000	YOE Cost:	\$640,000	\$160,000		\$800,000
Contingencies:	\$80,000					
Indirect Costs:	\$40,640					
Total Project Cost	\$1 231 840					

## **HOUSTON-GALVESTON MPO** 2011-2014 TRANSPORTATION IMPROVEMENT PROGRAM PREVENTIVE MAINTENANCE AND REHABILITATION FY2012 PROJECTS

COUNTY **SPONSOR CSJ NUMBER** STREET MPO ID FROM LIMIT SPONSOR ID TO LIMIT PHASE LET DATE

**TXDOT DISTRICT: HOUSTON** 

Grouped by District, Statewide Program, Fiscal Year and Sorted by Street and CSJ Number

PROJECT DESCRIPTION

STRUCTURAL REPAIR

TXDOT HOUSTON DISTRICT **HARRIS** 

0912-00-404

VARIOUS LOCATIONS 15093

REPAIR OF BRIDGE APPROACHES

С 11/1/2011

**Total Project Cost Information:** 

Year of Expenditure (YOE) Project Cost Information:

Preliminary Engineering	\$98,000	Fund Cat	Federal	State	Local	Total
ROW Purchase:	\$100,000	1	\$1,600,000	\$400.000		\$2,000,000
Construction Engineering:	\$120,000 =	ı	Ψ1,000,000	Ψ+00,000		Ψ2,000,000
Construction Cost:	\$2,000,000	YOE Cost:	\$1,600,000	\$400,000		\$2,000,000
Contingencies:	\$200,000					
Indirect Costs:	\$101,600					
Total Project Cost	\$2,619,600					

**BRAZORIA** TXDOT HOUSTON DISTRICT

0912-31-235 VA

15079 **VARIOUS LOCATIONS** 

С 9/1/2011

**Total Project Cost Information:** Year of Expenditure (YOE) Project Cost Information:

\$384,950

			, ,			
Preliminary Engineering	\$12,250	Fund Cat	Federal	State	Local	Total
ROW Purchase:	\$62,500	1	\$200.000	\$50.000		\$250,000
Construction Engineering:	\$22,500	'	Ψ200,000	Ψου,υου		Ψ230,000
Construction Cost:	\$250,000	YOE Cost:	\$200,000	\$50,000		\$250,000
Contingencies:	\$25,000					
Indirect Costs:	\$12,700					

**HARRIS** TXDOT HOUSTON DISTRICT

0912-72-117

**Total Project Cost** 

15094 **VARIOUS LOCATIONS**  REPLACEMENT OF VIA'S THROUGHOUT CENTRAL HOUSTON

OFFICE MAINTENANCE AREA

С 11/1/2011

**Total Project Cost Information:** 

Year of Expenditure (YOE) Project Cost Information:

Preliminary Engineering	\$137,935	Fund Cat	Federal	State	Local	Total
ROW Purchase:	\$0	1	\$2.252.000	\$563.000		\$2,815,000
Construction Engineering:	\$168,900	ı ı	Ψ2,232,000	Ψ303,000		Ψ2,013,000
Construction Cost:	\$2,815,000	YOE Cost:	\$2,252,000	\$563,000		\$2,815,000
Contingencies:	\$281,500					
Indirect Costs:	\$143,002					
Total Project Cost	\$3,546,337					

**HARRIS** TXDOT HOUSTON DISTRICT

0912-72-180

15087 **VARIOUS LOCATIONS**  SHOULDER & GORE REPAIR, GRADING, FULL DEPTH REPAIR, BRIDGE REPAIR, SLOPE REPAIR, ARMOUR JOINT REPAIR,

MSC WORK

10/1/2011

**Total Project Cost Information:** Year of Expenditure (YOE) Project Cost Information:

Preliminary Engineering	\$110,250	Fund Cat	Federal	State	Local	Total
ROW Purchase:	\$562,500	1		\$2.250.000		\$2,250,000
Construction Engineering:	\$135,000	ı		Ψ2,230,000		Ψ2,230,000
Construction Cost:	\$2,250,000	YOE Cost:		\$2,250,000		\$2,250,000
Contingencies:	\$225,000					
Indirect Costs:	\$114,300					
Total Project Cost	\$3,397,050					

June 30, 2010 Houston-Galveston Area Council

## HOUSTON-GALVESTON MPO 2011-2014 TRANSPORTATION IMPROVEMENT PROGRAM PREVENTIVE MAINTENANCE AND REHABILITATION FY2012 PROJECTS

COUNTY SPONSOR
CSJ NUMBER STREET
MPO ID FROM LIMIT

**TXDOT DISTRICT: HOUSTON** 

Grouped by District, Statewide Program, Fiscal Year and Sorted by Street and CSJ Number

PROJECT DESCRIPTION

PHASE LET DATE

HARRIS TXDOT HOUSTON DISTRICT

TO LIMIT

SHOULDER, FULL DEPTH AND BRIDGE DECK REPAIR

June 30, 2010

0912-72-213 VA

SPONSOR ID

15088 VAR LOCATIONS IN CENTRAL HOUSTON

C 10/1/2011

**Total Project Cost Information:** 

Year of Expenditure (YOE) Project Cost Information:

· · · · · · · · · · · · · · · · · · ·			, ,			
Preliminary Engineering	\$140,140	Fund Cat	Federal	State	Local	Total
ROW Purchase:	\$715,000	1	\$2,288,000	\$572.000		\$2,860,000
Construction Engineering:	\$171,600	<u> </u>	\$2,200,000	φ372,000		\$2,800,000
Construction Cost:	\$2,860,000	YOE Cost:	\$2,288,000	\$572,000		\$2,860,000
Contingencies:	\$286,000					
Indirect Costs:	\$145,288					
Total Project Cost	\$4,318,028					

HARRIS TXDOT HOUSTON DISTRICT

CRACK SEAL

0912-72-240 VA

15081 VA LOCATIONS IN WEST HARRIS

C 9/1/2011

Total Project Cost Information: Year of Expenditure (YOE) Project Cost Information:

Preliminary Engineering	\$12,250	Fund Cat	Federal	State	Local	Total
ROW Purchase:	\$62,500	1	\$200.000	\$50.000		\$250,000
Construction Engineering:	\$22,500	<u>'</u>	Ψ200,000	Ψ30,000		Ψ230,000
Construction Cost:	\$250,000	YOE Cost:	\$200,000	\$50,000		\$250,000
Contingencies:	\$25,000					
Indirect Costs:	\$12,700					
Total Project Cost	\$384,950					

## **HOUSTON-GALVESTON MPO** 2011-2014 TRANSPORTATION IMPROVEMENT PROGRAM PREVENTIVE MAINTENANCE AND REHABILITATION FY2013 PROJECTS

COUNTY **SPONSOR** CSJ NUMBER STREET MPO ID FROM LIMIT SPONSOR ID TO LIMIT PHASE LET DATE

**TXDOT DISTRICT: HOUSTON** 

Grouped by District, Statewide Program, Fiscal Year and Sorted by Street and CSJ Number

PROJECT DESCRIPTION

TXDOT HOUSTON DISTRICT **MONTGOMERY** 

1259-02-020 FM 1097 15141 SH 75

WALKER C/L

С 2/1/2013 **Total Project Cost Information:**  BASE REPAIR, OCST & ACP OVERLAY

#### Year of Expenditure (YOE) Project Cost Information:

Preliminary Engineering	\$88,200
ROW Purchase:	\$450,000
Construction Engineering:	\$108,000
Construction Cost:	\$1,800,000
Contingencies:	\$180,000
Indirect Costs:	\$91,440
Total Project Cost	\$2 717 640

Fund Cat Federal State Local Total \$1,800,000 1 \$1,440,000 \$360,000 YOE Cost: \$1,440,000 \$360,000 \$1,800,000

BASE REPAIR AND OCST AND HOT MIX

TXDOT HOUSTON DISTRICT MONTGOMERY

1986-01-061 FM 1314 15128 SH 105 SH 242

С 9/1/2012

**Total Project Cost Information:** 

Year of Expenditure (YOE) Project Cost Information:

Preliminary Engineering	\$127,400
ROW Purchase:	\$650,000
Construction Engineering:	\$156,000
Construction Cost:	\$2,600,000
Contingencies:	\$260,000
Indirect Costs:	\$132,080
Total Project Cost	\$3,925,480

	<u> </u>				
)	Fund Cat	Federal	State	Local	Total
_	1	\$2,080,000	\$520,000		\$2,600,000
-	YOE Cost:	\$2,080,000	\$520,000		\$2,600,000
_					

RAISE APPROACH (WEST SIDE)

1062-01-026 FM 1485

MONTGOMERY

14170 AT EAST FORK SAN JACINTO RIVER

TXDOT HOUSTON DISTRICT

С 9/1/2012

**Total Project Cost Information:** 

#### Year of Expenditure (YOE) Project Cost Information:

Preliminary Engineering	\$127,645
ROW Purchase:	\$0
Construction Engineering:	\$156,300
Construction Cost:	\$2,605,000
Contingencies:	\$260,500
Indirect Costs:	\$132,334
Total Project Cost	\$3,281,779

_	Fund Cat	Federal	State	Local	Total
-	1	\$2,084,000	\$521,000		\$2,605,000
- -	YOE Cost:	\$2,084,000	\$521,000		\$2,605,000

TXDOT HOUSTON DISTRICT **MONTGOMERY** 

BASE REPAIR, OCST & ACP OVERLAY

0523-08-011 FM 1488 15136 WALLER C/L

FM 1774 2/1/2013

**Total Project Cost Information:** 

Year of Expenditure (YOE) Project Cost Information:

rotar rojout Goot milorinatio	•••	rour or Exponent	(	ot iiiioiiiiatioiii		
Preliminary Engineering	\$44,100	Fund Cat	Federal	State	Local	Total
ROW Purchase:	\$225,000	1	\$720.000	\$180.000		\$900,000
Construction Engineering:	\$81,000	ļ	Ψ120,000	Ψ100,000		ψ900,000
Construction Cost:	\$900,000	YOE Cost:	\$720,000	\$180,000		\$900,000
Contingencies:	\$90,000					
Indirect Costs:	\$45,720					
Total Project Cost	\$1,385,820					

June 30, 2010

## **HOUSTON-GALVESTON MPO** 2011-2014 TRANSPORTATION IMPROVEMENT PROGRAM PREVENTIVE MAINTENANCE AND REHABILITATION FY2013 PROJECTS

COUNTY SPONSOR **CSJ NUMBER** STREET MPO ID FROM LIMIT SPONSOR ID TO LIMIT

**TXDOT DISTRICT: HOUSTON** Grouped by District, Statewide Program, Fiscal Year and Sorted by Street and CSJ Number

PROJECT DESCRIPTION

PHASE LET DATE

TXDOT HOUSTON DISTRICT **MONTGOMERY** 

2/1/2013

BASE REPAIR, OCST & ACP OVERLAY

Local

Total \$1,000,000 \$1,000,000

0523-09-019 FM 1488 15138 FM 1774 FM 149 С

**Total Project Cost Information:** 

Year of Expenditure (YOE) Project Cost Information:

Preliminary Engineering	\$49,000	Fund Cat	Federal	State	I
ROW Purchase:	\$250,000	1	\$800.000	\$200.000	
Construction Engineering:	\$60,000	l l	φουυ,υυυ	φ200,000	
Construction Cost:	\$1,000,000	YOE Cost:	\$800,000	\$200,000	
Contingencies:	\$100,000				
Indirect Costs:	\$50,800				
Total Project Cost	\$1.509.800				

MONTGOMERY TXDOT HOUSTON DISTRICT BASE REPAIR, OCST & ACP OVERLAY

0523-10-040 FM 1488 15139 FM 149 **MOSTYN** 

С 2/1/2013

Year of Expenditure (YOE) Project Cost Information: **Total Project Cost Information:** 

			, ,			
Preliminary Engineering	\$24,500	Fund Cat	Federal	State	Local	Total
ROW Purchase:	\$125,000	1	\$400.000	\$100.000		\$500.000
Construction Engineering:	\$45,000	'	Ψ+00,000	ψ100,000		ψ500,000
Construction Cost:	\$500,000	YOE Cost:	\$400,000	\$100,000		\$500,000
Contingencies:	\$50,000					
Indirect Costs:	\$25,400					

MONTGOMERY TXDOT HOUSTON DISTRICT

\$769,900

0720-02-078 FM 149 15150 SH 105

**Total Project Cost** 

KEENAN CUTOFF RD

С 4/1/2013 SEAL COAT

Total Project Cost Information:		Year of Expenditure (YOE) Project Cost Information:				
Preliminary Engineering	\$26,950	Fund Cat	Federal	State	Local	Total
ROW Purchase:	\$137,500		\$440.000	\$110.000		\$550,000
Construction Engineering:	\$49,500		\$440,000	\$110,000	<b></b>	\$550,000
Construction Cost:	\$550,000	YOE Cost:	\$440,000	\$110,000		\$550,000
Contingencies:	\$55,000					
Indirect Costs:	\$27,940					
Total Project Cost	\$846.890					

**WALLER** TXDOT HOUSTON DISTRICT SEAL COAT

1687-02-009 FM 1736 15142 SH 6 FM 1488 2/1/2013

**Total Project Cost Information:** 

Year of Expenditure (YOE) Project Cost Information:

· · · · · · · · · · · · · · · · · · ·						
Preliminary Engineering	\$37,779	Fund Cat	Federal	State	Local	Total
ROW Purchase:	\$192,750	1		\$771.000		\$771,000
Construction Engineering:	\$69,390			Ψ111,000		Ψ771,000
Construction Cost:	\$771,000	YOE Cost:		\$771,000		\$771,000
Contingencies:	\$77,100					
Indirect Costs:	\$39,167					
Total Project Cost	\$1,187,186					

Houston-Galveston Area Council

## **HOUSTON-GALVESTON MPO** 2011-2014 TRANSPORTATION IMPROVEMENT PROGRAM PREVENTIVE MAINTENANCE AND REHABILITATION FY2013 PROJECTS

COUNTY **SPONSOR CSJ NUMBER** STREET MPO ID FROM LIMIT SPONSOR ID TO LIMIT PHASE LET DATE

**TXDOT DISTRICT: HOUSTON** 

Grouped by District, Statewide Program, Fiscal Year and Sorted by Street and CSJ Number

PROJECT DESCRIPTION

TXDOT HOUSTON DISTRICT WALLER

1745-01-019 FM 1887 SH 159 15154 FM 359 С 4/1/2013 **ACP OVERLAY** 

**Total Project Cost Information:** 

\$142,100 Preliminary Engineering **ROW Purchase:** \$725,000 Construction Engineering: \$174,000 Construction Cost: \$2,900,000 Contingencies: \$290,000 Indirect Costs: \$147,320 \$4,378,420 **Total Project Cost** 

Year of Expenditure (YOE) Project Cost Information:

Fund Cat Federal State Local Total 1 \$2,320,000 \$580,000 \$2,900,000 YOE Cost: \$2,320,000 \$580,000 \$2,900,000

TXDOT HOUSTON DISTRICT BASE REPAIR, OCST & ACP OVERLAY

1912-01-019 FM 2090 15143 FM 3083

MONTGOMERY

С

US 59 2/1/2013

**Total Project Cost Information:** 

Year of Expenditure (YOE) Project Cost Information:

Preliminary Engineering \$137,200 **ROW Purchase:** \$700,000 Construction Engineering: \$168,000 Construction Cost: \$2,800,000 Contingencies: \$280,000 Indirect Costs: \$142,240 \$4,227,440

**Fund Cat** Federal State Local Total \$2,240,000 \$560,000 \$2,800,000 YOE Cost: \$2,240,000 \$560,000 \$2,800,000

**Total Project Cost** 

TXDOT HOUSTON DISTRICT

BASE REPAIR, OCST AND HOT MIX

2325-01-015 FM 2432 15147 SH 75 FM 1484 С 3/1/2013

MONTGOMERY

**Total Project Cost Information:** 

Year of Expenditure (YOE) Project Cost Information:

Preliminary Engineering	\$58,800
ROW Purchase:	\$300,000
Construction Engineering:	\$72,000
Construction Cost:	\$1,200,000
Contingencies:	\$120,000
Indirect Costs:	\$60,960
Total Project Cost	\$1.811.760

Fund Cat	Federal	State	Local	Total
1	\$960,000	\$240,000		\$1,200,000
YOE Cost:	\$960,000	\$240,000		\$1,200,000

TXDOT HOUSTON DISTRICT WALLER

2/1/2013

SEAL COAT

3051-01-007 FM 2979 15144 SH<sub>6</sub> FM 362

**Total Project Cost Information:** 

Year of Expenditure (YOE) Project Cost Information:

Preliminary Engineering	\$63,700	Fund Cat	Federal	State	Local	Total
ROW Purchase:	\$325,000	1		\$1.300.000		\$1,300,000
Construction Engineering:	\$78,000	Į į	<b></b>	\$1,300,000		\$1,300,000
Construction Cost:	\$1,300,000	YOE Cost:		\$1,300,000		\$1,300,000
Contingencies:	\$130,000					
Indirect Costs:	\$66,040					
Total Project Cost	\$1.962.740					

HOUSTON-GALVESTON MPO 2011-2014 TRANSPORTATION IMPROVEMENT PROGRAM PREVENTIVE MAINTENANCE AND REHABILITATION FY2013 PROJECTS

COUNTY SPONSOR
CSJ NUMBER STREET
MPO ID FROM LIMIT
SPONSOR ID TO LIMIT

PHASE

TXDOT DISTRICT: HOUSTON

Grouped by District, Statewide Program, Fiscal Year and Sorted by Street and CSJ Number

PROJECT DESCRIPTION

**ACP OVERLAY** 

WALLER TXDOT HOUSTON DISTRICT

LET DATE

3445-01-007 FM 3346 15158 SH 159 FM 359 C 5/1/2013

**Total Project Cost Information:** 

Year of Expenditure (YOE) Project Cost Information:

 Preliminary Engineering
 \$43,218

 ROW Purchase:
 \$220,500

 Construction Engineering:
 \$79,380

 Construction Cost:
 \$882,000

 Contingencies:
 \$88,200

 Indirect Costs:
 \$44,806

 Total Project Cost
 \$1,358,104

 Fund Cat
 Federal
 State
 Local
 Total

 1
 -- \$882,000
 -- \$882,000

 YOE Cost:
 -- \$882,000
 -- \$882,000

BASE REPAIR, MILLING & ACP OVERLAY

GALVESTON TXDOT HOUSTON DISTRICT

0976-03-097 FM 518 15153 W OF FM 2351 WINDING WAY DR

C 4/1/2013

**Total Project Cost Information:** 

Year of Expenditure (YOE) Project Cost Information:

Preliminary Engineering	\$30,184
ROW Purchase:	\$154,000
Construction Engineering:	\$55,440
Construction Cost:	\$616,000
Contingencies:	\$61,600
Indirect Costs:	\$31,293
Total Project Cost	\$948.517

Fund Cat	Federal	State	Local	Total
1		\$616,000		\$616,000
YOE Cost:		\$616,000		\$616,000

\$948,517

1004-01-054 FM 524 15157 FM 521

**BRAZORIA** 

ASHBY WILSON ROAD

TXDOT HOUSTON DISTRICT

C 5/1/2013 **Total Project Cost Information:** 

Year of Expenditure (YOE) Project Cost Information:

SEAL COAT

-	
Preliminary Engineering	\$12,740
ROW Purchase:	\$65,000
Construction Engineering:	\$23,400
Construction Cost:	\$260,000
Contingencies:	\$26,000
Indirect Costs:	\$13,208
Total Project Cost	\$400,348

-	Fund Cat	Federal	State	Local	Total
-	1	\$208,000	\$52,000		\$260,000
	YOE Cost:	\$208,000	\$52,000		\$260,000

MONTGOMERY TXDOT HOUSTON DISTRICT PAVEMENT MARKINGS

0110-04-187 IH 45

15116 HARRIS COUNTY LINE

SH 242 9/1/2012

Total Project Cost Information:

Year of Expenditure (YOE) Project Cost Information:

Preliminary Engineering	\$24,500	Fund Cat	Federal	State	Local	Total
ROW Purchase:	\$0	1	\$400.000	\$100.000		\$500,000
Construction Engineering:	\$45,000	ı	\$400,000	φ100,000		\$300,000
Construction Cost:	\$500,000	YOE Cost:	\$400,000	\$100,000		\$500,000
Contingencies:	\$50,000					
Indirect Costs:	\$25,400					
Total Project Cost	\$644,900					

Houston-Galveston Area Council

## **HOUSTON-GALVESTON MPO** 2011-2014 TRANSPORTATION IMPROVEMENT PROGRAM PREVENTIVE MAINTENANCE AND REHABILITATION FY2013 PROJECTS

COUNTY **SPONSOR CSJ NUMBER** STREET MPO ID FROM LIMIT SPONSOR ID TO LIMIT

**TXDOT DISTRICT: HOUSTON** 

Grouped by District, Statewide Program, Fiscal Year and Sorted by Street and CSJ Number

PROJECT DESCRIPTION

PHASE LET DATE

TXDOT HOUSTON DISTRICT **HARRIS** 0110-05-117 IH 45

REPLACE EXISTING TWLTL WITH RAISED MEDIAN, CURB AND

15117 AT LOUETTA

С 9/1/2012

**Total Project Cost Information:** 

Year of Expenditure (YOE) Project Cost Information:

Total 1 Tojobi Goot Information.						
Preliminary Engineering	\$12,250	Fund Cat	Federal	State	Local	Total
ROW Purchase:	\$62,500	1	\$200.000	\$50.000		\$250,000
Construction Engineering:	\$22,500	I	Ψ200,000	Ψ50,000		Ψ230,000
Construction Cost:	\$250,000	YOE Cost:	\$200,000	\$50,000		\$250,000
Contingencies:	\$25,000					
Indirect Costs:	\$12,700					
Total Project Cost	\$384,950					

**HARRIS** TXDOT HOUSTON DISTRICT **EXIT RAMP RELOCATION** 

0110-06-131 IH 45

15132 NB AT GULFBANK

С 12/1/2012

Year of Expenditure (YOE) Project Cost Information: **Total Project Cost Information:** 

•		•	` , ,			
Preliminary Engineering	\$49,000	Fund Cat	Federal	State	Local	Total
ROW Purchase:	\$250,000	1	\$800.000	\$200.000		\$1,000,000
Construction Engineering:	\$60,000	<u>'</u>	φουσ,σοσ	φ200,000		\$1,000,000
Construction Cost:	\$1,000,000	YOE Cost:	\$800,000	\$200,000		\$1,000,000
Contingencies:	\$100,000					

Indirect Costs: \$50,800 **Total Project Cost** \$1,509,800

TXDOT HOUSTON DISTRICT

MISCELLANEOUS DRAINAGE REPAIRS

0912-72-136 IH 45, US 59 AND SH 249

14158 VA

**HARRIS** 

VA

С 9/1/2012

Total Project Cost Information:	Year of Expenditure (YOE) Project Cost Information:					
Preliminary Engineering	\$46,550	Fund Cat	Federal	State	Local	Total
ROW Purchase:	\$0	1		\$950.000		\$950.000
Construction Engineering:	\$85,500	Į.	<b></b>	φ950,000		\$950,000
Construction Cost:	\$950,000	YOE Cost:		\$950,000		\$950,000
Contingencies:	\$95,000					
Indirect Costs:	\$48 260					

**HARRIS** TXDOT HOUSTON DISTRICT SEAL RETAINING WALL JOINTS ON SB FRONTAGE ROAD

0271-17-154 IH 610 15118 **WESTPARK** 

9/1/2012

**Total Project Cost** 

**Total Project Cost Information:** Year of Expenditure (YOE) Project Cost Information:

\$1,225,310

-		•	` <i>'</i>			
Preliminary Engineering	\$9,800	Fund Cat	Federal	State	Local	Total
ROW Purchase:	\$50,000	1	\$160.000	\$40.000		\$200,000
Construction Engineering:	\$18,000	·	Ψ100,000	Ψ+0,000		Ψ200,000
Construction Cost:	\$200,000	YOE Cost:	\$160,000	\$40,000		\$200,000
Contingencies:	\$20,000					
Indirect Costs:	\$10,160					
Total Project Cost	\$307,960					

June 30, 2010 Houston-Galveston Area Council

## HOUSTON-GALVESTON MPO 2011-2014 TRANSPORTATION IMPROVEMENT PROGRAM PREVENTIVE MAINTENANCE AND REHABILITATION FY2013 PROJECTS

COUNTY SPONSOR
CSJ NUMBER STREET
MPO ID FROM LIMIT
SPONSOR ID TO LIMIT

**TXDOT DISTRICT: HOUSTON**Grouped by District, Statewide Program, Fiscal Year and Sorted by Street and CSJ Number

PROJECT DESCRIPTION

REPAIR RIPRAP

HARRIS TXDOT HOUSTON DISTRICT

0981-01-106 NASA 1

PHASE

15131 AT MUD LAKE & CLEAR LAKE BRIDGE

LET DATE

C 11/1/2012

#### Total Project Cost Information: Year of Expenditure (YOE) Project Cost Information:

Preliminary Engineering	\$93,100	Fund Cat	Federal	State	Local	Total
ROW Purchase:	\$475,000	1	¢4 520 000			£1 000 000
Construction Engineering:	\$114,000	Į.	\$1,520,000	\$380,000		\$1,900,000
Construction Cost:	\$1,900,000	YOE Cost:	\$1,520,000	\$380,000		\$1,900,000
Contingencies:	\$190,000					
Indirect Costs:	\$96,520					
Total Project Cost	\$2,868,620					

MONTGOMERY TXDOT HOUSTON DISTRICT BASE & ASPHALT REPAIR, OCST AND HOT MIX

\$2,566,660

\$2,566,660

0338-03-086 SH 105 15133 LP 336W SH 75

C 2/1/2013

#### Total Project Cost Information: Year of Expenditure (YOE) Project Cost Information:

Preliminary Engineering	\$83,300	Fund Cat	Federal	State	Local	Total
ROW Purchase:	\$425,000	1		\$1,700,000		\$1,700,000
Construction Engineering:	\$102,000			Ψ1,700,000		Ψ1,700,000
Construction Cost:	\$1,700,000	YOE Cost:		\$1,700,000		\$1,700,000
Contingencies:	\$170,000					
Indirect Costs:	\$86,360					

MONTGOMERY TXDOT HOUSTON DISTRICT BASE & ASPHALT REPAIR, OCST AND HOT MIX

0338-04-076 SH 105 15134 SH 75 LP 336E

**Total Project Cost** 

C 2/1/2013

#### Total Project Cost Information: Year of Expenditure (YOE) Project Cost Information:

			- ( - , - <b>,</b> -,			
Preliminary Engineering	\$83,300	Fund Cat	Federal	State	Local	Total
ROW Purchase:	\$425,000	1		\$1,700,000		\$1,700,000
Construction Engineering:	\$102,000	<u> </u>		ψ1,700,000		ψ1,700,000
Construction Cost:	\$1,700,000	YOE Cost:		\$1,700,000		\$1,700,000
Contingencies:	\$170,000					
Indirect Costs:	\$86,360					

HARRIS TXDOT HOUSTON DISTRICT REPAIR FENDER SYSTEM

0389-05-115 SH 146

**Total Project Cost** 

15119 AT KEMAH BRIDGE

C 9/1/2012

#### Total Project Cost Information: Year of Expenditure (YOE) Project Cost Information:

-		•	` '			
Preliminary Engineering	\$34,300	Fund Cat	Federal	State	Local	Total
ROW Purchase:	\$35,000	1	\$560.000	\$140.000		\$700,000
Construction Engineering:	\$63,000		ΨΟΟΟ,ΟΟΟ	Ψ140,000		Ψ100,000
Construction Cost:	\$700,000	YOE Cost:	\$560,000	\$140,000		\$700,000
Contingencies:	\$70,000					
Indirect Costs:	\$35,560					
Total Project Cost	\$937,860					

Houston-Galveston Area Council June 30, 2010

PHASE

## **HOUSTON-GALVESTON MPO** 2011-2014 TRANSPORTATION IMPROVEMENT PROGRAM PREVENTIVE MAINTENANCE AND REHABILITATION FY2013 PROJECTS

COUNTY **SPONSOR CSJ NUMBER** STREET MPO ID FROM LIMIT SPONSOR ID TO LIMIT

**TXDOT DISTRICT: HOUSTON** 

Grouped by District, Statewide Program, Fiscal Year and Sorted by Street and CSJ Number

PROJECT DESCRIPTION

**ACP OVERLAY** 

**ACP OVERLAY** 

TXDOT HOUSTON DISTRICT **BRAZORIA** 

LET DATE

0586-01-064 SH 332 15140 FM 523

SURFSIDE

С 2/1/2013 **Total Project Cost Information:** 

#### Year of Expenditure (YOE) Project Cost Information:

Preliminary Engineering	\$37,730
ROW Purchase:	\$192,500
Construction Engineering:	\$69,300
Construction Cost:	\$770,000
Contingencies:	\$77,000
Indirect Costs:	\$39,116
Total Project Cost	\$1 185 646

Fund Cat Federal State Local Total 1 \$770,000 \$770,000 YOE Cost: \$770,000 \$770,000

**BRAZORIA** TXDOT HOUSTON DISTRICT

0178-03-142 SH 35 15148 **BS 288B** FM 523

С 4/1/2013

**Total Project Cost Information:** 

## Year of Expenditure (YOE) Project Cost Information:

Preliminary Engineering	\$74,774
ROW Purchase:	\$381,500
Construction Engineering:	\$91,560
Construction Cost:	\$1,526,000
Contingencies:	\$152,600
Indirect Costs:	\$77,521
Total Project Cost	\$2.303.955

$\overline{}$					
	Fund Cat	Federal	State	Local	Total
_	1	\$1,220,800	\$305,200		\$1,526,000
_	YOE Cost:	\$1,220,800	\$305,200		\$1,526,000

**BRAZORIA** TXDOT HOUSTON DISTRICT **ACP OVERLAY** 

0179-01-045 SH 35 15149 SH 288

BS 288B

С 4/1/2013 **Total Project Cost Information:** 

Year of Expenditure (YOE) Project Cost Information:

Preliminary Engineering	\$36,750
ROW Purchase:	\$187,500
Construction Engineering:	\$67,500
Construction Cost:	\$750,000
Contingencies:	\$75,000
Indirect Costs:	\$38,100
Total Project Cost	\$1,154,850

-	Fund Cat	Federal	State	Local	Total
	1	\$600,000	\$150,000		\$750,000
	YOE Cost:	\$600,000	\$150,000		\$750,000

**BRAZORIA** TXDOT HOUSTON DISTRICT

0179-03-029 SH 35 BASE REPAIR, SEAL COAT, ACP OVERLAY & PAVEMENT

**MARKINGS** 

15146 0.621 MI WEST OF SAN BERNARD RIVER

COUNTY LINE

3/1/2013

#### Year of Expenditure (YOE) Project Cost Information:

Total Project Cost Information:	:	Year of Expenditure (YOE) Project Cost Information:				
Preliminary Engineering	\$145,726	Fund Cat	Federal	State	Local	Total
ROW Purchase:	\$743,500	1	\$2.379.200	\$594.800		\$2,974,000
Construction Engineering:	\$178,440	'	φ2,379,200	φυθ <del>4</del> ,000		\$2,974,000
Construction Cost:	\$2,974,000	YOE Cost:	\$2,379,200	\$594,800		\$2,974,000
Contingencies:	\$297,400					
Indirect Costs:	\$151,079					
Total Project Cost	\$4,490,145					

## **HOUSTON-GALVESTON MPO** 2011-2014 TRANSPORTATION IMPROVEMENT PROGRAM PREVENTIVE MAINTENANCE AND REHABILITATION FY2013 PROJECTS

COUNTY SPONSOR **CSJ NUMBER** STREET MPO ID FROM LIMIT

**TXDOT DISTRICT: HOUSTON** 

Grouped by District, Statewide Program, Fiscal Year and Sorted by Street and CSJ Number PROJECT DESCRIPTION

PHASE LET DATE

SPONSOR ID

С

MONTGOMERY TXDOT HOUSTON DISTRICT

TO LIMIT

WIDEN SHOULDER, BASE REPAIR, OCST AND ACP OVERLAY

0110-02-022 SH 75 10696 WALKER C/L FM 1097

1/1/2013

**Total Project Cost Information:** 

Year of Expenditure (YOE) Project Cost Information:

Preliminary Engineering	\$284,200	Fund Cat	Federal	State	Local	Total
ROW Purchase:	\$1,450,000	1	\$4.640.000	\$1.160.000		\$5,800,000
Construction Engineering:	\$290,000 =	I	φ <del>4</del> ,040,000	\$1,100,000		\$3,800,000
Construction Cost:	\$5,800,000	YOE Cost:	\$4,640,000	\$1,160,000		\$5,800,000
Contingencies:	\$580,000					
Indirect Costs:	\$294,640					
Total Project Cost	\$8,698,840					

MONTGOMERY TXDOT HOUSTON DISTRICT BASE REPAIR, OCST AND HOT MIX

0110-03-052 SH 75 15145 FM 3083

GLADSTELL ST

С 3/1/2013

Year of Expenditure (YOE) Project Cost Information: **Total Project Cost Information:** 

rotar rojoot Goot miloninationi		rour or Exponent	.a.o (1.0 <u>–</u> ) 1.ojoot 00	ot imormation.		
Preliminary Engineering	\$122,500	Fund Cat	Federal	State	Local	Total
ROW Purchase:	\$625,000	1	\$2.000.000	\$500.000		\$2,500,000
Construction Engineering:	\$150,000		Ψ2,000,000	Ψ300,000		Ψ2,300,000
Construction Cost:	\$2,500,000	YOE Cost:	\$2,000,000	\$500,000		\$2,500,000
Contingencies:	\$250,000					

Indirect Costs: \$127,000 **Total Project Cost** \$3,774,500

TXDOT HOUSTON DISTRICT

\$1,318,069

PLANE, ACP OVERLAY & PAVEMENT MARKINGS

0367-06-060 SH 87 15135 **6TH STREET** FERRY ROAD

С 2/1/2013

**GALVESTON** 

**Total Project Cost Information:** 

Year of Expenditure (YOE) Project Cost Information:

Preliminary Engineering	\$41,944	Fund Cat	Federal	State	Local	Total
ROW Purchase:	\$214,000	1	\$684.800	\$171.200		\$856.000
Construction Engineering:	\$77,040		Ψ004,000	Ψ17 1,200		Ψ030,000
Construction Cost:	\$856,000	YOE Cost:	\$684,800	\$171,200		\$856,000
Contingencies:	\$85,600					
Indirect Costs:	\$43,485					

TXDOT HOUSTON DISTRICT **GALVESTON** 

MILL SEAL COAT, BASE REPAIR & ACP OVERLAY

0976-07-011 SH 96 15130 SH 3 SH 146

**Total Project Cost** 

10/1/2012 **Total Project Cost Information:** 

Year of Expenditure (YOE) Project Cost Information:

Preliminary Engineering	\$186.200	Fund Cat	Federal	State	Local	Total
ROW Purchase:	\$950.000	Fullu Cat	reuerai	State	LUCAI	Total
Construction Engineering:	\$228.000	1	\$3,040,000	\$760,000		\$3,800,000
	, ,,,,,,	YOE Cost:	\$3.040.000	\$760.000		\$3,800,000
Construction Cost:	\$3,800,000	TOE COSt.	\$3,040,000	φ100,000		\$3,000,000
Contingencies:	\$380,000					
Indirect Costs:	\$193,040					
Total Project Cost	\$5,737,240					

PHASE

## HOUSTON-GALVESTON MPO 2011-2014 TRANSPORTATION IMPROVEMENT PROGRAM PREVENTIVE MAINTENANCE AND REHABILITATION FY2013 PROJECTS

COUNTY SPONSOR
CSJ NUMBER STREET
MPO ID FROM LIMIT
SPONSOR ID TO LIMIT

**TXDOT DISTRICT: HOUSTON** 

Grouped by District, Statewide Program, Fiscal Year and Sorted by Street and CSJ Number

PROJECT DESCRIPTION

BRAZORIA TXDOT HOUSTON DISTRICT 0912-31-211 TXDOT HOUSTON DISTRICT

LET DATE

14149 VA VA

C 10/1/2012

MBGF UPGRADES

**Total Project Cost Information:** 

 Preliminary Engineering
 \$14,700

 ROW Purchase:
 \$0

 Construction Engineering:
 \$27,000

 Construction Cost:
 \$300,000

 Contingencies:
 \$30,000

 Indirect Costs:
 \$15,240

 Total Project Cost
 \$386,940

Year of Expenditure (YOE) Project Cost Information:

 Fund Cat
 Federal
 State
 Local
 Total

 1
 \$240,000
 \$60,000
 -- \$300,000

 YOE Cost:
 \$240,000
 \$60,000
 -- \$300,000

BASE REPAIR & OVERLAY

FORT BEND TXDOT HOUSTON DISTRICT

0027-12-133 US 59

15115 1.1 MILES SOUTH OF SH 99

0.4 MILES SOUTH OF SH 99

C 9/1/2012

Total Project Cost Information: Year of Expenditure (YOE) Project Cost Information:

 Preliminary Engineering
 \$98,000

 ROW Purchase:
 \$500,000

 Construction Engineering:
 \$120,000

 Construction Cost:
 \$2,000,000

 Contingencies:
 \$200,000

 Indirect Costs:
 \$101,600

 Total Project Cost
 \$3,019,600

 Fund Cat
 Federal
 State
 Local
 Total

 1
 \$1,600,000
 \$400,000
 -- \$2,000,000

 YOE Cost:
 \$1,600,000
 \$400,000
 -- \$2,000,000

RECONSTRUCT FRONTAGE ROADS AND INTERSECTIONS WITH FAST TRACK PAVEMENT

HARRIS TXDOT HOUSTON DISTRICT

0027-13-190 US 59 S

12863 LANCASHIRE ST

SHEPARD DR 9/1/2012

C 9/1/2012 **Total Project Cost Information:** 

Year of Expenditure (YOE) Project Cost Information:

Total Project Cost	\$23,246,000
Indirect Costs:	\$787,400
Contingencies:	\$1,550,000
Construction Cost:	\$15,500,000
Construction Engineering:	\$775,000
ROW Purchase:	\$3,875,000
Preliminary Engineering	\$759,500

 Fund Cat
 Federal
 State
 Local
 Total

 1
 \$12,400,000
 \$3,100,000
 -- \$15,500,000

 YOE Cost:
 \$12,400,000
 \$3,100,000
 -- \$15,500,000

Total Project Cost \$23,246,900

0027-10-069 US 90A 15114 IH 45

**HARRIS** 

AVENUE W 9/1/2012 RECONSTRUCT INTERSECTION AT IH45, FLEXIBLE PAVEMENT REPAIR, CURB REPAIR, FULL DEPTH REPAIR, MILLING,

REPLACE HOT MIX

Total Project Cost Information:

Year of Expenditure (YOE) Project Cost Information:

-		-	•
Preliminary Engineering	\$142,100	Fund Cat	
ROW Purchase:	\$725,000	1	
Construction Engineering:	\$174,000	ı	
Construction Cost:	\$2,900,000	YOE Cost:	
Contingencies:	\$290,000		
Indirect Costs:	\$147,320		
Total Project Cost	\$4,378,420		

TXDOT HOUSTON DISTRICT

Fund Cat	Federal	State	Local	Total
1	\$2,320,000	\$580,000		\$2,900,000
YOE Cost:	\$2,320,000	\$580,000		\$2,900,000

June 30, 2010 Houston-Galveston Area Council

J-65 Statewide Programs

## **HOUSTON-GALVESTON MPO** 2011-2014 TRANSPORTATION IMPROVEMENT PROGRAM PREVENTIVE MAINTENANCE AND REHABILITATION FY2013 PROJECTS

COUNTY SPONSOR **CSJ NUMBER STREET** MPO ID FROM LIMIT

**TXDOT DISTRICT: HOUSTON** 

Grouped by District, Statewide Program, Fiscal Year and Sorted by Street and CSJ Number

PROJECT DESCRIPTION

DRAINAGE IMPROVEMENTS

TO LIMIT PHASE **LET DATE** 

SPONSOR ID

15124

MONTGOMERY TXDOT HOUSTON DISTRICT

0912-37-207 VA

**VARIOUS LOCATIONS** 

С 9/1/2012

Year of Expenditure (YOE) Project Cost Information:

**Total Project Cost Information:** Preliminary Engineering \$24,500 Fund Cat Federal Local Total ROW Purchase: \$25,000 \$500,000 \$500,000 1 Construction Engineering: \$45,000 \$500,000 \$500,000 YOE Cost: Construction Cost: \$500,000 Contingencies: \$50,000 Indirect Costs: \$25,400 **Total Project Cost** \$669,900

**HARRIS** TXDOT HOUSTON DISTRICT SHOUDER & GORE REPAIR, GRADING, FULL DEPTH REPAIR,

BRIDGE REPAIR, SLOPE REPAIR

0912-72-241 VA

VARIOUS LOCATIONS IN HOUSTON 15152

С 4/1/2013

**Total Project Cost Information:** Year of Expenditure (YOE) Project Cost Information:

Preliminary Engineering	\$195,804	Fund Cat	Federal	State	Local	Total
ROW Purchase:	\$999,000	1	\$3.196.800	\$799.200		\$3,996,000
Construction Engineering:	\$239,760	I	φ3, 1 <del>3</del> 0,000	φ <i>1</i> 99,200		φ3,990,000
Construction Cost:	\$3,996,000	YOE Cost:	\$3,196,800	\$799,200		\$3,996,000
Contingencies:	\$399,600					
Indirect Costs:	\$202,997					
Total Project Cost	\$6,033,161					

## **HOUSTON-GALVESTON MPO** 2011-2014 TRANSPORTATION IMPROVEMENT PROGRAM PREVENTIVE MAINTENANCE AND REHABILITATION FY2014 PROJECTS

COUNTY **SPONSOR CSJ NUMBER** STREET MPO ID FROM LIMIT SPONSOR ID TO LIMIT

**TXDOT DISTRICT: HOUSTON** 

Grouped by District, Statewide Program, Fiscal Year and Sorted by Street and CSJ Number

RECONSTRUCTION OF WEST AIRPORT

BASE REPAIR, ONE COURSE SURFACE TREATMENT AND

ASPHALT CONCRETE PAVEMENT OVERLAY

PROJECT DESCRIPTION

PHASE LET DATE

CITY OF MEADOWS PLACE **FORT BEND** 

0912-34-130 AIRPORT BLVD W

976 **KIRKWOOD** 

US 59

С 9/1/2013

#### Year of Expenditure (YOE) Project Cost Information:

Total Project Cost Information:		Year of Expenditure (YOE) Project Cost Information:					
Preliminary Engineering	\$303,812	Fund Cat	Federal	State	Local	Total	
ROW Purchase:	\$1,550,062	10	\$256.377		\$64.095	\$320.472	
Construction Engineering:	\$310,012	ļ	φ230,377		, , , ,	, ,	
Construction Cost:	\$6,200,247	LOCAL CONT			\$5,879,775	\$5,879,775	
Contingencies:	\$620,025	YOE Cost:	\$256,377		\$5,943,870	\$6,200,247	
Indirect Costs:	\$314,973						

MONTGOMERY TXDOT HOUSTON DISTRICT

0177-16-007 **BU 59L** 

**Total Project Cost** 

15162 US 59 NORTH

US US SOUTH

С 9/1/2013

#### Year of Expenditure (YOE) Project Cost Information:

	Year of Expenditure (YOE) Project Cost Information:				
\$12,250	Fund Cat	Federal	State	Local	Total
\$62,500	1	9200 000	\$50,000		\$250,000
\$22,500 =		φ200,000	\$50,000		φ230,000
\$250,000	YOE Cost:	\$200,000	\$50,000		\$250,000
\$25,000					
\$12,700					
	\$62,500 \$22,500 \$250,000 \$25,000	\$12,250 \$62,500 \$22,500 \$250,000 \$250,000	\$12,250   Fund Cat   Federal   \$200,000   \$250,000   \$25,000   \$25,000	\$12,250   Fund Cat   Federal   State   \$62,500   \$22,500   \$225,000   \$250,000   \$50,000   \$250,000   \$250,000   \$50,000	\$12,250   Fund Cat   Federal   State   Local   \$62,500   \$22,500   \$225,000   \$250,000   \$50,000   \$

**HARRIS** TXDOT HOUSTON DISTRICT REPAIR CHANNEL

\$384.950

\$9,299,130

3256-01-096 **BW 8** 

**Total Project Cost** 

15175 AT WHITE OAK BAYOU

С 11/1/2013

#### Year of Expenditure (YOE) Project Cost Information: **Total Project Cost Information:**

Preliminary Engineering	\$12,250	Fund Cat	Federal	State	Local	Total
ROW Purchase:	\$12,500	1	\$200.000	\$50.000		\$250.000
Construction Engineering:	\$22,500		Ψ200,000	Ψ50,000		Ψ250,000
Construction Cost:	\$250,000	YOE Cost:	\$200,000	\$50,000		\$250,000
Contingencies:	\$25,000					
Indirect Costs:	\$12,700					

\$334,950 WIDEN FOR CLTL **MONTGOMERY TXDOT HOUSTON DISTRICT** 

\$4,031,360

1259-01-036 FM 1097 15167 IH 45

**Total Project Cost** 

SH 75 9/1/2013

**Total Project Cost Information:** 

#### Year of Expenditure (YOE) Project Cost Information:

•		•	· , ,			
Preliminary Engineering	\$156,800	Fund Cat	Federal	State	Local	Total
ROW Purchase:	\$0	1	\$2.560.000	\$640.000		\$3,200,000
Construction Engineering:	\$192,000	<u>'</u>	Ψ2,300,000	Ψ0+0,000		ψ3,200,000
Construction Cost:	\$3,200,000	YOE Cost:	\$2,560,000	\$640,000		\$3,200,000
Contingencies:	\$320,000					
Indirect Costs:	\$162,560					

June 30, 2010

**Total Project Cost** 

HOUSTON-GALVESTON MPO 2011-2014 TRANSPORTATION IMPROVEMENT PROGRAM PREVENTIVE MAINTENANCE AND REHABILITATION FY2014 PROJECTS

COUNTY SPONSOR TXDOT DISTRICT: HOUSTON
CSJ NUMBER STREET Grouped by District Statewide Program

MPO ID FROM LIMIT
SPONSOR ID TO LIMIT

Grouped by District, Statewide Program, Fiscal Year and Sorted by Street and CSJ Number

PROJECT DESCRIPTION

WALLER TXDOT HOUSTON DISTRICT

3/1/2014

LET DATE

0409-03-011 FM 1488 15179 BU 290H FM 1098

PHASE

С

SEAL COAT, ASPHALT CONCRETE PAVEMENT OVERLAY AND

PAVEMENT MARKINGS

**Total Project Cost Information:** 

Year of Expenditure (YOE) Project Cost Information:

Preliminary Engineering	\$49,686
ROW Purchase:	\$253,500
Construction Engineering:	\$60,840
Construction Cost:	\$1,014,000
Contingencies:	\$101,400
Indirect Costs:	\$51,511
Total Project Cost	\$1.530.937

 Fund Cat
 Federal
 State
 Local
 Total

 1
 \$811,200
 \$202,800
 -- \$1,014,000

 YOE Cost:
 \$811,200
 \$202,800
 -- \$1,014,000

SEAL COAT, ASPHALT CONCRETE PAVEMENT OVERLAY AND

WALLER TXDOT HOUSTON DISTRICT

0523-01-028 FM 1488 15180 FM 1098

WALLER COUNTY LINE

C 3/1/2014

Total Project Cost Information:

Year of Expenditure (YOE) Project Cost Information:

Preliminary Engineering	\$38,220
ROW Purchase:	\$195,000
Construction Engineering:	\$70,200
Construction Cost:	\$780,000
Contingencies:	\$78,000
Indirect Costs:	\$39,624
Total Project Cost	\$1 201 044

C	Fund Cat	Federal	State	Local	Total
)	1	\$624,000	\$156,000		\$780,000
)	YOE Cost:	\$624,000	\$156,000		\$780,000

Total Project Cost \$1,201,044

HARRIS TXDOT HOUSTON DISTRICT SEAL COA

SEAL COAT, ASPHALT CONCRETE PAVEMENT OVERLAY AND

PAVEMENT MARKINGS

PAVEMENT MARKINGS

0523-03-010 FM 1488 15181 WALLER COUNT

5181 WALLER COUNTY LINE HARRIS COUNTY LINE

C 3/1/2014

Total Project Cost Information:

Year of Expenditure (YOE) Project Cost Information:

Preliminary Engineering	\$7,644
ROW Purchase:	\$39,000
Construction Engineering:	\$14,040
Construction Cost:	\$156,000
Contingencies:	\$15,600
Indirect Costs:	\$7,925
Total Project Cost	\$240,209

_	Fund Cat	Federal	State	Local	Total
_	1	\$124,800	\$31,200		\$156,000
_	YOE Cost:	\$124,800	\$31,200		\$156,000

WALLER TXDOT HOUSTON DISTRICT SEAL COAT, ASPHALT CONCRETE PAVEMENT OVERLAY AND PAVEMENT MARKINGS

15182 HARRIS COUNTY LINE

MONTGOMERY COUNTY LINE

C 3/1/2014

Total Project Cost Information:

Year of Expenditure (YOE) Project Cost Information:

Total Project Cost	\$2,237,524
Indirect Costs:	\$75,286
Contingencies:	\$148,200
Construction Cost:	\$1,482,000
Construction Engineering:	\$88,920
ROW Purchase:	\$370,500
Preliminary Engineering	\$72,618

_	Fund Cat	Federal	State	Local	Total
_	1	\$1,185,600	\$296,400		\$1,482,000
-	YOE Cost:	\$1,185,600	\$296,400		\$1,482,000

PHASE

С

С

## **HOUSTON-GALVESTON MPO** 2011-2014 TRANSPORTATION IMPROVEMENT PROGRAM PREVENTIVE MAINTENANCE AND REHABILITATION FY2014 PROJECTS

COUNTY **SPONSOR** CSJ NUMBER STREET MPO ID FROM LIMIT SPONSOR ID TO LIMIT

**TXDOT DISTRICT: HOUSTON** 

Grouped by District, Statewide Program, Fiscal Year and Sorted by Street and CSJ Number

PROJECT DESCRIPTION

MONTGOMERY TXDOT HOUSTON DISTRICT

9/1/2013

LET DATE

0720-02-077 FM 149 15165 FM 1097 SH 105

WIDEN FOR CLTL

**Total Project Cost Information:** 

Year of Expenditure (YOE) Project Cost Information:

Preliminary Engineering	\$191,100	F
ROW Purchase:	\$0	
Construction Engineering:	\$234,000	
Construction Cost:	\$3,900,000	YC
Contingencies:	\$390,000	
Indirect Costs:	\$198,120	
Total Project Cost	\$4,913,220	

Fund Cat Federal State Local Total 1 \$3,120,000 \$780,000 \$3,900,000 OE Cost: \$3,120,000 \$780,000 \$3,900,000

MONTGOMERY TXDOT HOUSTON DISTRICT

BASE REPAIR, OCST AND HOT MIX

0720-02-079 FM 149

15166 **GRIMES COUNTY LINE** 

> SH 105 9/1/2013

**Total Project Cost Information:** 

Year of Expenditure (YOE) Project Cost Information:

Preliminary Engineering	\$132,300
ROW Purchase:	\$675,000
Construction Engineering:	\$162,000
Construction Cost:	\$2,700,000
Contingencies:	\$270,000
Indirect Costs:	\$137,160
Total Project Cost	\$4,076,460

_	Fund Cat	Federal	State	Local	Total
-	1		\$2,700,000		\$2,700,000
-	YOE Cost:		\$2,700,000		\$2,700,000

**HARRIS** TXDOT HOUSTON DISTRICT

ASPHALT CONCRETE PAVEMENT OVERLAY

1844-01-027 FM 1959 15172 WEST OF IH 45

SH 3 AND CLOVERLEAF

С 10/1/2013

**Total Project Cost Information:** 

Total Project Cost	\$3,774,500
Indirect Costs:	\$127,000
Contingencies:	\$250,000
Construction Cost:	\$2,500,000
Construction Engineering:	\$150,000
ROW Purchase:	\$625,000
Preliminary Engineering	\$122,500

Fund Cat	Federal	State	Local	Total
1	\$2,000,000	\$500,000		\$2,500,000
YOE Cost:	\$2,000,000	\$500,000		\$2,500,000

**Total Project Cost HARRIS** TXDOT HOUSTON DISTRICT

MILL AND ASPHALT CONCRETE PAVEMENT OVERLAY

1062-02-022 FM 2100 15192 FM 1960

**END OF MAINTENANCE** 

С 5/1/2014 **Total Project Cost Information:** 

Year of Expenditure (YOE) Project Cost Information:

Preliminary Engineering	\$1,176
ROW Purchase:	\$6,000
Construction Engineering:	\$2,160
Construction Cost:	\$24,000
Contingencies:	\$2,400
Indirect Costs:	\$1,219
Total Project Cost	\$36,955

_	Fund Cat	Federal	State	Local	Total
-[	1	\$19,200	\$4,800		\$24,000
- -	YOE Cost:	\$19,200	\$4,800		\$24,000
-					

## **HOUSTON-GALVESTON MPO** 2011-2014 TRANSPORTATION IMPROVEMENT PROGRAM PREVENTIVE MAINTENANCE AND REHABILITATION FY2014 PROJECTS

COUNTY **SPONSOR CSJ NUMBER** STREET MPO ID FROM LIMIT SPONSOR ID TO LIMIT

**TXDOT DISTRICT: HOUSTON** 

Grouped by District, Statewide Program, Fiscal Year and Sorted by Street and CSJ Number

MILL AND ASPHALT CONCRETE PAVEMENT OVERLAY

PROJECT DESCRIPTION

PHASE LET DATE

TXDOT HOUSTON DISTRICT **HARRIS** 1062-04-054

FM 2100

**US 90A** 

0.14 MILES SOUTH OF FIRST STREET

С 5/1/2014

15193

**Total Project Cost Information:** 

Year of Expenditure (YOE) Project Cost Information:

Total Project Cost	\$107 786
Indirect Costs:	\$3,556
Contingencies:	\$7,000
Construction Cost:	\$70,000
Construction Engineering:	\$6,300
ROW Purchase:	\$17,500
Preliminary Engineering	\$3,430

Fund Cat Federal State Local Total \$70,000 \$56,000 \$14,000 YOE Cost: \$56,000 \$14,000 \$70,000

ASPHALT CONCRETE PAVEMENT OVERLAY

**GALVESTON** 

TXDOT HOUSTON DISTRICT

0500-01-140 IH 45

15188 SOUTH END CAUSE WAY

HARBOR SIDE DRIVE

С 4/1/2014

**Total Project Cost Information:** 

Year of Expenditure (YOE) Project Cost Information:

Total Project Cost	\$1,154,850
Indirect Costs:	\$38,100
Contingencies:	\$75,000
Construction Cost:	\$750,000
Construction Engineering:	\$67,500
ROW Purchase:	\$187,500
Preliminary Engineering	\$36,750

_	Fund Cat	Federal	State	Local	Total
-	1	\$600,000	\$150,000		\$750,000
-	YOE Cost:	\$600,000	\$150,000		\$750,000

**HARRIS** TXDOT HOUSTON DISTRICT

MILL, SEAL COAT AND OVERLAY

0500-03-567 IH 45 15194 IH 10

IH 610 NORTH LOOP

С 8/1/2014

Year of Expenditure (YOE) Project Cost Information: **Total Project Cost Information:** 

Preliminary Engineering	\$216,727
ROW Purchase:	\$1,105,750
Construction Engineering:	\$265,380
Construction Cost:	\$4,423,000
Contingencies:	\$442,300
Indirect Costs:	\$224,688
Total Ducinet Cont	¢6 677 045

Fund Cat	Federal	State	Local	Total
1	\$3,538,400	\$884,600		\$4,423,000
YOE Cost:	\$3,538,400	\$884,600		\$4,423,000

Total Project Cost **GALVESTON** TXDOT HOUSTON DISTRICT

ASPHALT CONCRETE PAVEMENT OVERLAY

0367-07-008 LP 108 15164 SH 87

SH 87 9/1/2013

**Total Project Cost Information:** 

Year of Expenditure (YOE) Project Cost Information:

		· · · · · · · · · · · · · · · · · · ·				
Preliminary Engineering	\$176,400	Fund Cat	Federal	State	Local	Total
ROW Purchase:	\$900,000	1	\$2.880.000	\$720.000		\$3,600,000
Construction Engineering:	\$216,000	ı	Ψ2,000,000	Ψ120,000		ψ3,000,000
Construction Cost:	\$3,600,000	YOE Cost:	\$2,880,000	\$720,000		\$3,600,000
Contingencies:	\$360,000					
Indirect Costs:	\$182,880					
Total Project Cost	\$5,435,280					

Houston-Galveston Area Council

PHASE

## HOUSTON-GALVESTON MPO 2011-2014 TRANSPORTATION IMPROVEMENT PROGRAM PREVENTIVE MAINTENANCE AND REHABILITATION FY2014 PROJECTS

COUNTY SPONSOR
CSJ NUMBER STREET
MPO ID FROM LIMIT
SPONSOR ID TO LIMIT

TXDOT DISTRICT: HOUSTON

Grouped by District, Statewide Program, Fiscal Year and Sorted by Street and CSJ Number

ASPHALT CONCRETE PAVEMENT OVERLAY

PROJECT DESCRIPTION

GALVESTON TXDOT HOUSTON DISTRICT

LET DATE

0367-02-077 SH 124 15183 SH 87

CHAMBERS COUNTY LINE

C 4/1/2014

#### **Total Project Cost Information:**

#### Year of Expenditure (YOE) Project Cost Information:

Total Project Cost	\$5 435 280	
Indirect Costs:	\$182,880	
Contingencies:	\$360,000	
Construction Cost:	\$3,600,000	
Construction Engineering:	\$216,000	=
ROW Purchase:	\$900,000	-
Preliminary Engineering	\$176,400	

 Fund Cat
 Federal
 State
 Local
 Total

 1
 \$2,880,000
 \$720,000
 -- \$3,600,000

 YOE Cost:
 \$2,880,000
 \$720,000
 -- \$3,600,000

BASE REPAIR AND ASPHALT CONCRETE PAVEMENT OVERLAY

HARRIS TXDOT HOUSTON DISTRICT 0389-05-118 SH 146

15184 GALVESTON COUNTY LINE

SOUTH ST

C 4/1/2014

#### **Total Project Cost Information:**

Total Project Cost	\$1,509,004
Indirect Costs:	\$49,784
Contingencies:	\$98,000
Construction Cost:	\$980,000
Construction Engineering:	\$88,200
ROW Purchase:	\$245,000
Preliminary Engineering	\$48,020

TXDOT HOUSTON DISTRICT

_	Fund Cat	Federal	State	Local	Total
-	1	\$784,000	\$196,000		\$980,000
-	YOE Cost:	\$784,000	\$196,000		\$980,000

BASE REPAIR AND ASPHALT CONCRETE PAVEMENT OVERLAY

0389-12-087 SH 146 15185 SOUTH ST

**HARRIS** 

SPUR 55 4/1/2014

C 4/1/2014

Total Project Cost Information:

#### Year of Expenditure (YOE) Project Cost Information:

Preliminary Engineering	\$29,400
ROW Purchase:	\$150,000
Construction Engineering:	\$54,000
Construction Cost:	\$600,000
Contingencies:	\$60,000
Indirect Costs:	\$30,480
Total Project Cost	\$923,880

Fund Cat	Federal	State	Local	Total
1	\$480,000	\$120,000		\$600,000
YOE Cost:	\$480,000	\$120,000		\$600,000

HARRIS TXDOT HOUSTON DISTRICT

0389-13-054 SH 146 15186 DOUGLAS DR

SH 146E

C 4/1/2014

BASE REPAIR AND ASPHALT CONCRETE PAVEMENT OVERLAY

#### Total Project Cost Information: Year of Expenditure (YOE) Project Cost Information:

Total Project Cost	\$461,940
Indirect Costs:	\$15,240
Contingencies:	\$30,000
Construction Cost:	\$300,000
Construction Engineering:	\$27,000
ROW Purchase:	\$75,000
Preliminary Engineering	\$14,700
-	

_	Fund Cat	Federal	State	Local	Total
_	1	\$240,000	\$60,000		\$300,000
=	YOE Cost:	\$240,000	\$60,000		\$300,000

June 30, 2010 Houston-Galveston Area Council

### **HOUSTON-GALVESTON MPO** 2011-2014 TRANSPORTATION IMPROVEMENT PROGRAM PREVENTIVE MAINTENANCE AND REHABILITATION FY2014 PROJECTS

COUNTY **SPONSOR CSJ NUMBER** STREET MPO ID FROM LIMIT SPONSOR ID TO LIMIT

**TXDOT DISTRICT: HOUSTON** 

Grouped by District, Statewide Program, Fiscal Year and Sorted by Street and CSJ Number

PROJECT DESCRIPTION

PHASE LET DATE

TXDOT HOUSTON DISTRICT **HARRIS** 0502-01-207 SH 225

BASE REPAIR AND ASPHALT CONCRETE PAVEMENT OVERLAY

15170 SCARBOROUGH

BEARLE STREET

С 10/1/2013 **Total Project Cost Information:** 

Year of Expenditure (YOE) Project Cost Information:

Preliminary Engineering	\$98,000
ROW Purchase:	\$500,000
Construction Engineering:	\$120,000
Construction Cost:	\$2,000,000
Contingencies:	\$200,000
Indirect Costs:	\$101,600
Total Project Cost	\$3,010,600

Fund Cat Federal State Local Total \$1,600,000 \$400,000 \$2,000,000 YOE Cost: \$1,600,000 \$400,000 \$2,000,000

**BRAZORIA** TXDOT HOUSTON DISTRICT

0179-05-002 SH 35 15168 FM 1301 BS 35 С 10/1/2013 SEAL COAT, ASPHALT CONCRETE PAVEMENT OVERLAY AND

PAVEMENT MARKINGS

**Total Project Cost Information:** Year of Expenditure (YOE) Project Cost Information:

Preliminary Engineering	\$56,546
ROW Purchase:	\$288,500
Construction Engineering:	\$69,240
Construction Cost:	\$1,154,000
Contingencies:	\$115,400
Indirect Costs:	\$58,623
Total Project Cost	\$1,742,309

6	Fund Cat	Federal	State	Local	Total
0.0	1	\$923,200	\$230,800		\$1,154,000
0	YOE Cost:	\$923,200	\$230,800		\$1,154,000

**BRAZORIA** TXDOT HOUSTON DISTRICT

0179-11-002 SH 35

15169 LOOP 419 SOUTH LOOP 419 NORTH

С 10/1/2013 SEAL COAT, ASPHALT CONCRETE PAVEMENT OVERLAY AND

**PAVEMENT MARKINGS** 

**Total Project Cost Information:** 

Year of Expenditure (YOE) Project Cost Information:

Preliminary Engineering	\$66,689
ROW Purchase:	\$340,250
Construction Engineering:	\$81,660
Construction Cost:	\$1,361,000
Contingencies:	\$136,100
Indirect Costs:	\$69,139
Total Project Cost	\$2,054,838

_	Fund Cat	Federal	State	Local	Total
-	1	\$1,088,800	\$272,200		\$1,361,000
-	YOE Cost:	\$1,088,800	\$272,200		\$1,361,000

**HARRIS** TXDOT HOUSTON DISTRICT **PAVEMENT MARKINGS** 

0912-00-446

15190 VARIOUS LOCATIONS OUTSIDE HARRIS CO

5/1/2014

**Total Project Cost Information:** Year of Expenditure (YOE) Project Cost Information:

Preliminary Engineering	\$73,500	Fund Cat	Federal	State	Local	Total
ROW Purchase:	\$0	1	\$1,200,000	\$300.000		\$1,500,000
Construction Engineering:	\$90,000	ļ ,	\$1,200,000	\$300,000		\$1,500,000
Construction Cost:	\$1,500,000	YOE Cost:	\$1,200,000	\$300,000		\$1,500,000
Contingencies:	\$150,000					
Indirect Costs:	\$76,200					
Total Project Cost	\$1.889.700					

Houston-Galveston Area Council June 30, 2010

## HOUSTON-GALVESTON MPO 2011-2014 TRANSPORTATION IMPROVEMENT PROGRAM PREVENTIVE MAINTENANCE AND REHABILITATION FY2014 PROJECTS

COUNTY SPONSOR
CSJ NUMBER STREET
MPO ID FROM LIMIT
SPONSOR ID TO LIMIT

TXDOT DISTRICT: HOUSTON

Grouped by District, Statewide Program, Fiscal Year and Sorted by Street and CSJ Number

PROJECT DESCRIPTION

PHASE LET DATE

HARRIS TXDOT HOUSTON DISTRICT

PAVEMENT MARKINGS

0912-72-266 VA

15191 VARIOUS LOCATIONS IN HARRIS COUNTY

C 5/1/2014

#### **Total Project Cost Information:**

#### Year of Expenditure (YOE) Project Cost Information:

Preliminary Engineering	\$73,500	Fund Cat	Federal	State	Local	Total
ROW Purchase:	\$0	1	\$1,200,000	\$300.000		\$1,500,000
Construction Engineering:	\$90,000	ļ	\$1,200,000	φ300,000		\$1,500,000
Construction Cost:	\$1,500,000	YOE Cost:	\$1,200,000	\$300,000		\$1,500,000
Contingencies:	\$150,000					
Indirect Costs:	\$76,200					
Total Project Cost	\$1,889,700					

# HOUSTON-GALVESTON MPO 2011-2014 TRANSPORTATION IMPROVEMENT PROGRAM SAFETY FY2011 PROJECTS TXDOT DISTRICT: HOUSTON

COUNTY SPONSOR
CSJ NUMBER STREET
MPO ID FROM LIMIT
SPONSOR ID TO LIMIT
PHASE LET DATE

Grouped by District, Statewide Program, Fiscal Year and Sorted by Street and CSJ Number

PEDESTRIAN WAY IMPROVEMENTS/SIDEWALKS,

WHITE OAK BAYOU MULTI-USE TRAIL, WEST HARRIS COUNTY

PROJECT DESCRIPTION

HARRIS TXDOT HOUSTON DISTRICT

0912-70-067 AT ALICE JOHNSON JR HIGH SCHOOL

15232

CHANNELVIEW ISD,

HARRIS COUNTY PRECINCT 2

C 8/1/2011

**Total Project Cost Information:** 

Year of Expenditure (YOE) Project Cost Information:

Preliminary Engineering	\$22,222	Fund Cat	Federal	State	Local	Total
ROW Purchase:	\$22,675	Q	\$453.500			\$453,500
Construction Engineering:	\$40,815	0	φ455,500		<b></b>	φ433,300
Construction Cost:	\$453,500	YOE Cost:	\$453,500			\$453,500
Contingencies:	\$45,350					
Indirect Costs:	\$23,038					
Total Project Cost	\$607,599					

HARRIS TXDOT HOUSTON DISTRICT
0912-70-068 AT BANG ELEMENTARY SCHOOL

MUD NO 9

15233

C 8/1/2011

Total Project Cost Information:

Year of Expenditure (YOE) Project Cost Information:

-		•	` <i>'</i>			
Preliminary Engineering	\$24,500	Fund Cat	Federal	State	Local	Total
ROW Purchase:	\$25,000	8	\$500.000			\$500.000
Construction Engineering:	\$45,000		Ψ300,000			Ψ300,000
Construction Cost:	\$500,000	YOE Cost:	\$500,000			\$500,000
Contingencies:	\$50,000					
Indirect Costs:	\$25,400					

HARRIS TXDOT HOUSTON DISTRICT

SIGNING AND PAVEMENT MARKINGS

3256-02-081 BW 8

**Total Project Cost** 

14117 0.118 E OF OLD HUMBLE RD

0.396 MI W OF LOCKWOOD DR

\$669,900

C 4/1/2011

**Total Project Cost Information:** 

Year of Expenditure (YOE) Project Cost Information:

-		•	• , ,			
Preliminary Engineering	\$57,370	Fund Cat	Federal	State	Local	Total
ROW Purchase:	\$292,703	10			\$1.170.810	\$1,170,810
Construction Engineering:	\$70,249				Ψ1,170,010	Ψ1,170,010
Construction Cost:	\$1,170,810	YOE Cost:			\$1,170,810	\$1,170,810
Contingencies:	\$117,081					
Indirect Costs:	\$59,477					

HARRIS TXDOT HOUSTON DISTRICT

SIGNALS AND ILLUMINATION

3256-02-082 BW 8

**Total Project Cost** 

14180 0.118 E OF OLD HUMBLE RD

0.396 MI W OF LOCKWOOD DR

\$1,767,689

C 4/1/2011

Total Project Cost Information: Year of Expenditure (YOE) Project Cost Information:

Preliminary Engineering	\$57,916	Fund Cat	Federal	State	Local	Total
ROW Purchase:	\$0	10			\$1.181.954	\$1.181.954
Construction Engineering:	\$70,917	10			\$1,101,954	\$1,101,934
Construction Cost:	\$1,181,954	YOE Cost:			\$1,181,954	\$1,181,954
Contingencies:	\$118,195					
Indirect Costs:	\$60,043					
Total Project Cost	\$1,489,026					

15049

## **HOUSTON-GALVESTON MPO** 2011-2014 TRANSPORTATION IMPROVEMENT PROGRAM **SAFETY FY2011 PROJECTS TXDOT DISTRICT: HOUSTON**

COUNTY SPONSOR **CSJ NUMBER** STREET MPO ID FROM LIMIT SPONSOR ID TO LIMIT PHASE LET DATE

Grouped by District, Statewide Program, Fiscal Year and Sorted by Street and CSJ Number

PROJECT DESCRIPTION

TXDOT HOUSTON DISTRICT FORT BEND

1258-02-030 FM 1093 REMOVE 90 DEGREE TURN N-S ACROSS OLD SF RR ALIGNMENT (OWNED BY METRO)

W OF FM 359/MAIN IN FULSHEAR

E OF FM 359/MAIN

С 8/1/2011

<b>Total Project Cost Information:</b>		Year of Expenditure (YOE) Project Cost Information:					
Preliminary Engineering	\$73,500	Fund Cat	Federal	State	Local	Total	
ROW Purchase:	\$75,000	1	\$400.000	\$100.000		\$500.000	
Construction Engineering:	\$90,000	I	\$400,000	\$100,000		\$500,000	
Construction Cost:	\$1,500,000	LOCAL CONT			\$1,000,000	\$1,000,000	
Contingencies:	\$150,000	YOE Cost:	\$400,000	\$100,000	\$1,000,000	\$1,500,000	
Indirect Costs:	\$76,200						

**HARRIS** TXDOT HOUSTON DISTRICT IMPROVE TRAFFIC SIGNAL

\$1.964.700

\$258,169

1685-03-091 FM 1960

**Total Project Cost** 

14857 AT WHITAKER DRIVE

8/1/2011

**Total Project Cost Information:** Year of Expenditure (YOE) Project Cost Information:

			. ( . ,			
Preliminary Engineering	\$9,442	Fund Cat	Federal	State	Local	Total
ROW Purchase:	\$9,635	8	\$173.423	\$19.269		\$192.692
Construction Engineering:	\$17,342		Ψ170,420	Ψ13,203		Ψ132,032
Construction Cost:	\$192,692	YOE Cost:	\$173,423	\$19,269		\$192,692
Contingencies:	\$19,269					
Indirect Costs:	\$9,789					

**BRAZORIA** TXDOT HOUSTON DISTRICT FOR WORK CONSISTANT OF THE MODERNIZATION OF **EXISTING TRAFFIC SIGNALS** 

1004-01-046 FM 524

**Total Project Cost** 

10677 **ENTRANCE TO PHILLIPS REFINERY** 

С 9/1/2010

**Total Project Cost Information:** Year of Expenditure (YOE) Project Cost Information:

•		•	` <i>'</i>			
Preliminary Engineering	\$7,840	Fund Cat	Federal	State	Local	Total
ROW Purchase:	\$8,000	1	\$128.000	\$32.000		\$160.000
Construction Engineering:	\$14,400	'	Ψ120,000	Ψ32,000		Ψ100,000
Construction Cost:	\$160,000	YOE Cost:	\$128,000	\$32,000		\$160,000
Contingencies:	\$16,000					
Indirect Costs:	\$8,128					
Total Project Cost	\$214,368					

**HARRIS** TXDOT HOUSTON DISTRICT IMPROVE TRAFFIC SIGNAL

0976-01-036 FM 865

14856 AT ALMEDA GENOA ROAD

С 8/1/2011

**Total Project Cost** 

**Total Project Cost Information:** Year of Expenditure (YOE) Project Cost Information:

\$370,385

Preliminary Engineering	\$13,546	Fund Cat	Federal	State	Local	Total
ROW Purchase:	\$13,822		\$248.803	\$27.645		\$276.448
Construction Engineering:	\$24,880		Ψ240,003	Ψ21,0 <del>4</del> 3		Ψ210,440
Construction Cost:	\$276,448	YOE Cost:	\$248,803	\$27,645		\$276,448
Contingencies:	\$27,645					
Indirect Costs:	\$14,044					

June 30, 2010 Houston-Galveston Area Council

# HOUSTON-GALVESTON MPO 2011-2014 TRANSPORTATION IMPROVEMENT PROGRAM SAFETY FY2011 PROJECTS TXDOT DISTRICT: HOUSTON

COUNTY SPONSOR
CSJ NUMBER STREET
MPO ID FROM LIMIT
SPONSOR ID TO LIMIT
PHASE LET DATE

Grouped by District, Statewide Program, Fiscal Year and Sorted by Street and CSJ Number

PROJECT DESCRIPTION

WIDEN RIGHT TURN LANES

IMPROVE TRAFFIC SIGNAL

MONTGOMERY TXDOT HOUSTON DISTRICT

0338-07-023 SH 105

15043 AT FOSTORIA RD

C 9/1/2010

**Total Project Cost Information:** 

Year of Expenditure (YOE) Project Cost Information:

Preliminary Engineering	\$17,150	Fund Cat	Federal	State	Local	Total
ROW Purchase:	\$17,500	1	\$280.000	\$70.000		\$350,000
Construction Engineering:	\$31,500	ı	Ψ200,000	Ψ10,000		ψ550,000
Construction Cost:	\$350,000	YOE Cost:	\$280,000	\$70,000		\$350,000
Contingencies:	\$35,000					
Indirect Costs:	\$17,780					
Total Project Cost	\$468,930					

GALVESTON TXDOT HOUSTON DISTRICT

0389-07-035 SH 146 14855 AT FM 1765

C 8/1/2011

Total Project Cost Information: Year of Expenditure (YOE) Project Cost Information:

\$258,169

rotar i rojout out imormation.		rear or Exponential of (10E) i reject coot information				
Preliminary Engineering	\$9,442	Fund Cat	Federal	State	Local	Total
ROW Purchase:	\$9,635	8	\$173.423	\$19.269		\$192.692
Construction Engineering:	\$17,342		ψ17 J, <del>4</del> 2J	Ψ19,209		Ψ192,092
Construction Cost:	\$192,692	YOE Cost:	\$173,423	\$19,269		\$192,692
Contingencies:	\$19,269					
Indirect Costs:	\$9,789					

GALVESTON TXDOT HOUSTON DISTRICT

0051-03-100 SH 3

**Total Project Cost** 

15056 UPRR OUTFALL DITCHES D AND E

DRAINAGE IMPROVEMENTS IN GALVESTON CO DRAINAGE

DISTRICT 2

C 3/1/2011

**Total Project Cost Information:** 

Year of Expenditure (YOE) Project Cost Information:

		· · · · · · · · · · · · · · · · · · ·				
Preliminary Engineering	\$12,740	Fund Cat	Federal	State	Local	Total
ROW Purchase:	\$13,000	1	\$208.000	\$52.000		\$260.000
Construction Engineering:	\$23,400		Ψ200,000	Ψ32,000		Ψ <b>2</b> 00,000
Construction Cost:	\$260,000	YOE Cost:	\$208,000	\$52,000		\$260,000
Contingencies:	\$26,000					
Indirect Costs:	\$13,208					
Total Project Cost	\$348 348					

BRAZORIA TXDOT HOUSTON DISTRICT

0178-03-147 SH 35

14853 AT MUSTANG ROAD

IMPROVE TRAFFIC SIGNAL

C 8/1/2011

Total Project Cost Information: Year of Expenditure (YOE) Project Cost Information:

Preliminary Engineering	\$13,546	Fund Cat	Federal	State	Local	Total
ROW Purchase:	\$13,822	Q	\$248.803	\$27.645		\$276,448
Construction Engineering:	\$24,880	0	Ψ <b>24</b> 0,003	φ21,043		\$270,440
Construction Cost:	\$276,448	YOE Cost:	\$248,803	\$27,645		\$276,448
Contingencies:	\$27,645					
Indirect Costs:	\$14,044					
Total Project Cost	\$370,385					

# HOUSTON-GALVESTON MPO 2011-2014 TRANSPORTATION IMPROVEMENT PROGRAM SAFETY FY2011 PROJECTS TXDOT DISTRICT: HOUSTON

COUNTY SPONSOR
CSJ NUMBER STREET
MPO ID FROM LIMIT
SPONSOR ID TO LIMIT
PHASE LET DATE

Grouped by District, Statewide Program, Fiscal Year and Sorted by Street and CSJ Number

INSTALL INTERSECTION FLASHING BEACON

PROJECT DESCRIPTION

BRAZORIA TXDOT HOUSTON DISTRICT

0178-03-148 SH 35

14854 AT JEPHSON LANE

C 8/1/2011

**Total Project Cost Information:** 

Year of Expenditure (YOE) Project Cost Information:

			( <u> </u>			
Preliminary Engineering	\$13,546	Fund Cat	Federal	State	Local	Total
ROW Purchase:	\$13,822	8	\$248.803	\$27.645		\$276,448
Construction Engineering:	\$24,880	<u> </u>	Ψ240,003	Ψ21,043		Ψ270,440
Construction Cost:	\$276,448	YOE Cost:	\$248,803	\$27,645		\$276,448
Contingencies:	\$27,645					
Indirect Costs:	\$14,044					
Total Project Cost	\$370,385					

HARRIS TXDOT HOUSTON DISTRICT UPGRADE/RECONSTRUCT TRAFFIC SIGNALS

0912-00-385 VA

15060 VARIOUS LOCATIONS DISTRICTWIDE

C 7/1/2011

Total Project Cost Information: Year of Expenditure (YOE) Project Cost Information:

rotar r roject ocot information	••	rour or Experient	and (102) 1 10jeot 00	ot illiorillation.		
Preliminary Engineering	\$49,000	Fund Cat	Federal	State	Local	Total
ROW Purchase:	\$50,000	1	\$800.000	\$200.000		\$1,000,000
Construction Engineering:	\$60,000		Ψ000,000	Ψ200,000		Ψ1,000,000
Construction Cost:	\$1,000,000	YOE Cost:	\$800,000	\$200,000		\$1,000,000
Contingencies:	\$100,000					
Indirect Costs:	\$50,800					

HARRIS TXDOT HOUSTON DISTRICT PAVEMENT MARKINGS (NON-SITE SPECIFIC)

0912-00-386 VA

**Total Project Cost** 

15058 VAR LOCATIONS OUTSIDE HARRIS COUNTY

\$1,309,800

C 6/1/2011

Total Project Cost Information: Year of Expenditure (YOE) Project Cost Information:

rotar rojout oout miorinatio	•••	rour or Exponent	.a.o (1.0 <u>–</u> ) 1.ojoot 00	ot illioilliatioill		
Preliminary Engineering	\$98,000	Fund Cat	Federal	State	Local	Total
ROW Purchase:	\$0	1	\$1,600,000	\$400.000		\$2,000,000
Construction Engineering:	\$120,000	<u>'</u>	Ψ1,000,000	Ψ+00,000		Ψ2,000,000
Construction Cost:	\$2,000,000	YOE Cost:	\$1,600,000	\$400,000		\$2,000,000
Contingencies:	\$200,000					
Indirect Costs:	\$101,600					
Total Project Cost	\$2,519,600					

HARRIS TXDOT HOUSTON DISTRICT PAVEMENT MARKINGS (NON-STIE SPECIFIC)

0912-72-212 VA

15059 VARIOUS LOCATIONS INSIDE HARRIS CTY

C 6/1/2011

Total Project Cost Information: Year of Expenditure (YOE) Project Cost Information:

-		•	` <i>'</i>			
Preliminary Engineering	\$98,000	Fund Cat	Federal	State	Local	Total
ROW Purchase:	\$0	1	\$1.600.000	\$400.000		\$2,000,000
Construction Engineering:	\$120,000		Ψ1,000,000	Ψ100,000		Ψ2,000,000
Construction Cost:	\$2,000,000	YOE Cost:	\$1,600,000	\$400,000		\$2,000,000
Contingencies:	\$200,000					
Indirect Costs:	\$101,600					
Total Project Cost	\$2,519,600					

June 30, 2010 Houston-Galveston Area Council

# HOUSTON-GALVESTON MPO 2011-2014 TRANSPORTATION IMPROVEMENT PROGRAM SAFETY FY2011 PROJECTS TXDOT DISTRICT: HOUSTON

COUNTY SPONSOR
CSJ NUMBER STREET
MPO ID FROM LIMIT
SPONSOR ID TO LIMIT
PHASE LET DATE

Grouped by District, Statewide Program, Fiscal Year and Sorted by Street and CSJ Number

INSTALL VIVDS AND INSTALL LOOPS

PROJECT DESCRIPTION

HARRIS TXDOT HOUSTON DISTRICT

VARIOUS LOCATIONS DISTRICTWIDE

VA VA

0912-00-336

C 12/1/2010

14147 VA

## **Total Project Cost Information:**

#### Year of Expenditure (YOE) Project Cost Information:

Preliminary Engineering	\$24,990	Fund Cat	Federal	State	Local	Total
ROW Purchase:	\$0	1	\$408.000	\$102.000		\$510,000
Construction Engineering:	\$45,900	<b>I</b>	φ400,000	\$102,000		\$510,000
Construction Cost:	\$510,000	YOE Cost:	\$408,000	\$102,000		\$510,000
Contingencies:	\$51,000					
Indirect Costs:	\$25,908					
Total Project Cost	\$657,798					

# HOUSTON-GALVESTON MPO 2011-2014 TRANSPORTATION IMPROVEMENT PROGRAM SAFETY FY2012 PROJECTS TXDOT DISTRICT: HOUSTON

COUNTY SPONSOR
CSJ NUMBER STREET
MPO ID FROM LIMIT
SPONSOR ID TO LIMIT
PHASE LET DATE

Grouped by District, Statewide Program, Fiscal Year and Sorted by Street and CSJ Number

PROJECT DESCRIPTION

IMPROVE TRAFFIC SIGNALS

HARRIS TXDOT HOUSTON DISTRICT

3256-01-098 BW 8

14883 AT W GULF BANK RD

C 8/1/2012

**Total Project Cost Information:** 

Total Project Cost	\$370 385
Indirect Costs:	\$14,044
Contingencies:	\$27,645
Construction Cost:	\$276,448
Construction Engineering:	\$24,880
ROW Purchase:	\$13,822
Preliminary Engineering	\$13,546

Year of Expenditure (YOE) Project Cost Information:

Total	Local	State	Federal	Fund Cat
\$276,448		\$27,645	\$248,803	8
\$276,448		\$27,645	\$248,803	YOE Cost:

IMPROVE TRAFFIC SIGNAL

HARRIS TXDOT HOUSTON DISTRICT

3256-02-086 BW 8

14884 AT JOHN F KENNEDY BLVD

C 8/1/2012

**Total Project Cost Information:** 

Year of Expenditure (YOE) Project Cost Information:

Total Project Cost	\$370,385
Indirect Costs:	\$14,044
Contingencies:	\$27,645
Construction Cost:	\$276,448
Construction Engineering:	\$24,880
ROW Purchase:	\$13,822
Preliminary Engineering	\$13,546

Fund Cat	Federal	State	Local	Total
8	\$248,803	\$27,645		\$276,448
YOE Cost:	\$248,803	\$27,645		\$276,448

HARRIS TXDOT HOUSTON DISTRICT IMPROVE TRAFFIC SIGNAL

3256-02-087 BW 8

14885 AT W HARDY ROAD

C 8/1/2012

Total Project Cost Information:

Year of Expenditure (YOE) Project Cost Information:

Preliminary Engineering	\$13,546	
ROW Purchase:	\$13,822	-
Construction Engineering:	\$24,880	_
Construction Cost:	\$276,448	
Contingencies:	\$27,645	
Indirect Costs:	\$14,044	
Total Project Cost	\$370,385	

Fund Cat	Federal	State	Local	Total
8	\$248,803	\$27,645		\$276,448
YOE Cost:	\$248,803	\$27,645		\$276,448

HARRIS TXDOT HOUSTON DISTRICT IMPROVE TRAFFIC SIGNAL

1258-04-059 FM 1093

14872 AT SHADOWBRIAR DRIVE

C 8/1/2012

Total Project Cost Information: Year of Expenditure (YOE) Project Cost Information:

<b>Total Project Cost</b>	\$258,169
Indirect Costs:	\$9,789
Contingencies:	\$19,269
Construction Cost:	\$192,692
Construction Engineering:	\$17,342
ROW Purchase:	\$9,635
Preliminary Engineering	\$9,442

-1_	Fund Cat	Federal	State	Local	Total
- _	8	\$173,423	\$19,269		\$192,692
- - - -	YOE Cost:	\$173,423	\$19,269		\$192,692

June 30, 2010 Houston-Galveston Area Council

# **HOUSTON-GALVESTON MPO** 2011-2014 TRANSPORTATION IMPROVEMENT PROGRAM **SAFETY FY2012 PROJECTS TXDOT DISTRICT: HOUSTON**

COUNTY SPONSOR **CSJ NUMBER** STREET MPO ID FROM LIMIT SPONSOR ID TO LIMIT PHASE LET DATE

Grouped by District, Statewide Program, Fiscal Year and Sorted by Street and CSJ Number

CENTER-LINE RUMBLE STRIPS

PROJECT DESCRIPTION

**BRAZORIA** TXDOT HOUSTON DISTRICT

1684-01-020 FM 1128

14859 0.039 MI S OF CR 101

SH 6

С 8/1/2012

**Total Project Cost Information:** 

### Year of Expenditure (YOE) Project Cost Information:

Preliminary Engineering	\$6,782
ROW Purchase:	\$0
Construction Engineering:	\$12,457
Construction Cost:	\$138,409
Contingencies:	\$13,841
Indirect Costs:	\$7,031
Total Project Cost	\$178 520

Fund Cat Federal State Local Total \$13,841 8 \$124,568 \$138,409 YOE Cost: \$124,568 \$13,841 \$138,409

CENTER-LINE RUMBLE STRIPS

**BRAZORIA** TXDOT BEAUMONT DISTRICT

1414-03-038 FM 1462 14860 FM 521

0.16 MI NW OF CR 944

С 8/1/2012

#### Year of Expenditure (YOE) Project Cost Information: **Total Project Cost Information:**

Total Project Cost	\$440,970
Indirect Costs:	\$16,720
Contingencies:	\$32,913
Construction Cost:	\$329,131
Construction Engineering:	\$29,622
ROW Purchase:	\$16,457
Preliminary Engineering	\$16,127

_	Fund Cat	Federal	State	Local	Total
_	8	\$296,218	\$32,913		\$329,131
_	YOE Cost:	\$296,218	\$32,913		\$329,131

**GALVESTON** TXDOT HOUSTON DISTRICT

IMPROVE TRAFFIC SIGNAL

0686-01-047 FM 1765

14867 AT 34TH STREET S

8/1/2012

#### **Total Project Cost Information:** Year of Expenditure (YOE) Project Cost Information:

Preliminary Engineering	\$9,442
ROW Purchase:	\$9,635
Construction Engineering:	\$17,342
Construction Cost:	\$192,692
Contingencies:	\$19,269
Indirect Costs:	\$9,789
Total Project Cost	\$258,169

Total	Local	State	Federal	Fund Cat
\$192,692		\$19,269	\$173,423	8
\$192,692		\$19,269	\$173,423	YOE Cost:

**HARRIS** TXDOT HOUSTON DISTRICT

FM 1960

IMPROVE TRAFFIC SIGNAL

1685-03-089 14873

AT W LAKE HOUSTON PARKWAY

4/1/2012

Preliminary Engineering	\$28,638	Fund Cat	Federal	State	Local	Total
ROW Purchase:	\$29,222	8	\$526.003	\$58.445		\$584,448
Construction Engineering:	\$52,600	0	\$520,005	φυο, <del>44</del> υ	<b></b>	<b>Φ</b> 004,440
Construction Cost:	\$584,448	YOE Cost:	\$526,003	\$58,445		\$584,448
Contingencies:	\$58,445					
Indirect Costs:	\$29,690					
Total Project Cost	\$783,043					

# **HOUSTON-GALVESTON MPO** 2011-2014 TRANSPORTATION IMPROVEMENT PROGRAM **SAFETY FY2012 PROJECTS TXDOT DISTRICT: HOUSTON**

COUNTY SPONSOR **CSJ NUMBER** STREET MPO ID FROM LIMIT SPONSOR ID TO LIMIT PHASE LET DATE

Grouped by District, Statewide Program, Fiscal Year and Sorted by Street and CSJ Number

PROJECT DESCRIPTION

TXDOT HOUSTON DISTRICT **HARRIS** 

FM 1960 AT E DENTON IMPROVE TRAFFIC SIGNAL

С 8/1/2012

1685-03-090

14874

**Total Project Cost Information:** 

Year of Expenditure (YOE) Project Cost Information:

Preliminary Engineering	\$10,290
ROW Purchase:	\$10,500
Construction Engineering:	\$18,900
Construction Cost:	\$210,005
Contingencies:	\$21,001
Indirect Costs:	\$10,668
Total Project Cost	\$281.365

Fund Cat Federal State Local Total 8 \$189,004 \$21,001 \$210,005 YOE Cost: \$189,004 \$21,001 \$210,005

CENTER-LINE RUMBLE STRIPS

**BRAZORIA** TXDOT HOUSTON DISTRICT

2523-02-064 FM 2004

14861 **GALVESTON COUNTY LINE** 

SH 36

С 8/1/2012

**Total Project Cost Information:** 

Year of Expenditure (YOE) Project Cost Information:

Total Project Cost	\$298,007
Indirect Costs:	\$11,737
Contingencies:	\$23,105
Construction Cost:	\$231,049
Construction Engineering:	\$20,794
ROW Purchase:	\$0
Preliminary Engineering	\$11,321

	Fund Cat	Federal	State	Local	Total
_	8	\$207,944	\$23,105		\$231,049
_	YOE Cost:	\$207,944	\$23,105		\$231,049

**CENTER-LINE RUMBLE STRIPS** 

2941-01-020 FM 2920 14875 BU 290H

**HARRIS** 

0.063 MI W OF SH 249

TXDOT HOUSTON DISTRICT

С 8/1/2012

**Total Project Cost Information:** 

Year of Expenditure (YOE) Project Cost Information:

Contingencies: Indirect Costs:	\$50,587 \$25.698
Contingencies:	\$50,587
Construction Cost:	\$505.869
Construction Engineering:	\$45,528
ROW Purchase:	\$25,293
Preliminary Engineering	\$24,788

	Fund Cat	Federal	State	Local	Total
-	8	\$455,282	\$50,587		\$505,869
_	YOE Cost:	\$455,282	\$50,587		\$505,869

**WALLER** TXDOT HOUSTON DISTRICT

**CENTER-LINE RUMBLE STRIPS** 

0543-01-061 FM 359

14888 0.08 MI N OF BU 290H

FORT BEND COUNTY LINE

С 8/1/2012 **Total Project Cost Information:** 

Preliminary Engineering	\$35,100
ROW Purchase:	\$0
Construction Engineering:	\$64,469
Construction Cost:	\$716,325
Contingencies:	\$71,633
Indirect Costs:	\$36,389
Total Project Cost	\$923,916

_	Fund Cat	Federal	State	Local	Total
_	8	\$644,692	\$71,633		\$716,325
-	YOE Cost:	\$644,692	\$71,633		\$716,325

J-81 Statewide Programs

# **HOUSTON-GALVESTON MPO** 2011-2014 TRANSPORTATION IMPROVEMENT PROGRAM **SAFETY FY2012 PROJECTS TXDOT DISTRICT: HOUSTON**

COUNTY SPONSOR **CSJ NUMBER** STREET MPO ID FROM LIMIT SPONSOR ID TO LIMIT PHASE LET DATE

Grouped by District, Statewide Program, Fiscal Year and Sorted by Street and CSJ Number

CENTER-LINE RUMBLE STRIPS

PROJECT DESCRIPTION

TXDOT HOUSTON DISTRICT WALLER

0523-02-042 FM 362 14889 FM 1488 FM 359

С 8/1/2012

**Total Project Cost Information:** 

Year of Expenditure (YOE) Project Cost Information:

Total Project Cost	\$996 755
Indirect Costs:	\$37,793
Contingencies:	\$74,396
Construction Cost:	\$743,958
Construction Engineering:	\$66,956
ROW Purchase:	\$37,198
Preliminary Engineering	\$36,454

Fund Cat Federal State Local Total \$669,562 8 \$74,396 \$743,958 YOE Cost: \$669,562 \$74,396 \$743,958

**CENTER-LINE RUMBLE STRIPS** 

FORT BEND TXDOT HOUSTON DISTRICT

0111-03-055 FM 521 14863 SH<sub>6</sub>

HARRIS COUNTY LINE

С 8/1/2012

Year of Expenditure (YOE) Project Cost Information: **Total Project Cost Information:** 

Preliminary Engineering	\$7,838
ROW Purchase:	\$0
Construction Engineering:	\$14,396
Construction Cost:	\$159,957
Contingencies:	\$15,996
Indirect Costs:	\$8,126
Total Project Cost	\$206,313

Fund Cat	Federal	State	Local	Total
8	\$143,961	\$15,996		\$159,957
YOE Cost:	\$143,961	\$15,996		\$159,957

**BRAZORIA** TXDOT HOUSTON DISTRICT

**CENTER-LINE RUMBLE STRIPS** 

1003-01-089 FM 523

С

14858 0.261 MI SE OF SH 35

> SH 332 8/1/2012

**Total Project Cost Information:** 

Year of Expenditure (YOE) Project Cost Information:

Preliminary Engineering	\$22,390
ROW Purchase:	\$0
Construction Engineering:	\$41,125
Construction Cost:	\$456,940
Contingencies:	\$45,694
Indirect Costs:	\$23,213
Total Project Cost	\$589,361

Total	Local	State	Federal	Fund Cat	
\$456,940		\$45,694	\$411,246	8	
\$456,940		\$45,694	\$411,246	YOE Cost:	

IMPROVE TRAFFIC SIGNAL

**HARRIS** TXDOT HOUSTON DISTRICT

1005-01-041 FM 525

14871 AT HARDY ROAD

8/1/2012

**Total Project Cost Information:** Year of Expenditure (YOE) Project Cost Information:

-	
Preliminary Engineering	\$13,546
ROW Purchase:	\$13,822
Construction Engineering:	\$24,880
Construction Cost:	\$276,448
Contingencies:	\$27,645
Indirect Costs:	\$14,044
Total Project Cost	\$370,385

	Fund Cat	Federal	State	Local	Total
-	8	\$248,803	\$27,645		\$276,448
	YOE Cost:	\$248,803	\$27,645		\$276,448

Houston-Galveston Area Council June 30, 2010

Local

Total

Total \$276,448 \$276,448

\$552,678

\$552,678

## **HOUSTON-GALVESTON MPO** 2011-2014 TRANSPORTATION IMPROVEMENT PROGRAM **SAFETY FY2012 PROJECTS TXDOT DISTRICT: HOUSTON**

COUNTY SPONSOR **CSJ NUMBER** STREET MPO ID FROM LIMIT SPONSOR ID TO LIMIT PHASE LET DATE

Grouped by District, Statewide Program, Fiscal Year and Sorted by Street and CSJ Number

State

\$55,268

\$55,268

PROJECT DESCRIPTION

CENTER-LINE RUMBLE STRIPS

FORT BEND TXDOT HOUSTON DISTRICT

0543-03-069 FM 762

14864 0.014 MI S OF FM 1640

FM 1462

С 8/1/2012

**Total Project Cost Information:** 

### Year of Expenditure (YOE) Project Cost Information:

Federal

\$497,410

\$497,410

\$55,268 \$28,076	
φσσ <u>=</u> ,σ.σ	
\$552 678	YOE Cost:
\$49,741 =	<u> </u>
\$0	Q
\$27,081	Fund Cat

TXDOT HOUSTON DISTRICT

IMPROVE TRAFFIC SIGNAL

**CENTER-LINE RUMBLE STRIPS** 

0500-03-569 IH 45 N

**HARRIS** 

14876 AT DOWLING ST

С 8/1/2012

#### **Total Project Cost Information:** Year of Expenditure (YOE) Project Cost Information:

\$370,385

\$370,385

Preliminary Engineering	\$13,546	Fund Cat	Federal	State	Local
ROW Purchase:	\$13,822	T und Cat	i euciai	State	Local
Construction Engineering:	\$24.880	8	\$248,803	\$27,645	
Construction Cost:	. , ,	YOE Cost:	\$248.803	\$27.645	
Construction Cost.	\$276,448	102 0001.	Ψ2 10,000	Ψ21,010	
Contingencies:	\$27,645				
Indirect Costs:	\$14,044				

**HARRIS** TXDOT HOUSTON DISTRICT IMPROVE TRAFFIC SIGNAL

0271-16-132 IH 610

**Total Project Cost** 

14877 AT WOODRIDGE ST

С 8/1/2012

#### **Total Project Cost Information:** Year of Expenditure (YOE) Project Cost Information:

-		•	` ,			
Preliminary Engineering	\$13,546	Fund Cat	Federal	State	Local	Total
ROW Purchase:	\$13,822	8	\$248.803	\$27.645		\$276.448
Construction Engineering:	\$24,880		Ψ2+0,000	Ψ21,040		Ψ210,440
Construction Cost:	\$276,448	YOE Cost:	\$248,803	\$27,645		\$276,448
Contingencies:	\$27,645					
Indirect Costs:	\$14,044					

**MONTGOMERY** TXDOT HOUSTON DISTRICT

0338-07-024 SH 105

**Total Project Cost** 

14887 SAN JACINTO COUNTY LINE

LIBERTY COUNTY LINE

С 8/1/2012

#### **Total Project Cost Information:** Year of Expenditure (YOE) Project Cost Information:

Preliminary Engineering	\$1,655	Fund Cat	Federal	State	Local	Total
ROW Purchase:	\$1,689	8	\$30.397	\$3.377		\$33.774
Construction Engineering:	\$3,040		Ψ50,591	ΨΟ,ΟΤΤ		Ψ55,774
Construction Cost:	\$33,774	YOE Cost:	\$30,397	\$3,377		\$33,774
Contingencies:	\$3,377					
Indirect Costs:	\$1,716					
Total Project Cost	\$45,250					

June 30, 2010 Houston-Galveston Area Council

# HOUSTON-GALVESTON MPO 2011-2014 TRANSPORTATION IMPROVEMENT PROGRAM SAFETY FY2012 PROJECTS TXDOT DISTRICT: HOUSTON

COUNTY SPONSOR
CSJ NUMBER STREET
MPO ID FROM LIMIT
SPONSOR ID TO LIMIT
PHASE LET DATE

Grouped by District, Statewide Program, Fiscal Year and Sorted by Street and CSJ Number

PROJECT DESCRIPTION

ADD LEFT TURN LANE

GALVESTON TXDOT HOUSTON DISTRICT

0389-06-101 SH 146 14869 AT FM 1764

C 8/1/2012

**Total Project Cost Information:** 

•	
Preliminary Engineering	\$7,002
ROW Purchase:	\$7,145
Construction Engineering:	\$12,860
Construction Cost:	\$142,893
Contingencies:	\$14,289
Indirect Costs:	\$7,259
Total Project Cost	\$191.448

Year of Expenditure (YOE) Project Cost Information:

 Fund Cat
 Federal
 State
 Local
 Total

 8
 \$128,604
 \$14,289
 -- \$142,893

 YOE Cost:
 \$128,604
 \$14,289
 -- \$142,893

IMPROVE TRAFFIC SIGNAL

st: \$120,004 \$14,209 --- \$142,c

HARRIS TXDOT HOUSTON DISTRICT

0389-13-055 SH 146 14881 AT BS 146E

C 8/1/2012

**Total Project Cost Information:** 

 Preliminary Engineering
 \$13,546

 ROW Purchase:
 \$13,822

 Construction Engineering:
 \$24,880

 Construction Cost:
 \$276,448

 Contingencies:
 \$27,645

 Indirect Costs:
 \$14,044

 Total Project Cost
 \$370,385

TXDOT HOUSTON DISTRICT

Year of Expenditure (YOE) Project Cost Information:

 Fund Cat
 Federal
 State
 Local
 Total

 8
 \$248,803
 \$27,645
 -- \$276,448

 YOE Cost:
 \$248,803
 \$27,645
 -- \$276,448

IMPROVE TRAFFIC SIGNAL

0598-01-093 SH 288

**HARRIS** 

14882 AT ALMEDA GENOA ROAD

C 8/1/2012

**Total Project Cost Information:** 

Year of Expenditure (YOE) Project Cost Information:

Preliminary Engineering	\$13,546
ROW Purchase:	\$13,822
Construction Engineering:	\$24,880
Construction Cost:	\$276,448
Contingencies:	\$27,645
Indirect Costs:	\$14,044
Total Project Cost	\$370.385

Total	Local	State	Federal	Fund Cat
\$276,448		\$27,645	\$248,803	8
\$276,448		\$27,645	\$248,803	YOE Cost:

Total Project Cost \$370,385

BRAZORIA TXDOT HOUSTON DISTRICT

CONSTRUCT TURNAROUND

0598-04-025 SH 288 15109 AT SH 35

C 8/1/2012

Preliminary Engineering	\$10,290	Fund Cat	Federal	State	Local	Total
ROW Purchase:	\$0	1	\$168.000	\$42.000		\$210.000
Construction Engineering:	\$18,900	!	\$ 100,000	<b>Φ42,000</b>	<b></b>	φ2 10,000
Construction Cost:	\$210,000	YOE Cost:	\$168,000	\$42,000		\$210,000
Contingencies:	\$21,000					
Indirect Costs:	\$10,668					
Total Project Cost	\$270.858					

# **HOUSTON-GALVESTON MPO** 2011-2014 TRANSPORTATION IMPROVEMENT PROGRAM **SAFETY FY2012 PROJECTS TXDOT DISTRICT: HOUSTON**

COUNTY SPONSOR **CSJ NUMBER** STREET MPO ID FROM LIMIT SPONSOR ID TO LIMIT PHASE LET DATE

Grouped by District, Statewide Program, Fiscal Year and Sorted by Street and CSJ Number

PROJECT DESCRIPTION

TXDOT HOUSTON DISTRICT **HARRIS** 

0051-02-079 SH 3 10935 AT FM 2351 INTERSECTION IMPROVEMENTS

С 11/1/2011

**Total Project Cost Information:** 

-	
Preliminary Engineering	\$113,582
ROW Purchase:	\$115,900
Construction Engineering:	\$139,080
Construction Cost:	\$2,318,000
Contingencies:	\$231,800
Indirect Costs:	\$117,754
Total Project Cost	\$3.036.116

Year of Expenditure (YOE) Project Cost Information:

Fund Cat Federal State Local Total \$2,318,000 1 \$2,318,000 YOE Cost: \$2,318,000 \$2,318,000

CENTER-LINE RUMBLE STRIPS

**BRAZORIA** TXDOT HOUSTON DISTRICT

0179-03-030 SH 35

14862 0.159 MI NE OF CR 639

MATAGORDA COUNTY LINE

С 8/1/2012

**Total Project Cost Information:** 

Year of Expenditure (YOE) Project Cost Information:

Total Project Cost	\$272,375
Indirect Costs:	\$10,728
Contingencies:	\$21,118
Construction Cost:	\$211,176
Construction Engineering:	\$19,006
ROW Purchase:	\$0
Preliminary Engineering	\$10,348

	Fund Cat	Federal	State	Local	Total
-	8	\$190,058	\$21,118		\$211,176
	YOE Cost:	\$190,058	\$21,118		\$211,176

**CENTER-LINE RUMBLE STRIPS** 

0188-02-042 SH 36

FORT BEND

14865 0.14 M S OF FM 2218

**BRAZORIA COUNTY LINE** 

TXDOT HOUSTON DISTRICT

С 8/1/2012

**Total Project Cost Information:** 

Year of Expenditure (YOE) Project Cost Information:

Preliminary Engineering	\$19,320
ROW Purchase:	\$0
Construction Engineering:	\$35,485
Construction Cost:	\$394,278
Contingencies:	\$39,428
Indirect Costs:	\$20,029
Total Project Cost	\$508,540

_	Fund Cat	Federal	State	Local	Total
-	8	\$354,850	\$39,428		\$394,278
-	YOE Cost:	\$354,850	\$39,428		\$394,278
-					

**HARRIS** TXDOT HOUSTON DISTRICT

IMPROVE TRAFFIC SIGNAL

1685-05-101 SH 6

14878 AT PIPING ROCK

8/1/2012

**Total Project Cost Information:** Year of Expenditure (YOE) Project Cost Information:

\$258,169

Preliminary Engineering	\$9,442	Fund Cat	Federal	State	Local	Total
ROW Purchase:	\$9,635	8	\$173.423	\$19.269		\$192.692
Construction Engineering:	\$17,342		Ψ170,420	Ψ10,200		Ψ102,002
Construction Cost:	\$192,692	YOE Cost:	\$173,423	\$19,269		\$192,692
Contingencies:	\$19,269					
Indirect Costs:	\$9,789					

June 30, 2010

**Total Project Cost** 

J-85 Statewide Programs

# **HOUSTON-GALVESTON MPO** 2011-2014 TRANSPORTATION IMPROVEMENT PROGRAM **SAFETY FY2012 PROJECTS TXDOT DISTRICT: HOUSTON**

COUNTY SPONSOR **CSJ NUMBER** STREET MPO ID FROM LIMIT SPONSOR ID TO LIMIT PHASE LET DATE

Grouped by District, Statewide Program, Fiscal Year and Sorted by Street and CSJ Number

PROJECT DESCRIPTION

IMPROVE TRAFFIC SIGNALS

TXDOT HOUSTON DISTRICT **HARRIS** 

1685-05-102 SH 6

14879 AT PATTERSON RD

С 8/1/2012

**Total Project Cost Information:** 

Year of Expenditure	(YOE)	Project (	Cost Inf	formation:
---------------------	-------	-----------	----------	------------

Total Project Cost	\$258 169	
Indirect Costs:	\$9,789	
Contingencies:	\$19,269	
Construction Cost:	\$192,692	
Construction Engineering:	\$17,342	=
ROW Purchase:	\$9,635	-
Preliminary Engineering	\$9,442	

Fund Cat Federal State Local Total \$173,423 \$19,269 \$192,692 YOE Cost: \$173,423 \$19,269 \$192,692

**CENTER-LINE RUMBLE STRIPS** 

**GALVESTON** TXDOT HOUSTON DISTRICT

0367-02-078 SH 87

14868 0.14 MI S OF SH 124

**HAMM** 

С 8/1/2012

Year of Expenditure (YOE) Project Cost Information: **Total Project Cost Information:** 

Preliminary Engineering	\$9,096
ROW Purchase:	\$0
Construction Engineering:	\$16,707
Construction Cost:	\$185,636
Contingencies:	\$18,564
Indirect Costs:	\$9,430
Total Project Cost	\$239,433

Fund Cat	Federal	State	Local	Total
8	\$167,072	\$18,564		\$185,636
YOE Cost:	\$167,072	\$18,564		\$185,636

TXDOT HOUSTON DISTRICT

**INSTALL TRAFFIC SIGNAL** 

3187-01-010 SH 99 14880 AT BS 146E

**HARRIS** 

С 8/1/2012

**Total Project Cost Information:** 

Voor of	Evnanditura	(VOE)	Droject	Coct	Information:

Preliminary Engineering	\$13,546
ROW Purchase:	\$13,822
Construction Engineering:	\$24,880
Construction Cost:	\$276,448
Contingencies:	\$27,645
Indirect Costs:	\$14,044
Total Project Cost	\$370,385

TOL COSt.	Ψ240,000	Ψ21,040		Ψ210,440
YOE Cost:	\$248.803	\$27.645		\$276.448
8	\$248,803	\$27,645		\$276,448
Fund Cat	Federal	State	Local	Total

Total \$52,594 \$52,594

FORT BEND TXDOT HOUSTON DISTRICT

**INSTALL ADVANCE WARNING** 

3510-04-040 SH 99 14866 AT FM 1093

8/1/2012

**Total Project Cost Information:** Year of Expenditure (YOE) Project Cost Information:

Preliminary Engineering	\$2,577	Fund Cat	Federal	State	Local
ROW Purchase:	\$0	0	¢47.225	<b>CE 3E0</b>	
Construction Engineering:	\$4,733	8	\$47,335	\$5,259	<b></b>
Construction Cost:	\$52,594	YOE Cost:	\$47,335	\$5,259	
Contingencies:	\$5,259				
Indirect Costs:	\$2,672				
Total Project Cost	\$67,836				

Houston-Galveston Area Council June 30, 2010

# HOUSTON-GALVESTON MPO 2011-2014 TRANSPORTATION IMPROVEMENT PROGRAM SAFETY FY2012 PROJECTS TXDOT DISTRICT: HOUSTON

COUNTY SPONSOR
CSJ NUMBER STREET
MPO ID FROM LIMIT
SPONSOR ID TO LIMIT
PHASE LET DATE

Grouped by District, Statewide Program, Fiscal Year and Sorted by Street and CSJ Number

PROJECT DESCRIPTION

HARRIS TXDOT HOUSTON DISTRICT

0912-70-054 ST EMANUEL ST
 14870 AT LEELAND ST

INSTALL TRAFFIC SIGNAL

C 8/1/2012

**Total Project Cost Information:** 

Year of Expenditure (YOE) Project Cost Information:

Preliminary Engineering	\$9,442	
ROW Purchase:	\$9,635	-
Construction Engineering:	\$17,342	=
Construction Cost:	\$192,692	
Contingencies:	\$19,269	
Indirect Costs:	\$9,789	
Total Project Cost	\$258,169	

 Fund Cat
 Federal
 State
 Local
 Total

 8
 \$173,423
 -- \$19,269
 \$192,692

 YOE Cost:
 \$173,423
 -- \$19,269
 \$192,692

IMPROVE INTERSECTIONS (SAFETY ISSUES)

HARRIS TXDOT HOUSTON DISTRICT

0912-00-324 TXDOT HOUSTON DISTRICT

14139 VARIOUS LOCATIONS DISTRICTWIDE

C 8/1/2012

**Total Project Cost Information:** 

Year of Expenditure (YOE) Project Cost Information:

Total Project Cost	\$908,714
Indirect Costs:	\$35,791
Contingencies:	\$70,454
Construction Cost:	\$704,539
Construction Engineering:	\$63,409
ROW Purchase:	\$0
Preliminary Engineering	\$34,522

Fund Cat	Federal	State	Local	Total
1	\$563,631	\$140,908		\$704,539
YOE Cost:	\$563,631	\$140,908		\$704,539

Total Project Cost \$908,714

TXDOT HOUSTON DISTRICT

IMPROVE TRAFFIC SIGNAL

0050-08-091 US 290 14886 AT WEST RD

C 8/1/2012

**HARRIS** 

**Total Project Cost Information:** 

Year of Expenditure (YOE) Project Cost Information:

Preliminary Engineering	\$13,546
ROW Purchase:	\$13,822
Construction Engineering:	\$24,880
Construction Cost:	\$276,448
Contingencies:	\$27,645
Indirect Costs:	\$14,044
Total Project Cost	\$370,385

<u> </u>	Fund Cat	Federal	State	Local	Total
2	8	\$248,803	\$27,645		\$276,448
3	YOE Cost:	\$248,803	\$27,645		\$276,448
-					

Total Project Cost \$370,385

HARRIS TXDOT HOUSTON DISTRICT NEW TRAFFIC SIGNALS

0912-00-381 VA

15077 VARIOUS LOCATIONS DISTRICTWIDE

C 9/1/2011

Total Project Cost Information: Year of Expenditure (YOE) Project Cost Information:

<b>Total Project Cost</b>	\$3,274,500
Indirect Costs:	\$127,000
Contingencies:	\$250,000
Construction Cost:	\$2,500,000
Construction Engineering:	\$150,000
ROW Purchase:	\$125,000
Preliminary Engineering	\$122,500

_	Fund Cat	Federal	State	Local	Total
_	1	\$2,000,000	\$500,000		\$2,500,000
-	YOE Cost:	\$2,000,000	\$500,000		\$2,500,000

June 30, 2010 Houston-Galveston Area Council

# HOUSTON-GALVESTON MPO 2011-2014 TRANSPORTATION IMPROVEMENT PROGRAM SAFETY FY2012 PROJECTS TXDOT DISTRICT: HOUSTON

COUNTY SPONSOR
CSJ NUMBER STREET
MPO ID FROM LIMIT
SPONSOR ID TO LIMIT
PHASE LET DATE

Grouped by District, Statewide Program, Fiscal Year and Sorted by Street and CSJ Number

FLOW SIGNAL REHABILITATION

PROJECT DESCRIPTION

HARRIS TXDOT HOUSTON DISTRICT

0912-00-414 VA

15101 VARIOUS LOCATIONS DISTRICTWIDE

C 6/1/2012

**Total Project Cost Information:** 

Year of Expenditure (YOE) Project Cost Information:

\$14,700	Fund Cat	Federal	State	Local	Total
\$15,000	1	\$240,000	000 002		\$300,000
\$27,000 =	· · · · · · · · · · · · · · · · · · ·	Ψ240,000	Ψ00,000		ψ300,000
\$300,000	YOE Cost:	\$240,000	\$60,000		\$300,000
\$30,000					
\$15,240					
\$401,940					
	\$15,000 = \$15,000 = \$300,000 \$30,000 \$15,240	\$15,000 \$27,000 \$300,000 \$30,000 \$15,240	\$15,000 \$27,000 \$300,000 \$30,000 \$15,240	\$15,000 \$27,000 \$300,000 \$30,000 \$15,240	\$15,000 \$27,000 \$300,000 \$30,000 \$15,240

HARRIS TXDOT HOUSTON DISTRICT

0912-00-417 VA

15106 VARIOUS LOCATIONS DISTRICTWIDE

C 7/1/2012

Total Project Cost Information: Year of Expenditure (YOE) Project Cost Information:

· · · · · · · · · · · · · · · · · · ·						
Preliminary Engineering	\$88,200	Fund Cat	Federal	State	Local	Total
ROW Purchase:	\$90,000	1	\$1,440,000	\$360.000		\$1,800,000
Construction Engineering:	\$108,000	-	Ψ1,++0,000	Ψ300,000		ψ1,000,000
Construction Cost:	\$1,800,000	YOE Cost:	\$1,440,000	\$360,000		\$1,800,000
Contingencies:	\$180,000					
Indirect Costs:	\$91,440					

Total Project Cost \$2,357,640

PAVEMENT MARKINGS (NON-SITE SPECIFIC)

UPGRADE/RECONSTRUCT TRAFFIC SIGNALS

0912-00-419 VA

**HARRIS** 

15102 VARIOUS LOCATIONS OUTSIDE HARRIS CO

TXDOT HOUSTON DISTRICT

C 6/1/2012

Total Project Cost Information: Year of Expenditure (YOE) Project Cost Information:

Preliminary Engineering	\$73,500	Fund Cat	Federal	State	Local	Total
ROW Purchase:	\$0	1	\$1,200,000	\$300.000		\$1,500,000
Construction Engineering:	\$90,000	<u> </u>	\$1,200,000	ψ300,000		ψ1,500,000
Construction Cost:	\$1,500,000	YOE Cost:	\$1,200,000	\$300,000		\$1,500,000
Contingencies:	\$150,000					
Indirect Costs:	\$76 200					

HARRIS TXDOT HOUSTON DISTRICT

PAVEMENT MARKINGS (NON-SITE SPECIFIC)

0912-72-235 VA

**Total Project Cost** 

15103 VARIOUS LOCATIONS IN HARRIS COUNTY

\$1,889,700

C 6/1/2012

Preliminary Engineering	\$49,000	Fund Cat	Federal	State	Local	Total
ROW Purchase:	\$0	1	\$800.000	\$200.000		\$1,000,000
Construction Engineering:	\$60,000	ı	ψουσ,σοσ	Ψ200,000		Ψ1,000,000
Construction Cost:	\$1,000,000	YOE Cost:	\$800,000	\$200,000		\$1,000,000
Contingencies:	\$100,000					
Indirect Costs:	\$50,800					
Total Project Cost	\$1,259,800					

Local

Total

\$666,381

# HOUSTON-GALVESTON MPO 2011-2014 TRANSPORTATION IMPROVEMENT PROGRAM SAFETY FY2013 PROJECTS TXDOT DISTRICT: HOUSTON

COUNTY SPONSOR
CSJ NUMBER STREET
MPO ID FROM LIMIT
SPONSOR ID TO LIMIT
PHASE LET DATE

Grouped by District, Statewide Program, Fiscal Year and Sorted by Street and CSJ Number

PROJECT DESCRIPTION

GALVESTON TXDOT HOUSTON DISTRICT

0686-01-046 FM 1765

INSTALL INTERSECTION FLASHING BEACON AND ADD LEFT

TURN LANE

14892 AT 33RD STREET S

C 8/1/2013

### **Total Project Cost Information:**

### Year of Expenditure (YOE) Project Cost Information:

-		•	` , ·
Preliminary Engineering	\$32,653	Fund Cat	Federal
ROW Purchase:	\$33,319	8	\$599,743
Construction Engineering:	\$59,974	0	φυθθ,743
Construction Cost:	\$666,381	YOE Cost:	\$599,743
Contingencies:	\$66,638		
Indirect Costs:	\$33,852		
Total Project Cost	\$892.817		

\$666,381 --- \$666,381 --- \$666,381

State

\$66,638

HARRIS TXDOT HOUSTON DISTRICT

1685-01-095 FM 1960 15127 US 290 SH 249

C 9/1/2012

**Total Project Cost Information:** 

### Year of Expenditure (YOE) Project Cost Information:

Preliminary Engineering	\$24,500
ROW Purchase:	\$0
Construction Engineering:	\$45,000
Construction Cost:	\$500,000
Contingencies:	\$50,000
Indirect Costs:	\$25,400
Total Project Cost	\$644,900

Total	Local	State	Federal	Fund Cat	
\$500,000		\$100,000	\$400,000	- 1	_
\$500,000		\$100,000	\$400,000	YOE Cost:	_

PAVEMENT MARKINGS

Fotal Project Cost \$644,900

HARRIS TXDOT HOUSTON DISTRICT

1685-02-049 FM 1960 15125 IH 45

6.5 MI E OF IH 45 (HUMBLE BYPASS)

C 9/1/2012

### **Total Project Cost Information:**

### Year of Expenditure (YOE) Project Cost Information:

Preliminary Engineering	\$17,150
ROW Purchase:	\$0
Construction Engineering:	\$31,500
Construction Cost:	\$350,000
Contingencies:	\$35,000
Indirect Costs:	\$17,780
Total Project Cost	\$451,430

_	Fund Cat	Federal	State	Local	Total
_	1	\$280,000	\$70,000		\$350,000
_	YOE Cost:	\$280,000	\$70,000		\$350,000

Total Project Cost\$451,430HARRISTXDOT HOUSTON DISTRICT

PAVEMENT MARKINGS

PAVEMENT MARKINGS

1685-03-087 FM 1960

15126 6.5 MI E OF IH 45 (HUMBLE BYPASS)

US 59

C 9/1/2012

Total Project Cost Information:

			· ( - , - ,			
Preliminary Engineering	\$7,350	Fund Cat	Federal	State	Local	Total
ROW Purchase:	\$0	1	\$120.000	\$30.000		\$150.000
Construction Engineering:	\$13,500	<u> </u>	φ120,000	φ30,000		\$150,000
Construction Cost:	\$150,000	YOE Cost:	\$120,000	\$30,000		\$150,000
Contingencies:	\$15,000					
Indirect Costs:	\$7,620					
Total Project Cost	\$193,470					

J-89 Statewide Programs

# **HOUSTON-GALVESTON MPO** 2011-2014 TRANSPORTATION IMPROVEMENT PROGRAM **SAFETY FY2013 PROJECTS TXDOT DISTRICT: HOUSTON**

COUNTY SPONSOR **CSJ NUMBER** STREET MPO ID FROM LIMIT SPONSOR ID TO LIMIT PHASE LET DATE

Grouped by District, Statewide Program, Fiscal Year and Sorted by Street and CSJ Number

PROJECT DESCRIPTION

HIGH MAST ILLUMINATION

TXDOT HOUSTON DISTRICT **HARRIS** 

0508-01-332 IH 10 E 15159 **MERCURY** 

UVALDE

С 7/1/2013

**Total Project Cost Information:** 

### Year of Expenditure (YOE) Project Cost Information:

Indirect Costs:	\$45,720 \$1,160,820	
Contingencies:	\$90,000	
Construction Cost:	\$900,000	YOE Cost:
Construction Engineering:	\$81,000	
ROW Purchase:	\$0	1
Preliminary Engineering	\$44,100	Fund Cat

Federal State Local Total \$720,000 \$180,000 \$900,000 \$900,000 \$720,000 \$180,000

HIGH MAST ILLUMINATION **HARRIS** TXDOT HOUSTON DISTRICT

0271-16-131 IH 610

15160 .122 MILES WST OF SH 35

.228 MILES WEST OF LONG DRIVE

С 8/1/2013

### **Total Project Cost Information:**

### Year of Expenditure (YOE) Project Cost Information:

Total Project Cost	\$1,385,780
Indirect Costs:	\$55,880
Contingencies:	\$110,000
Construction Cost:	\$1,100,000
Construction Engineering:	\$66,000
ROW Purchase:	\$0
Preliminary Engineering	\$53,900

	Fund Cat	Federal	State	Local	Total
-	1	\$880,000	\$220,000		\$1,100,000
-	YOE Cost:	\$880,000	\$220,000		\$1,100,000

**GALVESTON** TXDOT HOUSTON DISTRICT IMPROVE TRAFFIC SIGNAL AND ADD LEFT TURN LANE

0389-06-100 SH 146 14893 AT FM 517

С 8/1/2013

### **Total Project Cost Information:**

### Year of Expenditure (YOE) Project Cost Information:

Preliminary Engineering	\$41,624
ROW Purchase:	\$42,473
Construction Engineering:	\$76,452
Construction Cost:	\$849,463
Contingencies:	\$84,946
Indirect Costs:	\$43,153
Total Project Cost	\$1,138,111

Total	Local	State	Federal	Fund Cat
\$849,463		\$84,946	\$764,517	8
\$849,463		\$84,946	\$764,517	YOE Cost:

**HARRIS** HIGH MAST ILLUMINATION TXDOT HOUSTON DISTRICT

0502-01-206 SH 225 15137 WAFER STREET

BW 8

2/1/2013 **Total Project Cost Information:** 

# Year of Expenditure (YOE) Project Cost Information:

Preliminary Engineering	\$117,600	Fund Cat	Federal	State	Local	Total
ROW Purchase:	\$0	1	\$1,920,000	\$480.000		\$2,400,000
Construction Engineering:	\$144,000	ı	Ψ1,920,000	Ψ+00,000		Ψ2,400,000
Construction Cost:	\$2,400,000	YOE Cost:	\$1,920,000	\$480,000		\$2,400,000
Contingencies:	\$240,000					
Indirect Costs:	\$121,920					
Total Project Cost	\$3,023,520					

Houston-Galveston Area Council

# HOUSTON-GALVESTON MPO 2011-2014 TRANSPORTATION IMPROVEMENT PROGRAM SAFETY FY2013 PROJECTS TXDOT DISTRICT: HOUSTON

COUNTY SPONSOR
CSJ NUMBER STREET
MPO ID FROM LIMIT
SPONSOR ID TO LIMIT
PHASE LET DATE

Grouped by District, Statewide Program, Fiscal Year and Sorted by Street and CSJ Number

PROJECT DESCRIPTION

CONSTRUCT U-TURN

BRAZORIA TXDOT HOUSTON DISTRICT

0598-02-094 SH 288 15129 AT SH 6

C 10/1/2012

**Total Project Cost Information:** 

Year of Expenditure (YOE) Project Cost Information:

\$15,680	Fund Cat	Federal	04-4-		
		i Guerai	State	Local	Total
\$0	1	\$256,000	\$64,000		\$320,000
\$28,800 =		Ψ200,000	ΨΟ¬,σσσ		Ψ020,000
\$320,000	YOE Cost:	\$256,000	\$64,000		\$320,000
\$32,000					
\$16,256					
\$412,736					
	\$320,000 \$32,000 \$16,256	\$28,800 \$320,000 \$32,000 \$16,256	\$28,800 \$320,000 \$32,000 \$16,256	\$28,800 \$320,000 \$32,000 \$16,256	\$28,800 \$320,000 \$32,000 \$16,256

HARRIS TXDOT HOUSTON DISTRICT NEW TRAFFIC SIGNALS

0912-00-413 VA

15151 VARIOUS LOCATIONS DISTRICTWIDE

C 4/1/2013

Total Project Cost Information: Year of Expenditure (YOE) Project Cost Information:

\$1,964,700

rotar r rojout Goot information	••	rour or Exponent	.a.o (10=) 110joot 00	ot iiiioiiiiatioiii		
Preliminary Engineering	\$73,500	Fund Cat	Federal	State	Local	Total
ROW Purchase:	\$75,000	1	\$1,200,000	\$300.000		\$1,500,000
Construction Engineering:	\$90,000	· ·	\$1,200,000	ψ300,000		Ψ1,300,000
Construction Cost:	\$1,500,000	YOE Cost:	\$1,200,000	\$300,000		\$1,500,000
Contingencies:	\$150,000					
Indirect Costs:	\$76,200					

HARRIS TXDOT HOUSTON DISTRICT IMPROVE INTERSECTIONS (SAFETY ISSUES)

0912-00-415 VA

**Total Project Cost** 

15120 VARIOUS LOCATIONS DISTRICTWIDE

C 9/1/2012

Total Project Cost Information: Year of Expenditure (YOE) Project Cost Information:

		•				
Preliminary Engineering	\$49,000	Fund Cat	Federal	State	Local	Total
ROW Purchase:	\$0	1	\$800.000	\$200.000		\$1,000,000
Construction Engineering:	\$60,000	•	Ψ000,000	Ψ200,000		Ψ1,000,000
Construction Cost:	\$1,000,000	YOE Cost:	\$800,000	\$200,000		\$1,000,000
Contingencies:	\$100,000					
Indirect Costs:	\$50,800					
Total Project Cost	\$1,259,800					

HARRIS TXDOT HOUSTON DISTRICT NEW TRAFFIC SIGNALS

0912-00-420 VA

15122 VARIOUS LOCATIONS DISTRICTWIDE

9/1/2012

Total Project Cost Information: Year of Expenditure (YOE) Project Cost Information:

Preliminary Engineering	\$98,000	Fund Cat	Federal	State	Local	Total
ROW Purchase:	\$100,000	1	\$1.600.000	\$400.000		\$2.000.000
Construction Engineering:	\$120,000	ı	\$1,000,000	φ <del>4</del> 00,000		\$2,000,000
Construction Cost:	\$2,000,000	YOE Cost:	\$1,600,000	\$400,000		\$2,000,000
Contingencies:	\$200,000					
Indirect Costs:	\$101,600					
Total Project Cost	\$2,619,600					

June 30, 2010 Houston-Galveston Area Council

# HOUSTON-GALVESTON MPO 2011-2014 TRANSPORTATION IMPROVEMENT PROGRAM SAFETY FY2013 PROJECTS TXDOT DISTRICT: HOUSTON

COUNTY SPONSOR
CSJ NUMBER STREET
MPO ID FROM LIMIT
SPONSOR ID TO LIMIT
PHASE LET DATE

Grouped by District, Statewide Program, Fiscal Year and Sorted by Street and CSJ Number

PROJECT DESCRIPTION

HARRIS TXDOT HOUSTON DISTRICT

0912-00-440 VA

15161 VARIOUS LOCATIONS DISTRICTWIDE

UPGRADE/RECONSTRUCT TRAFFIC SIGNALS

C 8/1/2013

**Total Project Cost Information:** 

Year of Expenditure (YOE) Project Cost Information:

Preliminary Engineering	\$68,600	Fund Cat	Federal	State	Local	Total
ROW Purchase:	\$70,000	1	\$1.120.000	\$280.000		\$1,400,000
Construction Engineering:	\$84,000		Ψ1,120,000	Ψ200,000		Ψ1,400,000
Construction Cost:	\$1,400,000	YOE Cost:	\$1,120,000	\$280,000		\$1,400,000
Contingencies:	\$140,000					
Indirect Costs:	\$71,120					
Total Project Cost	\$1,833,720					

HARRIS TXDOT HOUSTON DISTRICT

PAVEMENT MARKINGS (NON-SITE SPECIFIC)

0912-00-444 VA

15155 VARIOUS LOCATIONS OUTSIDE HARRIS CO

C 5/1/2013

Total Project Cost Information: Year of Expenditure (YOE) Project Cost Information:

rotar i rojoot Goot iiiioiiiiatioi	••	rour or Exponent		ot imormation.		
Preliminary Engineering	\$98,000	Fund Cat	Federal	State	Local	Total
ROW Purchase:	\$0	1	\$1,600,000	\$400.000		\$2,000,000
Construction Engineering:	\$120,000	!	ψ1,000,000	Ψ+00,000		Ψ2,000,000
Construction Cost:	\$2,000,000	YOE Cost:	\$1,600,000	\$400,000		\$2,000,000
Contingencies:	\$200,000					
Indirect Costs:	\$101 600					

FORT BEND TXDOT HOUSTON DISTRICT

CIPP PIPE LINER AT CROSS CULVERTS

0912-34-171 VA

**Total Project Cost** 

15123 VARIOUS LOCATIONS COUNTYWIDE

\$2,519,600

\$1,004,850

C 9/1/2012

Total Project Cost Information: Year of Expenditure (YOE) Project Cost Information:

•		•	` '			
Preliminary Engineering	\$36,750	Fund Cat	Federal	State	Local	Total
ROW Purchase:	\$37,500	1	\$600.000	\$150.000		\$750.000
Construction Engineering:	\$67,500		Ψ000,000	Ψ100,000		Ψ100,000
Construction Cost:	\$750,000	YOE Cost:	\$600,000	\$150,000		\$750,000
Contingencies:	\$75,000					
Indirect Costs:	\$38,100					

HARRIS TXDOT HOUSTON DISTRICT

PAVEMENT MARKINGS (NON-SITE SPECIFIC)

0912-72-265 VA

**Total Project Cost** 

15156 VARIOUS LOCATIONS IN HARRIS COUNTY

5/1/2013

Preliminary Engineering	\$98,000	Fund Cat	Federal	State	Local	Total
ROW Purchase:	\$0	1	\$1,600,000	\$400.000		\$2,000,000
Construction Engineering:	\$120,000		Ψ1,000,000	Ψ+00,000		Ψ2,000,000
Construction Cost:	\$2,000,000	YOE Cost:	\$1,600,000	\$400,000		\$2,000,000
Contingencies:	\$200,000					
Indirect Costs:	\$101,600					
Total Project Cost	\$2,519,600					

## **HOUSTON-GALVESTON MPO** 2011-2014 TRANSPORTATION IMPROVEMENT PROGRAM **SAFETY FY2014 PROJECTS TXDOT DISTRICT: HOUSTON**

COUNTY SPONSOR **CSJ NUMBER** STREET MPO ID FROM LIMIT SPONSOR ID TO LIMIT PHASE LET DATE

Grouped by District, Statewide Program, Fiscal Year and Sorted by Street and CSJ Number

PROJECT DESCRIPTION

TXDOT HOUSTON DISTRICT **HARRIS** 

0508-01-033 IH 10 E

15173 JOHN RALSTON

FEDERAL RD

С 11/1/2013 **Total Project Cost Information:**  REPLACE FIBER OPTIC CABLE REMOVED BY OTHER

CONSTRUCTION

Year of Expenditure (YOE) Project Cost Information:

Preliminary Engineering	\$29,400
ROW Purchase:	\$0
Construction Engineering:	\$54,000
Construction Cost:	\$600,000
Contingencies:	\$60,000
Indirect Costs:	\$30,480
Total Project Cost	\$773.880

Fund Cat Federal State Local Total \$120,000 \$600,000 1 \$480,000 YOE Cost: \$480,000 \$120,000 \$600,000

HIGH MAST ILLUMINATION

**HARRIS** TXDOT HOUSTON DISTRICT

0271-16-130 IH 610

15163 .228 MILES WEST OF LONG DRIVE

.241 MILES EAST OF SH 288

TXDOT HOUSTON DISTRICT

С 9/1/2013

Year of Expenditure (YOE) Project Cost Information: **Total Project Cost Information:** 

Preliminary Engineering	\$196,000
ROW Purchase:	\$0
Construction Engineering:	\$240,000
Construction Cost:	\$4,000,000
Contingencies:	\$400,000
Indirect Costs:	\$203,200
Total Project Cost	\$5,039,200

_	Fund Cat	Federal	State	Local	Total
	1	\$3,200,000	\$800,000		\$4,000,000
-	YOE Cost:	\$3,200,000	\$800,000		\$4,000,000

ADD 10-FOOT SHOULDERS AND OVERLAY

0027-06-051 **US 90A** 12819 FM 1952 SPUR 10

FORT BEND

С 3/1/2014

**Total Project Cost Information:** Year of Expenditure (YOE) Project Cost Information:

Preliminary Engineering	\$509,600
ROW Purchase:	\$520,000
Construction Engineering:	\$520,000
Construction Cost:	\$10,400,000
Contingencies:	\$1,040,000
Indirect Costs:	\$528,320
Total Project Cost	\$13,517,920

_	Fund Cat	Federal	State	Local	Total
_	1		\$10,400,000		\$10,400,000
_	YOE Cost:		\$10,400,000		\$10,400,000

**FORT BEND** TXDOT HOUSTON DISTRICT

ADD 10-FOOT SHOULDERS AND OVERLAY

0027-06-052 **US 90A** 12820 WHARTON C/L

FM 1952

3/1/2014 **Total Project Cost Information:** 

-		-	` '			
Preliminary Engineering	\$304,927	Fund Cat	Federal	State	Local	Total
ROW Purchase:	\$311,150	1		\$6.223.000		\$6,223,000
Construction Engineering:	\$311,150			Ψ0,223,000		Ψ0,223,000
Construction Cost:	\$6,223,000	YOE Cost:		\$6,223,000		\$6,223,000
Contingencies:	\$622,300					
Indirect Costs:	\$316,128					
Total Project Cost	\$8,088,655					

# HOUSTON-GALVESTON MPO 2011-2014 TRANSPORTATION IMPROVEMENT PROGRAM SAFETY FY2014 PROJECTS TXDOT DISTRICT: HOUSTON

COUNTY SPONSOR
CSJ NUMBER STREET
MPO ID FROM LIMIT
SPONSOR ID TO LIMIT
PHASE LET DATE

Grouped by District, Statewide Program, Fiscal Year and Sorted by Street and CSJ Number

UPGRADE/RECONSTRUCT TRAFFIC SIGNALS

PROJECT DESCRIPTION

HARRIS TXDOT HOUSTON DISTRICT

0912-00-441 VA

15171 VARIOUS LOCATIONS DISTRICTWIDE

C 10/1/2013

Total Project Cost Information	1:	rear of Expenditure (10E) Project Cost information:				
Preliminary Engineering	\$68,600	Fund Cat	Federal	State	Local	Total
ROW Purchase:	\$70,000	1	\$1.120.000	\$280.000		\$1,400,000
Construction Engineering:	\$84,000	Į.	\$1,120,000	\$200,000		\$1,400,000
Construction Cost:	\$1,400,000	YOE Cost:	\$1,120,000	\$280,000		\$1,400,000
Contingencies:	\$140,000					
Indirect Costs:	\$71,120					
Total Project Cost	\$1,833,720					

Local

Total

\$450,326

\$450,326

PHASE

# HOUSTON-GALVESTON MPO 2011-2014 TRANSPORTATION IMPROVEMENT PROGRAM BRIDGE REPLACEMENT AND REHABILITATION FY2011 PROJECTS

COUNTY SPONSOR
CSJ NUMBER STREET
MPO ID FROM LIMIT
SPONSOR ID TO LIMIT

**TXDOT DISTRICT: BEAUMONT** 

Grouped by District, Statewide Program, Fiscal Year and Sorted by Street and CSJ Number

**REPLACE BRIDGE & APPROACHES** 

PROJECT DESCRIPTION

LIBERTY TXDOT BEAUMONT DISTRICT

LET DATE

0920-02-070 CR 2132

15000 AT FIELDS BRANCH

C 10/1/2010

Total Project Cost Information: Year of Expenditure (YOE) Project Cost Information:

\$22,066 Preliminary Engineering Fund Cat Federal **ROW Purchase:** \$22,516 6 \$360,260 \$90,066 Construction Engineering: \$40,529 YOE Cost: \$360,260 \$90,066 Construction Cost: \$450,326 Contingencies: \$45,033 Indirect Costs: \$22,877 \$603,347 **Total Project Cost** 

LIBERTY TXDOT BEAUMONT DISTRICT

1685-04-017 FM 1960 14552 AT UP RR CONSTRUCT RAILROAD GRADE SEPARATION STRUCTURE

AND APPROACHES

C 10/1/2010

Total Project Cost Information: Year of Expenditure (YOE) Project Cost Information:

rotar r rojout Goot information	••	rour or Exponent		oot iiiioiiiiatioiii		
Preliminary Engineering	\$448,483	Fund Cat	Federal	State	Local	Total
ROW Purchase:	\$2,288,178	6	\$7.322.167	\$1,830,543		\$9,152,710
Construction Engineering:	\$457,636	<u> </u>	Ψ1,322,101	Ψ1,000,040		ψθ, 132,7 10
Construction Cost:	\$9,152,710	YOE Cost:	\$7,322,167	\$1,830,543		\$9,152,710
Contingencies:	\$915,271					
Indirect Costs:	\$464,958					

CHAMBERS TXDOT BEAUMONT DISTRICT REHABILITATE BRIDGE

\$13.727.234

0389-02-039 SH 146

**Total Project Cost** 

15002 AT CEDAR BAYOU

C 10/1/2010

Preliminary Engineering	\$107,800	Fund Cat	Federal	State	Local	Total
ROW Purchase:	\$110,000	6	\$1,760,000	\$440,000		\$2,200,000
Construction Engineering:	\$132,000	U	\$1,760,000	<del>44</del> 0,000		\$2,200,000
Construction Cost:	\$2,200,000	YOE Cost:	\$1,760,000	\$440,000		\$2,200,000
Contingencies:	\$220,000					
Indirect Costs:	\$111,760					
Total Project Cost	\$2,881,560					

## HOUSTON-GALVESTON MPO 2011-2014 TRANSPORTATION IMPROVEMENT PROGRAM BRIDGE REPLACEMENT AND REHABILITATION FY2013 PROJECTS

COUNTY SPONSOR
CSJ NUMBER STREET
MPO ID FROM LIMIT
SPONSOR ID TO LIMIT

**TXDOT DISTRICT: BEAUMONT**Grouped by District, Statewide Program, Fiscal Year and Sorted by Street and CSJ Number

PROJECT DESCRIPTION

TXDOT BEAUMONT DISTRICT

0920-02-911 CR 605

PHASE

**LIBERTY** 

14997 AT DRAINAGE DITCH

LET DATE

REPLACE BRIDGE & APPROACHES

C 10/1/2012

**Total Project Cost Information:** 

Year of Expenditure (YOE) Project Cost Information:

Total Project Cost	\$368 445
Indirect Costs:	\$13,970
Contingencies:	\$27,500
Construction Cost:	\$275,000
Construction Engineering:	\$24,750
ROW Purchase:	\$13,750
Preliminary Engineering	\$13,475

 Fund Cat
 Federal
 State
 Local
 Total

 6
 \$220,000
 \$55,000
 -- \$275,000

 YOE Cost:
 \$220,000
 \$55,000
 -- \$275,000

REPLACE BRIDGE & APPROACHES

LIBERTY TXDOT BEAUMONT DISTRICT

0813-01-096 FM 787

15001 AT TARKINGTON BAYOU

C 10/1/2012

Total Project Cost Information: Year of Expenditure (YOE) Project Cost Information:

Total Project Cost	\$1,440,780
Indirect Costs:	\$55,880
Contingencies:	\$110,000
Construction Cost:	\$1,100,000
Construction Engineering:	\$66,000
ROW Purchase:	\$55,000
Preliminary Engineering	\$53,900

_	Fund Cat	Federal	State	Local	Total
-	6	\$880,000	\$220,000		\$1,100,000
-	YOE Cost:	\$880,000	\$220,000		\$1,100,000

Total Project Cost \$1,440,780 |

CHAMBERS TXDOT BEAUMONT DISTRICT RE

REPLACE BRIDGE & APPROACHES

0920-39-910 HUMPHREY RD

14995 AT E FORK DOUBLE BAYOU

C 10/1/2012

Total Project Cost Information: Year of Expenditure (YOE) Project Cost Information:

Preliminary Engineering	\$12,740
ROW Purchase:	\$65,000
Construction Engineering:	\$23,400
Construction Cost:	\$260,000
Contingencies:	\$26,000
Indirect Costs:	\$13,208
Total Project Cost	\$400,348

Fund Cat	Federal	State	Local	Total
6	\$208,000	\$52,000		\$260,000
YOE Cost:	\$208,000	\$52,000		\$260,000

**REPLACE BRIDGE & APPROACHES** 

LIBERTY TXDOT BEAUMONT DISTRICT

0920-02-078 SANDDUNE ROAD

14999 AT WOODARDS SPRING CREEK

C 10/1/2012

Total Project Cost Information: Year of Expenditure (YOE) Project Cost Information:

C1C 171

Total Project Cost	\$450,450
Indirect Costs:	\$17,079
Contingencies:	\$33,621
Construction Cost:	\$336,207
Construction Engineering:	\$30,259
ROW Purchase:	\$16,810
Preliminary Engineering	\$10,474

_	Fund Cat	Federal	State	Local	Total
-	6	\$268,965	\$67,242		\$336,207
	YOE Cost:	\$268,965	\$67,242		\$336,207
_					

Houston-Galveston Area Council June 30, 2010

SPONSOR ID

# HOUSTON-GALVESTON MPO 2011-2014 TRANSPORTATION IMPROVEMENT PROGRAM BRIDGE REPLACEMENT AND REHABILITATION FY2014 PROJECTS

COUNTY SPONSOR
CSJ NUMBER STREET
MPO ID FROM LIMIT

**TXDOT DISTRICT: BEAUMONT** 

Grouped by District, Statewide Program, Fiscal Year and Sorted by Street and CSJ Number

PROJECT DESCRIPTION

PHASE LET DATE

LIBERTY TXDOT

TXDOT BEAUMONT DISTRICT REPLACE BRIDGE & APPROACHES

0920-02-901 CR 2142

14998 AT MENARD CRK

TO LIMIT

C 10/1/2013

\$24,500	Fund Cat	Federal	State	Local	Total
\$25,000	6	\$400,000	\$100,000		\$500,000
\$45,000	U	φ400,000	\$100,000		\$500,000
\$500,000	YOE Cost:	\$400,000	\$100,000		\$500,000
\$50,000					
\$25,400					
\$669,900					
	\$25,000 = \$45,000 = \$500,000 \$50,000 \$25,400	\$25,000 \$45,000 \$500,000 \$50,000 \$25,400	\$25,000 \$45,000 \$500,000 \$50,000 \$25,400	\$25,000 \$45,000 \$500,000 \$50,000 \$25,400	\$25,000 \$45,000 \$500,000 \$500,000 \$25,400

### HOUSTON-GALVESTON MPO 2011-2014 TRANSPORTATION IMPROVEMENT PROGRAM PREVENTIVE MAINTENANCE AND REHABILITATION FY2011 PROJECTS

COUNTY SPONSOR
CSJ NUMBER STREET
MPO ID FROM LIMIT
SPONSOR ID TO LIMIT

**TXDOT DISTRICT: BEAUMONT** 

Grouped by District, Statewide Program, Fiscal Year and Sorted by Street and CSJ Number

PROJECT DESCRIPTION

SEAL COAT

SEAL COAT

PHASE LET DATE

LIBERTY TXDOT BEAUMONT DISTRICT 0952-01-052 FM 1008

15027 2.1 MI S OF SH 321

SH 321 (S CONNECTION)

C 12/1/2010

**Total Project Cost Information:** 

Year of Expenditure (YOE) Project Cost Information:

Preliminary Engineering	\$22,660
ROW Purchase:	\$115,612
Construction Engineering:	\$41,620
Construction Cost:	\$462,448
Contingencies:	\$46,245
Indirect Costs:	\$23,492
Total Project Cost	\$712,077

 Fund Cat
 Federal
 State
 Local
 Total

 1
 \$369,958
 \$92,489
 -- \$462,448

 YOE Cost:
 \$369,958
 \$92,489
 -- \$462,448

LIBERTY TXDOT BEAUMONT DISTRICT 0953-01-012 FM 1008

15028 SH 321 (N CONNECTION)

2.1 MI S OF SH 321

C 12/1/2010

Total Project Cost Information: Year of Expenditure (YOE) Project Cost Information:

Preliminary Engineering	\$6,769
ROW Purchase:	\$34,534
Construction Engineering:	\$12,432
Construction Cost:	\$138,134
Contingencies:	\$13,813
Indirect Costs:	\$7,017
Total Project Cost	\$212.699

9	Fund Cat	Federal	State	Local	Total
1	1	\$110,507	\$27,626		\$138,134
4	YOE Cost:	\$110,507	\$27,626		\$138,134

SEAL COAT

CHAMBERS TXDOT BEAUMONT DISTRICT

1324-02-916 FM 1406 15024 IH 10 SH 124

C 12/1/2010

Total Project Cost Information: Year of Expenditure (YOE) Project Cost Information:

Preliminary Engineering	\$4,043
ROW Purchase:	\$20,628
Construction Engineering:	\$7,426
Construction Cost:	\$82,511
Contingencies:	\$8,251
Indirect Costs:	\$4,192
Total Project Cost	\$127,050

	Fund Cat	Federal	State	Local	Total
_	1	\$66,008	\$16,502		\$82,511
_	YOE Cost:	\$66,008	\$16,502		\$82,511

LIBERTY TXDOT BEAUMONT DISTRICT SEAL COAT

1421-01-921 FM 1413 15029 US 90

1 MI West OF SH 146

C 12/1/2010

Preliminary Engineering	\$5,565
ROW Purchase:	\$28,395
Construction Engineering:	\$10,222
Construction Cost:	\$113,579
Contingencies:	\$11,358
Indirect Costs:	\$5,770
Total Project Cost	\$174,889

_	Fund Cat	Federal	State	Local	Total
_	1	\$90,863	\$22,715		\$113,579
_	YOE Cost:	\$90,863	\$22,715		\$113,579
_					

С

# **HOUSTON-GALVESTON MPO** 2011-2014 TRANSPORTATION IMPROVEMENT PROGRAM PREVENTIVE MAINTENANCE AND REHABILITATION FY2011 PROJECTS

COUNTY **SPONSOR CSJ NUMBER** STREET MPO ID FROM LIMIT SPONSOR ID TO LIMIT

**TXDOT DISTRICT: BEAUMONT** 

Grouped by District, Statewide Program, Fiscal Year and Sorted by Street and CSJ Number

**RESTORE EXISTING ROADWAY & ADD SHOULDERS** 

PROJECT DESCRIPTION

PHASE LET DATE

TXDOT BEAUMONT DISTRICT LIBERTY

2591-02-010 FM 2610

14983 POLK C/L, SOUTH

> FM 787 10/1/2010

**Total Project Cost Information:** 

Year of Expenditure (YOE) Project Cost Information:

Preliminary Engineering	\$52,984	
ROW Purchase:	\$270,324	-
Construction Engineering:	\$64,878	=
Construction Cost:	\$1,081,296	
Contingencies:	\$108,130	
Indirect Costs:	\$54,930	
Total Project Cost	\$1,632,541	

Fund Cat Federal State Local Total \$865,037 \$216,259 \$1,081,296 YOE Cost: \$865,037 \$216,259 \$1,081,296

LIBERTY TXDOT BEAUMONT DISTRICT

0388-04-923 FM 2684 15026 US 90

**END OF MAINTENANCE** 

С 12/1/2010

**Total Project Cost Information:** Year of Expenditure (YOE) Project Cost Information:

Preliminary Engineering	\$3,036
ROW Purchase:	\$15,488
Construction Engineering:	\$5,576
Construction Cost:	\$61,952
Contingencies:	\$6,195
Indirect Costs:	\$3,147
Total Project Cost	\$95 394

-	Fund Cat	Federal	State	Local	Total
-	1	\$49,561	\$12,390		\$61,952
-	YOE Cost:	\$49,561	\$12,390		\$61,952

**LIBERTY** TXDOT BEAUMONT DISTRICT

SEAL COAT

SEAL COAT

3467-01-917 FM 3361

С

15030 BEGIN OF MAINTENANCE, EAST

> FM 2684 12/1/2010

**Total Project Cost Information:** 

Year of Expenditure (YOE) Project Cost Information:

Preliminary Engineering	\$1,518
ROW Purchase:	\$7,744
Construction Engineering:	\$2,788
Construction Cost:	\$30,976
Contingencies:	\$3,098
Indirect Costs:	\$1,574
Total Project Cost	\$47,697

_	YOE Cost:	\$24,780	\$6,195		\$30,976
_	1	\$24,780	\$6,195		\$30,976
_	Fund Cat	Federal	State	Local	Total

TXDOT BEAUMONT DISTRICT

SEAL COAT

1023-01-922 FM 563 15023 IH 10 SH 61

**CHAMBERS** 

12/1/2010

**Total Project Cost Information:** 

Year of Expenditure (YOE) Project Cost Information:

<b>Total Project Cost</b>	\$294,077
Indirect Costs:	\$9,702
Contingencies:	\$19,098
Construction Cost:	\$190,984
Construction Engineering:	\$17,189
ROW Purchase:	\$47,746
Preliminary Engineering	\$9,358

	Fund Cat Federal		State	Local	Total	
-	1 \$152,787		\$38,196		\$190,984	
- -	YOE Cost:	\$152,787	\$38,196		\$190,984	

June 30, 2010 Houston-Galveston Area Council

## HOUSTON-GALVESTON MPO 2011-2014 TRANSPORTATION IMPROVEMENT PROGRAM PREVENTIVE MAINTENANCE AND REHABILITATION FY2011 PROJECTS

COUNTY SPONSOR
CSJ NUMBER STREET
MPO ID FROM LIMIT

**TXDOT DISTRICT: BEAUMONT** 

Grouped by District, Statewide Program, Fiscal Year and Sorted by Street and CSJ Number

REHABILITATE EXISTING FRONTAGE ROADS

PROJECT DESCRIPTION

PHASE LET DATE

SPONSOR ID

CHAMBERS TXDOT BEAUMONT DISTRICT 0508-02-110 IH 10 E

14982 TRINITY RIVER, EAST

SH 61

TO LIMIT

C 10/1/2010

Total Project Cost Information:

#### Year of Expenditure (YOE) Project Cost Information:

SEAL COAT

•		•	· , ,			
Preliminary Engineering	\$191,100	Fund Cat	Federal	State	Local	Total
ROW Purchase:	\$975,000	1	\$3,120,000	\$780.000		\$3,900,000
Construction Engineering:	\$234,000	ı	φ3, 120,000	\$700,000		\$3,900,000
Construction Cost:	\$3,900,000	YOE Cost:	\$3,120,000	\$780,000		\$3,900,000
Contingencies:	\$390,000					
Indirect Costs:	\$198,120					
Total Project Cost	\$5,888,220					

CHAMBERS TXDOT BEAUMONT DISTRICT

0367-01-916 SH 124 14981 FM 1941

GALVESTON C/L

C 10/1/2010

### Total Project Cost Information: Year of Expenditure (YOE) Project Cost Information:

Preliminary Engineering	\$22,183	Fund Cat	Federal	State	Local	Total
ROW Purchase:	\$113,178	1	\$362.169	\$90.542		\$452,711
Construction Engineering:	\$40,744	ı	ψ302,109	ψ30,542		Ψ432,711
Construction Cost:	\$452,711	YOE Cost:	\$362,169	\$90,542		\$452,711
Contingencies:	\$45,271					
Indirect Costs:	\$22,998					
Total Project Cost	\$697,084					

LIBERTY TXDOT BEAUMONT DISTRICT SEAL COAT

0028-05-916 US 90

С

15025 1.1 MI W OF FM 1009

4 MI EAST 12/1/2010

**Total Project Cost Information:** 

-		•	· , ,			
Preliminary Engineering	\$9,107	Fund Cat	Federal	State	Local	Total
ROW Purchase:	\$46,464	1	\$148.684	\$37.171		\$185,856
Construction Engineering:	\$16,727	ı	ψ1+0,00+	Ψ57,171		Ψ105,050
Construction Cost:	\$185,856	YOE Cost:	\$148,684	\$37,171		\$185,856
Contingencies:	\$18,586					
Indirect Costs:	\$9,441					
Total Project Cost	\$286,181					

PHASE

# **HOUSTON-GALVESTON MPO** 2011-2014 TRANSPORTATION IMPROVEMENT PROGRAM PREVENTIVE MAINTENANCE AND REHABILITATION FY2012 PROJECTS

COUNTY SPONSOR **CSJ NUMBER** STREET MPO ID FROM LIMIT SPONSOR ID TO LIMIT

**TXDOT DISTRICT: BEAUMONT** 

Grouped by District, Statewide Program, Fiscal Year and Sorted by Street and CSJ Number

PROJECT DESCRIPTION

LET DATE **CHAMBERS** TXDOT BEAUMONT DISTRICT

1024-02-917 FM 1405 15036 SH 99 FM 2354 С 12/1/2011 SEAL COAT

SEAL COAT

**Total Project Cost Information:** 

•	
Preliminary Engineering	\$7,891
ROW Purchase:	\$40,259
Construction Engineering:	\$14,493
Construction Cost:	\$161,036
Contingencies:	\$16,104
Indirect Costs:	\$8,181
Total Project Cost	\$247.963

Year of Expenditure (YOE) Project Cost Information:

Total	Local	State	Federal	Fund Cat	
\$161,036		\$32,207	\$128,828	1	
\$161 036		\$32 207	\$128 828	YOF Cost:	

0368-06-922 FM 1406 15033 SH 124

**CHAMBERS** 

JEFFERSON CO LINE

TXDOT BEAUMONT DISTRICT

С 12/1/2011

Year of Expenditure (YOE) Project Cost Information: **Total Project Cost Information:** 

Total Project Cost	\$92,975
Indirect Costs:	\$3,067
Contingencies:	\$6,038
Construction Cost:	\$60,381
Construction Engineering:	\$5,434
ROW Purchase:	\$15,095
Preliminary Engineering	\$2,959

Fund Cat	Federal	State	Local	Total
1	\$48,304	\$12,076		\$60,381
YOE Cost:	\$48,304	\$12,076		\$60,381

**CHAMBERS** TXDOT BEAUMONT DISTRICT SEAL COAT

0368-05-921 FM 1663

С

15032 N HAMPSHIRE RD

> IH 10 12/1/2011

**Total Project Cost Information:** 

Year of Expenditure (YOE) Project Cost Information:

Total Project Cost	\$70.552
Indirect Costs:	\$2,328
Contingencies:	\$4,582
Construction Cost:	\$45,819
Construction Engineering:	\$4,124
ROW Purchase:	\$11,455
Preliminary Engineering	\$2,245

	, ,	. ,		,-
YOE Cost:	\$36,655	\$9,163		\$45,819
1	\$36,655	\$9,163		\$45,819
Fund Cat	Federal	State	Local	Total

**CHAMBERS** TXDOT BEAUMONT DISTRICT SEAL COAT

\$218,755

2242-02-923 FM 2354

15037 3.6 MI NORTH OF FM 1405

FM 1405

12/1/2011 **Total Project Cost Information:** 

Year of Expenditure (YOE) Project Cost Information:

Preliminary Engineering	\$6,961	Fund Cat	Federal	State	Local	Total
ROW Purchase:	\$35,517		£442.052			
Construction Engineering:	\$12,786	1	\$113,653	\$28,413	<b></b>	\$142,067
Construction Cost:	\$142,067	YOE Cost:	\$113,653	\$28,413		\$142,067
Contingencies:	\$14,207					
Indirect Costs:	\$7,217					

**Total Project Cost** 

HOUSTON-GALVESTON MPO 2011-2014 TRANSPORTATION IMPROVEMENT PROGRAM PREVENTIVE MAINTENANCE AND REHABILITATION FY2012 PROJECTS

COUNTY SPONSOR
CSJ NUMBER STREET
MPO ID FROM LIMIT
SPONSOR ID TO LIMIT

TXDOT DISTRICT: BEAUMONT

Grouped by District, Statewide Program, Fiscal Year and Sorted by Street and CSJ Number

PROJECT DESCRIPTION

SEAL COAT

PHASE LET DATE

CHAMBERS TXDOT BEAUMONT DISTRICT

1024-01-917 FM 565 15035 LP 207 IH 10

C 12/1/2011 Total Project Cost Information:

Year of Expenditure (YOE) Project Cost Information:

Total Project Cost	\$436,650
Indirect Costs:	\$14,406
Contingencies:	\$28,358
Construction Cost:	\$283,576
Construction Engineering:	\$25,522
ROW Purchase:	\$70,894
Preliminary Engineering	\$13,895

 Fund Cat
 Federal
 State
 Local
 Total

 1
 \$226,860
 \$56,715
 -- \$283,576

 YOE Cost:
 \$226,860
 \$56,715
 -- \$283,576

TOE COSt. \$220,000 \$00,713 ---

RESTORE ROADWAY

LIBERTY TXDOT BEAUMONT DISTRICT

0762-01-029 FM 686 14985 FM 1960 2.4 MI E

C 10/1/2011 Total Project Cost Information:

Year of Expenditure (YOE) Project Cost Information:

Preliminary Engineering	\$40,080
ROW Purchase:	\$204,491
Construction Engineering:	\$73,617
Construction Cost:	\$817,962
Contingencies:	\$81,796
Indirect Costs:	\$41,552
Total Project Cost	\$1,259,498

	Fund Cat	Federal	State	Local	Total
_	1	\$654,370	\$163,592		\$817,962
_	YOE Cost:	\$654,370	\$163,592		\$817,962

RESTORE EXISTING ROADWAY

otal Project Cost \$1,259,498

1067-01-024 FM 686

**LIBERTY** 

14986 2.4 MI E OF FM 1960

2.8 MI E 10/1/2011

C 10/1/2011 Total Project Cost Information:

Year of Expenditure (YOE) Project Cost Information:

Preliminary Engineering	\$48,120
ROW Purchase:	\$245,509
Construction Engineering:	\$88,383
Construction Cost:	\$982,037
Contingencies:	\$98,204
Indirect Costs:	\$49,887
Total Project Cost	\$1,512,141

.	Fund Cat	Federal	State	Local	Total
-	1	\$785,630	\$196,407		\$982,037
	YOE Cost:	\$785,630	\$196,407		\$982,037

LIBERTY TXDOT BEAUMONT DISTRICT

TXDOT BEAUMONT DISTRICT

1096-03-923 FM 770 15041 US 90 FM 563

C 12/1/2011 Total Project Cost Information:

Year of Expenditure (YOE) Project Cost Information:

SEAL COAT

Total Project Cost	\$190,787	
Indirect Costs:	\$6,294	
Contingencies:	\$12,390	
Construction Cost:	\$123,904	
Construction Engineering:	\$11,151	=
ROW Purchase:	\$30,976	_
Preliminary Engineering	\$6,071	l

_	Fund Cat	Federal	State	Local	Total
-	1	\$99,123	\$24,780		\$123,904
-	YOE Cost:	\$99,123	\$24,780		\$123,904
_					

PHASE

С

С

# **HOUSTON-GALVESTON MPO** 2011-2014 TRANSPORTATION IMPROVEMENT PROGRAM PREVENTIVE MAINTENANCE AND REHABILITATION FY2012 PROJECTS

COUNTY **SPONSOR CSJ NUMBER** STREET MPO ID FROM LIMIT SPONSOR ID TO LIMIT

**TXDOT DISTRICT: BEAUMONT** 

Grouped by District, Statewide Program, Fiscal Year and Sorted by Street and CSJ Number

PROJECT DESCRIPTION

LET DATE

TXDOT BEAUMONT DISTRICT **LIBERTY** 1146-02-020 FM 834

RESTORE EXISTING ROADWAY

14987 FM 1011 SH 146 10/1/2011

**Total Project Cost Information:** 

### Year of Expenditure (YOE) Project Cost Information:

Preliminary Engineering	\$49,000	
ROW Purchase:	\$250,000	-
Construction Engineering:	\$60,000	=
Construction Cost:	\$1,000,000	
Contingencies:	\$100,000	
Indirect Costs:	\$50,800	
Total Project Cost	\$1 509 800	

Fund Cat Federal State Local Total \$800,000 \$200,000 \$1,000,000 YOE Cost: \$800,000 \$200,000 \$1,000,000

RESTORE EXISTING ROADWAY

LIBERTY TXDOT BEAUMONT DISTRICT

1146-03-014 FM 834

14988 **BEGINNING ON-SYSTEM MAINTENANCE** 

> FM 1011 10/1/2011

**Total Project Cost Information:** 

### Year of Expenditure (YOE) Project Cost Information:

Total Project Cost	\$153,980
Indirect Costs:	\$5,080
Contingencies:	\$10,000
Construction Cost:	\$100,000
Construction Engineering:	\$9,000
ROW Purchase:	\$25,000
Preliminary Engineering	\$4,900

0	Fund Cat	Federal	State	Local	Total
0	1		\$100,000		\$100,000
0	YOE Cost:		\$100,000		\$100,000

**CHAMBERS** TXDOT BEAUMONT DISTRICT

SEAL COAT

0389-10-921 LP 207

15034 SH 146 (N JUNCTION)

SH 146 (S JUNCTION)

С 12/1/2011 **Total Project Cost Information:** 

Year of Expenditure (YOE) Project Cost Information:

Total Project Cost	\$67.026
Indirect Costs:	\$2,211
Contingencies:	\$4,353
Construction Cost:	\$43,529
Construction Engineering:	\$3,918
ROW Purchase:	\$10,882
Preliminary Engineering	\$2,133

_	YOE Cost:	\$34,823	\$8,705		\$43,529
-	1	\$34,823	\$8,705		\$43,529
_	Fund Cat	Federal	State	Local	Total

TXDOT BEAUMONT DISTRICT

REHABILITATE EXISTING ROADWAY

0368-01-085 SH 124 14984 SH 73

**CHAMBERS** 

STOWELL

10/1/2011 **Total Project Cost Information:** 

Preliminary Engineering	\$107,800	Fund Cat	Federal	State	Local	Total
ROW Purchase:	\$550,000	1	\$1,760,000	\$440.000		\$2,200,000
Construction Engineering:	\$132,000	<u>'</u>	\$1,700,000	Ψ440,000		Ψ2,200,000
Construction Cost:	\$2,200,000	YOE Cost:	\$1,760,000	\$440,000		\$2,200,000
Contingencies:	\$220,000					
Indirect Costs:	\$111,760					
Total Project Cost	\$3,321,560					

J-103 Statewide Programs

# **HOUSTON-GALVESTON MPO** 2011-2014 TRANSPORTATION IMPROVEMENT PROGRAM PREVENTIVE MAINTENANCE AND REHABILITATION FY2012 PROJECTS

COUNTY **SPONSOR CSJ NUMBER** STREET MPO ID FROM LIMIT SPONSOR ID TO LIMIT

PHASE

**TXDOT DISTRICT: BEAUMONT** 

Grouped by District, Statewide Program, Fiscal Year and Sorted by Street and CSJ Number

PROJECT DESCRIPTION

LET DATE TXDOT BEAUMONT DISTRICT LIBERTY

0593-01-917 SH 321 15040 FM 1008 FM 686

SEAL COAT

С 12/1/2011 **Total Project Cost Information:** 

Year of Expenditure (YOE) Project Cost Information:

Preliminary Engineering	\$18,214
ROW Purchase:	\$92,928
Construction Engineering:	\$33,454
Construction Cost:	\$371,712
Contingencies:	\$37,171
Indirect Costs:	\$18,883
Total Project Cost	\$572.362

Fund Cat Federal State Local Total \$297,369 \$74,342 \$371,712 YOE Cost: \$297,369 \$74,342 \$371,712

**LIBERTY** TXDOT BEAUMONT DISTRICT

0242-01-922 SH 61 15038 US 90 FM 1410 С 12/1/2011

**Total Project Cost Information:** 

Year of Expenditure (YOE) Project Cost Information:

SEAL COAT

Preliminary Engineering	\$10,075
ROW Purchase:	\$51,401
Construction Engineering:	\$18,504
Construction Cost:	\$205,603
Contingencies:	\$20,560
Indirect Costs:	\$10,445
Total Project Cost	\$316.587

 Fund Cat	Federal	State	Local	Total
 1	\$164,482	\$41,120		\$205,603
YOE Cost:	\$164,482	\$41,120		\$205,603

SEAL COAT

0242-02-922 SH 61 15039 FM 1410

**LIBERTY** 

CHAMBERS CO LINE

TXDOT BEAUMONT DISTRICT

С 12/1/2011

**Total Project Cost Information:** 

Preliminary Engineering	\$7,001
ROW Purchase:	\$35,719
Construction Engineering:	\$12,859
Construction Cost:	\$142,877
Contingencies:	\$14,288
Indirect Costs:	\$7,258
Total Dusings Cont	¢220,002

Year of Expen	diture (YOE) Projec	ct Cost Information:

eering	\$7,001	Fund Cat	Federal	State	Local	Total
	\$35,719	1	\$114,301	\$28,575		\$142,877
neering:	\$12,859					
:	\$142,877	YOE Cost:	\$114,301	\$28,575		\$142,877
	\$14 288					

**Total Project Cost** TXDOT BEAUMONT DISTRICT **CHAMBERS** 

SEAL COAT

0242-03-922 SH 61

15031 FM 2041, SOUTH

**SH 65** 

12/1/2011 **Total Project Cost Information:** 

Preliminary Engineering	\$2,884	Fund Cat	Federal	State	Local	Total
ROW Purchase:	\$14,714	1	\$47.083	\$11.770		\$58,854
Construction Engineering:	\$5,297	<u>'</u>	Ψ+1,005	Ψ11,770		Ψ30,034
Construction Cost:	\$58,854	YOE Cost:	\$47,083	\$11,770		\$58,854
Contingencies:	\$5,885					
Indirect Costs:	\$2,990					
Total Project Cost	\$90,623					

Local

Total

Total \$1,500,000 \$1,500,000

\$5,566,898

\$5,566,898

SPONSOR ID

## HOUSTON-GALVESTON MPO 2011-2014 TRANSPORTATION IMPROVEMENT PROGRAM PREVENTIVE MAINTENANCE AND REHABILITATION FY2013 PROJECTS

COUNTY SPONSOR
CSJ NUMBER STREET
MPO ID FROM LIMIT

**TXDOT DISTRICT: BEAUMONT** 

Grouped by District, Statewide Program, Fiscal Year and Sorted by Street and CSJ Number

RECONSTRUCT AND REALIGN EXISTING ROADWAY

State

\$1,113,379

\$1,113,379

MILL & OVERLAY EXISTING ROADWAY

PROJECT DESCRIPTION

PHASE LET DATE

CHAMBERS TXDOT BEAUMONT DISTRICT

1024-01-042 FM 565

9888 0.305 MI W OF FM 2354

TO LIMIT

0.018 MI E OF FM 1405

C 10/1/2012 Total Project Cost Information:

### Year of Expenditure (YOE) Project Cost Information:

Federal

\$4,453,519

\$4,453,519

Preliminary Engineering	\$272,778	Fund Cat
ROW Purchase:	\$1,391,725	1
Construction Engineering:	\$278,345	I
Construction Cost:	\$5,566,898	YOE Cost:
Contingencies:	\$556,690	
Indirect Costs:	\$282,798	
Total Project Cost	\$8,349,234	

CHAMBERS TXDOT BEAUMONT DISTRICT

0739-01-045 IH 10 E

14994 FM 1663, EAST

JEFFERSON C/L

C 10/1/2012 Total Project Cost Information:

### Year of Expenditure (YOE) Project Cost Information:

Preliminary Engineering	\$73,500	Fund Cat	Federal	State	Local
ROW Purchase:	\$75,000	1	\$1,200,000	\$300.000	
Construction Engineering:	\$90,000	Į.	φ1,200,000	φ300,000	<b></b>
Construction Cost:	\$1,500,000	YOE Cost:	\$1,200,000	\$300,000	
Contingencies:	\$150,000				
Indirect Costs:	\$76.200				

CHAMBERS TXDOT BEAUMONT DISTRICT SPOT LEVEL UP & OVERLAY

\$1,964,700

0389-10-011 LP 207

**Total Project Cost** 

14558 SH 146 (N JUNCTION)

FM 565

C 10/1/2012

Preliminary Engineering	\$29,400	Fund Cat	Federal	State	Local	Total
ROW Purchase:	\$150,000	1	\$480.000	\$120.000		\$600,000
Construction Engineering:	\$54,000	ı	Ψ+00,000	ψ120,000		Ψ000,000
Construction Cost:	\$600,000	YOE Cost:	\$480,000	\$120,000		\$600,000
Contingencies:	\$60,000					
Indirect Costs:	\$30,480					
Total Project Cost	\$923,880					

J-105 Statewide Programs

> **HOUSTON-GALVESTON MPO** 2011-2014 TRANSPORTATION IMPROVEMENT PROGRAM PREVENTIVE MAINTENANCE AND REHABILITATION FY2014 PROJECTS

COUNTY **SPONSOR CSJ NUMBER** STREET MPO ID FROM LIMIT

**TXDOT DISTRICT: BEAUMONT** 

Grouped by District, Statewide Program, Fiscal Year and Sorted by Street and CSJ Number

PROJECT DESCRIPTION

RESTORE ROADWAY

PHASE LET DATE

SPONSOR ID

**CHAMBERS** TXDOT BEAUMONT DISTRICT

TO LIMIT

1324-02-018 FM 1406

JEFFERSON C/L, S 14990

IH 10

С 10/1/2013 **Total Project Cost Information:** 

### Year of Expenditure (YOE) Project Cost Information:

Total Project Cost	\$2 717 640
Indirect Costs:	\$91,440
Contingencies:	\$180,000
Construction Cost:	\$1,800,000
Construction Engineering:	\$108,000
ROW Purchase:	\$450,000
Preliminary Engineering	\$88,200

Fund Cat Federal State Local Total \$1,440,000 \$360,000 \$1,800,000 YOE Cost: \$1,440,000 \$360,000 \$1,800,000

PAVEMENT REPAIR

**CHAMBERS** TXDOT BEAUMONT DISTRICT

0368-05-928 FM 1663 14989 IH 10, S

С

SH 73 10/1/2013

**Total Project Cost Information:** 

### Year of Expenditure (YOE) Project Cost Information:

Total Project Cost	\$2,717,640
Indirect Costs:	\$91,440
Contingencies:	\$180,000
Construction Cost:	\$1,800,000
Construction Engineering:	\$108,000
ROW Purchase:	\$450,000
Preliminary Engineering	\$88,200

_	Fund Cat	Federal	State	Local	Total
-	1	\$1,440,000	\$360,000		\$1,800,000
-	YOE Cost:	\$1,440,000	\$360,000		\$1,800,000

REHABILITATE ROADWAY

0177-04-008 LP 573

**LIBERTY** 

14991

14993 US 59 (N JUNCTION)

US 59 (S JUNCTION)

TXDOT BEAUMONT DISTRICT

С 10/1/2013

#### Year of Expenditure (YOE) Project Cost Information: **Total Project Cost Information:**

Preliminary Engineering	\$147,000
ROW Purchase:	\$750,000
Construction Engineering:	\$180,000
Construction Cost:	\$3,000,000
Contingencies:	\$300,000
Indirect Costs:	\$152,400
Total Project Cost	\$4,529,400

_	Fund Cat	Federal	State	Local	Total
-	1	\$2,400,000	\$600,000		\$3,000,000
-	YOE Cost:	\$2,400,000	\$600,000		\$3,000,000

RESTORE ROADWAY

TXDOT BEAUMONT DISTRICT **LIBERTY** 

0242-01-928 SH 61

US 90, S

0.6 MI N OF FM 1410

С 10/1/2013 **Total Project Cost Information:** 

Preliminary Engineering	\$75,950
ROW Purchase:	\$387,500
Construction Engineering:	\$93,000
Construction Cost:	\$1,550,000
Contingencies:	\$155,000
Indirect Costs:	\$78,740
Total Project Cost	\$2,340,190

	Fund Cat	Federal	State	Local	Total
-	1	\$1,240,000	\$310,000		\$1,550,000
-	YOE Cost:	\$1,240,000	\$310,000		\$1,550,000

# HOUSTON-GALVESTON MPO 2011-2014 TRANSPORTATION IMPROVEMENT PROGRAM PREVENTIVE MAINTENANCE AND REHABILITATION FY2014 PROJECTS

COUNTY SPONSOR
CSJ NUMBER STREET
MPO ID FROM LIMIT

**TXDOT DISTRICT: BEAUMONT** 

Grouped by District, Statewide Program, Fiscal Year and Sorted by Street and CSJ Number

PROJECT DESCRIPTION

SPONSOR ID TO LIMIT PHASE LET DATE

LIBERTY TXDOT BEAUMONT DISTRICT

RESTORE ROADWAY

0242-02-928 SH 61

14992 0.6 MI N OF FM 1410, S

CHAMBERS C/L

C 10/1/2013 **Total Project Cost Information:** 

Preliminary Engineering	\$75,950	Fund Cat	Federal	State	Local	Total
ROW Purchase:	\$387,500	1	£1 240 000	\$310.000		£1 EE0 000
Construction Engineering:	\$93,000 =	ļ	\$1,240,000	φ3 IU,000		\$1,550,000
Construction Cost:	\$1,550,000	YOE Cost:	\$1,240,000	\$310,000		\$1,550,000
Contingencies:	\$155,000					
Indirect Costs:	\$78,740					
Total Project Cost	\$2,340,190					

J-107 Statewide Programs

# **HOUSTON-GALVESTON MPO** 2011-2014 TRANSPORTATION IMPROVEMENT PROGRAM **SAFETY FY2011 PROJECTS TXDOT DISTRICT: BEAUMONT**

COUNTY **SPONSOR CSJ NUMBER** STREET MPO ID FROM LIMIT SPONSOR ID TO LIMIT PHASE **LET DATE** 

Grouped by District, Statewide Program, Fiscal Year and Sorted by Street and CSJ Number

SAFETY TREAT FIXED OBJECTS

SAFETY TREAT FIXED OBJECTS

PROJECT DESCRIPTION

TXDOT BEAUMONT DISTRICT **LIBERTY** 

1582-02-020 FM 1725

14851 SAN JACINTO CO/L, SOUTH

0.2 MI N OF SH 105

С 8/1/2011

Total Project Cost Information:	Year of Expenditure (YOE) Project Cost Information:					
Preliminary Engineering	\$14,156	Fund Cat	Federal	State	Local	Total
ROW Purchase:	\$0		\$260.010	\$28.890		\$288.900
Construction Engineering:	\$26,001		\$200,010	<b>Φ20,090</b>	<b></b>	\$200,900
Construction Cost:	\$288,900	YOE Cost:	\$260,010	\$28,890		\$288,900
Contingencies:	\$28,890					
Indirect Costs:	\$14,676					
Total Project Cost	\$372,623					

LIBERTY TXDOT BEAUMONT DISTRICT

0388-03-074 SH 146 14852 FM 1011

LP 277 8/1/2011

С **Total Project Cost Information:** 

Year of Expenditure (YOE) Project Cost Information:

•		•	· , ,			
Preliminary Engineering	\$13,103	Fund Cat	Federal	State	Local	Total
ROW Purchase:	\$0	8	\$240.660	\$26.740		\$267,400
Construction Engineering:	\$24,066		Ψ2-τ0,000	Ψ20,7 40		Ψ201,400
Construction Cost:	\$267,400	YOE Cost:	\$240,660	\$26,740		\$267,400
Contingencies:	\$26,740					
Indirect Costs:	\$13,584					
Total Project Cost	\$344,893					

Houston-Galveston Area Council June 30, 2010

# HOUSTON-GALVESTON MPO 2011-2014 TRANSPORTATION IMPROVEMENT PROGRAM SAFETY FY2013 PROJECTS TXDOT DISTRICT: BEAUMONT

COUNTY SPONSOR
CSJ NUMBER STREET
MPO ID FROM LIMIT
SPONSOR ID TO LIMIT
PHASE LET DATE

Grouped by District, Statewide Program, Fiscal Year and Sorted by Street and CSJ Number

PROVIDE ADDITIONAL PAVED SURFACE WIDTH

PROVIDE ADDITIONAL PAVED SURFACE WIDTH

PROJECT DESCRIPTION

LIBERTY TXDOT BEAUMONT DISTRICT

2381-01-009 FM 2518 14891 FM 787, SOU

FM 787, SOUTH FM 163

C 1/1/2013

**Total Project Cost Information:** 

Year of Expenditure (YOE) Project Cost Information:

•			,			
Preliminary Engineering	\$92,608	Fund Cat	Federal	State	Local	Total
ROW Purchase:	\$472,489	8	\$1.700.961	\$188.996		\$1,889,957
Construction Engineering:	\$113,397	<u> </u>	Ψ1,700,901	Ψ100,990		ψ1,009,937
Construction Cost:	\$1,889,957	YOE Cost:	\$1,700,961	\$188,996		\$1,889,957
Contingencies:	\$188,996					
Indirect Costs:	\$96,010					
Total Project Cost	\$2,853,457					

LIBERTY TXDOT BEAUMONT DISTRICT

1023-02-047 FM 563

14890 3.6 MI S OF US 90,

SOUTH 5.7 MI

C 1/1/2013

	: ou: o: =xpo::::::::::::::::::::::::::::::::::::					
Preliminary Engineering	\$88,812	Fund Cat	Federal	State	Local	Total
ROW Purchase:	\$453,120	8	\$1,631,232	\$181.248		\$1,812,480
Construction Engineering:	\$108,749	0	\$1,031,232	φ101,2 <del>4</del> 0	<b></b>	\$1,012,400
Construction Cost:	\$1,812,480	YOE Cost:	\$1,631,232	\$181,248		\$1,812,480
Contingencies:	\$181,248					
Indirect Costs:	\$92,074					
Total Project Cost	\$2,736,482					

# HOUSTON-GALVESTON MPO 2011-2014 TRANSPORTATION IMPROVEMENT PROGRAM SAFETY FY2014 PROJECTS TXDOT DISTRICT: BEAUMONT

COUNTY SPONSOR
CSJ NUMBER STREET
MPO ID FROM LIMIT
SPONSOR ID TO LIMIT
PHASE LET DATE

Grouped by District, Statewide Program, Fiscal Year and Sorted by Street and CSJ Number

PROJECT DESCRIPTION

LIBERTY TXDOT BEAUMONT DISTRICT

0952-01-051 FM 1008

14894 5.0 MI S OF SH 321


0.677 MI S OF CR 633


C 1/1/2014

PROVIDE ADDITIONAL PAVED SURFACE WIDTH

### **Total Project Cost Information:**

	:=		· · · · · · · · · · · · · · · · · · ·					
Preliminary Engineering	\$115,699	Fund Cat	Federal	State	Local	Total		
ROW Purchase:	\$590,301	8	\$2.125.084	\$236.121		\$2,361,205		
Construction Engineering:	\$141,672	0	φ2,125,004	φ230,121	<b></b>	\$2,301,203		
Construction Cost:	\$2,361,205	YOE Cost:	\$2,125,084	\$236,121		\$2,361,205		
Contingencies:	\$236,121							
Indirect Costs:	\$119,949							
Total Project Cost	\$3,564,947							







The Houston-Galveston Area Council (H-GAC) is a voluntary association of local governments and local elected officials in the 13-county Gulf Coast Planning Region. The Gulf Coast Planning Region consists of Austin, Brazoria, Chambers, Colorado, Fort Bend, Galveston, Harris, Liberty, Matagorda, Montgomery, Walker, Waller, and Wharton counties. Organized in 1966, H-GAC provides a forum for the discussion of area-wide concerns, promoting regional cooperation through comprehensive planning and services to local governments.