

What is H-GAC?



- Regional forum for cooperative action by local governments in 13 county region.
- Created by Texas, Functions Defined by State and Local Governments:
 - Area Agency on Aging (12 Counties)
 - Job Training (13 Counties)
 - Gulf Coast 911 District (8 counties)
 - HGACBuy; Energy Purchasing; SBA; and more.



Metropolitan Planning Organization



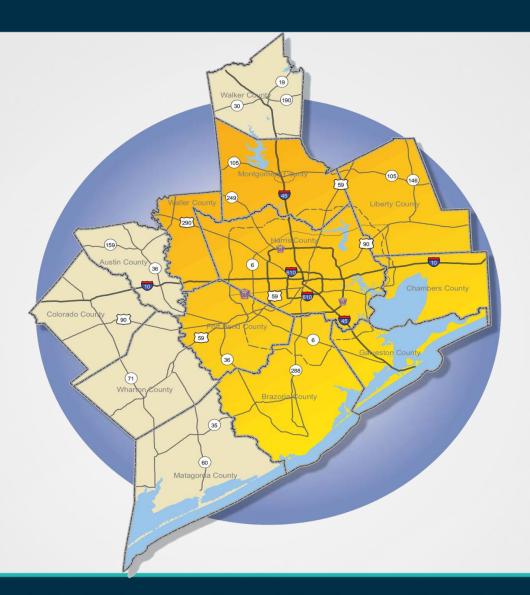
- Designated by Governor in 1974, includes:
- 8 H-GAC Counties with 6.7 million residents
- 2 Texas Dept. of Transportation Districts
- 120 local governments
- Largest ports on the Gulf Coast



Metropolitan Planning Area

MPO Counties

- Brazoria
- Fort Bend
- Waller
- Montgomery
- Liberty
- Chambers
- Galveston
- Harris



Additional COG Counties

- Austin
- Colorado
- Matagorda
- Walker
- Wharton



H-GAC as MPO



- H-GAC Board of Directors
 - 36 voting members representing:
 - 13 Counties
 - 107 Cities
 - 11 School Districts
- Serves as the Fiscal Agent for MPO
 - Responsible for providing staff support
 - Executes agreements with TxDOT, local governments, contractors



Transportation Policy Council



- Independent Policy Making Body
- Membership Largely Self Determined
- TPC Membership
 - 28 voting, 6 non-voting (ex-officio)
 - Local Elected and Appointed Officials
 - Major Modes of Transportation
 - State Elected Officials



TPC Member Responsibilities



- Adopt Regional Transportation Plan
- Select or Approve Federally (and most State) Funded Transportation Projects
- Conduct Continuing, Comprehensive Coordinated (3C)
 Planning
- Demonstrate Compliance with On-road Vehicle Emissions Reductions



MPO Committee Structure

Veronica Green

veronica.green@h-gac.com 713-993-2456

Stephan Gage stephan.gage@h-gac.com

713-499-6692

Greater Houston Freight Committee

Transportation
Safety Committee

Transportation Policy Council (TPC)

Transportation Advisory Committee (TAC)

Transportation
Improvement Program
Subcommittee

Vishu Lingala vishu.lingala@h-gac.com 713-993-4561 Regional
Transportation Plan
Subcommittee

Mike Burns
mike.burns@h-gac.com
713-993-2474

Regional Transit Coordination Subcommittee

Thomas Gray thomas.gray@h-gac.com 832-681-2545 Pedestrian and Bicyclist Subcommittee

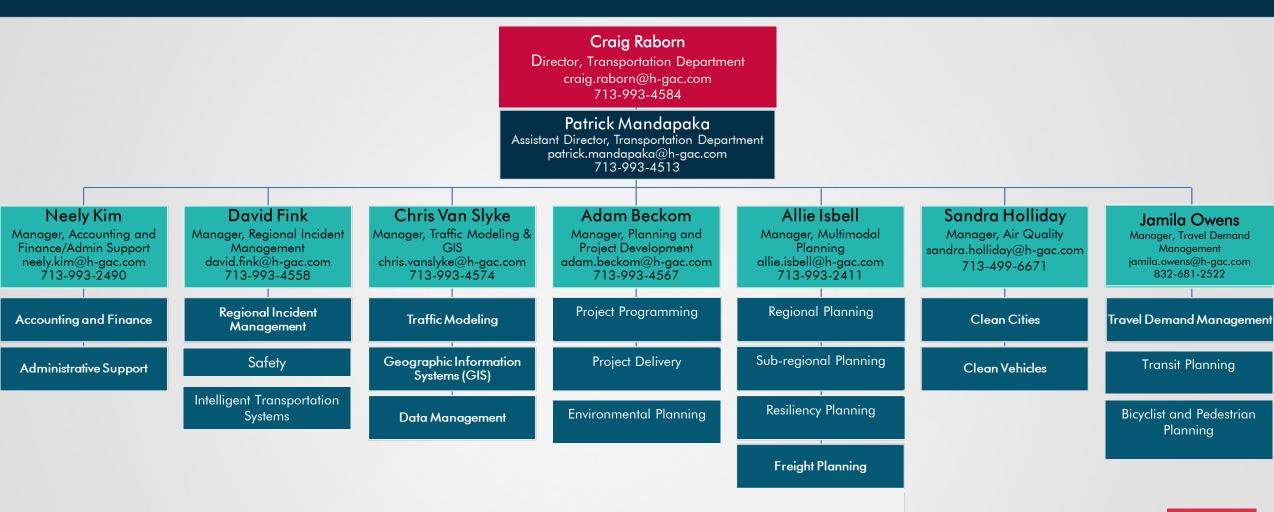
Susan Jaworski susan.jaworski@h-gac.com 281-725-8379 Transportation Systems
Management and
Operations
Subcommittee

David Fink david.fink@h-gac.com 713-993-4558 Transportation Air Quality Subcommittee

Sandra Holliday sandra.holliday@h-gac.com 713-499-6671



Transportation Department





Transit Provider Participation



- TPC Membership 5 Providers
- TAC Membership 7 Providers
- Transit Subcommittee All Providers



Role of MPO Staff



- Support TPC and TPC committees
 - Agenda and meeting logistics
 - Communication of TPC actions
 - Minutes and other records
- Prepare Transportation Plans
- Execute Air Quality Programs
- Provide Information & Technical Analyses
- Facilitate Public Participation



Unified Planning Work Program (UPWP)



Task I: Program Management

Task II: Data Development and Maintenance

Task III: Short Range Planning

Task IV: Long Range Planning

Task V: Special Planning Studies



MPO Structure



- Clean Cities and Clean Vehicles
- Commute Alternatives and Travel Demand Management
- Incident Management
- Multimodal Planning
- Planning and Project Development
- Program Administration
- Traffic Modeling and GIS



Transportation Advisory Committee Responsibilities





- Advises TPC on Policy Issues
- Makes Recommendations to TPC based on Transportation Plans and on Project Priorities






Public Participation Plan

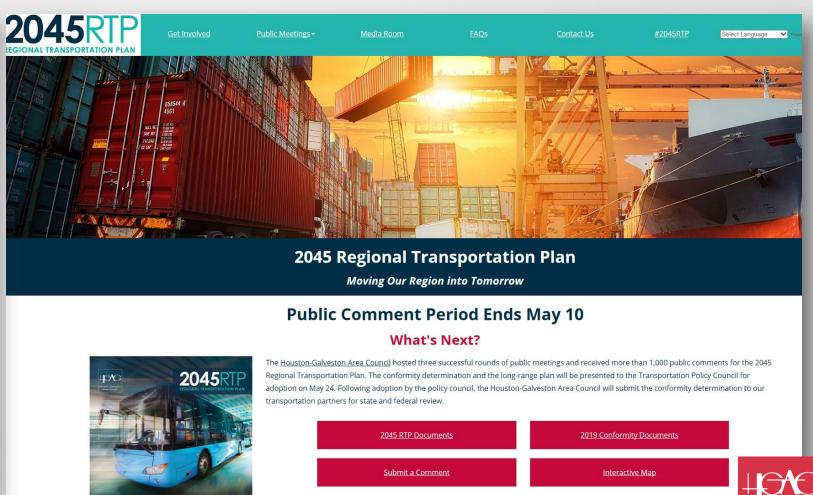







2045 Regional Transportation Plan





ORGANIZATION

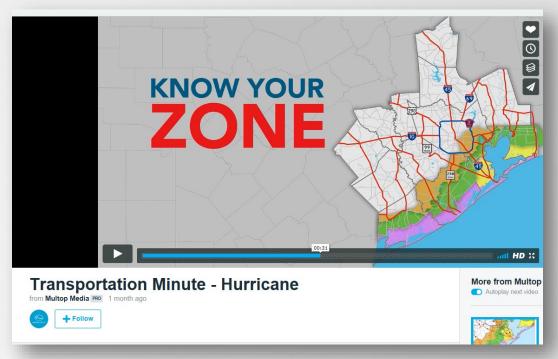
Brochure and Newsletter





Transportation PSAs







Together Against Weather





Are you ready for hurricane season?

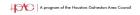
If you, or someone you know, have special needs such as medical problems, hearing loss, or impaired vision, is there a plan in place when a hurricane is coming?

Planning for possible emergencies is crucial to survival and safety. Do you know someone who needs a person they can count on to help in an emergency?

Team up, find or become a "Hurricane Helper" and start by making a list of what you need every day, like batteries for hearing aids, medications, equipment and food and water for service animals.

Start storing extras like food and water, a little at a time, so that you have enough to last at least a week or two at home without electricity or a way to get supplies.

Because we're better together against the weather.







Are you ready for hurricane season?

If you, or someone you know, have special needs such as medical problems, hearing loss, or impaired vision, is there a plan in place when a hurricane is coming?

Planning for possible emergencies is crucial to survival and safety. Do you know someone who needs a person they can count on to help in an emergency?

Team up, find or become a "Hurricane Helper" and start by making a list of what you need every day, like batteries for hearing aids, medications, equipment and food and water for service animals.

Start storing extras like food and water, a little at a time, so that you have enough to last at least a week or two at home without electricity or a way to get supplies.

Because we're better together against the weather.

A program of the Houston-Galveston Area Council

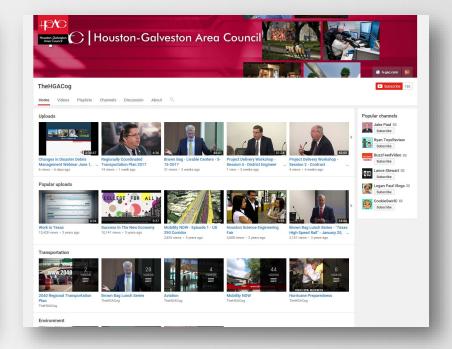




Social Media









Socio-Economic Modeling

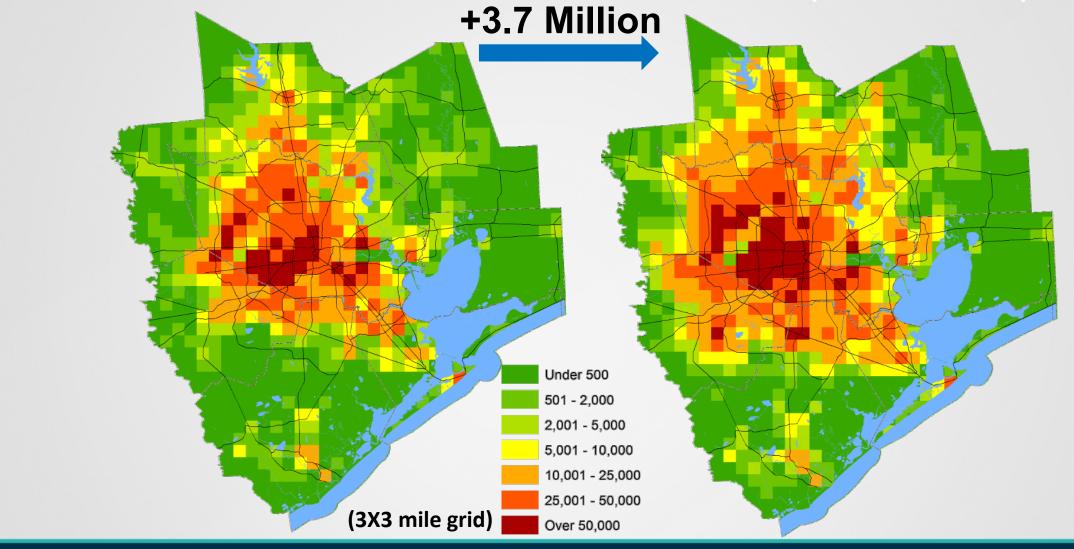


- Manage Regional Data (Demographic, Economic, and Real Estate)
- Produce Regional Growth Forecast (Population, Employment and Land Use)
- Develop Interactive Tools and Web Mapping Applications
- Provide Informational Services and Analytical Support

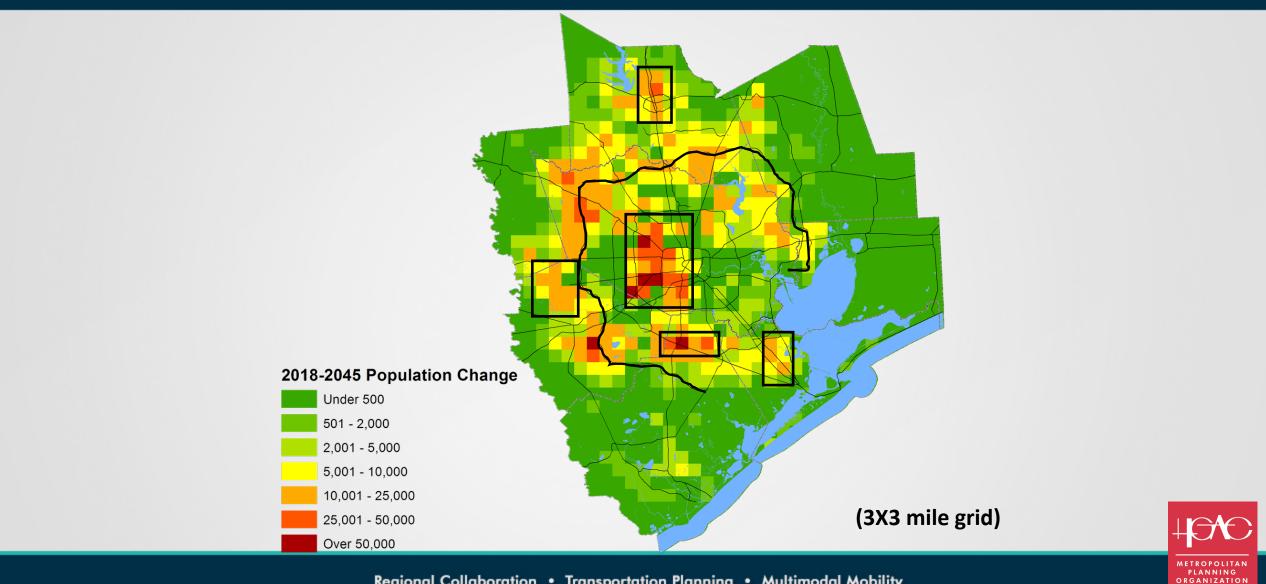


Household Population

2018 2045 (6.9 Million) (10.6 Million)



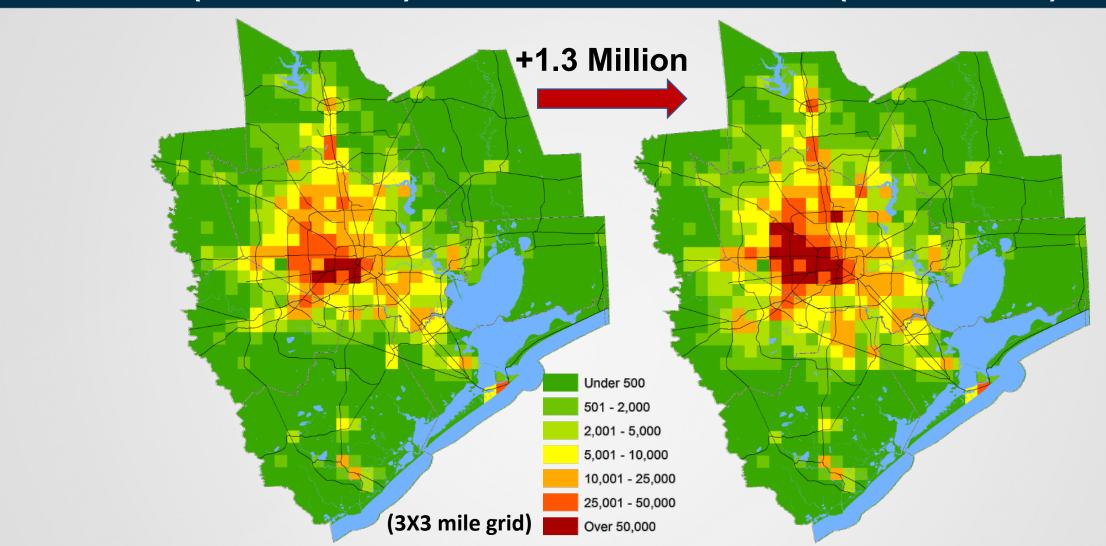
Household Population Growth 2018 to 2045



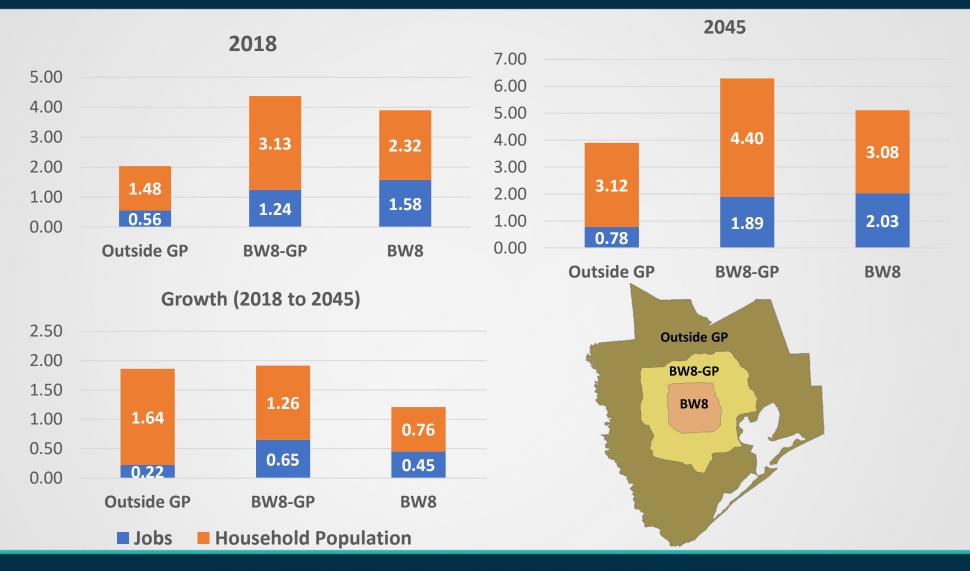
2018 (3.38 Million)

Employment

2045 (4.70 Million)

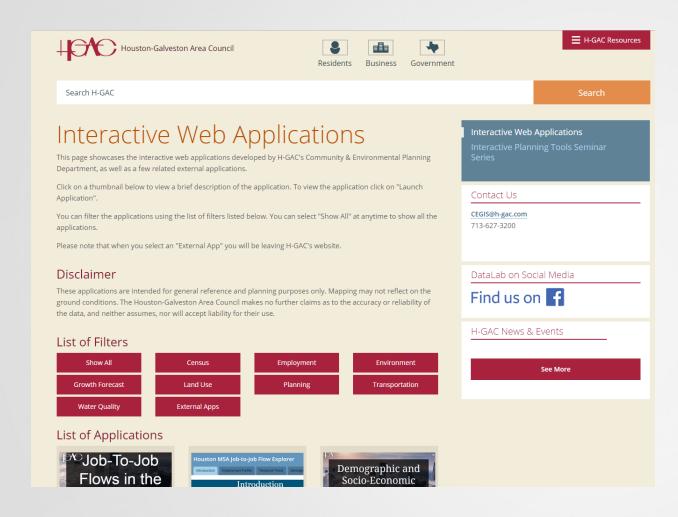


Household Population and Jobs (in millions) 2018-2045



Interactive Web Mapping Applications for Transportation Planning





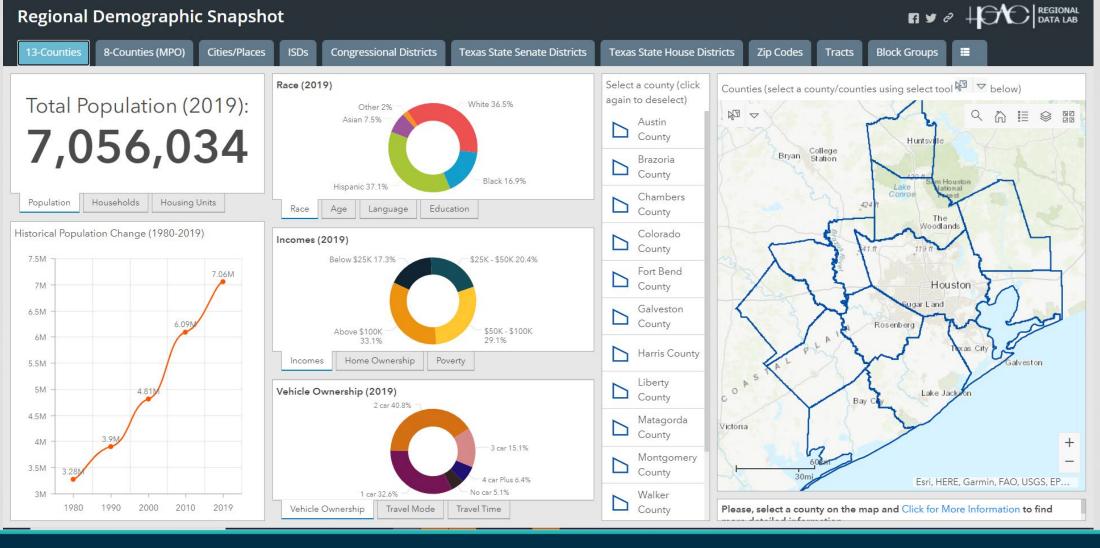


www.h-gac.com/go/apps

https://datalab.h-gac.com/

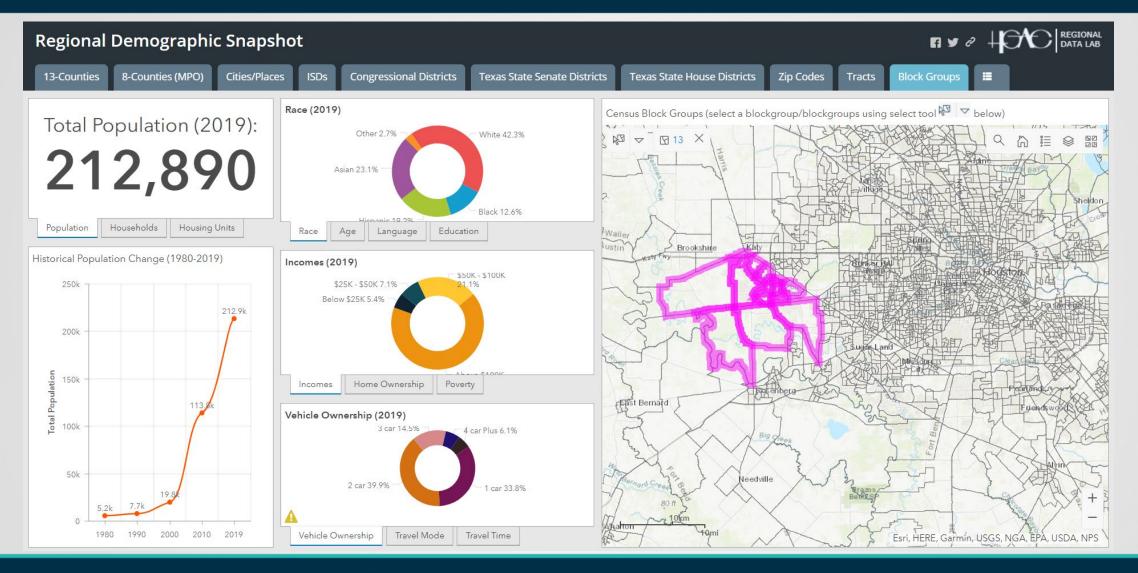


Regional Demographic Snapshot



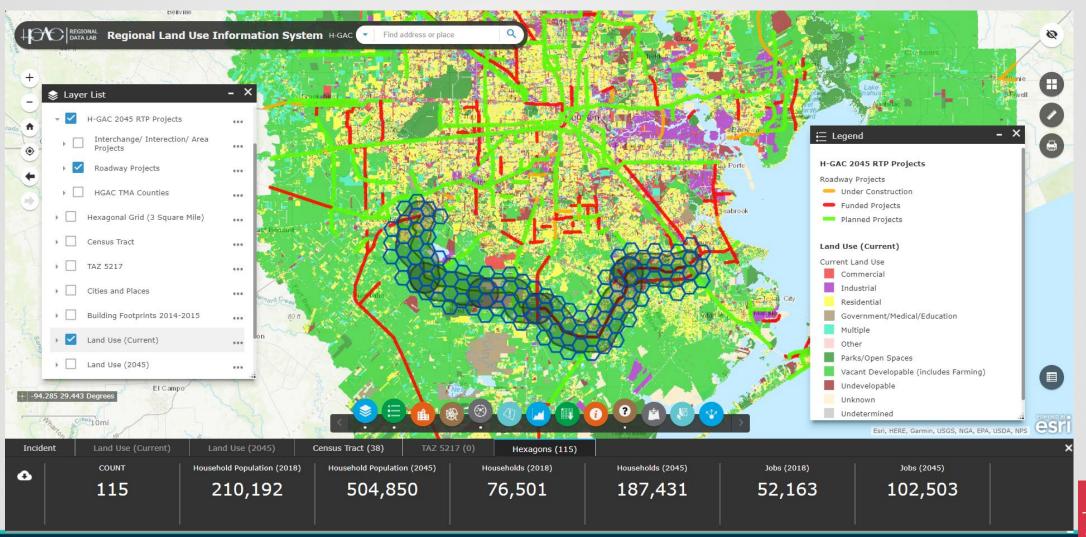


Regional Demographic Snapshot Katy-Fulshear-Richmond area



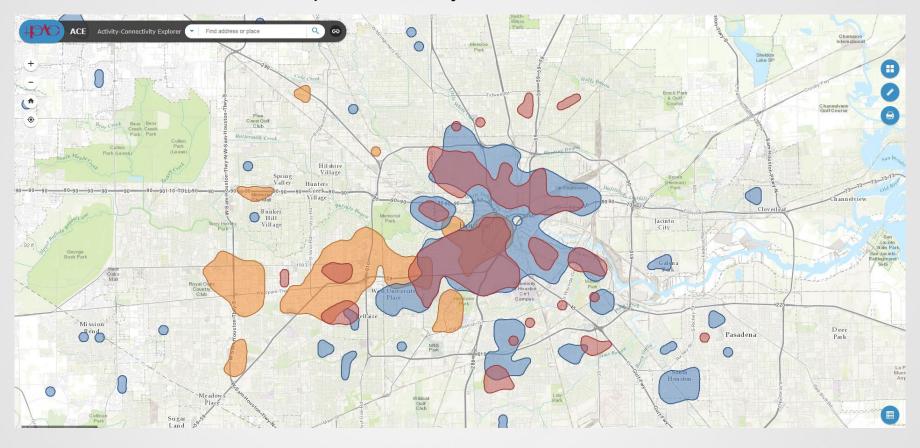


Regional Growth Forecast



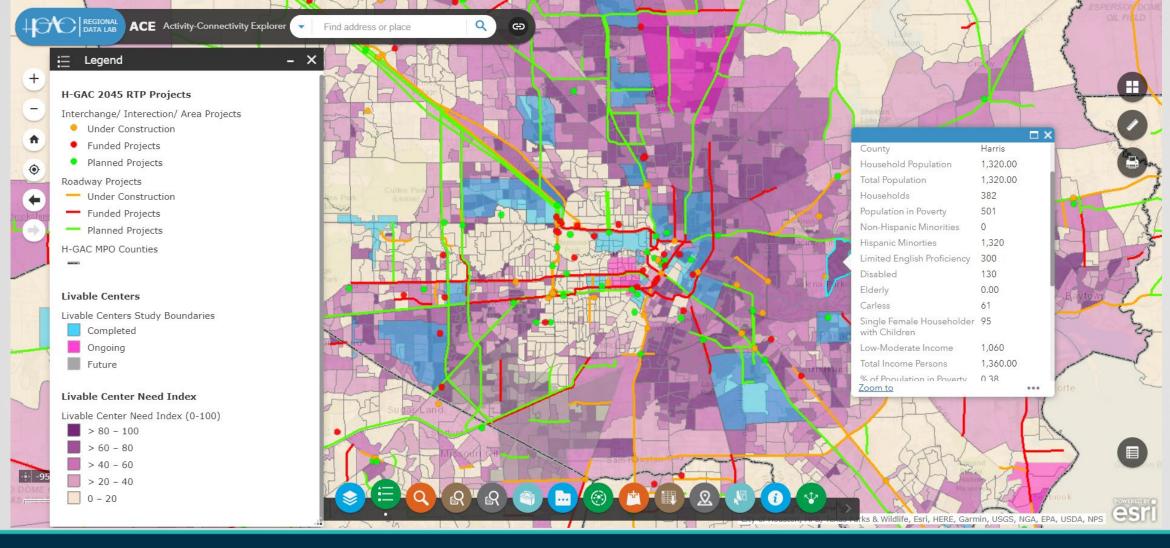
Activity-Connectivity Explorer (ACE)

- Top 10% Connectivity
- Top 10% Amenity Concentration
- Top 10% Activity



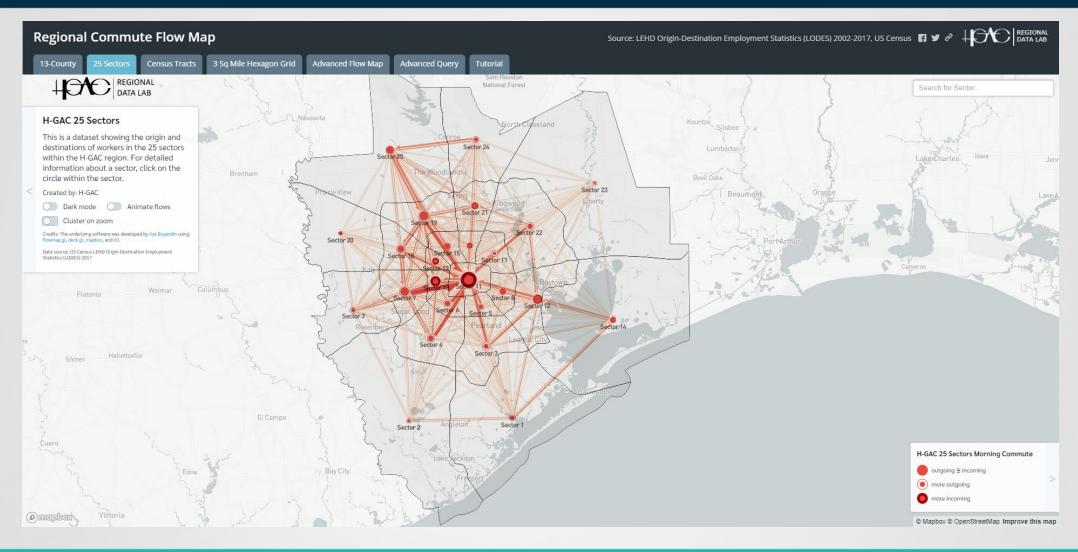


Livable Center Needs Index (LCNI)



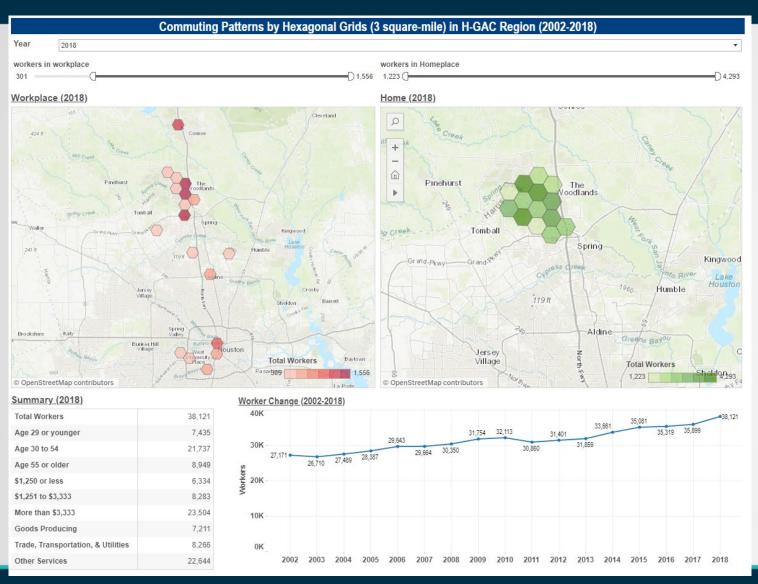


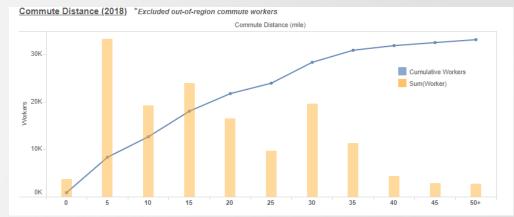
Regional Commute Flows





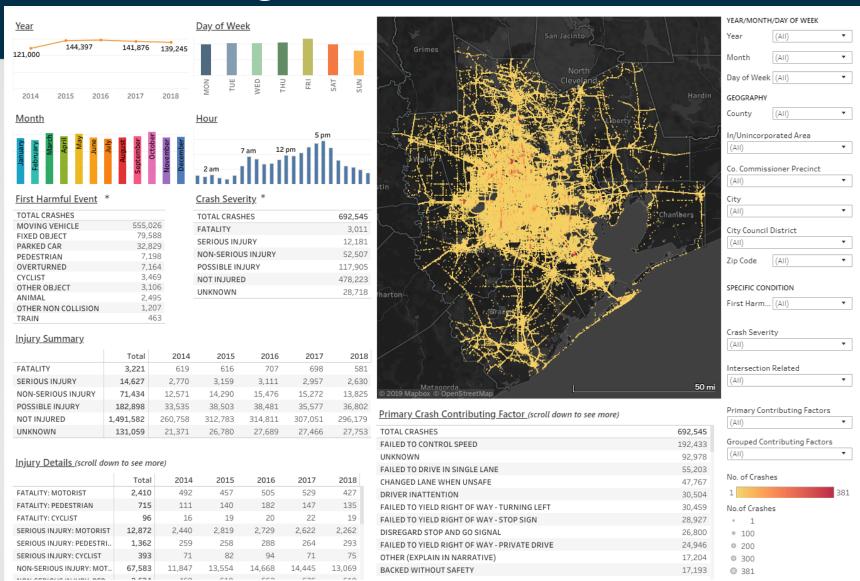
Regional Commute Patterns





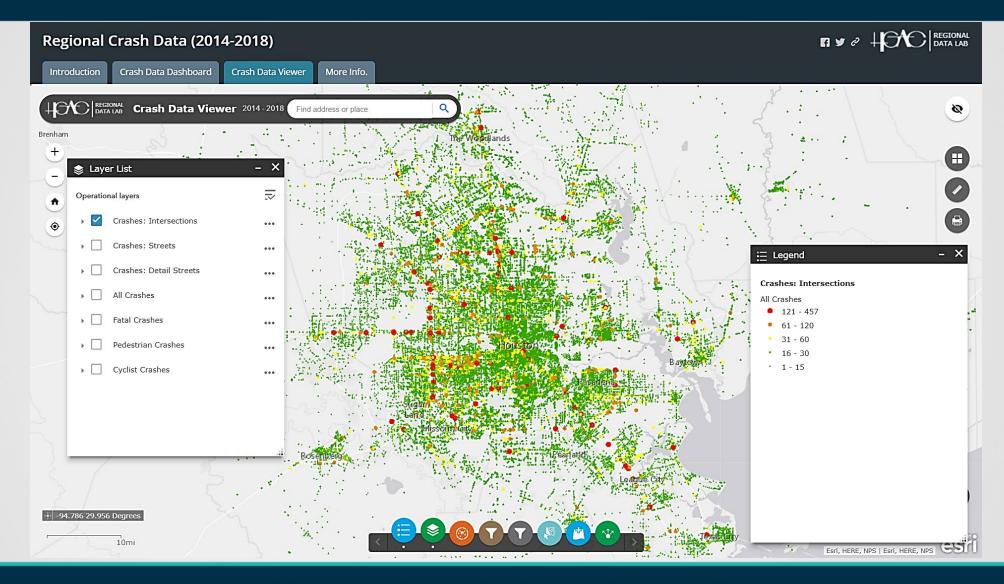


Regional Crash Data



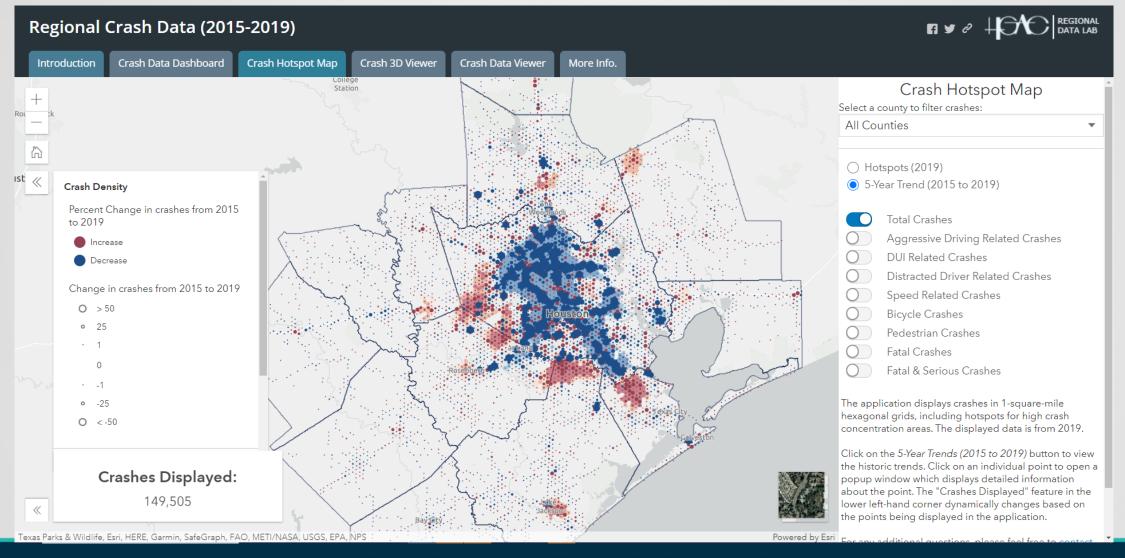


Regional Crash Data



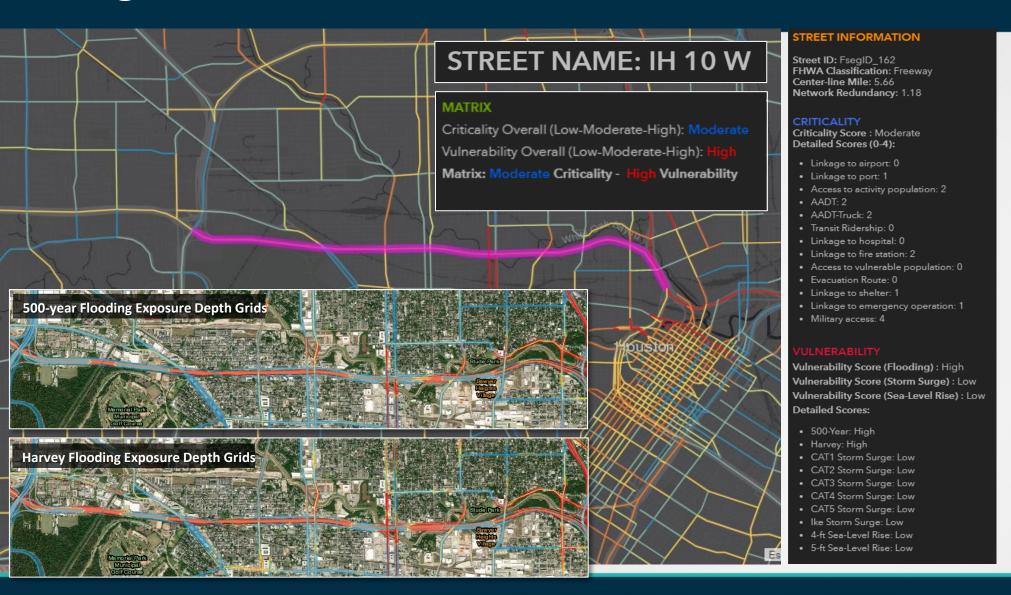


Regional Crash Hotspots



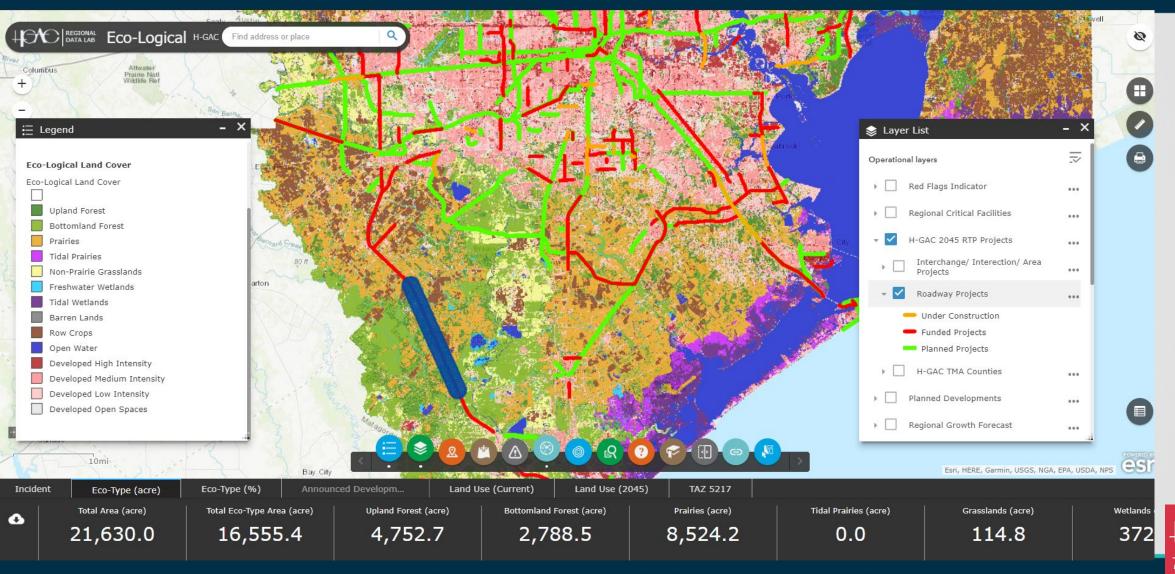


Regional Resilience Tool: Resilience Street Profile





Eco-Logical



Contact Information



 Regional Growth Forecast www.h-gac.com/forecast

 Interactive web mapping applications www.h-gac.com/go/apps

Pramod Sambidi, PhD

Manager, Socioeconomic Modeling & GIS Houston-Galveston Area Council

Ph. No.: 713-993-2451

Email: psambidi@h-gac.com







Data, Forecasting and Modeling



- Model was developed in 1979, updated periodically
- Domain covers the 8 county region
- 5,400 Traffic Analysis Zones (TAZ)
- Multimodal
- Estimates 4 time-of-day volumes by mode, travel speeds, travel times, congestion levels (V/C ratio), vehicle miles traveled (VMT) and vehicle hours traveled (VHT), as well as transit related data
- Partnerships
 - TxDOT
 - TTI
 - METRO



Why Modeling is Important?



- Planning tool
- Estimates regional traffic patterns today and in the future
- Takes a look at supply and demand
- Analyzes the multimodal issues
- Helps prioritize funding



Modeling Work Plan



- Regional Transportation Plan (RTP)
- Mine "Big data"
 - Travel time, speeds and origin/destination
- TIP project ranking
- Conformity
- Toll revenue studies
- Environmental studies
- Traffic impact studies
- Transit feasibility studies
 - High capacity transit study



Modeling Work Plan Cont.



- **2**021 2022 Travel Survey:
 - Household survey (TxDOT)
 - External survey (HGAC)
 - Commercial vehicle survey (HGAC)
 - Transit origin/destination survey (HGAC/METRO)
 - Airport survey (HGAC)
 - Bicycle user survey (HGAC)



Modeling Work Plan Cont.



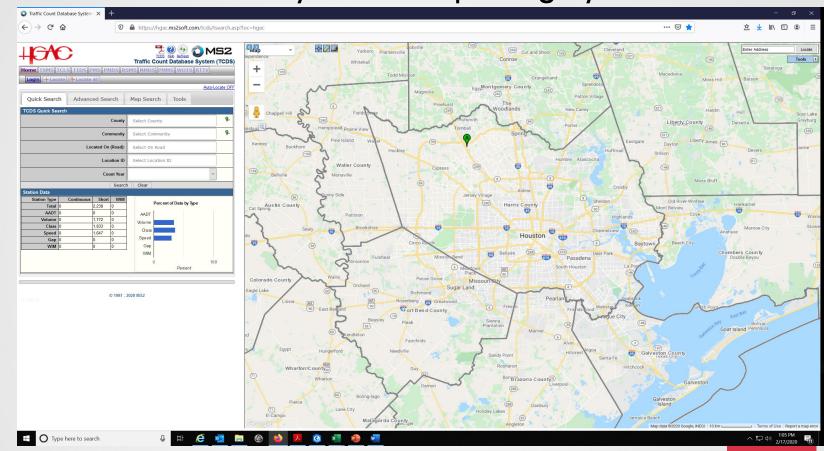
Simulation (Aimsun)





Modeling Work Plan Cont.

STARS II – Statewide Traffic Analysis and Reporting System II



https://hgac.ms2soft.com



What is Conformity?



- Process that links the air quality State Implementation Plan with the regional roadway planning (RTP/TIP)
- Ensures that transportation plans do not delay attainment of NAAQS
- It is demonstrated when projected regional emissions from the RTP do not exceed the region's motor vehicle emissions budgets stated in the Air Quality SIP.



Conformity Requirements



- Use of the latest planning assumptions
- Latest emission model approved by EPA
- Interagency consultation (EPA, FHWA, TCEQ, TxDOT)
- Public comment period
- Timely implementation of control measures



Transportation Conformity



- Last conformity finding August 2019
- Starting next finding March 2020
- Conformity years: 2020, 2030, 2040, 2045
- Emissions Budgets
 - Bumped-up from Marginal to Moderate (2008 Ozone)
 - New Budgets found Adequate (Spring 2017)
 - NOx= 121.81 tpd
 - o VOC= 68.14 tpd
- Reason for new conformity: Amendments to 2045 RTP and 2021-2024 TIP



Questions?



How can we help?



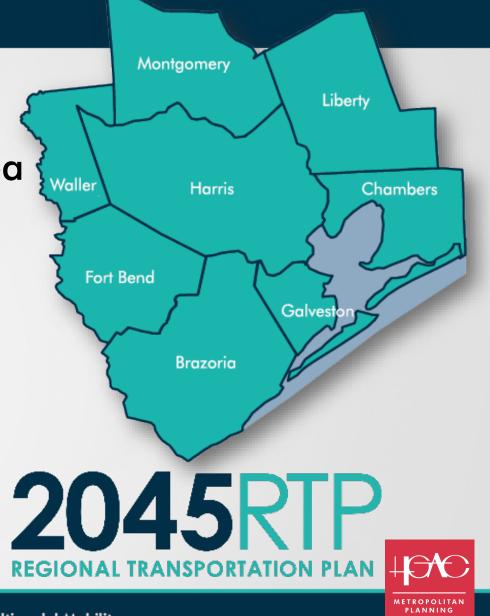


What is the RTP?

Transportation Investment Framework

Eight County Metropolitan Planning Area

- Performance Based Plan
- Needs Assessment
- Financially Constrained
- Priorities and Implementation Steps
- Updated Every Four Years



Transportation Improvement Program (TIP)

- Federal and State mandated program of transportation projects
- Contains projects funded with local, State, and federal funding sources
- Covers four years of available funding
- Updated on a monthly basis and submitted to the State quarterly
- Re-developed every two years
- The TIP must be consistent with the Regional Transportation Plan and the latest Conformity Determination



RTP & Other Plans/Programs




20+ Year Regional Transportation Plan (2045 RTP)

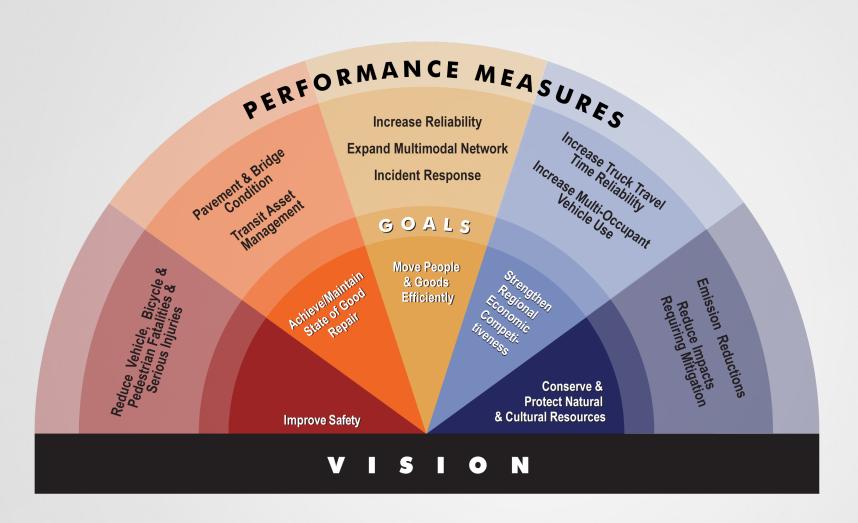
H-GAC Ten Year Plan /
TxDOT Unified Transportation Program
(UTP)

4 Year TIP (2019-2022 TIP)



Performance Measures







2045 RTP

STRATEGIES				
GOAL	MANAGE [Improve System Management & Operations]	MAINTAIN [Asset Management]	EXPAND [Transportation Network Capacity]	PERFORMANCE MEASURE
Improve Safety	•	•	•	Reduce Crash Rates of Fatalities and Serious Injuries
Achieve/Maintain State of Good Repair	•	•	•	Pavement & Bridge Conditions and Transit Asset Management
Move People and Goods Efficiently	•	•	•	Increase Reliability, Expand Multimodal Network and Improve Incident Response
Strengthen Regional Economic Competitiveness	•	•	•	Increase Truck Travel Time Reliability and Increase Multi-Occupant Vehicle Use
Conserve and Protect Natural and Cultural Resources	•	•	•	Emission Reductions and Reduce Impacts Requiring Mitigation

Direct Impact

[•] Related Impact

Call For Projects

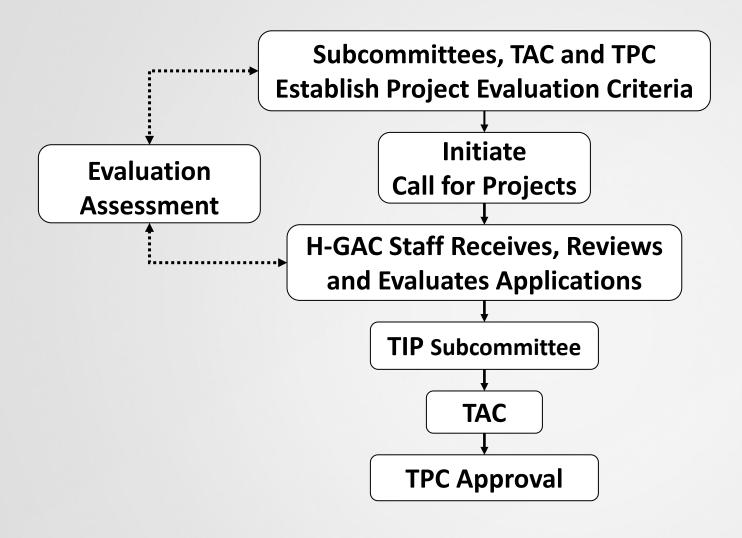


- Aligns project evaluation with 2045 RTP goals
- Evaluation Considered:
 - Benefit/Cost Analysis
 - Safety, Delay, and Emissions
 - Planning Factors
 - (e.g., Planning Coordination, Environmental Justice, Expands connectivity to employment/schools/medical facilities)



Call For Projects Process







Monitoring Project Development



- Active and Continuous Communication
 - Project Status Reports/Meetings (Readiness Milestones: AFA, Design, ROW, Utilities, etc.)
 - Engagement with TxDOT and Project Sponsors on Letting Schedule
- Local Project Sponsor Project Development Workshop
- District Support for Local Projects



Environmental Justice (EJ)

Environmental Justice Obligations

- Avoid, minimize, or mitigate disproportionately high and adverse human health and environmental effects, including social and economic effects, on minority populations and low income populations;
- Ensure full and fair participation by all potentially affected communities in the transportation decision-making process; and
- Prevent the denial of, reduction in, or significant delay in the receipt of benefits by minority and low-income populations.

Environmental Justice Report

- Identifies and maps location of EJ sensitive communities
- Describes socio-economic characteristics of the population
- Assess the impact of transportation programs, plans, and activities
- Contains recommendations



Web Resources



2045 Regional Transportation Plan

http://2045rtp.com/

Transportation Improvement Program

http://www.h-gac.com/transportation-improvement-program/

2018 Call for Projects

http://www.h-gac.com/2018-call-for-projects/default.aspx

Local Project Sponsor Workshop

 http://www.h-gac.com/transportation-improvementprogram/project-resources.aspx

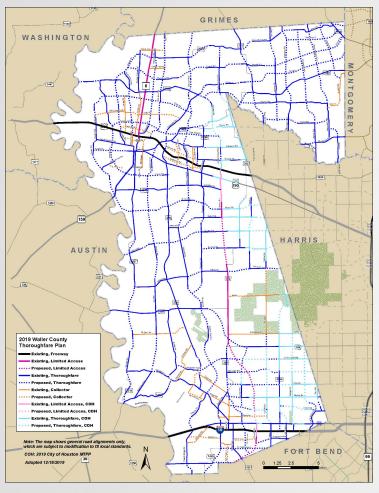
H-GAC Environmental Justice Report

 http://www.h-gac.com/title-vi-program/documents/H-GACenvironmental-justice.pdf



Subregional Planning

2019 Waller County Thoroughfare Plan



Thoroughfare Plans

- Long-range (50+yrs)
- Preserves ROW
- Approximate location of future corridors
- Promotes Regional Roadway Connectivity & design uniformity

Mobility Plans

- Identifies existing and future mobility needs
- Short-, medium-, and long-range recommendations
- Multi-modal



Subregional Planning

Completed

SH146 Sub-Regional Plan

Brazoria County Thoroughfare Plan

East End Mobility Plan

Fort Bend Sub-Regional Plan

Greater West Houston Mobility Plan

Montgomery County Thoroughfare Plan

Northern Brazoria County/Pearland Sub-Regional Plan

South County Mobility Plan

Southeast Houston Mobility Plan

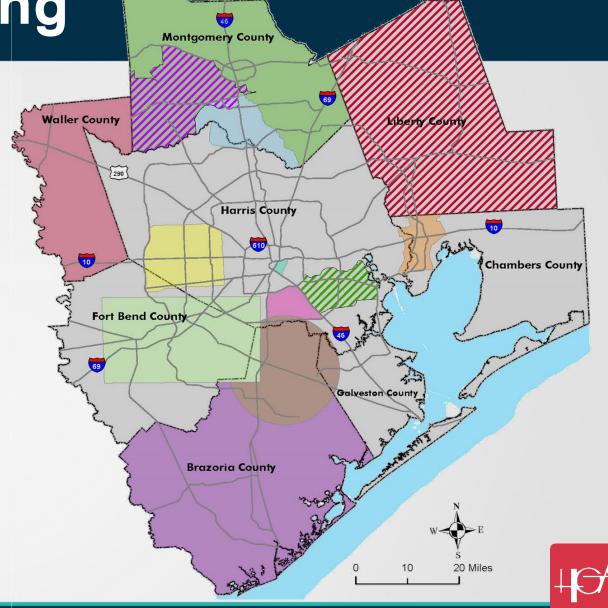
Waller County Transportation Plan

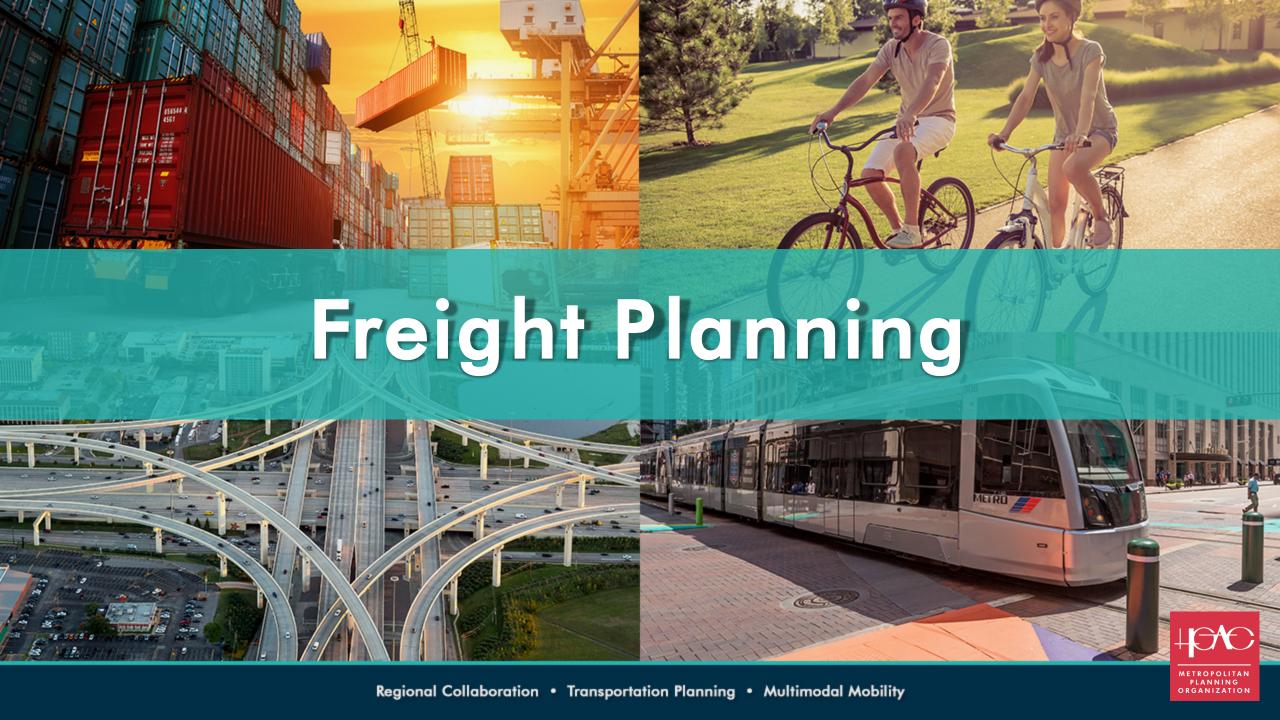
Current

Liberty County Mobility Plan

Montgomery County Precinct 2 Mobility Plan

Southeast Harris Sub-Region





Freight Planning



Ports Area Mobility Study

- Completed January 2020
- Recommendation from 2012 Regional Goods Movement Study
- Directly connect the region's ports with emerging markets in the region and hinterland
- Considerations
 - Diversion of freight flow from urban core
 - Changes in commodity flows
 - Panama Canal expansion
 - Resin boom



Freight Planning



Greater Houston Freight Committee

- Established by the Transportation Policy Council
- 2020 Co-Chairs: Judge Ed Emmett, Senior Fellow and Professor at Rice University & Brian Fielkow, CEO, JetCo Delivery
- Meets quarterly
- Prioritization and designation of Critical Urban Freight Corridors (FAST Act) – network of locally significant freight roads
- Participation in State Freight Plan
- Support of maritime ports' infrastructure needs



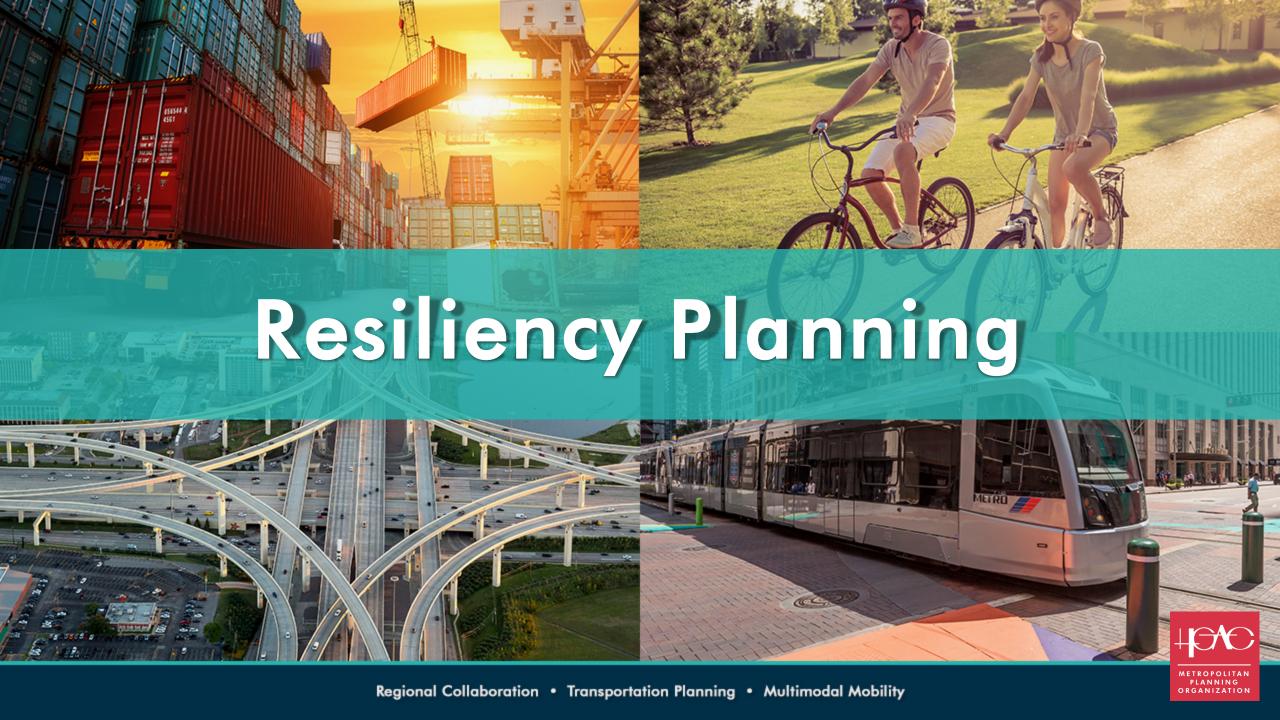
Freight Planning




Upcoming: Regional Goods Movement Plan

- Understand freight movement impacts to the economy
- Analysis of freight movement, land use, and economic growth
- Changing production and consumption patterns
- Inform policymakers regarding goods movement issues and benefits





Resiliency Planning



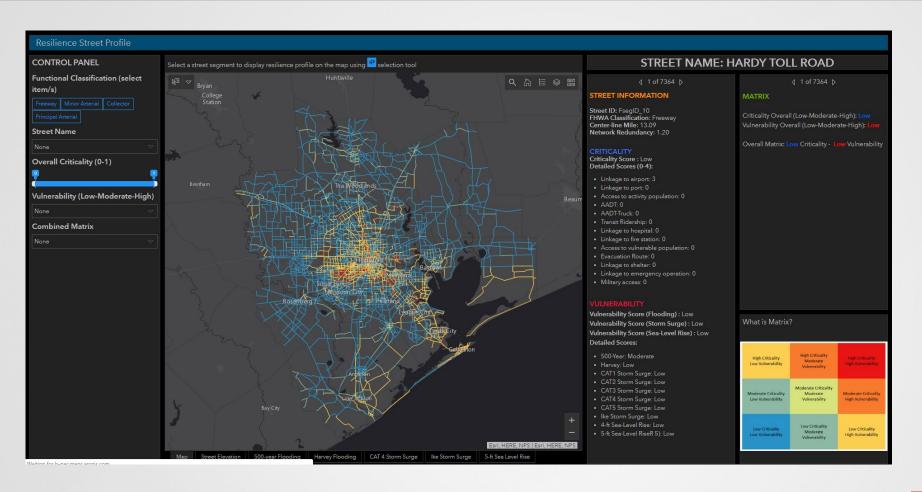
Resiliency & Durability Pilot

- USDOT's Vulnerability Assessment Scoring Tool (VAST) + economic analysis + risk analysis to identify most vulnerable assets/ road segments
- •Recommendations for most vulnerable assets/ road segments
- Update H-GAC publications and project selection criteria



Resiliency Planning





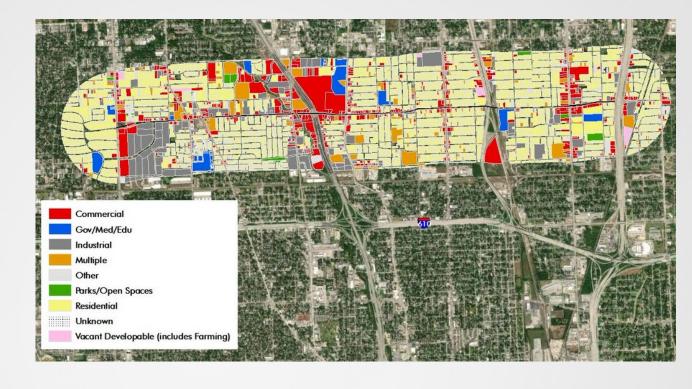
https://datalab.h-gac.com/resilience/



Regional Planning



- Transit-Oriented Development Analysis
- Regional
 Transportation
 Low-Impact
 Development
 Toolkit







Do Not Sit On Shelves

Compact + Mixed Use




Walkable



Connected + Accessible



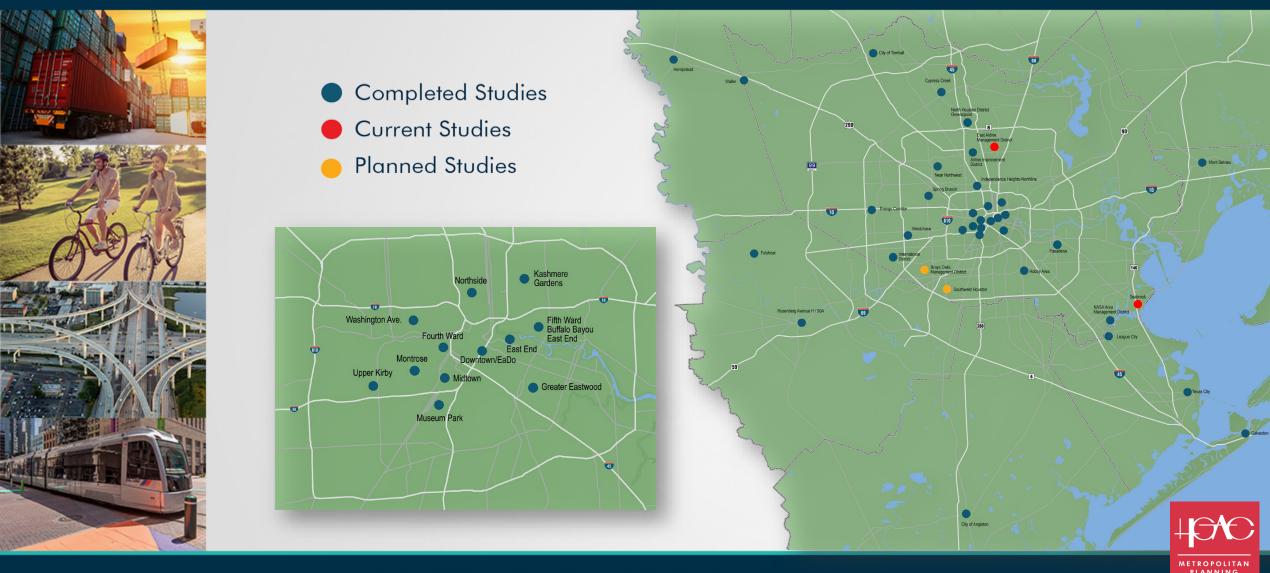


- 700,000 car trips reduced daily
- \$467 million in local improvements implemented
- \$575.7M in Regional Transportation Plan

https://www.h-gac.com/livable-centers/implemenation



Livable Center Study Areas



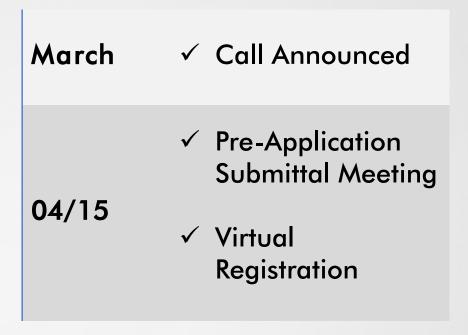
2021 Call for Local Partners



Funding For:

- Full Livable Centers studies: Aims to create walkable live, work, play environments at a neighborhood or district level.
- Focused Livable Centers Studies: Targets small areas such as a community-node or destination, or focus on a specific livable centers goal.

Key Dates:



https://www.h-gac.com/livable-centers/call-for-planning-study-partners

Staff Contact: Anita.Hollmann@h-gac.com





Air Quality Planning



Partner and collaborate with the following agencies and stakeholders:

- Texas Department of Transportation TxDOT
- Texas Commission of Environmental Quality -TCEQ
- Environmental Protection Agency EPA
- Department of Energy DOE
- Environmental Defense Fund EDF



Air Quality Program Areas



In addition to transportation planning, the H-GAC Transportation Department works to reduce air pollution and assist the region's efforts to attain Federal Clean Air Act air quality standards.

 We oversee a number of clean air programs, committees and sub-committees to promote emission reductions within our eight-county nonattainment area.

Clean Vehicle Replacement Programs (CVP)

- Provides grant incentives to fleets, owner operators, government and public entities to:
 - Replace heavy-duty diesel vehicles and equipment with newer/cleaner vehicles and equipment.
 - Establish infrastructure for alternative fuel facilities and electric chargers and charging stations
- Grant funding sources:
 - Clean Vehicle Projects CMAQ (TxDOT)
 - Heavy Duty Diesel Replacement Program EPA
 - Clean School Bus Program SEP AERCO



Houston-Galveston Clean Cities Coalition

Created in 1997 and is one of almost 100 Department of Energy – designated Clean Cities Coalitions across the nation that participates in the national Clean Cities Program.

Focused on advancing economic, environmental and energy security by supporting local actions to reduce petroleum use in the transport sector.

Locally Houston Clean Cities Coalition works by connecting stakeholders and alternative fuel manufacturers and refueling sources as well as to provide information about funding availability, case studies, and success stories.

- Our region's coalition of alternative fuels advocates.
- Raises awareness and educates the public on alternative fuels.
- Focuses on decreasing our region's petroleum dependency.



Regional Air Quality Planning Advisiory Committee (RAQPAC)

- Appointed by the H-GAC Board of Directors to assist and advise H-GAC, regional and local governments, transportation organizations and other agencies on air quality issues.
- Where appropriate, review and make recommendations to H-GAC's Transportation Policy Council on other mobile source emission control measures.
- Receive public comment and assist in disseminating public information on air quality issues, plans and programs.
- Assist in implementing air quality programs and in obtaining local commitment necessary to implement air quality measures
- Complete the PM 2.5 advance report



Transportation Air Quality TAQ

- Identification and analysis of the most cost-effective on-road transportation emission reduction measures.
- Development of a list of committed/transportation Control Measures to be implemented by the deadline outlined in the updated NAAQS for the next SIP.
- Provide guidance for programs funded through CMAQ funds such as the Clean Vehicles Program
- Maintain partnerships and regularly convene TAQ Committee every quarter four times a year



Area Emission Reduction Credit Organization (AERCO)

- Promotes the improvement of air quality while helping to mitigate the adverse impacts of control strategies on economic development in the Houston –Galveston Region.
- Seeks and receives funds for the Clean School Bus Houston program these funds may include Supplemental Environmental Project (SEP) funds and private donations.
- Administration of the Clean School Bus Houston program and distribution of grants to eligible school districts





Program Areas

- Safety Planning
- Hurricane Evacuation
- Transportation Systems Maintenance and Operations (TSMO)
- Regional Incident Management



Safety Planning



- Publish State of Safety Report
- Implement a public outreach campaign for transportation safety
- Conduct bi-monthly Transportation Safety Committee Meetings
- Regional Intersection Safety Audits
- Teens in the Driver Seat Safety Program
- Texas Children's Hospital Youth Traffic Safety Education and Outreach Program
- Support State's Road to Zero Initiative and Regional Vision Zero Campaigns



Hurricane Evacuation

- Update Emergency Evacuation Traffic Management Plan in collaboration with State and regional partners
- Hurricane Preparedness/Zip Zone
 Awareness Public Outreach Campaign
- Maintain Web Based Evacuation Map
- Develop standard operating procedures for evacuation monitoring





Transportation Systems Maintenance and Operations (TSMO)





- Maintain regional ITS architecture to federal standards
- Maintain and update Regional Inventory for Signals, ITS and Fiber
- Hold quarterly TSMO subcommittee Meetings
- Support the Project Calls for ITS projects



Regional Incident Management

- Operate a Quick Clearance Towing (Tow and GoTM) program.
- Provide Traffic Incident Management Training for responders
- Monthly Traffic Incident Management Meetings
- Monthly Tow and Go Operational meetings
- Participate in TxDOT Traffic Incident Management Activities.
- Expand Traffic Incident Management activities into surrounding counties or corridors.





Contact Info

- David Fink
- Program Manager
- David.fink@h-gac.com
- **•** 713-993-4558

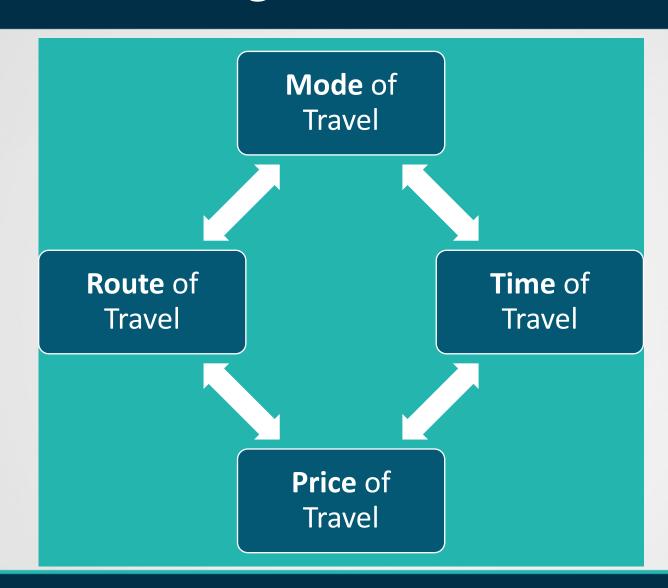
- Stephan Gage
- Principal Planner
- Stephan.gage@h-gac.com
- **•** 713-499-6692





Travel Demand Management Overview



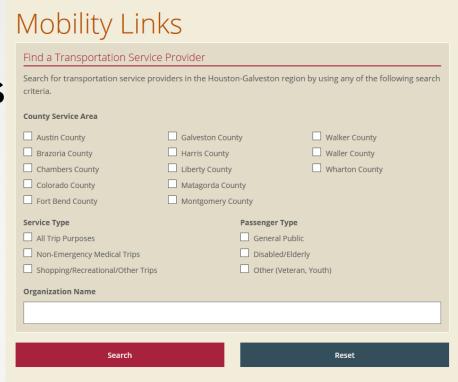




TDM Overview – Transit Planning



- Federal Performance Measures
- Sub-regional Transit Studies
 - Woodlands (2015)
 - Pearland (2021)
- Regionally Coordinated Transportation Plan
 - Mobility Links
 - Regional Connectivity





TDM Overview - Bike/Pedestrian Planning



- Regional ActiveTransportation Plan
- Local ActiveTransportation Plans
 - Spring Branch (2019)
 - TBD (2021)
- Data Collection/Sharing
 - Permanent and Mobile Counter Program
 - Regional Bikeways Map





TDM Overview – Implementation/Education



Commuter and Transit Pilot Program

- Commuter or First Mile/Last Mile Solutions
- Conroe Park and Ride (2019)
- Woodlands to Energy Corridor (2021/2022)
- Fort Bend to Downtown (January 2022)
- Open Request for Applications through 2022





TDM Overview - Implementation/Education



Commute Solutions

- Telework and TDM Plans and Services
- Regional Marketing and Education Campaigns
 - Commute with Confidence
 - #SitSafe
- Expanded Emergency Ride Home Pilot Program
- Safe Routes to Schools Support



www.yourcommutesolution.org



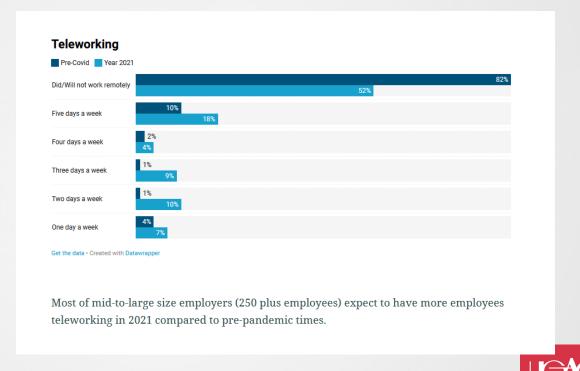
TDM Overview – Implementation/Education



Commute Solutions

Regional Employer Survey- https://datalab.h-gac.com/employersurvey/





ORGANIZATION


TDM Overview - Special Initiatives



- Congestion Management Process
- Transit Oriented Development
- Automated Vehicles
- Sub-regional Studies Support
 - Liberty County
 - North Houston Communities Transportation Priorities Plan



Contact Information



Jamila Owens Program Manager, Travel Demand Management

jamila.owens@h-gac.com

832-681-2522

