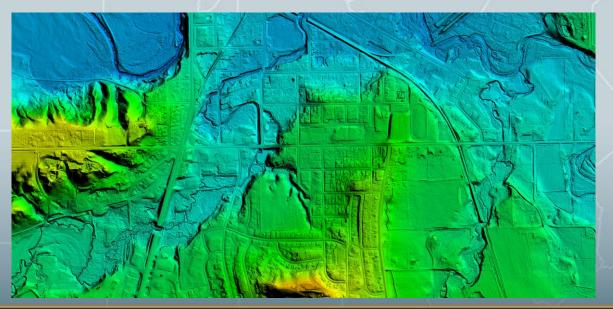
2024 H-GAC LiDAR and Aerial Imagery Cost-Share Program Updates


Thushara Ranatunga GIS Program Lead Houston-Galveston Area Council



Lidar Explained

- Light Detection and Ranging
- High-frequency laser scanning
- Airborne, mobile, or stationary
- High-resolution topographic data (3-D point cloud > Elevation Models)





 FEMA Risk Mapping, Assessment and Planning (RiskMAP)
USGS 3D Elevation Program (3-DEP)




2024 Lidar Scope

Resolution / Point Density (USGS Quality Levels):

Quality Level	Point Density	DEM Resolution	Vertical Accuracy
QL 2	$>= 2 \text{ pts/m}^2$	1 m / 2ft	10 cm RMSE _z
QL 2+	$>= 4 \text{ pts/m}^2$	0.5 m / 1 ft	10 cm RMSE _z
QL 1	> = 8 pts/m ²	0.5 m / 1 ft	10 cm RMSE _z
QL 0	> = 8 pts/m ²	0.5 m / 1 ft	5 cm RMSE _z

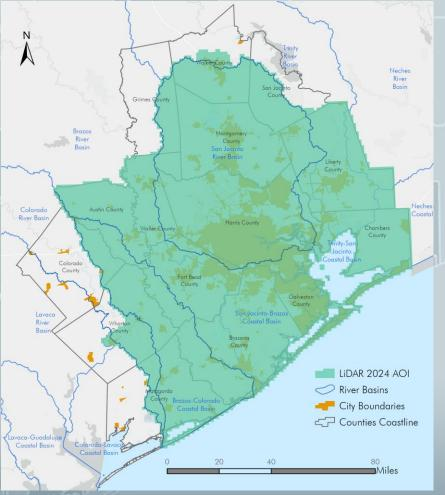
- Products:
 - Classified point cloud: ground, vegetation (high, medium, low), structures, water, other/noise
 - Hydro delineation breaklines
 - 2ft and 5ft Contours
 - Digital elevation models (DEMs)
 - Hydro-flattened water bodies >2 ac, >100 ft
 - Hydro-enforced? for drainage modeling
 - Building footprint extraction?
- Est'd. Cost:
 - 8 pts/m²: \$240/ mi²



2024 Lidar Program

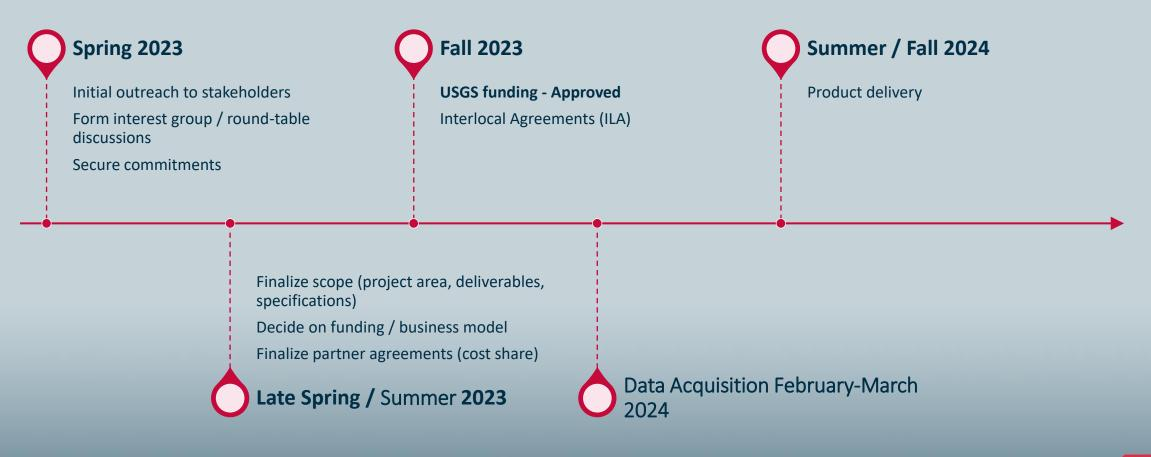
- Point density of 8 pls/m2 for >11,500 mi2
- Funds committed by fifteen (15) cost-share member organizations for a total of \$1,761,480.
- Federal contributions through USGS' Data Collaboration Announcement (DCA) for a total of \$1,063,290.
- Total program value <u>\$2,824,770</u>.

Organization	Commitment	
Harris County Flood Control District	\$400,000	
Harris County Engineering	\$166,000	
Liberty County	\$253,000	
Fort Bend County	\$183,000	
Galveston County	\$120,000	
Brazoria County	\$282,000	
Waller County	\$94,000	
Austin County	\$40,000	
City of Houston	\$71,000	
City of Pearland	\$8,500	
City of Huntsville	\$17,000	
Friendswood	\$2,000	
Port of Houston	\$16,000	
Rice University	\$3,000	
City of Wharton	\$6,480	





Tentative Timeline





2024 Lidar Next Steps..

Request Board Approval to

- Enter into Interlocal Agreements (ILAs) with fifteen (15) partner organizations for the acquisition and processing of high resolution lidar data over 11,570 mi2 area, and the production of elevation derivatives.
- Enter into a <u>Joint Funding Agreement (JFA)</u> with the USGS for federal subsidies to cover vendor selection, contract administration, project management, and data QA/QC.

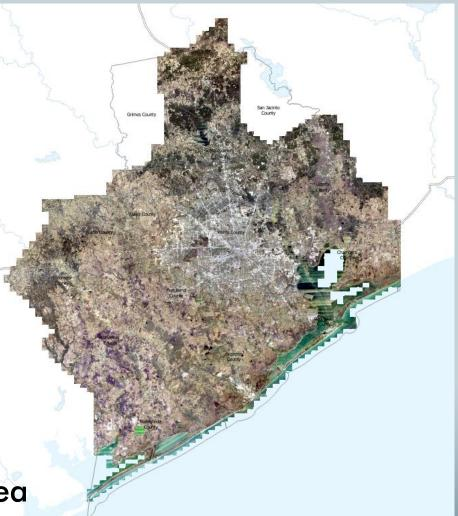


Regional Aerial Imagery Cost-Share Program – Upcoming 2024

- Region wide Biannual Imagery collection
- Intended uses of the imagery include:
 - Cartographic representation
 - Land use / land cover classification
 - Change detection analyses
 - Planimetrics (feature extraction) for
 - Structures (buildings, porches, fences, etc.)
 - Transportation features (roadways, sidewalks, paths, parking lots, signage, railroads, etc.)
 - Water bodies and associated features (bridges, culverts, dams, etc.)
 - Utilities (power poles, light poles, etc.)
 - Vegetated areas (forested, grasslands, crops, etc.)
 - Other (pools, pads, etc.)

Last Imagery Collection 2022

6 in – RGB and Color Infrared for 13 County area





Regional Aerial Imagery Cost-Share Program – Upcoming 2024

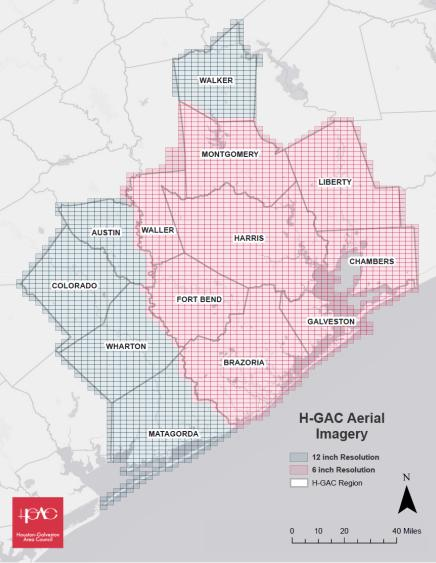
• Option 1:

- Cost-Share Procurement
- On-prem RGB & CIR
- 6 & 12"
- Total cost: ~\$630k
- Cost per tile (4 mi²)

2024 6 Inch CIR & RGB Tiles	2024 6 Inch CIR & RGB Cost
1-15	\$5,000
16-30	\$9,000
31-60	\$15,000
61-250	\$18,000
251-600	\$22,000
601-2,234	\$37,000
2,235-3,473	\$49,000





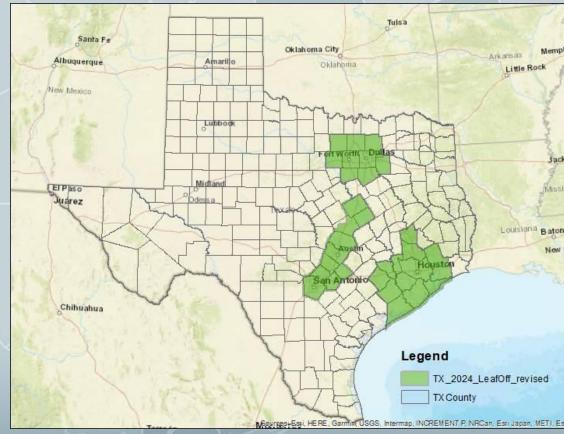


Regional Aerial Imagery Cost-Share Program – Upcoming 2024

Option 2:

- TxGIO Streaming Service
- Subscription-based
- Gov't. only
- \$ 2,000 / County / year
- \$ 200 \$1,000 / City / year

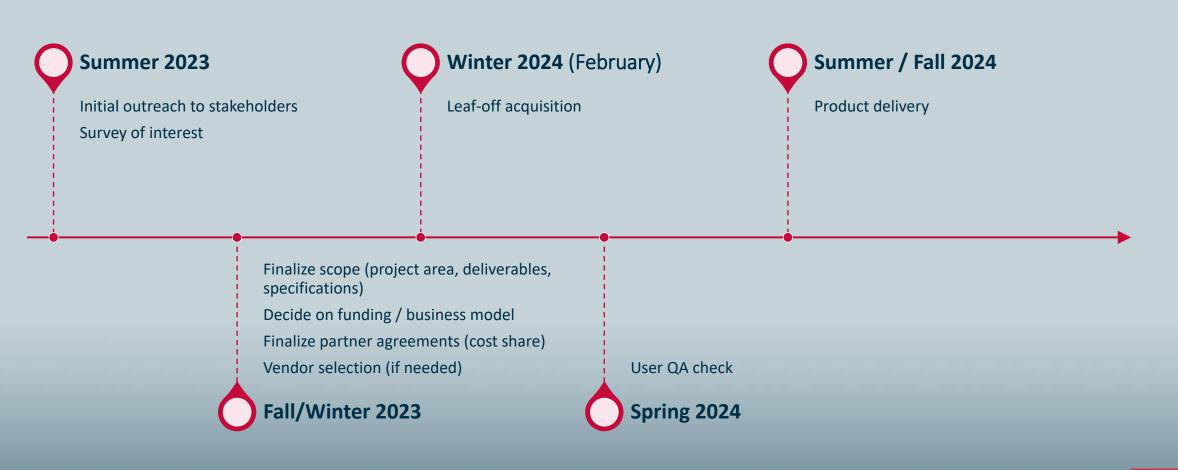




2024/25 planned coverage



Tentative Timeline





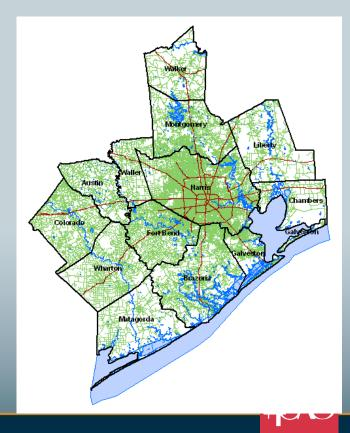
Data Axel - Business and Residential GIS Data Cost-Share Program - 2024

- Ongoing from 2010 to 2023 (current)
- Next-round March 2024



Southeast Texas Addressing and Referencing Map (STAR*Map)

- Digital Address point, Streat Centerline, Zip code database
 - Annual Subscription (\$8,900)
 - One time purchase (\$700)
 - Since 1990's (30 years)
 - Despite inflation, increase staff salaries, equipment cost, fewer subscribers
 - Expect to Increase of cost
 - $_{\circ}~$ 3.3% annual inflation
 - Number of participants





Contact

Jochen Floesser

- Director Data Analytics & Research
- 346-272-9743 (m)
- jochen.floesser@h-gac.com

Thushara Ranatunga

- GIS Program Lead
- 832-681-2551
- <u>thushara.ranatunga@h-gac.com</u>



Houston-Galvesto Area Council