WHAT IS A TMDL? Total Maximum Daily Load

Ron Stein
Project Manager
512-239-4507
rstein@tceq.state.tx.us



Total Maximum Daily Load (TMDL)

REQUIRED BY CLEAN WATER ACT

A TMDL equation specifies the maximum amount (load) of a pollutant that a water body can receive while still meeting water quality standards. The TMDL document allocates pollutant loadings among sources.

Example – A mug can only hold a specific amount of coffee before reaching its capacity.



TMDL Process Milestones

1st Milestone – Process and important terms to be discussed in this presentation.

Place Water Body on 303(d) List

2nd Milestone – Determine limits to pollutant loads

TMDL Document

3rd Milestone – Develop plan to improve water quality

Implementation
Plan
Document

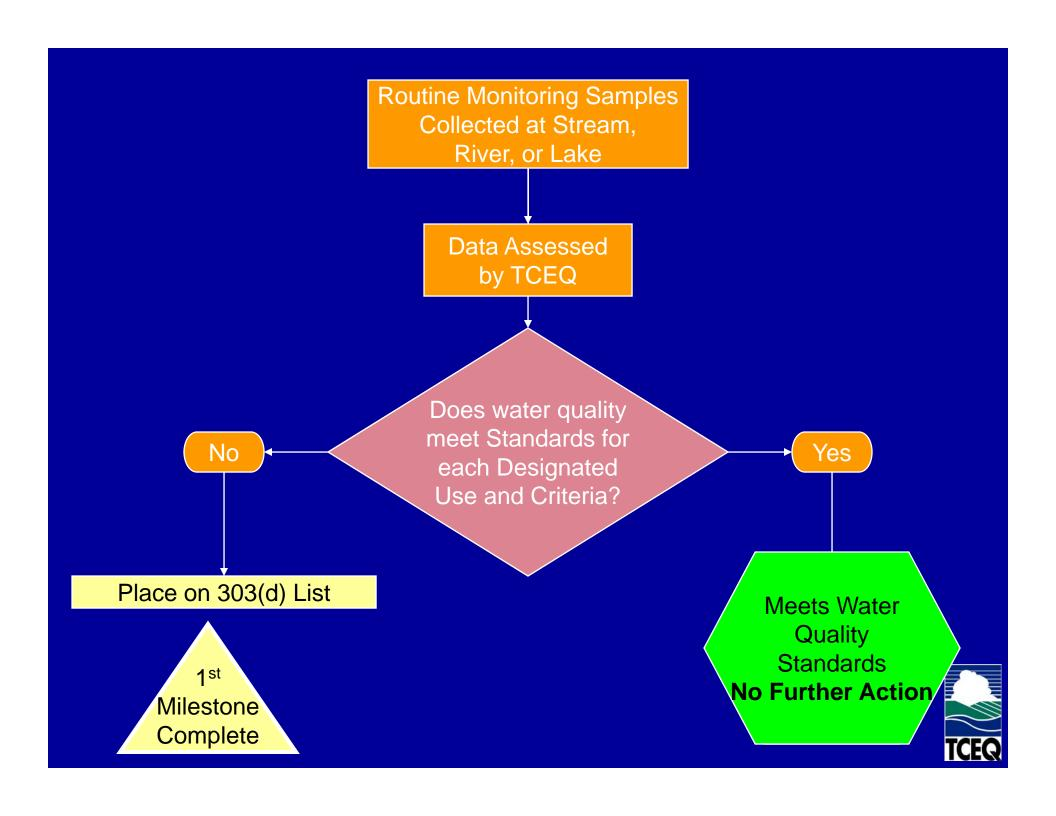
Final Goal – Meet Water Quality Standards



303(d) List

- 1. "List of Impaired Water Bodies"
- 2. List of water bodies not meeting Water Quality Standards, required by the Clean Water Act and approved by the EPA.
- 3. TCEQ assesses water quality biennially.
- 4. If sufficient data is available and levels exceed water quality standards, the water body is listed as impaired on the 303(d) list.





Water Quality Standards

 Water Quality Standards - define the water quality goals of a water body, or portion thereof, by <u>designating the use</u> or uses to be made of the water and by <u>setting criteria</u> necessary to protect the uses. *From 40 CFR Section* 130.3

Components

- Designated Uses
 - Contact Recreation, Water Supply, Aquatic Life Use, Non-contact Recreation
- Criteria limit numeric pollutant concentrations
 - Geometric Mean, Single Sample Maximum, 24-hour measurments
- Pollutant Parameters
 - Bacteria, PCBs, Nutrients, Metals, etc.



Designated Use

 Contact Recreation - Recreational activities involving a significant risk of ingestion of water, including wading by children, swimming, water skiing, diving, and surfing. From 30 TAC §307.3(a)(12)

 Contact recreation criteria apply to all bodies of freshwater except where specifically designated otherwise in §307.10 of TAC.

Changing the Designated Use

- Designated Use can only be changed if a Use Attainability Analysis confirms that an alternative use is applicable.
 Designated Use changes must be approved by EPA.
- Secondary form of Contact Recreation is not assigned to any water body in the current WQS's.
- For more information on the history of Designated Uses -See Standards Table.



Criteria for Contact Recreation

- Texas Criteria for Bacteria (E. coli)
 - Geometric Mean (126 cfu/100mL)
 - Single Sample Max (less than 25% of sample exceed 394 cfu/100mL)
- States must adopt those water quality criteria that protect the designated use. Such criteria must be based on sound scientific rationale and must contain sufficient parameters or constituents to protect the designated use. From 40 CFR Section 131.11



What if Water Quality Standards Change?

- Approved TMDLs will be revised to reflect any future changes in Water Quality Standards.
 - This includes changes in designated use and criteria.
 - However, TMDLs will not be delayed in anticipation of a change in Water Quality Standards.



Where Are We Now?

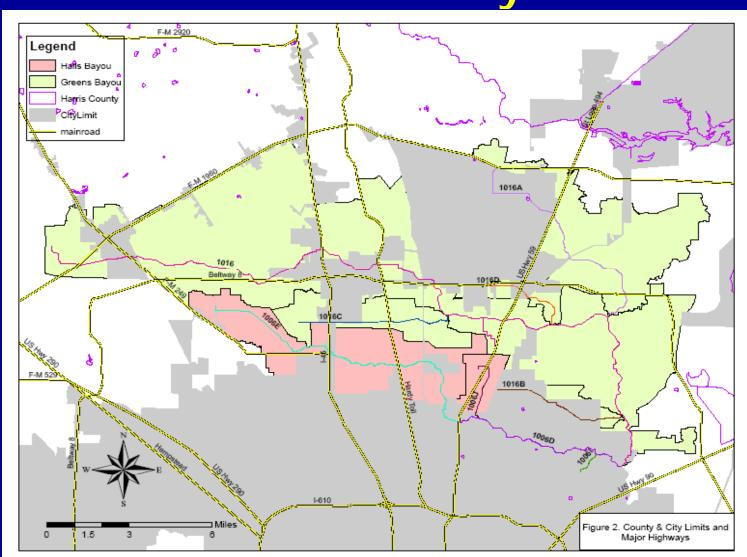
 Water bodies in this watershed are on Impaired Water Body List - 303(d)

Review of data and preliminary sampling have been conducted

3. TMDL limits are being determined

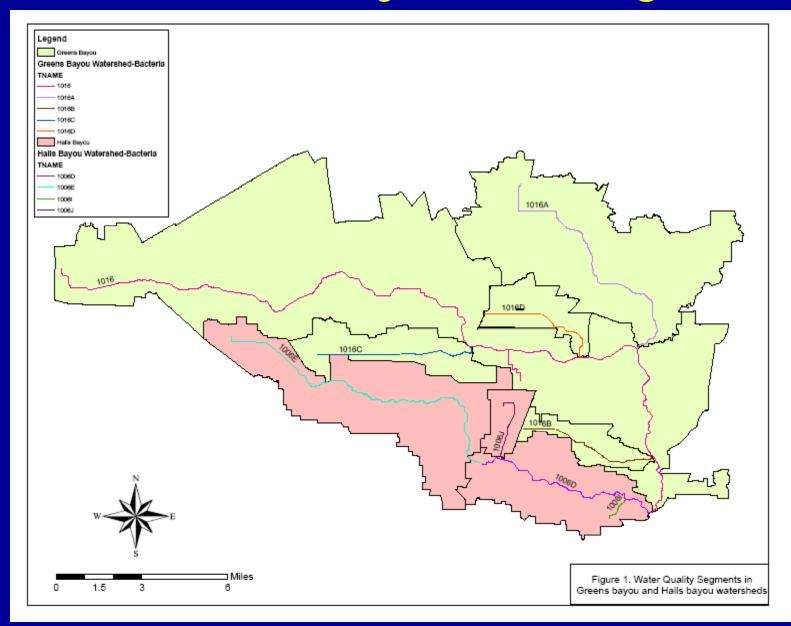


Background and Indicator Bacteria Data Greens/Halls Bayous





Greens/Halls Bayou WQ Segments





Greens/Halls Bayou WQ Segments

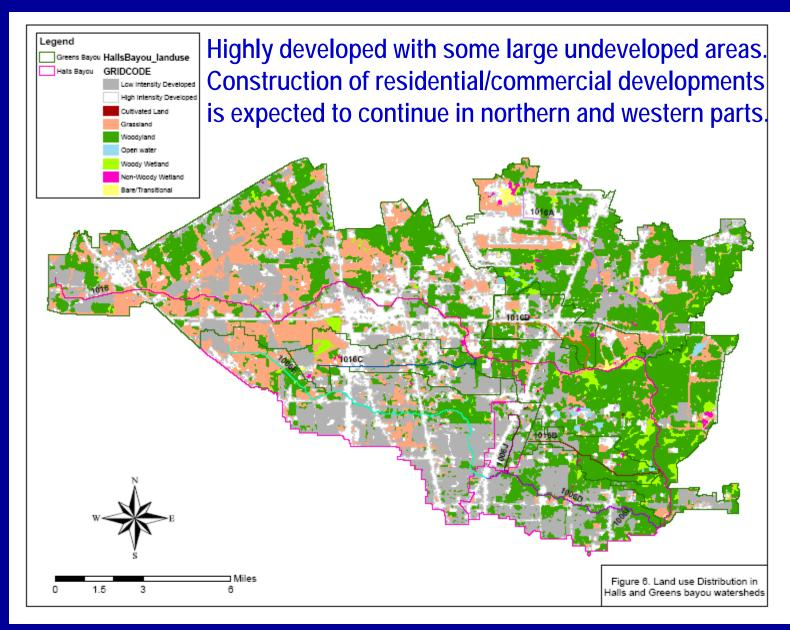
1016	Greens Bayou Above Tidal
1016A	Garners Bayou
1016B	Unnamed Tributary of Greens Bayou
1016 <i>C</i>	Unnamed Tributary of Greens Bayou
1016D	Unnamed Tributary of Greens Bayou
1006D	Halls Bayou
1006E	Halls Bayou Above US 59
1006I	Unnamed Tributary of Halls Bayou
1006J	Unnamed Tributary of Halls Bayou
	TCEC

Greens/Halls Bayou Watersheds

- Located in north Harris County and encompasses portions of the cities of Houston and Humble.
- The upper reach flows in an eastward direction and the lower reach flows southward into the Houston Ship Channel.
- Covers about 212 square miles and includes four primary streams: Greens Bayou, Halls Bayou, Garners Bayou and Reinhardt Bayou.
- The estimated population is nearly 398,000.

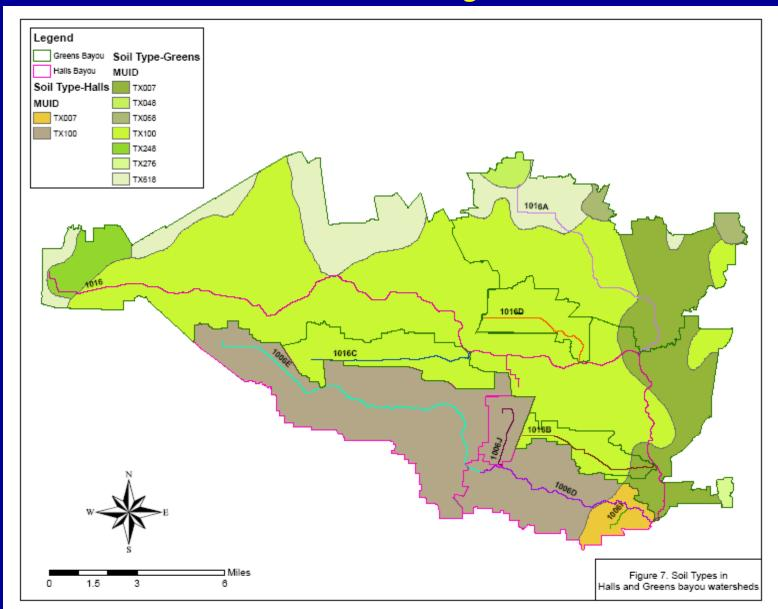


Greens/Halls Bayous Landuse/Landcover



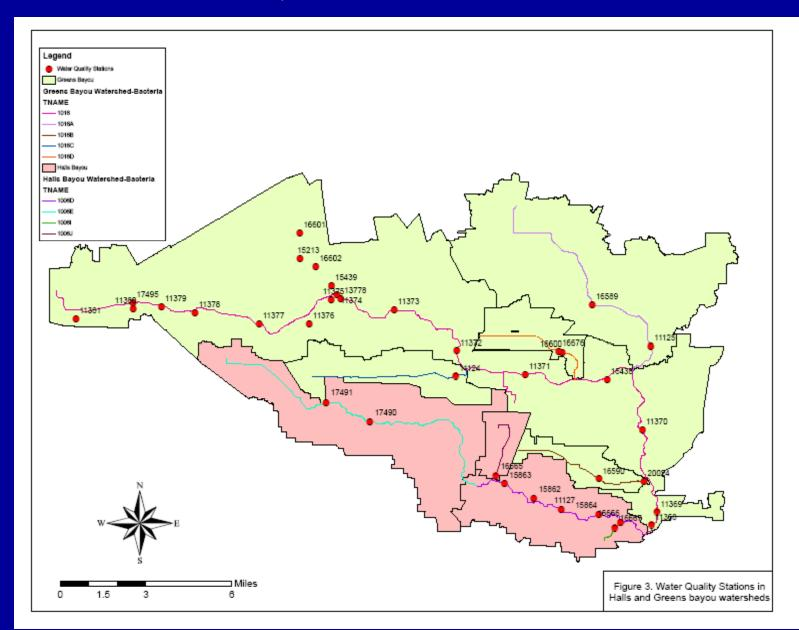


Greens/Halls Bayous Soils



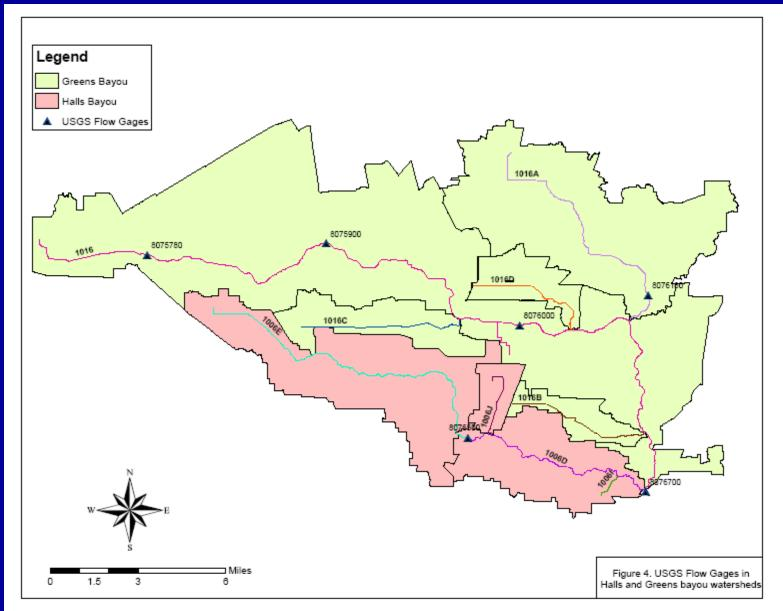


Greens/Halls WQ Stations



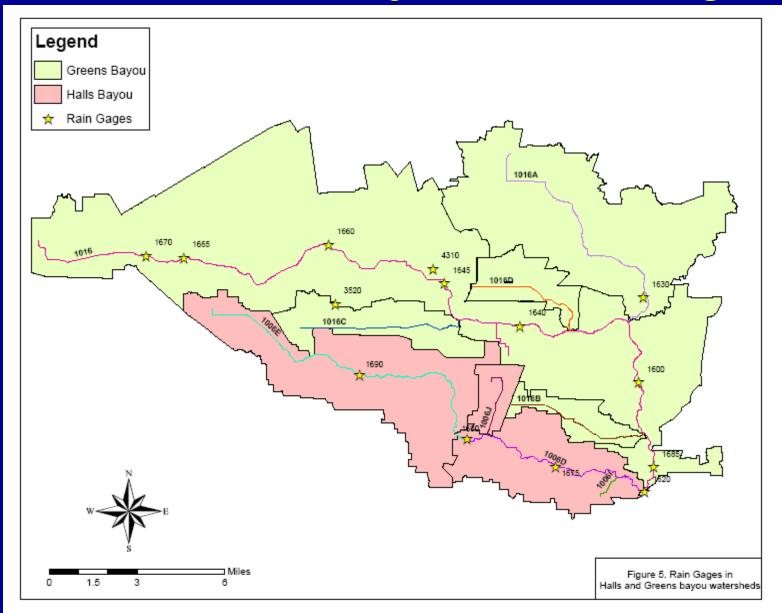


Greens/Halls Bayous USGS Flow Gages



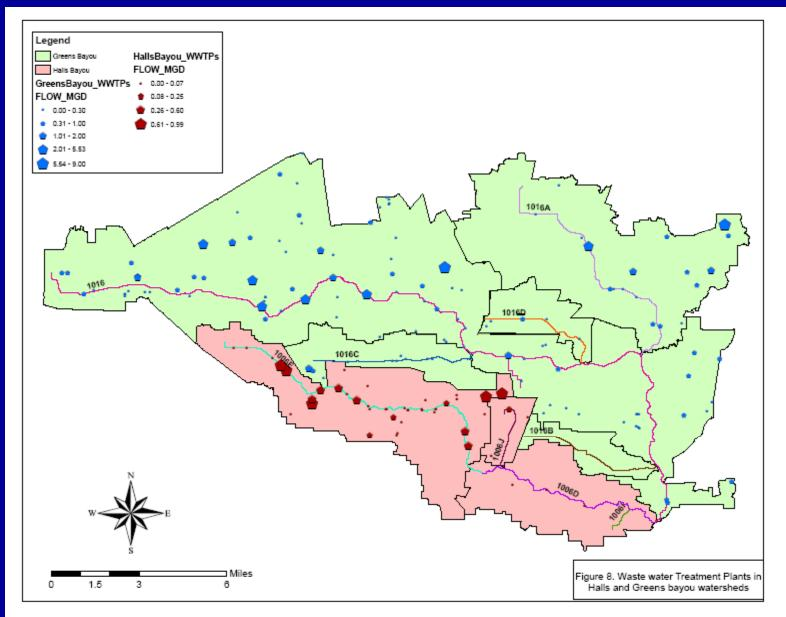


Greens/Halls Bayous Rain Gages



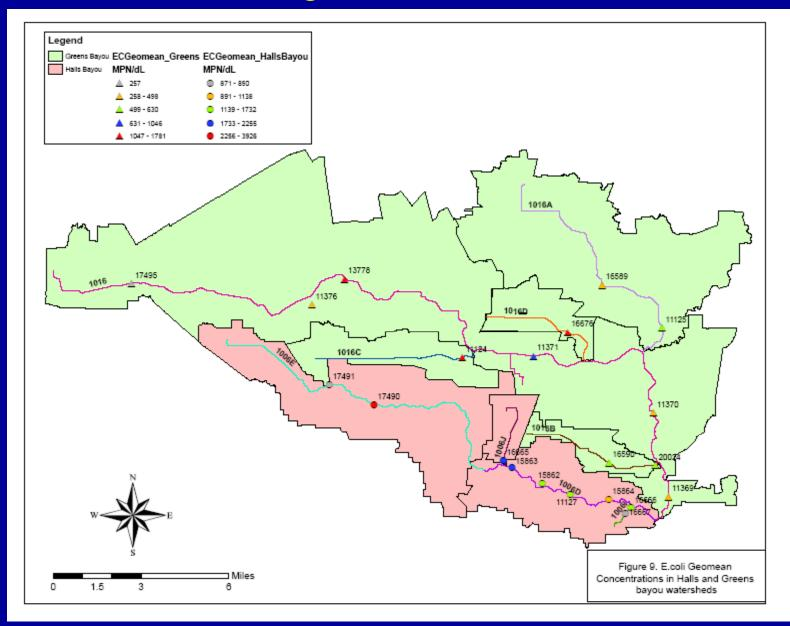


Greens/Halls Bayous Permitted Dischargers



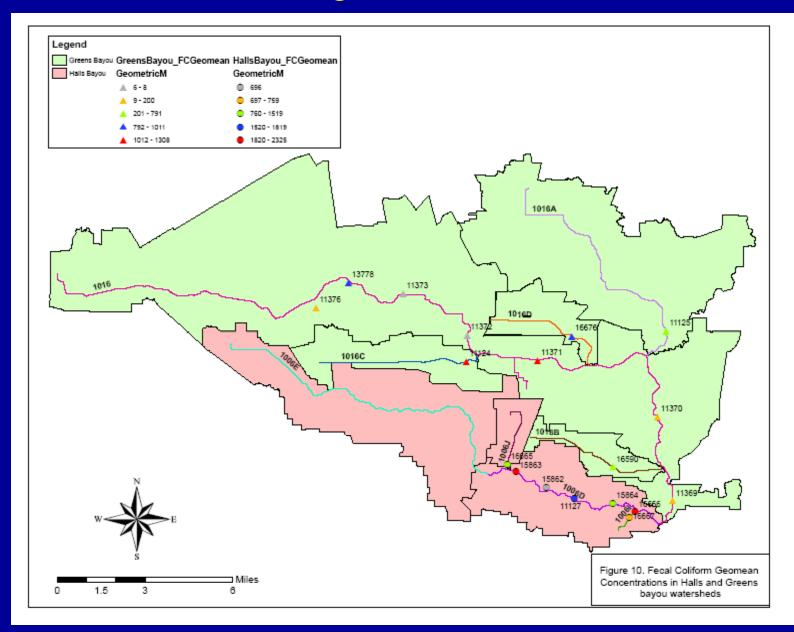


Greens/Halls Bayous E. Coli Geo. Means





Greens/Halls Bayous Fecal Geomeans





% Exceedances in Greens Bayou

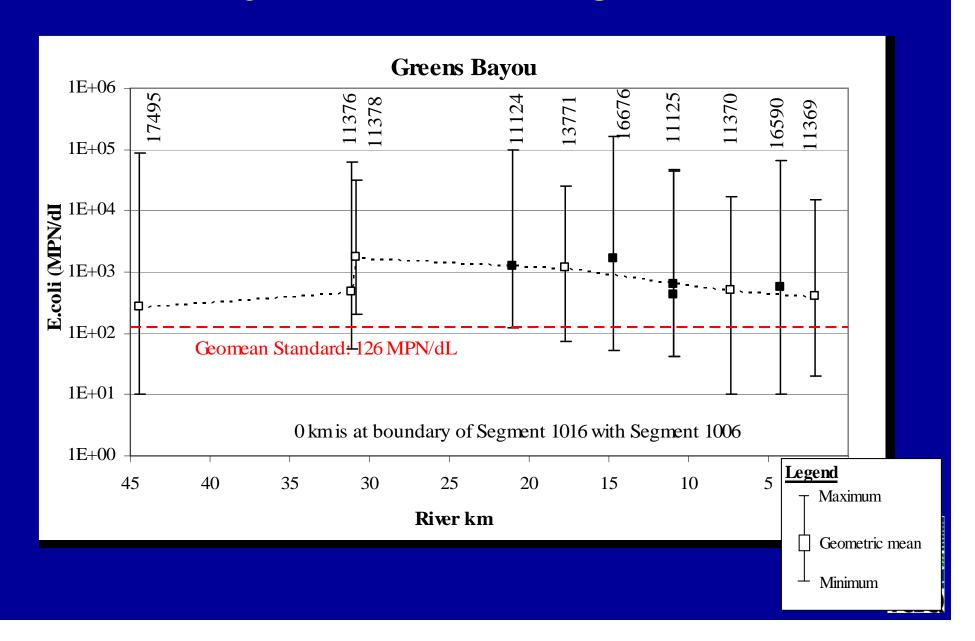
Watershed	Segment	StationID	Indicator Bacteria	Single Sample	Geometric	Number of	Number of Samples	% of
- Water Siled	ocyment	Stationid		CITICITA (IVIPIV 1001111)	Mean	Samples	Exceeding Criteria	Samples
GREENS BAYOU	1016	11369	EC	394	395	61	27	44%
			FC	400	200	49	15	31%
	1016	11370	EC	394	498	39	20	51%
			FC	400	102	39	8	21%
	1016	11371	<u>EC</u>	394	1046	39	31	77%
			FC	400		142	99	70%
	1016	11372	FC	400	6	8	0	0%
	1016	11373	FC	400	8	8	1	13%
	1016	11376	EC	394	479	37	20	54%
			FC	400	108	15	6	40%
		13778	EC	394	1564	61	52	85%
			FC	400	884	45	30	67%
	1016	17495	EC	394	257	37	11	30%
	1016C	11124	EC	394	1387	57	52	91%
			FC	400	1296	65	54	83%
	1016D	16676	EC	394	1781	57	46	81%
			FC	400	1011	67	40	60%
	1016A	11125	EC	394	630	38	20	53%
			FC	400	615	69	35	51%
	1016B	16590	EC	394	593	39	24	62%
			FC	400	791	39	19	49%
	1016A	16589	EC	394	417	39	18	46%
	1016B	20024 (TBD-	EC	394	568	18	9	50%

% Exceedances in Halls Bayou

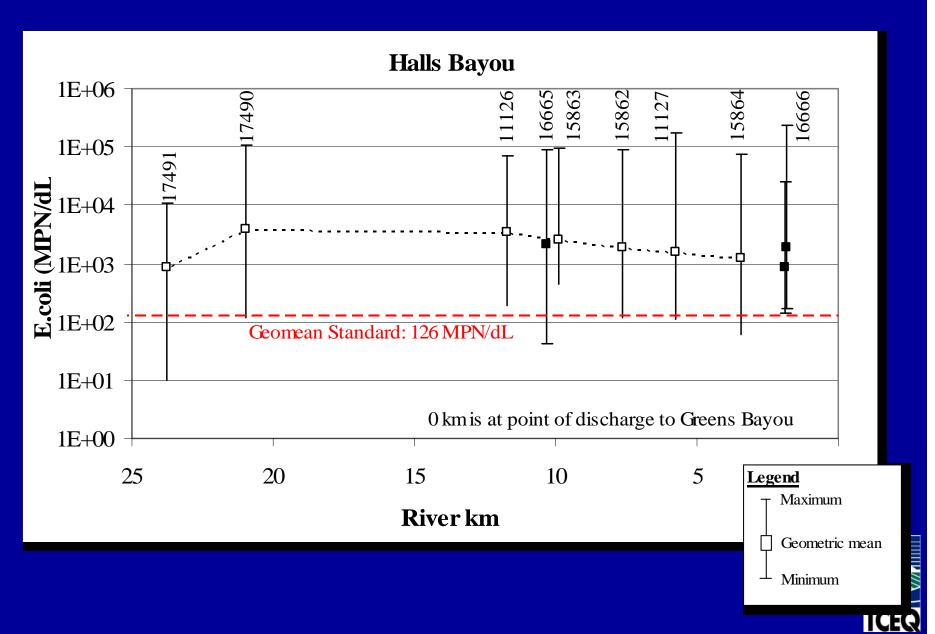
				Single Sample	Geometric Mean	Number of	Number of	% of Samples
Watershed	Segment	StationID	Indicator Bacteria	Criteria	Concentration	Samples	Samples	Exceeding
				(MPN/100ml)	(MPN/100ml)		Exceeding Criteria	
HALLS BAYOU	1006E	17491	EC	394	890	40	29	73%
	1006E	17490	EC	394	3926	37	34	92%
	1006D	11127	EC	394	1699	41	34	83%
			FC	400	1819	49	37	76%
	1006D	15862	EC	394	1732	41	32	78%
			FC	400	696	30	18	60%
	1006D	15863	EC	394	2255	42	38	90%
			FC	400	2275	40	36	90%
	1006D	15864	EC	394	1138	61	46	75%
			FC	400	1396	30	25	83%
	1006J	16665	EC	394	2067	57	50	88%
			FC	400	1519	69	58	84%
	10061	16666	EC	394	1505	59	51	86%
			FC	400	2325	70	55	79%
	10061	16667	EC	394	871	41	29	71%
			FC	400	759	69	47	68%
	1006E	11126	EC	394	3188	42	39	93%
	1006D	20023	EC	394	923	17	10	59%



Greens Bayous E. Coli Longitudinal Profile

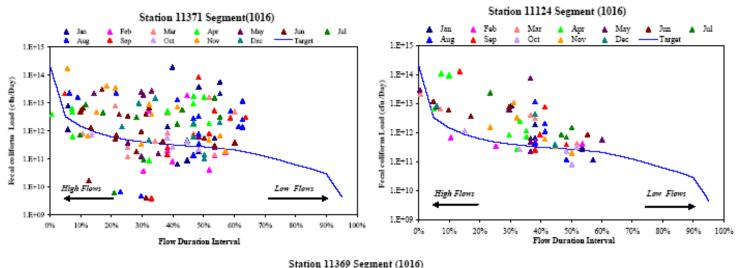


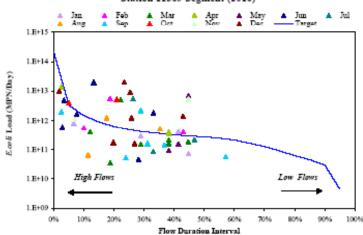
Halls Bayou E. Coli Longitudinal Profile



Historical LDC for Greens Bayou

Indicator Bacteria in the Houston Metro TMDL Project



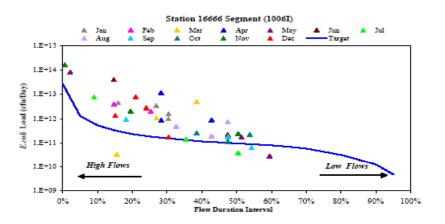


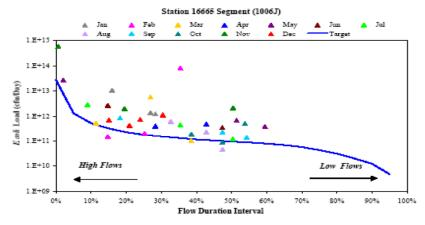
Load Duration Curves for Historical Data for Greens Bayou watershed



Historical LDCs for Halls Bayou

Indicator Bacteria in the Houston Metro TMDL Project





Load Duration Curves for Historical Data for Halls Bayou watershed



For More Information

Project Website
 http://www.tceq.state.tx.us/implementation/water/tmdl/72-houstonbacteria.html

TCEQ TMDL Program
 http://www.tceq.state.tx.us/implementation/water/tmdl/index.html



Questions?

Ron Stein
Project Manager
512-239-4507
rstein@tceq.state.tx.us

