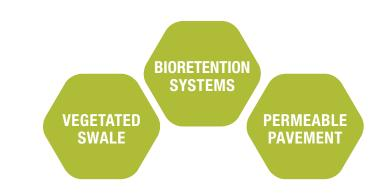


## GREEN



# MICRO LEVEL LID BMPs ROADWAY





**BAGBY STREET bioretention** 



**NORTH MAIN ST. vegetated swale** 



**WESTPARK TOLLWAY bioretention** 




FT. SMITH WOONERF permeable pavement

### **MICRO LEVEL LID BMPs**

## SCHOOLS





**CARNEGIE HIGH SCHOOL green roof** 





**LONE STAR COLLEGE CONROE** bioretention



**PECK ELEMENTARY bioretention** 



**ROSS ELEMENTARY rainwater harvesting** 

### **MICRO LEVEL LID BMPs**

### CIVIC & MUNICIPAL



**BAKER RIPLEY rainwater harvesting** 



**DICKINSON LIBRARY bioretention** 

BIORETENTION SYSTEMS

**RAINWATER** 

**HARVESTING** 

**VEGETATED SWALE** 

**GREEN** 

**ROOF** 



IAH CONTROL BLDG bioretention



FEDERAL RESERVE BANK green roof





### **MEADOR LIBRARY**

Architect: English & Associates Landscape Architect: Asakura Robinson















### **FIRE STATION 90**

Architect: English & Associates

Landscape Architect: Asakura Robinson

Engineer: Othon





# MICRO LEVEL LID BMPs RESIDENTIAL





**GREEN REVIVAL native plantings** 



**SAKOWITZ SRO rainwater harvesting** 

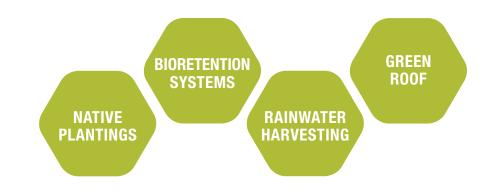


**INVERNESS RESIDENCE permeable paving** 



**WR SAGE green roof** 

# MICRO LEVEL LID BMPs COMMERCIAL









**CORE PARK WEST bioretention** 



SPRINGWOODS CROSSING bioretention



**TENARIS native plantings** 

### **MICRO LEVEL LID BMPs**

# PARKS + OPEN SPACE





**GENE GREEN PARK bioretention** 



**MANDELL PARK Bioswales** 



**MD ANDERSON PARK native plantings** 



**HOU. ARBORETUM Rainwater Harvesting** 

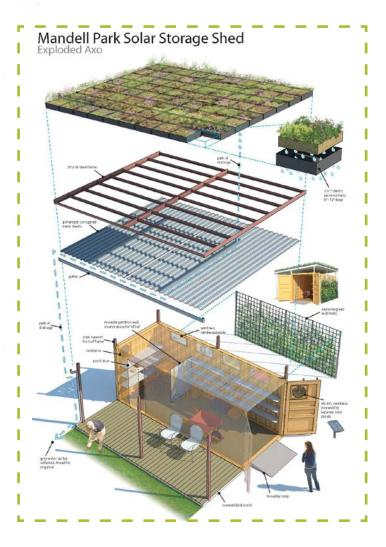



### **MANDELL PARK**

Landscape Architect: Asakura Robinson







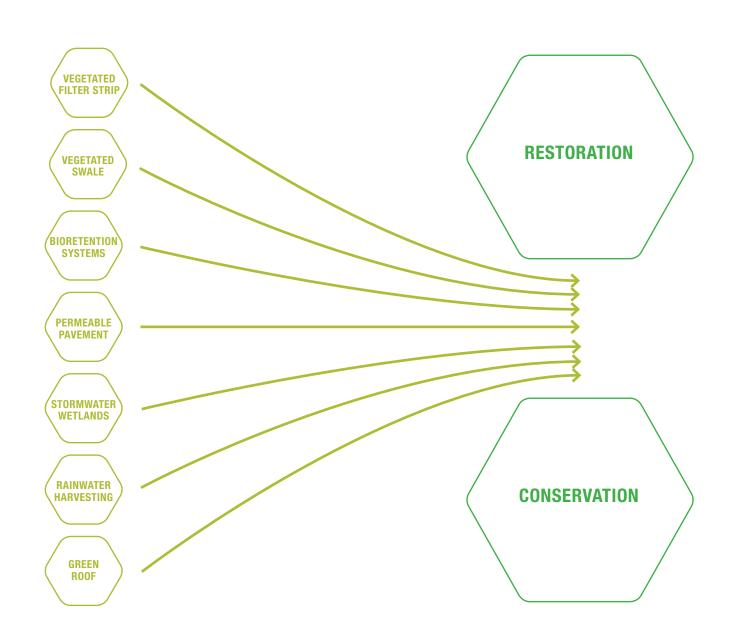




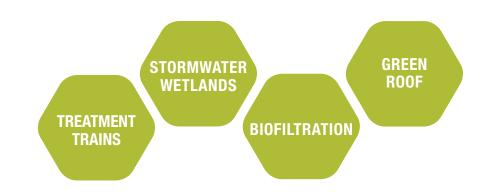


# MACRO LEVEL LID BMPs LARGE SITES

# + GONSERVATION & RESTORATION



# MACRO LEVEL LID BMPs LARGE SITES





**GANNOWAY PARK bioretention** 



**GENE GREEN PARK stormwater wetlands** 



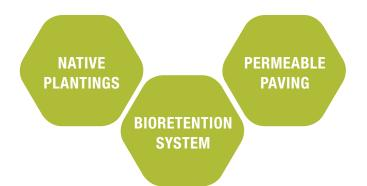
**WILLOW WATERHOLE** conservation and restoration




### **MD ANDERSON PARK**

Landscape Architect: Asakura Robinson

Planting Consultants: Jaime Gonzalez and Scott Barnes









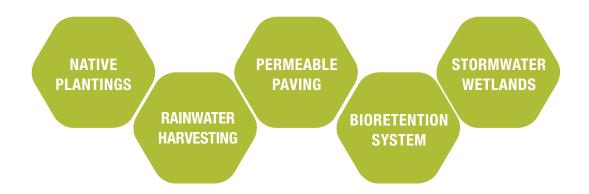


### **GANNOWAY LAKE PARK**

Landscape Architect: Asakura Robinson

Civil Engineer: Walter P. Moore

Environmental Consultant: Berg Oliver






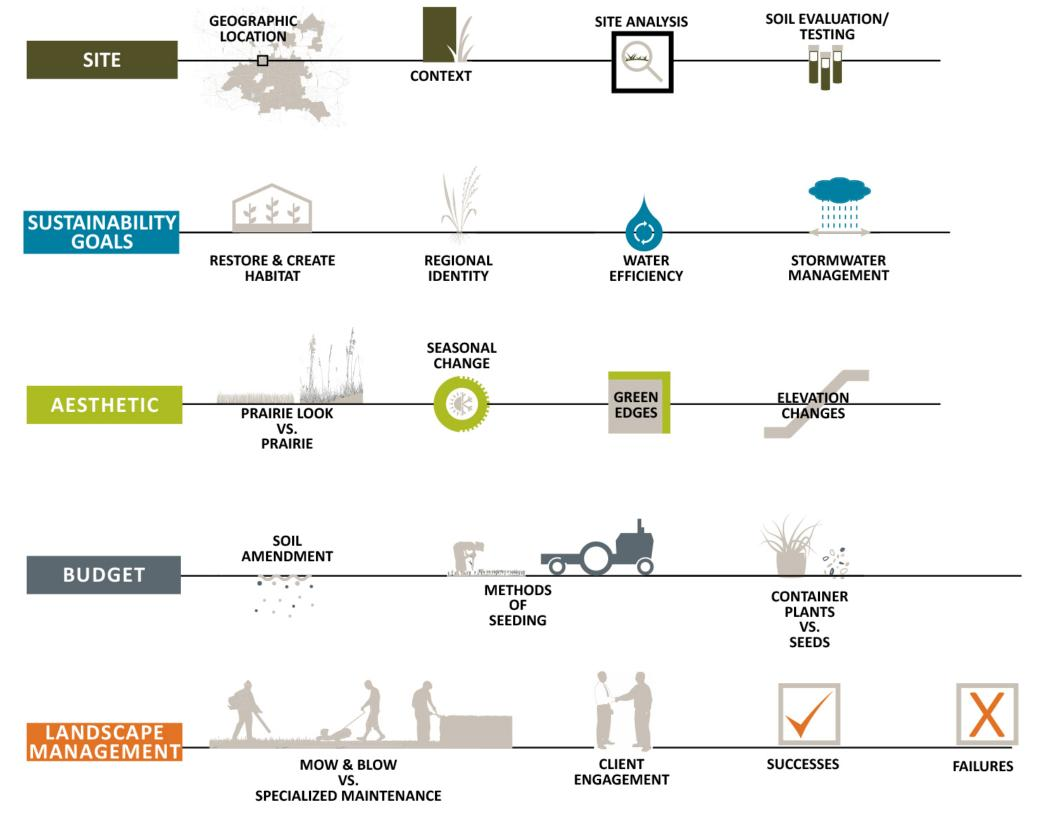










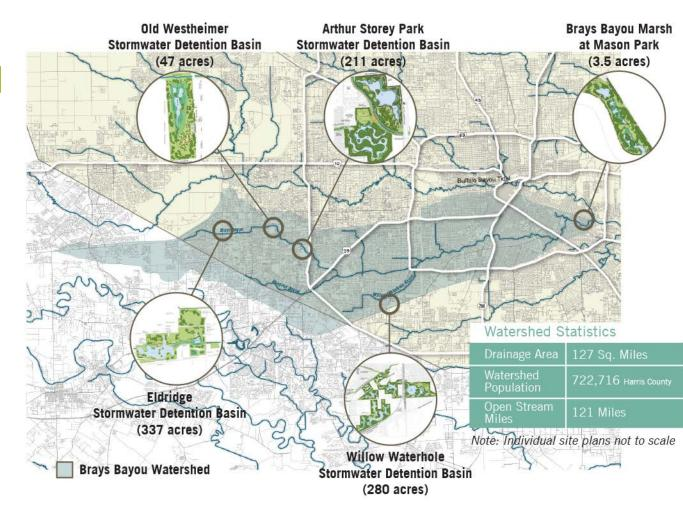


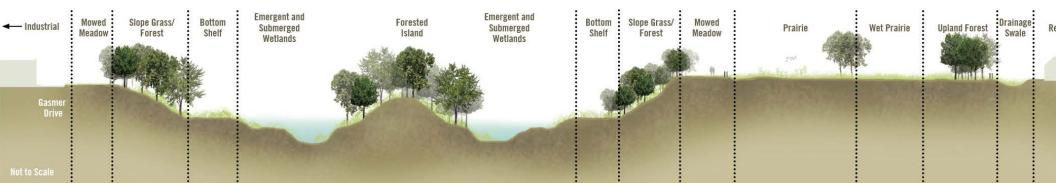


## WILLOW WATERHOLE PUBLIC ACCESS PLAN

Planner: Asakura Robinson







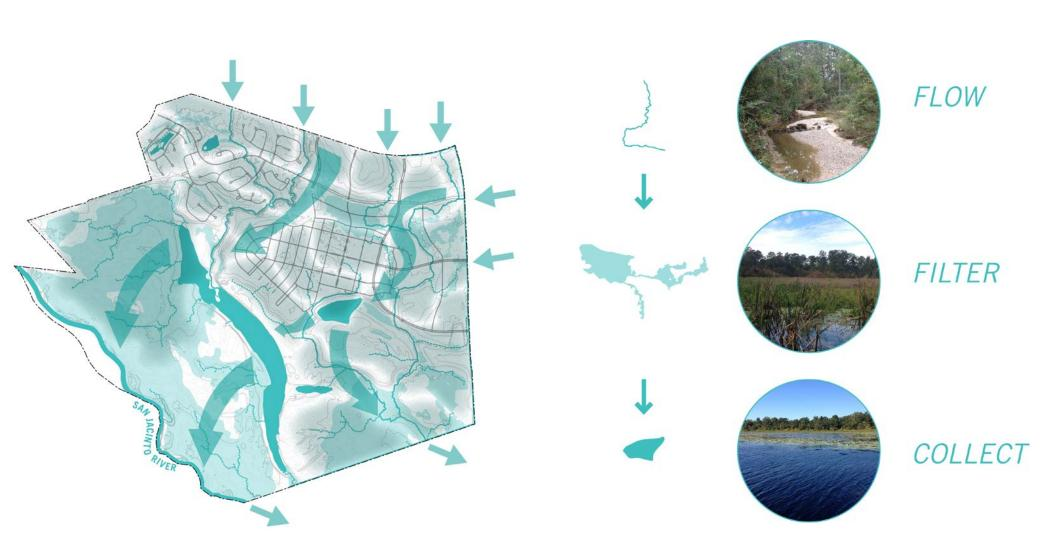




## GRAND CENTRAL PARK CONSERVATION VISION

Landscape Architect: Asakura Robinson





#### GRAND CENTRAL PARK OPEN SPACE CONCEPT PLAN



Cycle Track Food Forest

Seating Area

Viewpoint

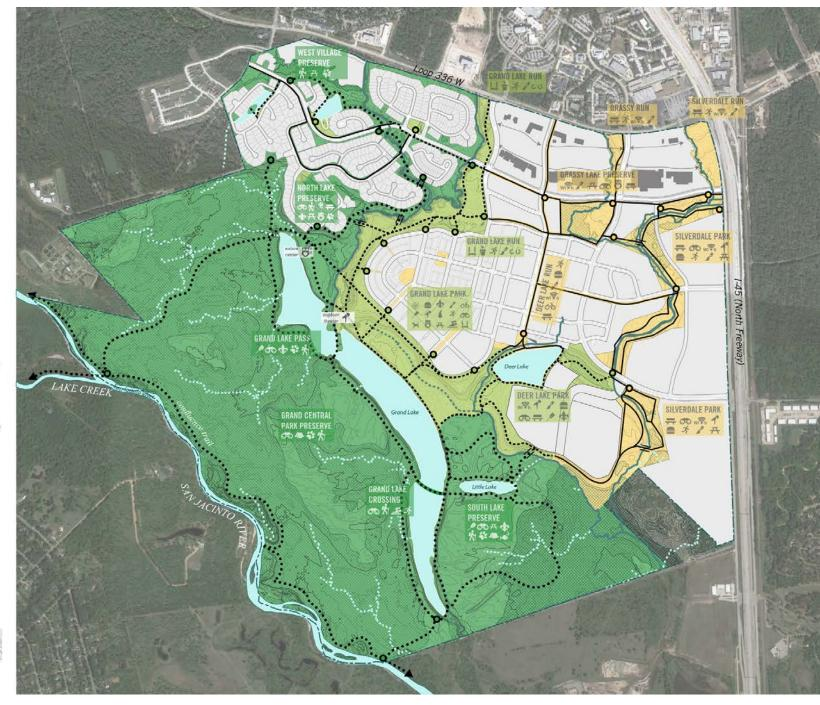
Hiking Trail

Arboretum Environmental Education

Wildlife Observation

> Single Family

Urban Big Box Residential Retail





#### CONSERVATION

Parks and open spaces which encompass the preserved or minimally altered existing natural environment of Grand Central Park

























Parks and open spaces which are woven into the built environment of Grand Central Park







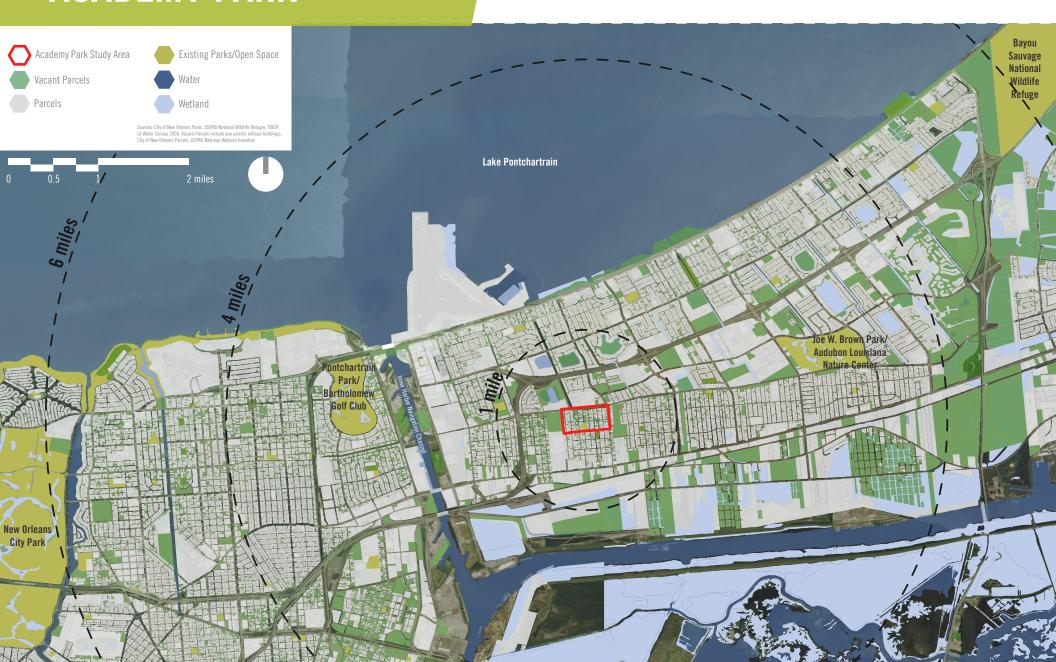




**MACRO LEVEL CONSERVATION & PRESERVATION** 

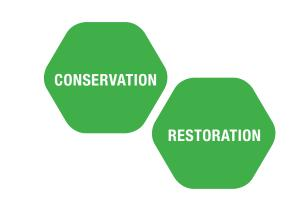
### CASE STUDY

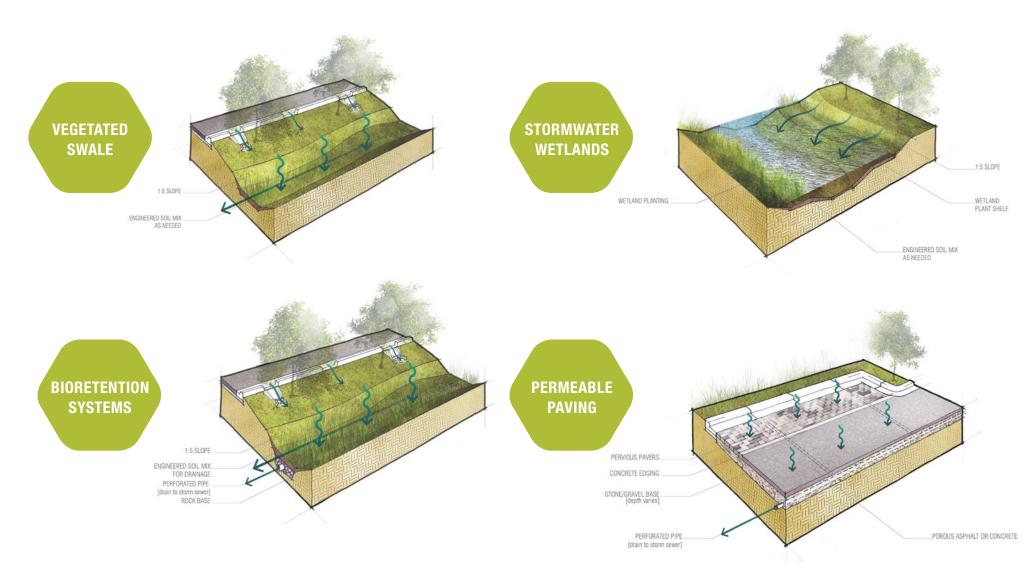
### **ACADEMY PARK**



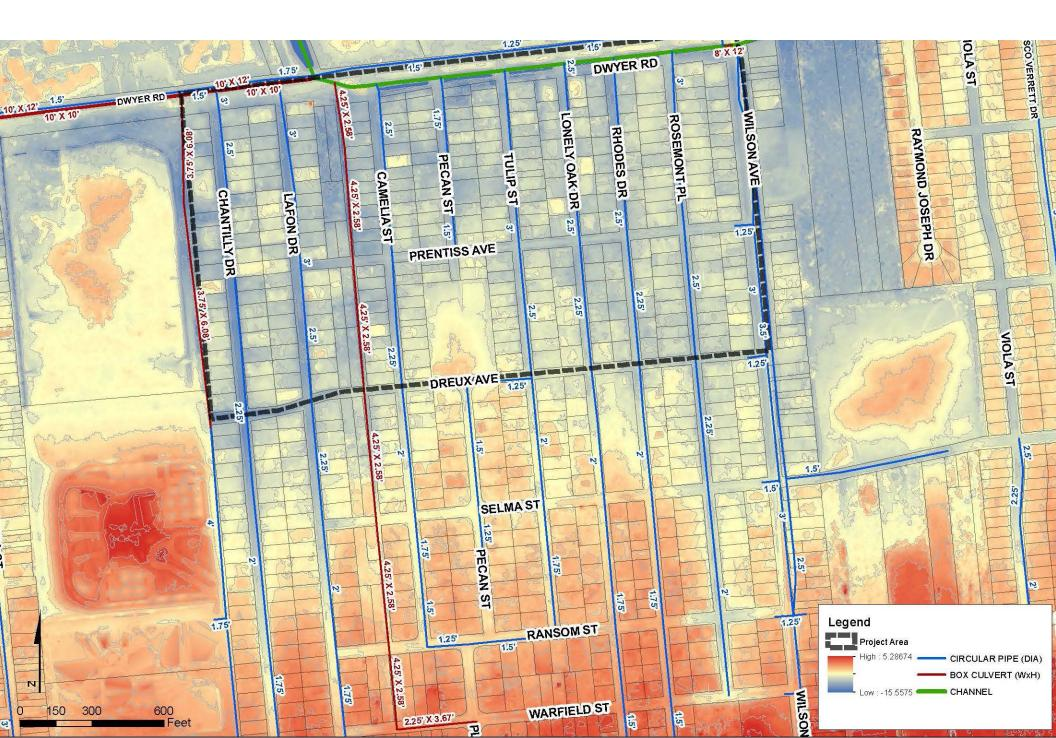
## ACADEMY PARK GREEN INFRASTRUCTURE PLAN

Planner: Asakura Robinson

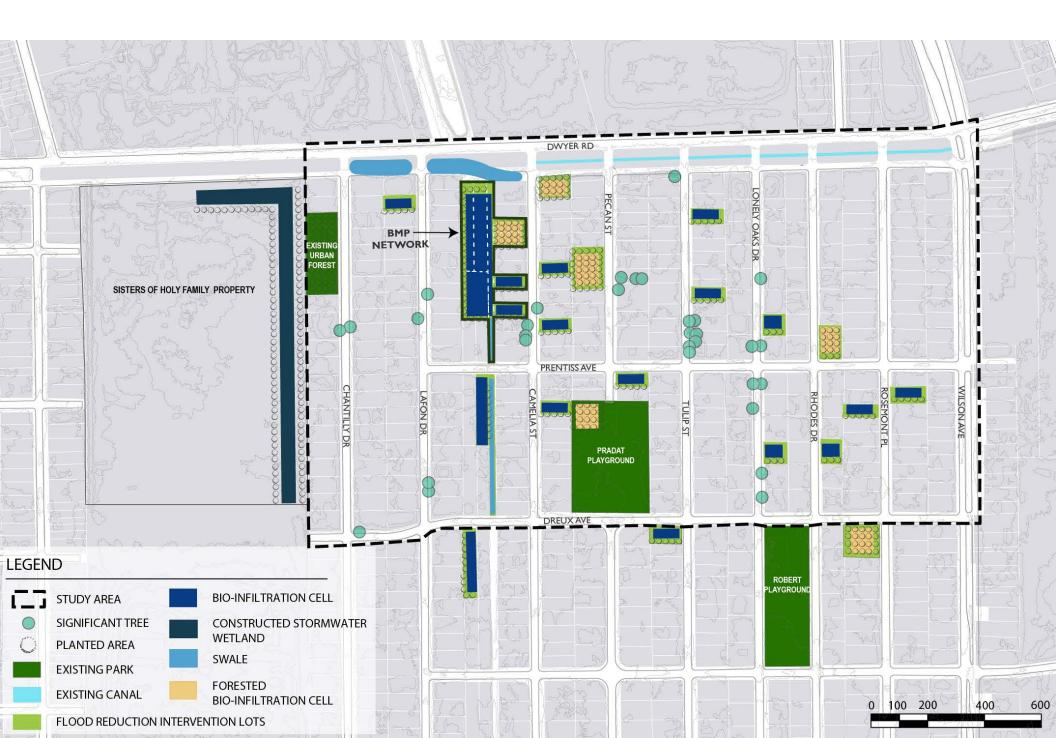




### EXISTING DRAINAGE PLAN



### CONCEPT PLAN





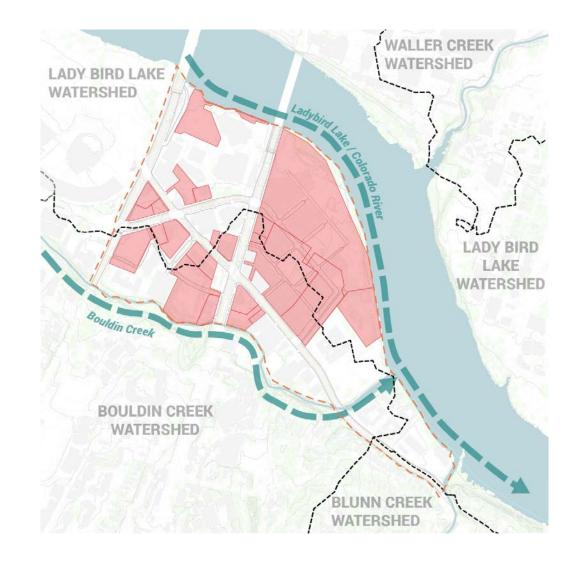
## SOUTH CENTRAL WATERFRONT

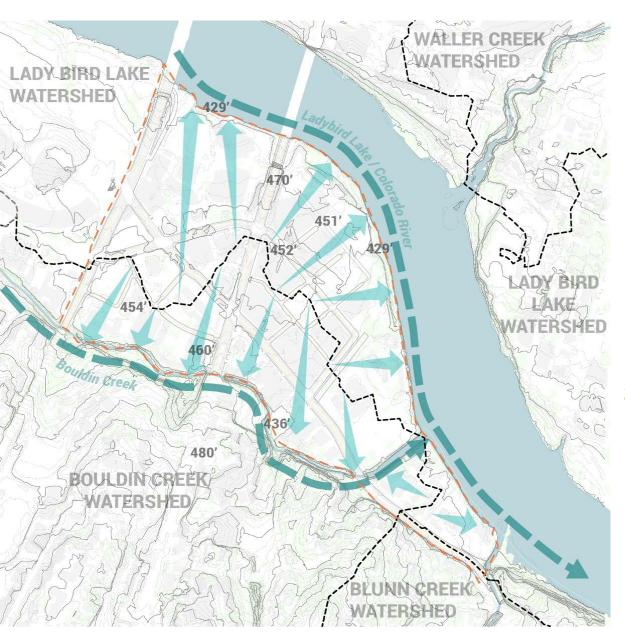
Planner: Asakura Robinson

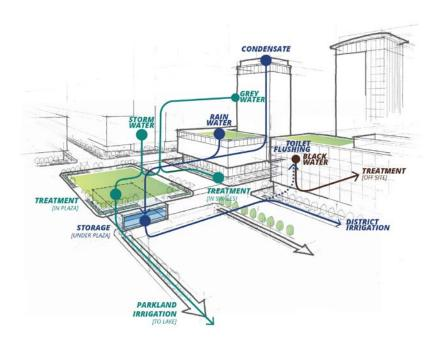


#### **SITE DESIGN FEATURES**

 Encourage low impact development as an integral part of new developments





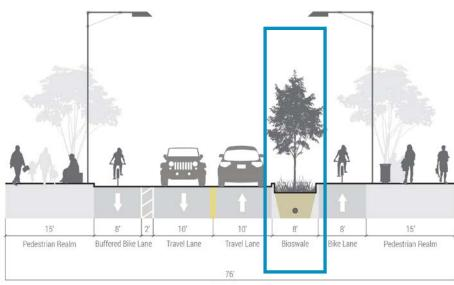


#### **SUSTAINABILITY CASE STUDY**

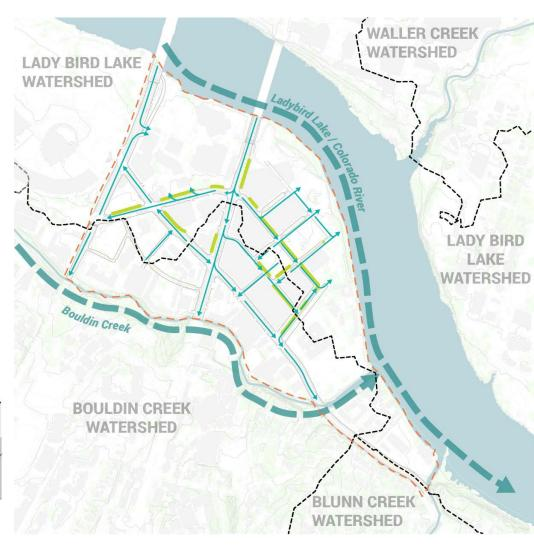
 Understanding how Water flows through the study area ensures that runoff is properly treated and mitigates flooding from heavy rainfall

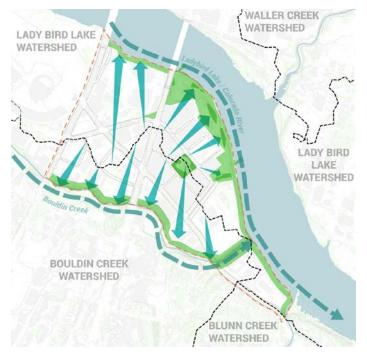
#### **GREEN STREETS FEATURES**

 Direct and manage stormwater in the public realm and streetscape through strategic grading and green infrastructure design



Right-of-way









#### LANDSCAPE MANAGEMENT MANAGEMENT COMPARISON 2 YEARS **5 YEARS** 10 YEARS THE NATIVE GRASSES REQUIRE MORE ATTENTION IN THE BEGINNING FOR SUCCESSFUL ESTABLISHMENT. NATIVE LANDSCAPE 10,000 S.F. NATIVE GRASSES MAINTENANCE COST AFTER 10 YEARS: APPROX. \$15,000 LABOR: APPROX. \$25/ HOUR TURFGRASS RECEIVES CONSTANT MANICURING, **PERPETUAL TURF** MANAGEMENT GRASS INPUTS OF FERTILIZERS, HERBICIDES, & WATER. 10,000 S.F.LAWN LABOR: APPROX. \$25/HOUR **DECREASED**

MAINTENANCE COST AFTER 10 YEARS: APPROX. \$4,000

**MANAGEMENT** 

### LANDSCAPE MANAGEMENT MANAGEMENT COMPARISON 2 YEARS **5 YEARS** 10 YEARS **INCREASED VALUE RETURN ON INVESTMENT AFTER 10 YEARS:** HIGH PERFORMANCE LANDSCAPE **CREATION OF HABITAT GENETIC BIODIVERSITY INCREASED AESTHETIC VALUE** NATIVE LANDSCAPE **NO CHANGE IN VALUE TURF GRASS** RETURN ON INVESTMENT AFTER 10 YEARS: LANDSCAPE REMAINS STATIC **NO HABITAT CREATION** NO CHANGE IN AESTHETIC VALUE

## 

**PAVING** 

