Antoine Corridor Livable Centers Study



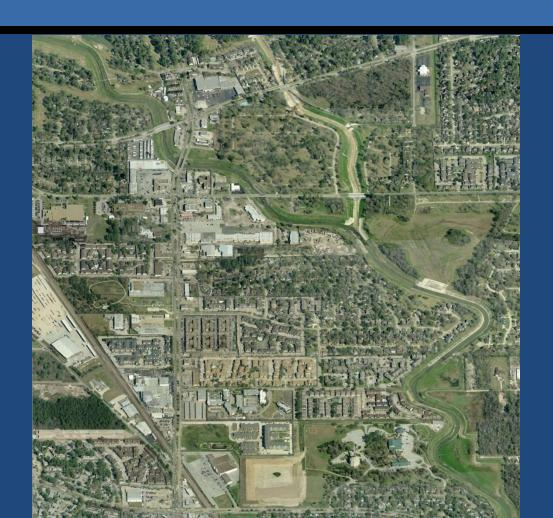
A Livable Center is a mixed-use place that:

- Provides multimodal transportation options
- Improves environmental quality
- Promotes economic development

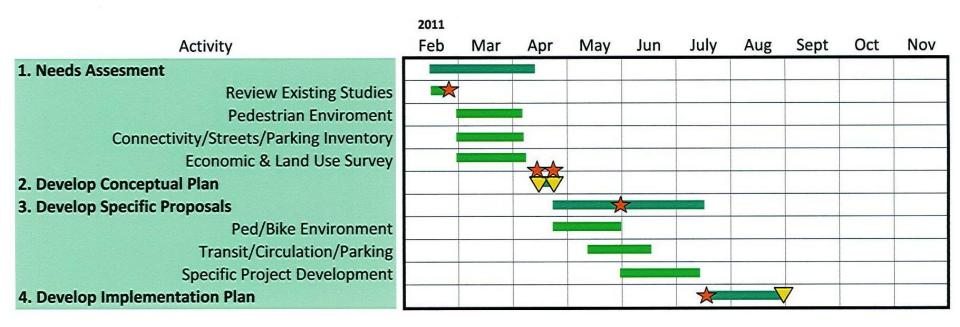


Livable Center Study Area:

- •Approximately one-mile section of the Antoine Drive corridor
- •From West Tidwell Rd on south to edge of Inwood Forrest at north
- •From White Oak Bayou & Vogel Creek on east to railroad on west



Near Northwest Management District Livable Center Study



▼ Public Charette/Workshop or Review

Advisory & Stakeholder meetings

Vision Statement


Transform Antoine into a destination intertwined with the waters of White Oak Bayou and Vogel Creek, linked to the heart of Houston by waterside trails, punctuated by unique parks, community gardens, and reborn as a walkable, bikable mixed-use corridor anchored by landmark buildings, lively public spaces and served by enhanced transit.














Public Space



Public Space









Transit Stops



Transit Stops










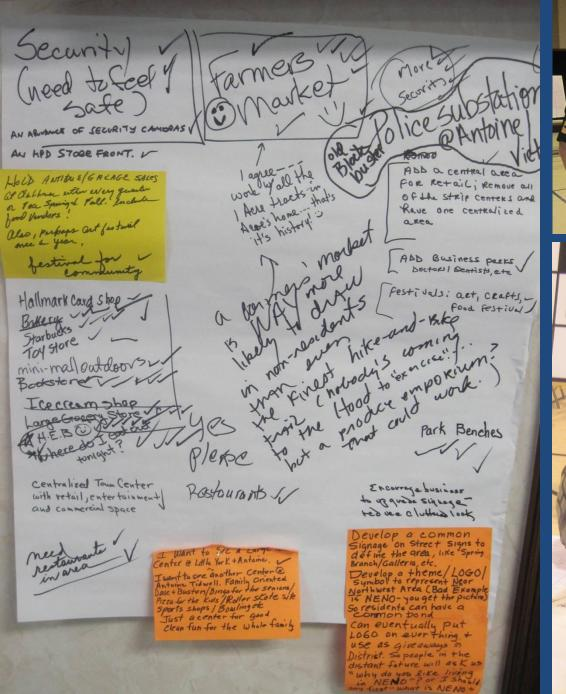






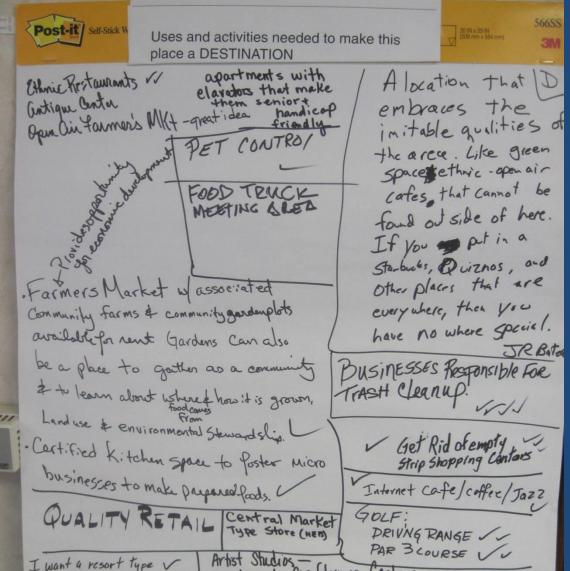












building in a mini town center a. Travel bookstore

b. Day Spa

c. Vermont (Type Store) Catalog d. Similar to the strang Lots of fun colors/wood.

Artist Studios Traffamen Conter in Museum District.

How days Housing for Artist to meluse waste spara of community Retail Space









Antoine Corridor Vision Survey



Creating a vision for the Antoine Corridor Study Area



Creating a vision for the Antoine Corridor Study Area



Creating a vision for the Antoine Corridor Study Area




Creating a vision for the Antoine Corridor Study Area



- Select the image you feel is most appropriate (pick only one)
- If no image is appropriate, select "None"
- Feel free to write comments

Antoine Corridor Vision Survey



































Public Space









Public Space









































Transit Stops









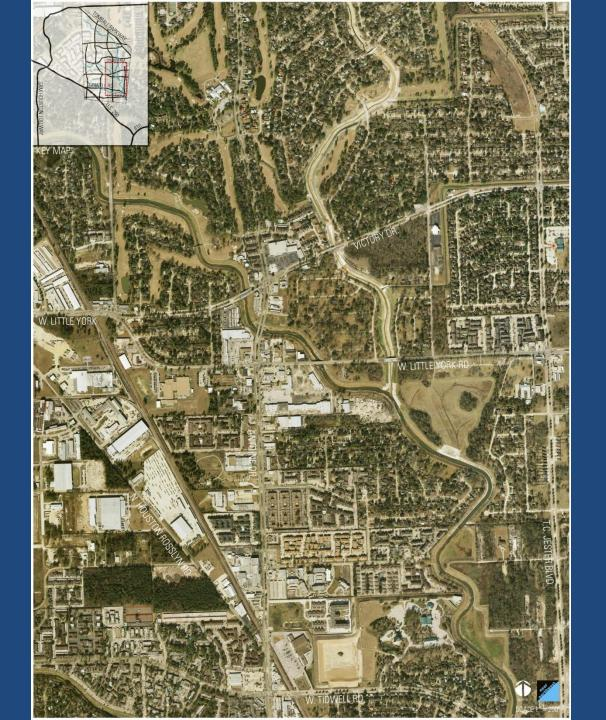
Transit Stops



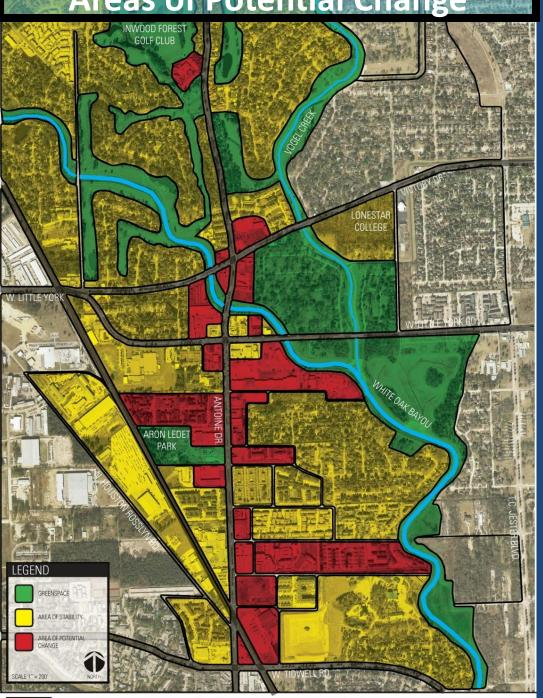




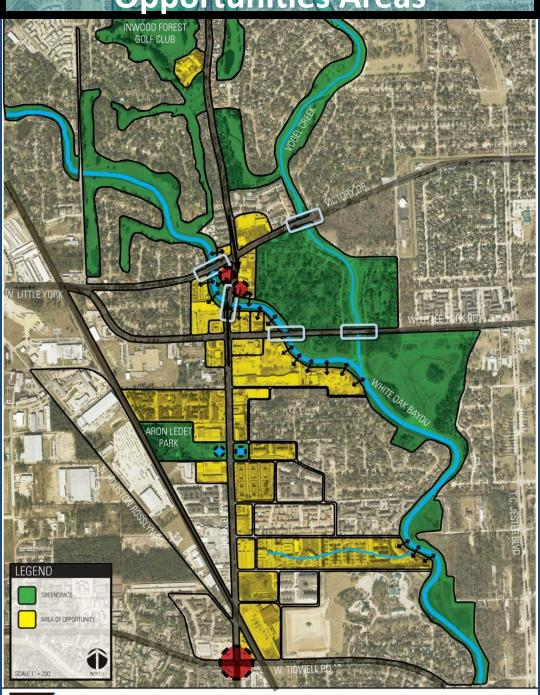




Areas of Potential Change



Opportunities Areas



Antoine Corridor Vision Survey

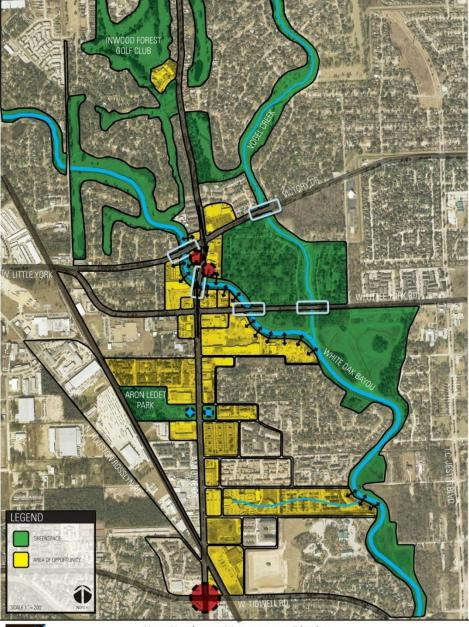


Antoine Corridor Vision Themes



Antoine Corridor Livable Centers Study





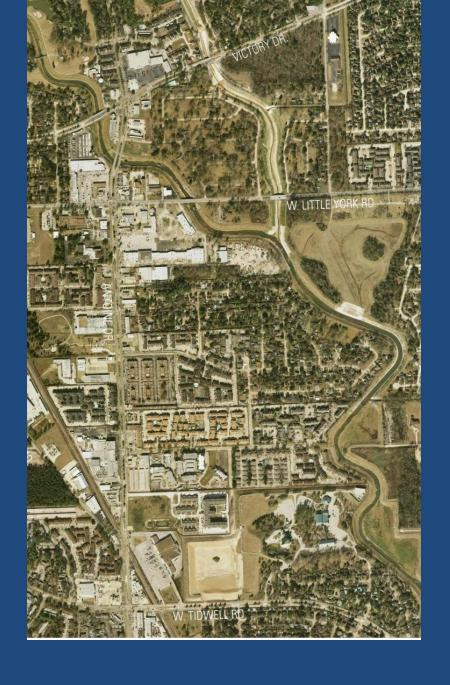


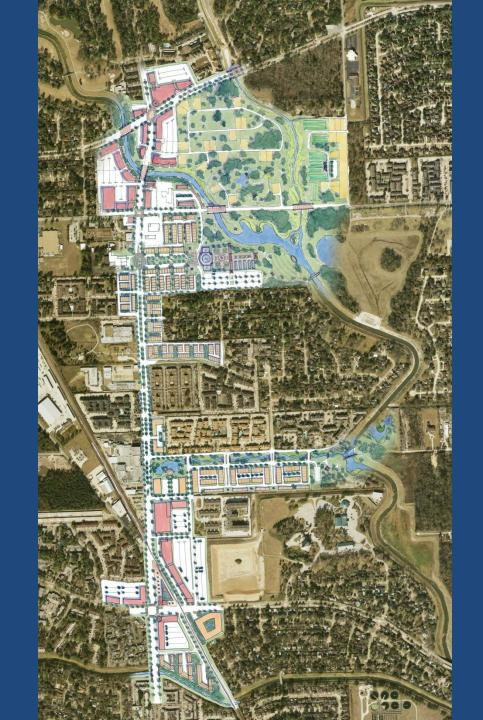
Near Northwest Management District
Livable Centers Study

Opportunities Map











Leverage this strategic location with upgraded transit connections

Challenge: A location with proximity to the airport, Galleria, downtown and other employment areas, but limited and lengthy connectivity.

Opportunity: Establish express service signature bus lines that allow residents to live, walk and ride transit to jobs while reducing traffic and increasing pedestrian activity on Antoine.

The Triangle

















Redefine our relationship to water

Challenge: Historically, water has been seen as an enemy attacking this area with flooding and requiring extensive repair and rebuilding.

Opportunity: Raise awareness of water with public spaces and trails that trace it, landmark buildings that leverage investments overlooking it and bridges that celebrate crossing it.

Make parks and gardens a priority

Challenge: This is one of the most underserved areas of Houston in terms of park space.


Opportunity: Transform the area with a series of diverse parks linked in a green network, animated and accented by water.

Bayou Boulevard
































Create a place that is a destination

Challenge: People have limited reasons to come to this area today.

Opportunity: Create a live, work, learn, visit and play lifestyle and sense of place that will be unique in Houston.

Antoine Gardens
































Transform an auto-centric strip into a street for for people

Challenge: Tame traffic and transform the character of a strip dominated by vehicles, pavement and parking.

Opportunity: Redevelop the street edge with active public spaces and pedestrian-friendly commerce making it safe to walk and a place of identity and civic pride.

Five Bridges



















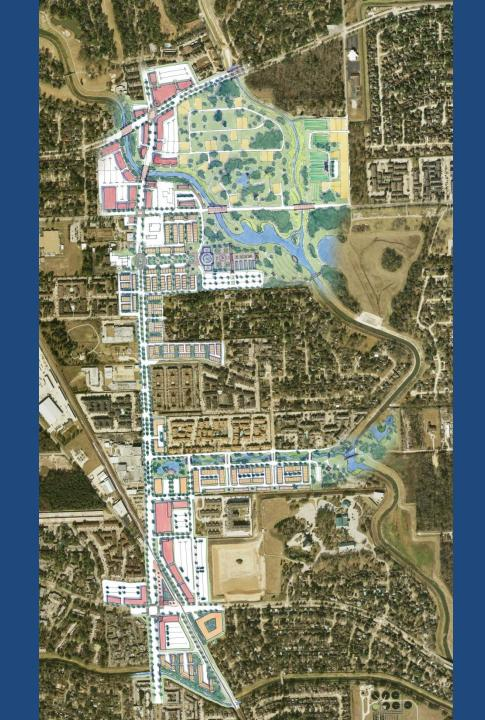












Antoine Corridor Livable Centers Study



