HOUSTON-GALVESTON AREA COUNCIL



Temporary Pedestrian/Bicycle Counters

Data Summary

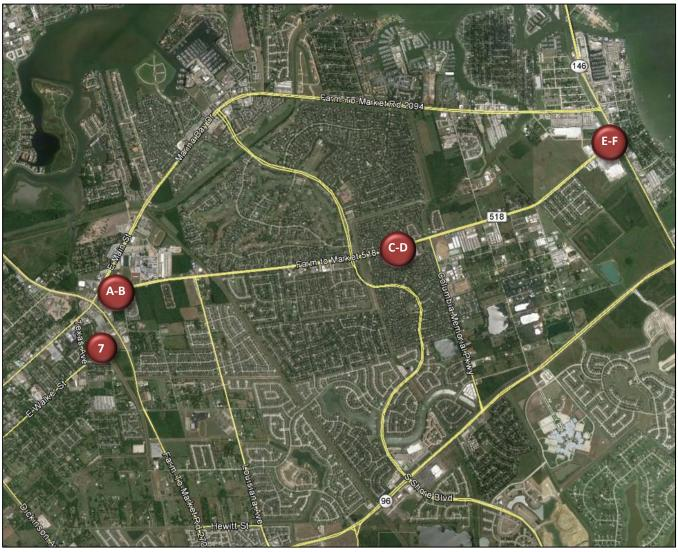
Deployment Summary				
Spansoring Aganay	Houston-Galveston Area Council			
Sponsoring Agency	Texas Transportation Institute			
Deployment Period	Friday, November 20, 2015 – Sunday, December 6, 2015			
Number of Counters Deployed	7			
Facility Description	Sidewalks and Shared-Use Paths along FM 518 Corridor in League City and Kemah			
Locations Deployed (Texas Trans	sportation Institute)			
Counter A	FM 518 Shared-Use Path at FM 2094 (Southeast Corner)			
Counter B	FM 518 Sidewalk at FM 2094 (Northeast Corner)			
Counter C	FM 518 Shared-Use Path at S. Laguna Pointe Drive (Southwest Corner)			
Counter D	FM 518 Sidewalk at S. Laguna Pointe Drive (Northwest Corner)			
Counter E	FM 518 Shared-Use Path at SH 146 (Southwest Corner)			
Counter F	FM 518 Sidewalk at SH 146 (Northwest Corner)			
Locations Deployed (Houston-Galveston Area Council)				
Counter #7	Heritage Trail at Robinson Bayou Bridge			

About the Temporary Pedestrian/Bicycle Counters

The Houston-Galveston Area Council (H-GAC) has temporary counters (TRAFx Infrared Trail Counters: Generation III) that can be borrowed by local governments and transportation agencies to count the number of people using off-street pedestrian and bicycle facilities. Infrared technology is used to count the number of people passing the counter. The counters do not differentiate between pedestrians and bicyclists, but count the total number of users.

The Texas Transportation Institute (TTI) owns additional temporary counters that it deploys along off-street pedestrian and bicycle facilities statewide.

Counter Locations



Counter	Location	Total Users	Average Daily Usage
А	FM 518 Shared-Use Path at FM 2094 (Southeast Corner)	835	49
В	FM 518 Sidewalk at FM 2094 (Northeast Corner)	451	27
С	FM 518 Shared-Use Path at S. Laguna Pointe Drive (Southwest Corner)	576	34
D	FM 518 Sidewalk at S. Laguna Pointe Drive (Northwest Corner)	317	19
E	FM 518 Shared-Use Path at SH 146 (Southwest Corner)	1,358	80
F	FM 518 Sidewalk at SH 146 (Northwest Corner)	116	7
7	Heritage Trail at Robinson Bayou Bridge	396	23

Counter A

FM 518 Shared-Use Path at FM 2094 (Southeast Corner)

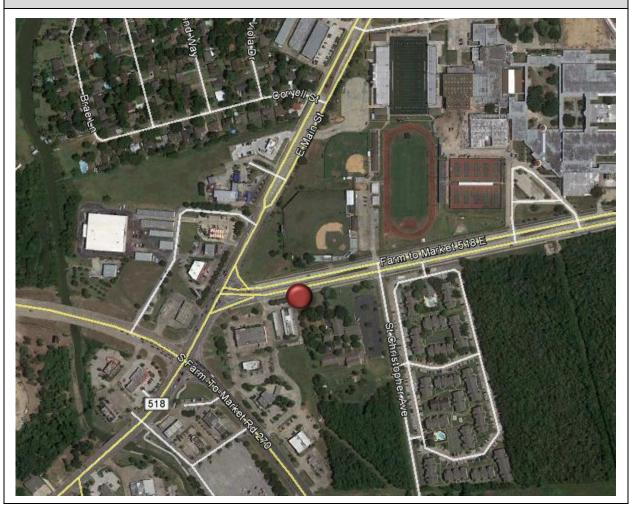
Location Information				
Location Name	FM 518 Shared-Use Path at FM 2094 (Southeast Corner)			
Location Description	FM 518 S	FM 518 Shared-Use Path at FM 2094 (Southeast Corner)		
Jurisdiction	City of Le	ague City		
Agency Deployed	Houston-	Galveston Area Council/Texas Transportation Institute		
GPS Coordinates	29°31'22	.0"N, 95°4'30.5"W		
Surrounding Land Uses	North	Institutional (Clear Creek High School)		
	South	Commercial/Retail, Institutional (Church)		
	East	Institutional (Church, Clear Creek High School), Multi-Family Residential		
	West	Commercial/Retail		
What object was device secured to?	Sign Post	(Pedestrian Crossing Ahead)		
Sidewalk Width	10'			
Buffer Width	4.5'			
Street Width	Six-Lane Divided Roadway			
Parallel Parking	No			
Landscaping or Trees	Yes			
Sidewalk Pavement Type	Concrete			
ADA Ramps	Yes			
Sidewalk Condition	Good			
Speed Limit	40 miles	per hour		
Street Lighting	No			
Street Traffic Volume	15,392 (FM 518 at FM 2094: TxDOT 2013)			
Transit	No			
Shade	Intermitt	ent Shade		
Have counts been collected by H-GAC at this location before?	No			

Trends

• Usage tends to be much higher on weekdays than during weekends.

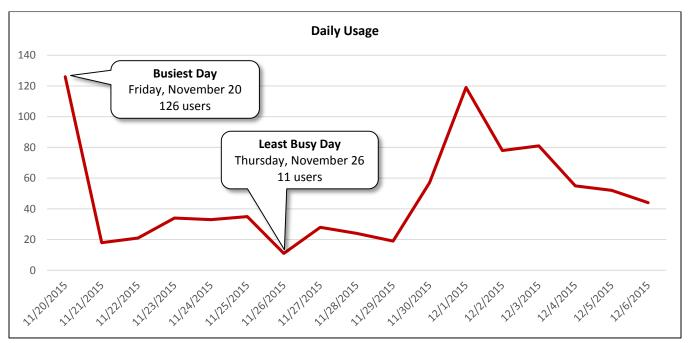
• On weekdays, usage is highest in the afternoon (2:00 p.m. – 6:00 p.m.).

• On weekends, usage remains relatively steady throughout the day, with the highest usage in the late afternoon (3:00 p.m. – 5:00 p.m.).

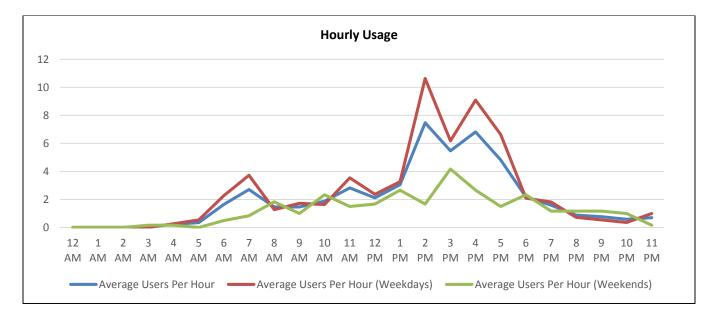




Daily Usage				
		Select Weather Data*		
Date	Users	High Temperature (°F)	Low Temperature (°F)	Precipitation (inches)
Friday, November 20, 2015	126	69	59	0
Saturday, November 21, 2015	18	69	50	0
Sunday, November 22, 2015	21	55	42	0
Monday, November 23, 2015	34	60	39	0
Tuesday, November 24, 2015	33	66	48	0
Wednesday, November 25, 2015	35	73	62	0
Thursday, November 26, 2015	11	75	68	0
Friday, November 27, 2015	28	78	69	0
Saturday, November 28, 2015	24	73	50	0
Sunday, November 29, 2015	19	55	50	0
Monday, November 30, 2015	57	64	53	0
Tuesday, December 1, 2015	119	62	53	0
Wednesday, December 2, 2015	78	60	51	0
Thursday, December 3, 2015	81	60	46	0
Friday, December 4, 2015	55	59	44	0
Saturday, December 5, 2015	52	66	44	0
Sunday, December 6, 2015	44	71	46	0
Total	835	Notes		
Average Daily Usage	49	Thanksgiving was	Thursday, November	26, 2015.
Average Daily Usage (Weekday)	60			
Average Daily Usage (Weekend)	30			



Hourly Usage				
Time of Day	Average Users Per Hour	Average Users Per Hour (Weekdays)	Average Users Per Hour (Weekends)	
12:00 a.m.	0.0	0.0	0.0	
1:00 a.m.	0.0	0.0	0.0	
2:00 a.m.	0.0	0.0	0.0	
3:00 a.m.	0.1	0.0	0.2	
4:00 a.m.	0.2	0.3	0.2	
5:00 a.m.	0.4	0.5	0.0	
6:00 a.m.	1.6	2.3	0.5	
7:00 a.m.	2.7	3.7	0.8	
8:00 a.m.	1.5	1.3	1.8	
9:00 a.m.	1.5	1.7	1.0	
10:00 a.m.	1.9	1.6	2.3	
11:00 a.m.	2.8	3.5	1.5	
12:00 p.m.	2.1	2.4	1.7	
1:00 p.m.	3.1	3.3	2.7	
2:00 p.m.	7.5	10.6	1.7	
3:00 p.m.	5.5	6.2	4.2	
4:00 p.m.	6.8	9.1	2.7	
5:00 p.m.	4.8	6.6	1.5	
6:00 p.m.	2.2	2.1	2.3	
7:00 p.m.	1.6	1.8	1.2	
8:00 p.m.	0.9	0.7	1.2	
9:00 p.m.	0.8	0.5	1.2	
10:00 p.m.	0.6	0.4	1.0	
11:00 p.m.	0.7	1.0	0.2	



Counter B

Г

FM 518 Sidewalk at FM 2094 (Northeast Corner)

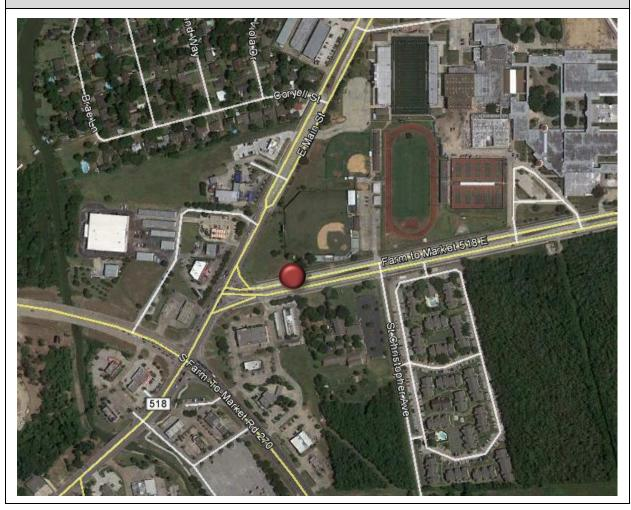
Location Name	FM 518 Sidewalk at FM 2094 (Northeast Corner)		
Location Description	FM 518 Sidewalk at FM 2094 (Northeast Corner)		
Jurisdiction	City of Lea	gue City	
Agency Deployed	Houston-O	Galveston Area Council/Texas Transportation Institute	
GPS Coordinates	29°31'23.2	L"N, 95° 4'31.3"W	
Surrounding Land Uses	North	Institutional (Clear Creek High School)	
	South	Commercial/Retail, Institutional (Church)	
	East	Institutional (Clear Creek High School, Church), Multi-Family Residential	
	West	Commercial/Retail	
What object was device secured to?	Sign Post	Turning Movements)	
Sidewalk Width	5′		
Buffer Width	7'		
Street Width	Six-Lane Divided Roadway		
Parallel Parking	No		
Landscaping or Trees	No		
Sidewalk Pavement Type	Concrete		
ADA Ramps	Yes		
Sidewalk Condition	Good		
Speed Limit	40 miles p	er hour	
Street Lighting	No		
Street Traffic Volume	15,392 (FM 518 at FM 2094: TxDOT 2013)		
Transit	No		
Shade	No		
Have counts been collected by H-GAC at this location before?	No		

Trends

• Usage tends to be slightly higher on weekdays than during weekends.

• On weekdays, usage is highest in the morning (6:00 a.m. – 8:00 a.m. and 9:00 a.m. – 10:00 a.m.), with an increase in usage in the mid-afternoon (2:00 p.m. – 4:00 p.m.).

• On weekends, usage peaks in the morning (7:00 a.m. – 9:00 a.m.).



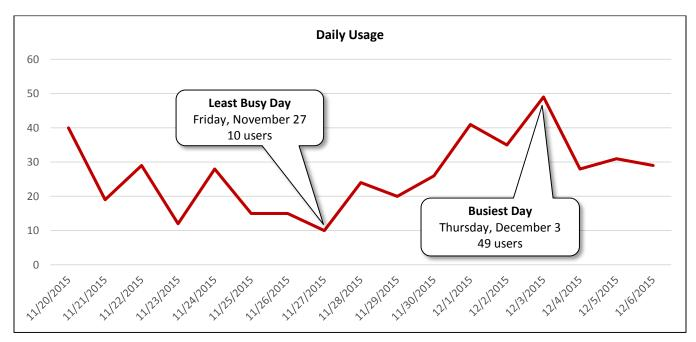
Location Information: Photos



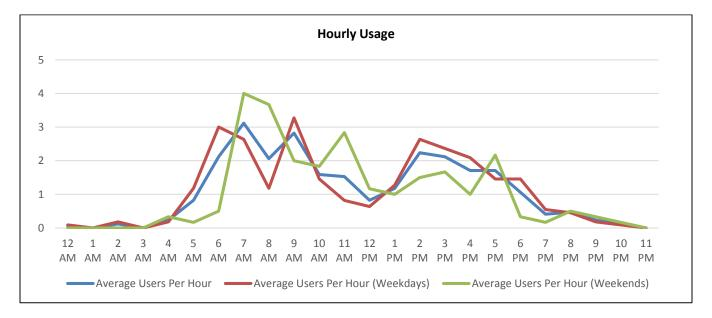


Image 4: FM 518 Sidewalk Facing West

Daily Usage				
	Select Weather Data*		:	
Date	Users	High Temperature (°F)	Low Temperature (°F)	Precipitation (inches)
Friday, November 20, 2015	40	69	59	0
Saturday, November 21, 2015	19	69	50	0
Sunday, November 22, 2015	29	55	42	0
Monday, November 23, 2015	12	60	39	0
Tuesday, November 24, 2015	28	66	48	0
Wednesday, November 25, 2015	15	73	62	0
Thursday, November 26, 2015	15	75	68	0
Friday, November 27, 2015	10	78	69	0
Saturday, November 28, 2015	24	73	50	0
Sunday, November 29, 2015	20	55	50	0
Monday, November 30, 2015	26	64	53	0
Tuesday, December 1, 2015	41	62	53	0
Wednesday, December 2, 2015	35	60	51	0
Thursday, December 3, 2015	49	60	46	0
Friday, December 4, 2015	28	59	44	0
Saturday, December 5, 2015	31	66	44	0
Sunday, December 6, 2015	29	71	46	0
Total	451	Notes		
Average Daily Usage	27	Thanksgiving was	Thursday, November	26, 2015.
Average Daily Usage (Weekday)	27			
Average Daily Usage (Weekend)	25			



Hourly Usage				
Time of Day	Average Users Per Hour	Average Users Per Hour (Weekdays)	Average Users Per Hour (Weekends)	
12:00 a.m.	0.1	0.1	0.0	
1:00 a.m.	0.0	0.0	0.0	
2:00 a.m.	0.1	0.2	0.0	
3:00 a.m.	0.0	0.0	0.0	
4:00 a.m.	0.2	0.2	0.3	
5:00 a.m.	0.8	1.2	0.2	
6:00 a.m.	2.1	3.0	0.5	
7:00 a.m.	3.1	2.6	4.0	
8:00 a.m.	2.1	1.2	3.7	
9:00 a.m.	2.8	3.3	2.0	
10:00 a.m.	1.6	1.5	1.8	
11:00 a.m.	1.5	0.8	2.8	
12:00 p.m.	0.8	0.6	1.2	
1:00 p.m.	1.2	1.3	1.0	
2:00 p.m.	2.2	2.6	1.5	
3:00 p.m.	2.1	2.4	1.7	
4:00 p.m.	1.7	2.1	1.0	
5:00 p.m.	1.7	1.5	2.2	
6:00 p.m.	1.1	1.5	0.3	
7:00 p.m.	0.4	0.5	0.2	
8:00 p.m.	0.5	0.5	0.5	
9:00 p.m.	0.2	0.2	0.3	
10:00 p.m.	0.1	0.1	0.2	
11:00 p.m.	0.0	0.0	0.0	



Counter C

FM 518 Shared-Use Path at S. Laguna Pointe Drive (Southwest Corner)

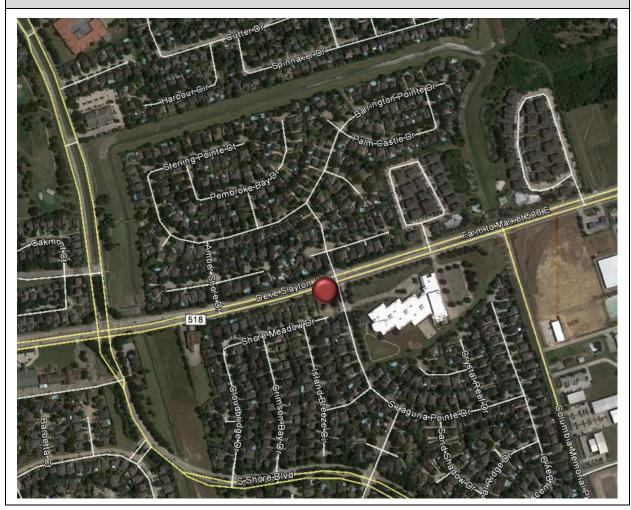
Location Information			
Location Name	FM 518 Shared-Use Path at S. Laguna Pointe Drive (Southwest Corner)		
Location Description	FM 518 Shared-Use Path at S. Laguna Pointe Drive (Southwest Corner)		
Jurisdiction	City of Lea	ague City	
Agency Deployed	Houston-0	Galveston Area Council/Texas Transportation Institute	
GPS Coordinates	29°31'37.4	4"N, 95° 2'35.4"W	
Surrounding Land Uses	North	Single-Family Residential	
	South	Single-Family Residential, Institutional (Hyde Elementary School)	
	East	Single-Family Residential, Institutional (Hyde Elementary School)	
	West	Single-Family Residential, Institutional (Fire Station)	
What object was device secured to?	Sign Post	Bicycle Route/Bicycles Yield to Pedestrians)	
Sidewalk Width	10'		
Buffer Width	5'		
Street Width	Four-Lane Divided Roadway		
Parallel Parking	No		
Landscaping or Trees	No		
Sidewalk Pavement Type	Concrete		
ADA Ramps	Yes		
Sidewalk Condition	Good		
Speed Limit	50 miles p	er hour	
Street Lighting	No		
Street Traffic Volume	10,392 (FM 518 West of Columbia Memorial Parkway: TxDOT 2013)		
Transit	No		
Shade	Intermittent Shade		
Have counts been collected by H-GAC at this location before?	No		


Trends

• Usage tends to be slightly higher during weekends than on weekdays.

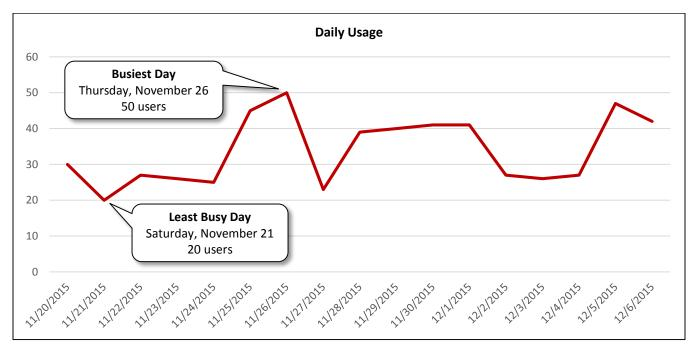
On weekdays, usage peaks in the morning (7:00 a.m. – 8:00 a.m.), with pronounced increases in usage midday (11:00 a.m. – 12:00 p.m.) and in the evening (5:00 p.m. – 6:00 p.m.).

• On weekends, usage peaks in the morning (7:00 a.m. – 10:00 a.m.).

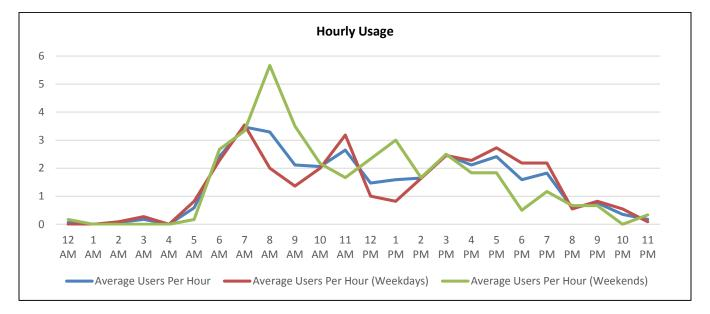




Daily Usage				
		Select Weather Data*		
Date	Users	High Temperature (°F)	Low Temperature (°F)	Precipitation (inches)
Friday, November 20, 2015	30	69	59	0
Saturday, November 21, 2015	20	69	50	0
Sunday, November 22, 2015	27	55	42	0
Monday, November 23, 2015	26	60	39	0
Tuesday, November 24, 2015	25	66	48	0
Wednesday, November 25, 2015	45	73	62	0
Thursday, November 26, 2015	50	75	68	0
Friday, November 27, 2015	23	78	69	0
Saturday, November 28, 2015	39	73	50	0
Sunday, November 29, 2015	40	55	50	0
Monday, November 30, 2015	41	64	53	0
Tuesday, December 1, 2015	41	62	53	0
Wednesday, December 2, 2015	27	60	51	0
Thursday, December 3, 2015	26	60	46	0
Friday, December 4, 2015	27	59	44	0
Saturday, December 5, 2015	47	66	44	0
Sunday, December 6, 2015	42	71	46	0
Total	576	Notes		
Average Daily Usage	34	Thanksgiving was	Thursday, November	26, 2015.
Average Daily Usage (Weekday)	33			
Average Daily Usage (Weekend)	36			



Hourly Usage				
Time of Day	Average Users Per Hour	Average Users Per Hour (Weekdays)	Average Users Per Hour (Weekends)	
12:00 a.m.	0.1	0.0	0.2	
1:00 a.m.	0.0	0.0	0.0	
2:00 a.m.	0.1	0.1	0.0	
3:00 a.m.	0.2	0.3	0.0	
4:00 a.m.	0.0	0.0	0.0	
5:00 a.m.	0.6	0.8	0.2	
6:00 a.m.	2.4	2.3	2.7	
7:00 a.m.	3.5	3.5	3.3	
8:00 a.m.	3.3	2.0	5.7	
9:00 a.m.	2.1	1.4	3.5	
10:00 a.m.	2.1	2.0	2.2	
11:00 a.m.	2.6	3.2	1.7	
12:00 p.m.	1.5	1.0	2.3	
1:00 p.m.	1.6	0.8	3.0	
2:00 p.m.	1.6	1.6	1.7	
3:00 p.m.	2.5	2.5	2.5	
4:00 p.m.	2.1	2.3	1.8	
5:00 p.m.	2.4	2.7	1.8	
6:00 p.m.	1.6	2.2	0.5	
7:00 p.m.	1.8	2.2	1.2	
8:00 p.m.	0.6	0.5	0.7	
9:00 p.m.	0.8	0.8	0.7	
10:00 p.m.	0.4	0.5	0.0	
11:00 p.m.	0.2	0.1	0.3	



Counter D

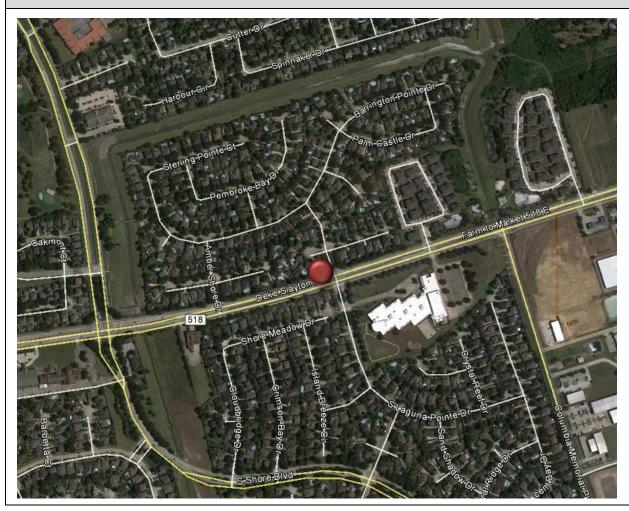
FM 518 Sidewalk at S. Laguna Pointe Drive (Northwest Corner)

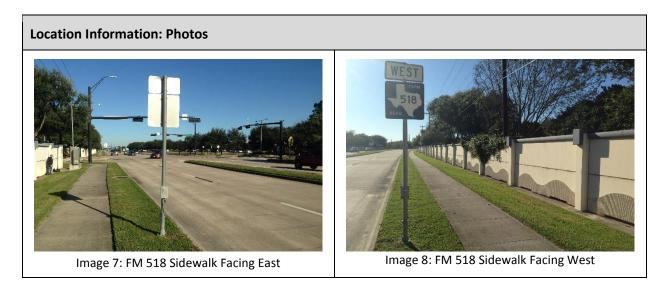
Location Information			
Location Name	FM 518 Sidewalk at S. Laguna Pointe Drive (Northwest Corner)		
Location Description	FM 518 Sidewalk at S. Laguna Pointe Drive (Northwest Corner)		
Jurisdiction	City of Lea	ague City	
Agency Deployed	Houston-0	Galveston Area Council/Texas Transportation Institute	
GPS Coordinates	29°31'38.0	D"N, 95° 2'36.7"W	
Surrounding Land Uses	North	Single-Family Residential	
	South	Single-Family Residential, Institutional (Hyde Elementary School)	
	East	Single-Family Residential, Institutional (Hyde Elementary School)	
	West	Single-Family Residential, Institutional (Fire Station)	
What object was device secured to?	Sign Post	(FM 518)	
Sidewalk Width	5′		
Buffer Width	5'		
Street Width	Four-Lane Divided Roadway		
Parallel Parking	No		
Landscaping or Trees	No		
Sidewalk Pavement Type	Concrete		
ADA Ramps	Yes		
Sidewalk Condition	Good		
Speed Limit	50 miles p	er hour	
Street Lighting	Yes		
Street Traffic Volume	10,392 (FM 518 West of Columbia Memorial Parkway: TxDOT 2013)		
Transit	No		
Shade	No		
Have counts been collected by H-GAC at this location before?	No		

Trends

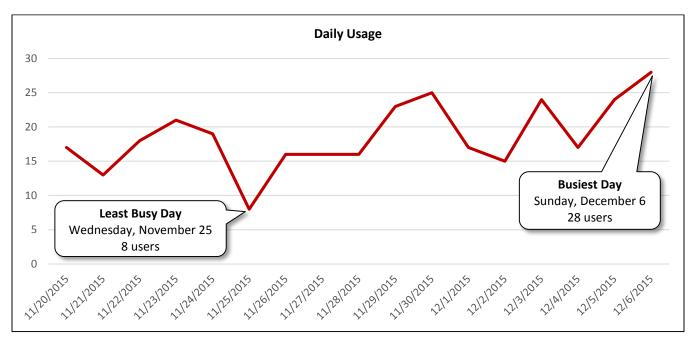
• Usage tends to be slightly higher during weekends than on weekdays.

- On weekdays, usage peaks in the morning (8:00 a.m. 10:00 a.m.).
- On weekends, usage peaks in the morning (8:00 a.m. 9:00 a.m.).

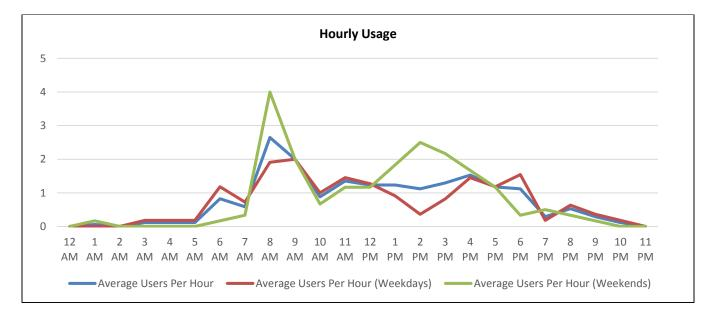




Daily Usage				
		Select Weather Data*		
Date	Users	High Temperature (°F)	Low Temperature (°F)	Precipitation (inches)
Friday, November 20, 2015	17	69	59	0
Saturday, November 21, 2015	13	69	50	0
Sunday, November 22, 2015	18	55	42	0
Monday, November 23, 2015	21	60	39	0
Tuesday, November 24, 2015	19	66	48	0
Wednesday, November 25, 2015	8	73	62	0
Thursday, November 26, 2015	16	75	68	0
Friday, November 27, 2015	16	78	69	0
Saturday, November 28, 2015	16	73	50	0
Sunday, November 29, 2015	23	55	50	0
Monday, November 30, 2015	25	64	53	0
Tuesday, December 1, 2015	17	62	53	0
Wednesday, December 2, 2015	15	60	51	0
Thursday, December 3, 2015	24	60	46	0
Friday, December 4, 2015	17	59	44	0
Saturday, December 5, 2015	24	66	44	0
Sunday, December 6, 2015	28	71	46	0
Total	317	Notes		
Average Daily Usage	19	Thanksgiving was Thursday, November 26, 2015.		26, 2015.
Average Daily Usage (Weekday)	18			
Average Daily Usage (Weekend)	20			



Hourly Usage					
Time of Day	Average Users Per Hour	Average Users Per Hour (Weekdays)	Average Users Per Hour (Weekends)		
12:00 a.m.	0.0	0.0	0.0		
1:00 a.m.	0.1	0.0	0.2		
2:00 a.m.	0.0	0.0	0.0		
3:00 a.m.	0.1	0.2	0.0		
4:00 a.m.	0.1	0.2	0.0		
5:00 a.m.	0.1	0.2	0.0		
6:00 a.m.	0.8	1.2	0.2		
7:00 a.m.	0.6	0.7	0.3		
8:00 a.m.	2.6	1.9	4.0		
9:00 a.m.	2.0	2.0	2.0		
10:00 a.m.	0.9	1.0	0.7		
11:00 a.m.	1.4	1.5	1.2		
12:00 p.m.	1.2	1.3	1.2		
1:00 p.m.	1.2	0.9	1.8		
2:00 p.m.	1.1	0.4	2.5		
3:00 p.m.	1.3	0.8	2.2		
4:00 p.m.	1.5	1.5	1.7		
5:00 p.m.	1.2	1.2	1.2		
6:00 p.m.	1.1	1.5	0.3		
7:00 p.m.	0.3	0.2	0.5		
8:00 p.m.	0.5	0.6	0.3		
9:00 p.m.	0.3	0.4	0.2		
10:00 p.m.	0.1	0.2	0.0		
11:00 p.m.	0.0	0.0	0.0		



Counter E

FM 518 Shared-Use Path at SH 146 (Southwest Corner)

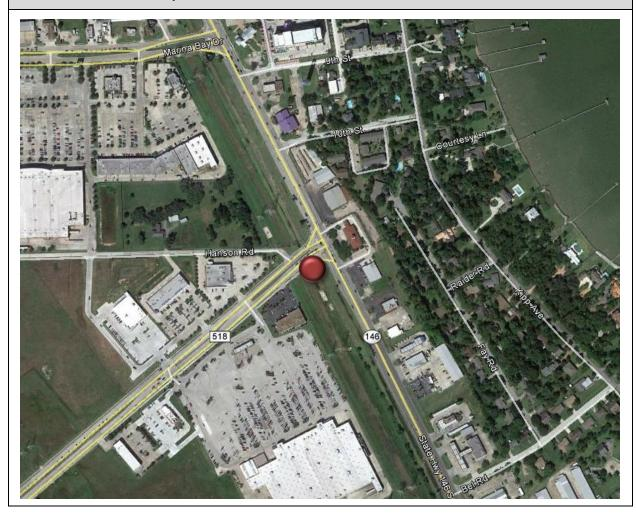
Location Information			
Location Name	FM 518 Shared-Use Path at SH 146 (Southwest Corner)		
Location Description	FM 518 Shared-Use Path at SH 146 (Southwest Corner)		
Jurisdiction	City of Ke	mah	
Agency Deployed	Houston-0	Galveston Area Council/Texas Transportation Institute	
GPS Coordinates	29°32'15.	9"N, 95° 1'6.4"W	
Surrounding Land Uses	North	Commercial/Retail	
	South	Commercial/Retail	
	East	Commercial/Retail, Single-Family Residential	
	West	Commercial/Retail	
What object was device secured to?	Sign Post	(Exempt)	
Sidewalk Width	10′		
Buffer Width	5'		
Street Width	Four-Lane Divided Roadway		
Parallel Parking	No		
Landscaping or Trees	No		
Sidewalk Pavement Type	Concrete		
ADA Ramps	Yes		
Sidewalk Condition	Good		
Speed Limit	45 miles p	per hour	
Street Lighting	Yes		
Street Traffic Volume	12,157 (FM 518 at SH 146: TxDOT 2013)		
Transit	No		
Shade	No		
Have counts been collected by H-GAC at this location before?	Νο		

Trends

• Usage tends to be higher on weekdays than during weekends.

• On weekdays, usage is highest midday (12:00 p.m. – 2:00 p.m.).

• On weekends, usage remains relatively steady throughout the day.



Location Information: Photos

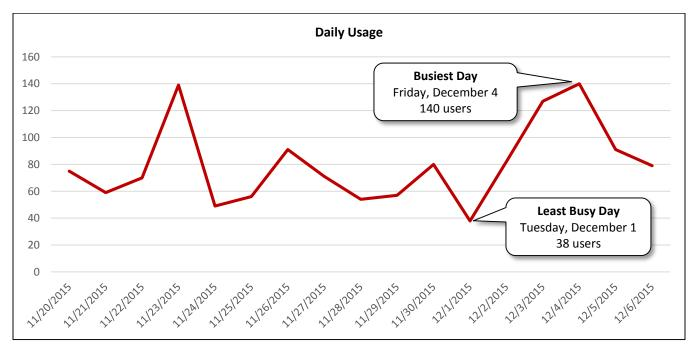


Image 9: FM 518 Shared-Use Path Facing East

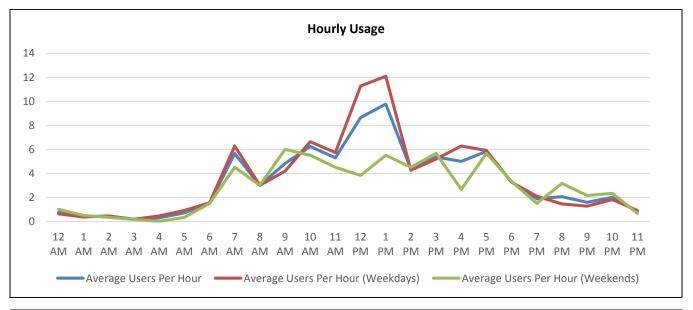


Image 10: FM 518 Shared-Use Path Facing West

Daily Usage				
		Select Weather Data*		
Date	Users	High Temperature (°F)	Low Temperature (°F)	Precipitation (inches)
Friday, November 20, 2015	75	69	59	0
Saturday, November 21, 2015	59	69	50	0
Sunday, November 22, 2015	70	55	42	0
Monday, November 23, 2015	139	60	39	0
Tuesday, November 24, 2015	49	66	48	0
Wednesday, November 25, 2015	56	73	62	0
Thursday, November 26, 2015	91	75	68	0
Friday, November 27, 2015	71	78	69	0
Saturday, November 28, 2015	54	73	50	0
Sunday, November 29, 2015	57	55	50	0
Monday, November 30, 2015	80	64	53	0
Tuesday, December 1, 2015	38	62	53	0
Wednesday, December 2, 2015	82	60	51	0
Thursday, December 3, 2015	127	60	46	0
Friday, December 4, 2015	140	59	44	0
Saturday, December 5, 2015	91	66	44	0
Sunday, December 6, 2015	79	71	46	0
Total	1,358	Notes		
Average Daily Usage	80	Thanksgiving was	Thursday, November	26, 2015.
Average Daily Usage (Weekday)	86			
Average Daily Usage (Weekend)	68			



Hourly Usage					
Time of Day	Average Users Per Hour	Average Users Per Hour (Weekdays)	Average Users Per Hour (Weekends)		
12:00 a.m.	0.8	0.6	1.0		
1:00 a.m.	0.4	0.4	0.5		
2:00 a.m.	0.4	0.5	0.3		
3:00 a.m.	0.2	0.2	0.2		
4:00 a.m.	0.3	0.5	0.0		
5:00 a.m.	0.7	0.9	0.3		
6:00 a.m.	1.5	1.5	1.5		
7:00 a.m.	5.6	6.3	4.5		
8:00 a.m.	3.0	3.0	3.0		
9:00 a.m.	4.8	4.2	6.0		
10:00 a.m.	6.2	6.6	5.5		
11:00 a.m.	5.3	5.7	4.5		
12:00 p.m.	8.6	11.3	3.8		
1:00 p.m.	9.8	12.1	5.5		
2:00 p.m.	4.4	4.3	4.5		
3:00 p.m.	5.4	5.2	5.7		
4:00 p.m.	5.0	6.3	2.7		
5:00 p.m.	5.8	5.9	5.7		
6:00 p.m.	3.3	3.3	3.3		
7:00 p.m.	1.9	2.1	1.5		
8:00 p.m.	2.1	1.5	3.2		
9:00 p.m.	1.6	1.3	2.2		
10:00 p.m.	2.0	1.8	2.3		
11:00 p.m.	0.8	0.9	0.7		



Houston-Galveston Area Council

Counter F

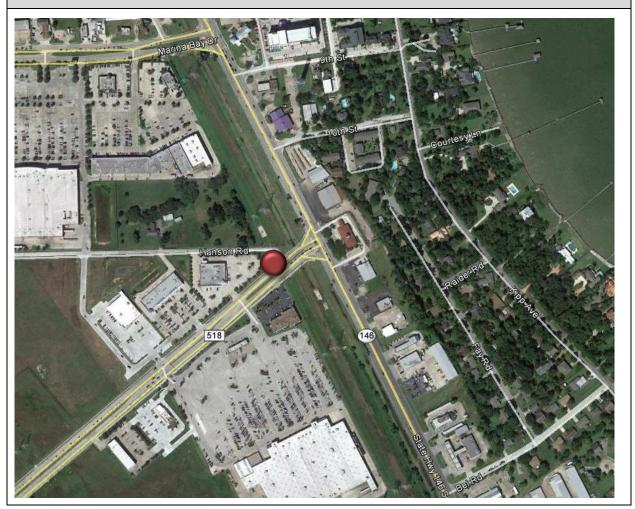
FM 518 Sidewalk at SH 146 (Northwest Corner)

Location Information			
Location Name	FM 518 Sidewalk at SH 146 (Northwest Corner)		
Location Description	FM 518 Sidewalk at SH 146 (Northwest Corner)		
Jurisdiction	City of K	íemah	
Agency Deployed	Houstor	n-Galveston Area Council/Texas Transportation Institute	
GPS Coordinates	29°32'1	5.6"N, 95° 1'8.3"W	
Surrounding Land Uses	North	Commercial/Retail	
	South	Commercial/Retail	
	East	Commercial/Retail, Single-Family Residential	
	West	Commercial/Retail	
What object was device secured to?	Sign Pos	t (FM 518)	
Sidewalk Width	5′		
Buffer Width	5′		
Street Width	Four-Lane Divided Roadway		
Parallel Parking	No		
Landscaping or Trees	No		
Sidewalk Pavement Type	Concrete		
ADA Ramps	Yes		
Sidewalk Condition	Good		
Speed Limit	45 miles	s per hour	
Street Lighting	Yes		
Street Traffic Volume	12,157 (FM 518 at SH 146: TxDOT 2013)		
Transit	No		
Shade	No		
Have counts been collected by H-GAC at this location before?	No		

Trends

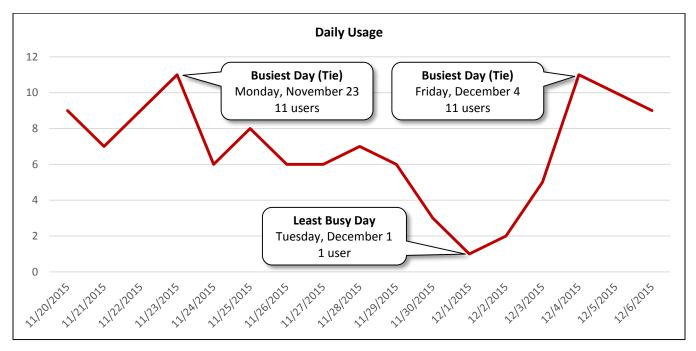
• Usage is about the same on weekdays as it is during weekends.

• Usage is low at this location. On weekdays, it is highest in the morning (7:00 a.m. - 8:00 a.m.), and during weekends it is highest in the late afternoon (3:00 p.m. - 4:00 p.m.).

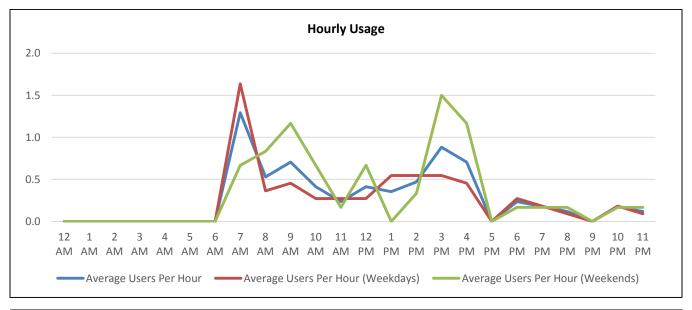




Daily Usage					
			Select Weather Data*		
Date	Users	High Temperature (°F)	Low Temperature (°F)	Precipitation (inches)	
Friday, November 20, 2015	9	69	59	0	
Saturday, November 21, 2015	7	69	50	0	
Sunday, November 22, 2015	9	55	42	0	
Monday, November 23, 2015	11	60	39	0	
Tuesday, November 24, 2015	6	66	48	0	
Wednesday, November 25, 2015	8	73	62	0	
Thursday, November 26, 2015	6	75	68	0	
Friday, November 27, 2015	6	78	69	0	
Saturday, November 28, 2015	7	73	50	0	
Sunday, November 29, 2015	6	55	50	0	
Monday, November 30, 2015	3	64	53	0	
Tuesday, December 1, 2015	1	62	53	0	
Wednesday, December 2, 2015	2	60	51	0	
Thursday, December 3, 2015	5	60	46	0	
Friday, December 4, 2015	11	59	44	0	
Saturday, December 5, 2015	10	66	44	0	
Sunday, December 6, 2015	9	71	46	0	
Total	116	Notes			
Average Daily Usage	7	Thanksgiving was Thursday, November 26, 2015.		26, 2015.	
Average Daily Usage (Weekday)	6				
Average Daily Usage (Weekend)	8				



Hourly Usage					
Time of Day	Average Users Per Hour	Average Users Per Hour (Weekdays)	Average Users Per Hour (Weekends)		
12:00 a.m.	0.0	0.0	0.0		
1:00 a.m.	0.0	0.0	0.0		
2:00 a.m.	0.0	0.0	0.0		
3:00 a.m.	0.0	0.0	0.0		
4:00 a.m.	0.0	0.0	0.0		
5:00 a.m.	0.0	0.0	0.0		
6:00 a.m.	0.0	0.0	0.0		
7:00 a.m.	1.3	1.6	0.7		
8:00 a.m.	0.5	0.4	0.8		
9:00 a.m.	0.7	0.5	1.2		
10:00 a.m.	0.4	0.3	0.7		
11:00 a.m.	0.2	0.3	0.2		
12:00 p.m.	0.4	0.3	0.7		
1:00 p.m.	0.4	0.5	0.0		
2:00 p.m.	0.5	0.5	0.3		
3:00 p.m.	0.9	0.5	1.5		
4:00 p.m.	0.7	0.5	1.2		
5:00 p.m.	0.0	0.0	0.0		
6:00 p.m.	0.2	0.3	0.2		
7:00 p.m.	0.2	0.2	0.2		
8:00 p.m.	0.1	0.1	0.2		
9:00 p.m.	0.0	0.0	0.0		
10:00 p.m.	0.2	0.2	0.2		
11:00 p.m.	0.1	0.1	0.2		



Counter 7

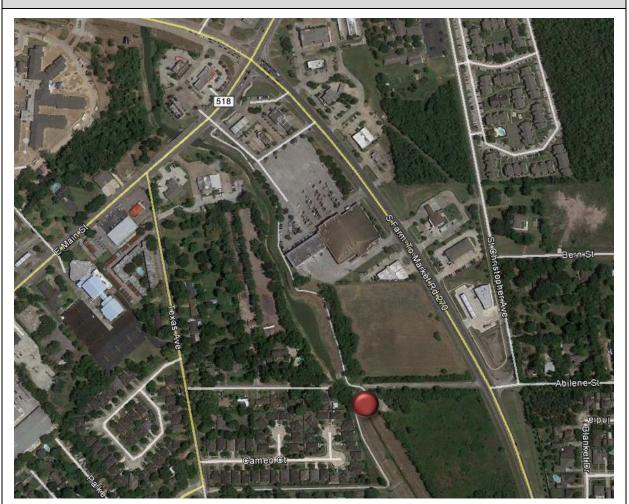
Heritage Trail at Robinson Bayou Bridge

Location Information	Location Information			
Location Name	Heritage Trail at Robinson Bayou Bridge			
Location Description	Heritage Trail at Robinson Bayou Bridge			
Jurisdiction	City of L	eague City		
Agency Deployed	Houstor	n-Galveston Area Council/Texas Transportation Institute		
GPS Coordinates	29°31'0	7"N, 95° 4'30.3"W		
Surrounding Land Uses	North	Vacant Land, Commercial/Retail		
	South	Vacant Land, Single-Family Residential		
	East	Vacant Land		
	West	Single-Family Residential		
What object was device secured to?	Bridge F	lailing		
Sidewalk Width	8′			
Buffer Width	N/A (Of	f-Road Shared-Use Path)		
Street Width	N/A (Off-Road Shared-Use Path)			
Parallel Parking	N/A (Off-Road Shared-Use Path)			
Landscaping or Trees	No			
Sidewalk Pavement Type	Concrete			
ADA Ramps	Yes			
Sidewalk Condition	Excellen	t		
Speed Limit	N/A (Of	f-Road Shared-Use Path)		
Street Lighting	N/A (Off-Road Shared-Use Path)			
Street Traffic Volume	N/A (Off-Road Shared-Use Path)			
Transit	No			
Shade	No			
Have counts been collected by H-GAC at this location before?	No			

Trends

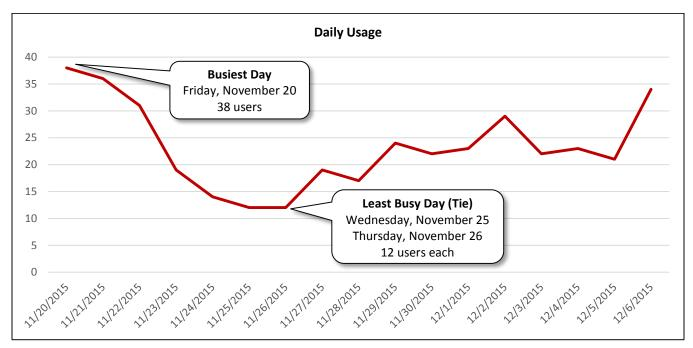
• Usage tends to be higher during weekends than on weekdays.

• On weekdays and during weekends, usage peaks in the late afternoon (4:00 p.m. – 5:00 p.m.).

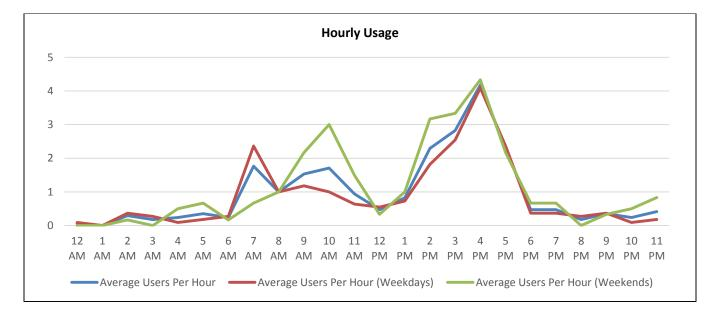




Daily Usage				
		Select Weather Data*		
Date	Users	High Temperature (°F)	Low Temperature (°F)	Precipitation (inches)
Friday, November 20, 2015	38	69	59	0
Saturday, November 21, 2015	36	69	50	0
Sunday, November 22, 2015	31	55	42	0
Monday, November 23, 2015	19	60	39	0
Tuesday, November 24, 2015	14	66	48	0
Wednesday, November 25, 2015	12	73	62	0
Thursday, November 26, 2015	12	75	68	0
Friday, November 27, 2015	19	78	69	0
Saturday, November 28, 2015	17	73	50	0
Sunday, November 29, 2015	24	55	50	0
Monday, November 30, 2015	22	64	53	0
Tuesday, December 1, 2015	23	62	53	0
Wednesday, December 2, 2015	29	60	51	0
Thursday, December 3, 2015	22	60	46	0
Friday, December 4, 2015	23	59	44	0
Saturday, December 5, 2015	21	66	44	0
Sunday, December 6, 2015	34	71	46	0
Total	396	Notes		
Average Daily Usage	23	3 • Thanksgiving was Thursday, November 26, 2015.		
Average Daily Usage (Weekday)	21			
Average Daily Usage (Weekend)	27			

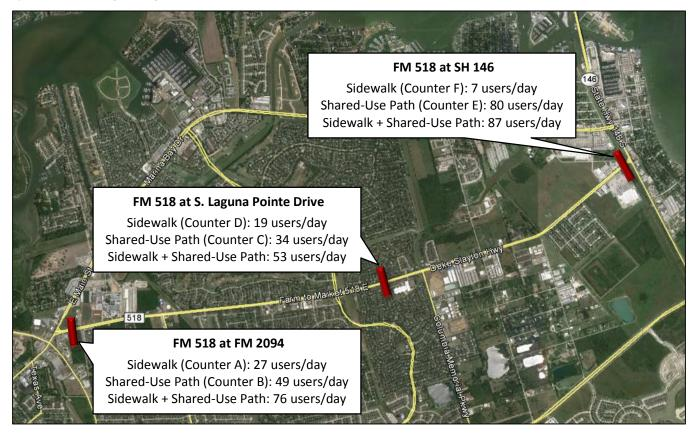


Hourly Usage					
Time of Day	Average Users Per Hour	Average Users Per Hour (Weekdays)	Average Users Per Hour (Weekends)		
12:00 a.m.	0.1	0.1	0.0		
1:00 a.m.	0.0	0.0	0.0		
2:00 a.m.	0.3	0.4	0.2		
3:00 a.m.	0.2	0.3	0.0		
4:00 a.m.	0.2	0.1	0.5		
5:00 a.m.	0.4	0.2	0.7		
6:00 a.m.	0.2	0.3	0.2		
7:00 a.m.	1.8	2.4	0.7		
8:00 a.m.	1.0	1.0	1.0		
9:00 a.m.	1.5	1.2	2.2		
10:00 a.m.	1.7	1.0	3.0		
11:00 a.m.	0.9	0.6	1.5		
12:00 p.m.	0.5	0.5	0.3		
1:00 p.m.	0.8	0.7	1.0		
2:00 p.m.	2.3	1.8	3.2		
3:00 p.m.	2.8	2.5	3.3		
4:00 p.m.	4.2	4.1	4.3		
5:00 p.m.	2.3	2.4	2.2		
6:00 p.m.	0.5	0.4	0.7		
7:00 p.m.	0.5	0.4	0.7		
8:00 p.m.	0.2	0.3	0.0		
9:00 p.m.	0.4	0.4	0.3		
10:00 p.m.	0.2	0.1	0.5		
11:00 p.m.	0.4	0.2	0.8		



Combined Usage of Shared-Use Paths and Sidewalks along FM 518

Accommodations for pedestrians and cyclists are provided on both sides of FM 518 between FM 2094 in League City and SH 146 in Kemah. Sidewalks parallel the north side of the roadway, while a shared-use path is adjacent to the south side of the roadway. Temporary pedestrian/bicycle counters were placed along both the sidewalk and shared-use path at select locations. Combining usage along the sidewalk and shared-use path indicates how many pedestrians and cyclists are moving through an area.



Participants

City of League City www.leaguecity.com

Houston-Galveston Area Council: Pedestrian-Bicyclist Planning www.h-gac.com/go/pedbike

Texas Transportation Institute http://tti.tamu.edu/