HOUSTON-GALVESTON AREA COUNCIL



Temporary Pedestrian/Bicycle Counters

Data Summary

Deployment Summary	Deployment Summary					
	City of Houston: Parks and Recreation Department					
Sponsoring Agency	Houston-Galveston Area Council					
	Texas Transportation Institute					
Deployment Period	Friday, January 8, 2016 – Monday, January 18, 2016					
Number of Counters Deployed	13					
Facility Description	Shared-Use Path along Halls Bayou in Northeast Houston					
Locations Deployed (Houston-Ga	alveston Area Council)					
Counter #1	Halls Bayou Trail at Bertrand Street					
Counter #2	Halls Bayou Pedestrian Bridge at Hartwick Road					
Counter #3	Halls Bayou Trail at Hopper Road					
Counter #4	Halls Bayou Pedestrian Bridge at Kowis Street					
Counter #5	Halls Bayou Trail at Little York Road (Road Access)					
Counter #6	Halls Bayou Trail at Little York Road					
Counter #7	Halls Bayou Trail at Bentley Street					
Locations Deployed (Texas Trans	sportation Institute)					
Counter A	Halls Bayou Trail at Hirsch Road					
Counter B	Halls Bayou Trail at Parker Road					
Counter C	Halls Bayou Trail at Homestead Road					
Counter D	Halls Bayou Trail Spur at Forest Brook Middle School					
Counter E	Halls Bayou Trail at Bretshire Drive					
Counter F	Halls Bayou Trail at Keith-Weiss Park					

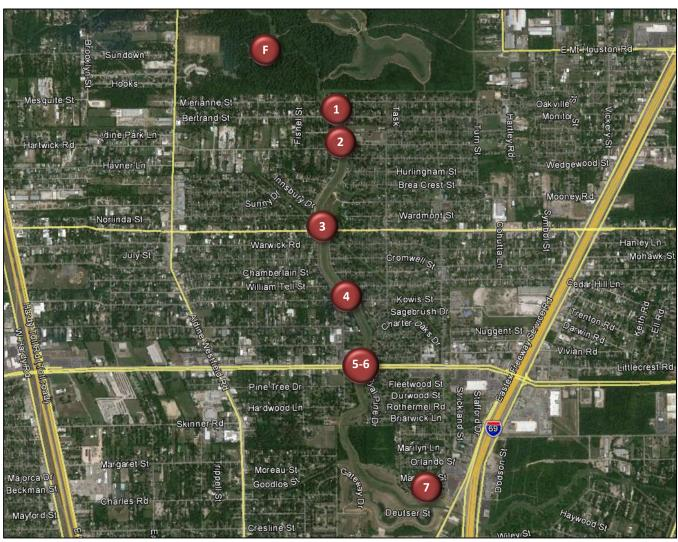
About the Temporary Pedestrian/Bicycle Counters

The Houston-Galveston Area Council (H-GAC) has temporary counters (TRAFx Infrared Trail Counters: Generation III) that can be borrowed by local governments and transportation agencies to count the number of people using off-street pedestrian and bicycle facilities. Infrared technology is used to count the number of people passing the counter. The counters do not differentiate between pedestrians and bicyclists, but count the total number of users.

The Texas Transportation Institute (TTI) owns additional temporary counters that it deploys along off-street pedestrian and bicycle facilities statewide.

Counter Locations

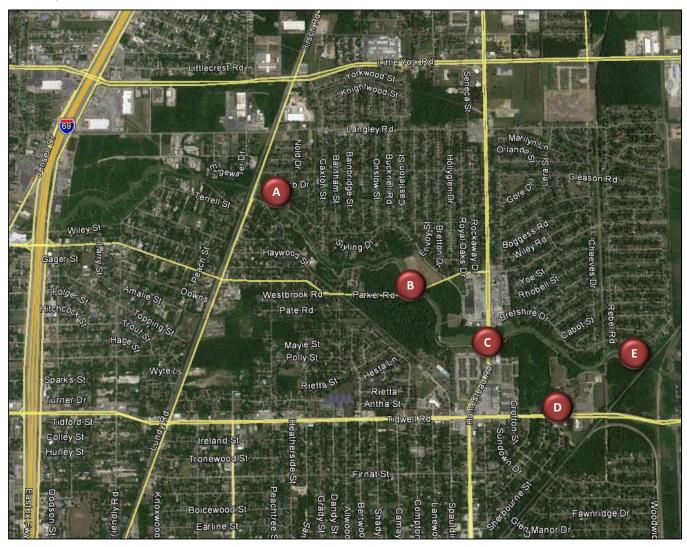
Halls Bayou Trail West: Keith-Weiss Park to U.S. 59/Interstate 69



Counter	Location	Total Users	Average Daily Usage
1	Halls Bayou Trail at Bertrand Street	676	61
2	Halls Bayou Pedestrian Bridge at Hartwick Road	1,833	167
3	Halls Bayou Trail at Hopper Road	538	49
4	Halls Bayou Pedestrian Bridge at Kowis Street	901	82
5	Halls Bayou Trail at Little York Road (Road Access)	308	28
6	Halls Bayou Trail at Little York Road	483	44
7	Halls Bayou Trail at Bentley Street	476	43
F	Halls Bayou Trail at Keith-Weiss Park	4,483	408

Counter Locations

Halls Bayou Trail East: Hirsch Road to Bretshire Drive



Counter	Location	Total Users	Average Daily Usage
А	Halls Bayou Trail at Hirsch Road	N/A	N/A
В	Halls Bayou Trail at Parker Road	146	13
С	Halls Bayou Trail at Homestead Road	98	9
D	Halls Bayou Trail Spur at Forest Brook Middle School	82	7
E	Halls Bayou Trail at Bretshire Drive	184	17

Note #1: Counter A malfunctioned and did not collect data during the deployment period.

Halls Bayou Trail at Bertrand Street

Location Information				
Location Name	Halls Bay	Halls Bayou Trail at Bertrand Street		
Location Description	Shared-u	Shared-use path along Halls Bayou at Bertrand Street		
Jurisdiction	Harris Co	unty/East Aldine District		
Agency Deployed		Galveston Area Council, Texas Transportation Institute, and ouston: Parks and Recreation Department		
GPS Coordinates	29°53'12	.38"N, 95°20'33.57"W		
Surrounding Land Uses	North	Single-Family Residential, Keith-Weiss Park		
	South	Single-Family Residential, Institutional (Worsham Elementary School)		
	East	Single-Family Residential		
	West	Single-Family Residential		
What object was device secured to?	Utility Po	le North of Bertrand Street		
Sidewalk Width	6'	6'		
Buffer Width	N/A (Off-Road Shared-Use Path)			
Street Width	N/A (Off-Road Shared-Use Path)			
Parallel Parking	N/A (Off-Road Shared-Use Path)			
Landscaping or Trees	No			
Sidewalk Pavement Type	Asphalt			
ADA Ramps	No			
Sidewalk Condition	Fair (Som	ne Cracking and Edge Deterioration)		
Speed Limit	N/A (Off-	Road Shared-Use Path)		
Street Lighting	No			
Street Traffic Volume	N/A (Off-Road Shared-Use Path)			
Transit	No			
Shade	No			
Have counts been collected by H-GAC at this location before?	No			

Trends

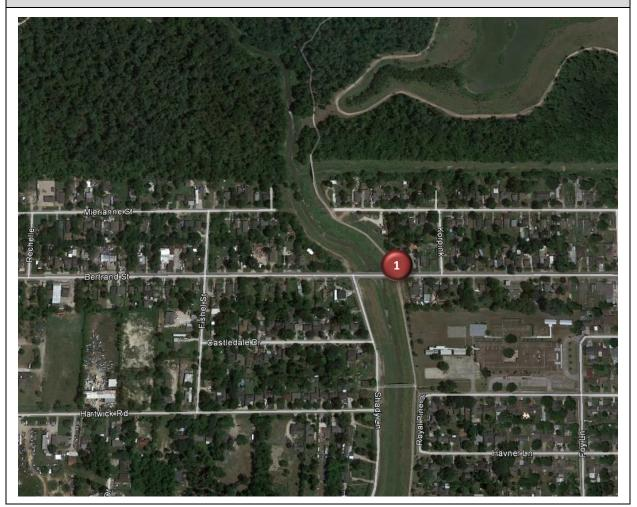
• On average, the number of users is similar on weekdays as it is during weekends.


• On weekdays, usage is highest in the late afternoon (4:00 p.m. – 6:00 p.m.).

• During weekends, usage is highest in the late afternoon (4:00 p.m. – 5:00 p.m.).

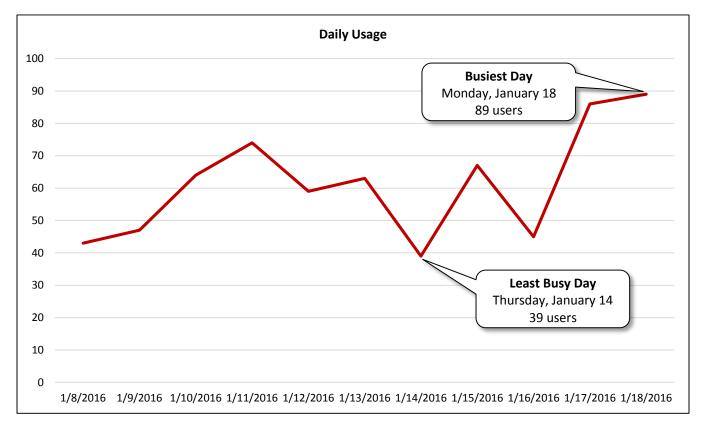
• The busiest day was Monday, January 18, 2016, which was a nationally-recognized holiday (Martin Luther King, Jr. Day).



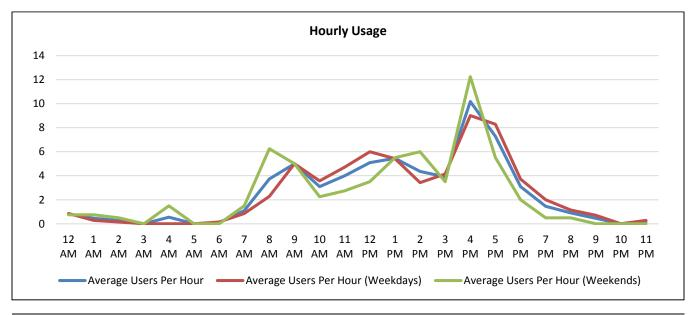




Daily Usage					
Halls Bayou Trail at Bertrand Street					
	Select Weather Data*				
Date	Users	High Temperature (°F)	Low Temperature (°F)	Precipitation (inches)	
Friday, January 8, 2016	43	68	50	0.06	
Saturday, January 9, 2016	47	62	42	Т	
Sunday, January 10, 2016	64	52	37	0	
Monday, January 11, 2016	74	56	32	0	
Tuesday, January 12, 2016	59	62	35	0	
Wednesday, January 13, 2016	63	64	36	0	
Thursday, January 14, 2016	39	65	44	0	
Friday, January 15, 2016	67	72	45	0	
Saturday, January 16, 2016	45	60	42	0.17	
Sunday, January 17, 2016	86	57	36	0	
Monday, January 18, 2016	89	61	36	0	
Total	676	Notes			
Average Daily Usage	61	Martin Luther Kin	ng, Jr. Day: January 18,	2016	
Average Daily Usage (Weekday)	62				
Average Daily Usage (Weekend)	61				



Halls Bayou Trail at Time of Day	Average Users Per Hour	Average Users Per Hour (Weekdays)	Average Users Per Hour (Weekends)
12:00 a.m.	0.8	0.9	0.8
1:00 a.m.	0.5	0.3	0.8
2:00 a.m.	0.3	0.1	0.5
3:00 a.m.	0.0	0.0	0.0
4:00 a.m.	0.5	0.0	1.5
5:00 a.m.	0.0	0.0	0.0
6:00 a.m.	0.1	0.1	0.0
7:00 a.m.	1.1	0.9	1.5
8:00 a.m.	3.7	2.3	6.3
9:00 a.m.	5.0	5.0	5.0
10:00 a.m.	3.1	3.6	2.3
11:00 a.m.	4.0	4.7	2.8
12:00 p.m.	5.1	6.0	3.5
1:00 p.m.	5.5	5.4	5.5
2:00 p.m.	4.4	3.4	6.0
3:00 p.m.	3.9	4.1	3.5
4:00 p.m.	10.2	9.0	12.3
5:00 p.m.	7.3	8.3	5.5
6:00 p.m.	3.1	3.7	2.0
7:00 p.m.	1.5	2.0	0.5
8:00 p.m.	0.9	1.1	0.5
9:00 p.m.	0.5	0.7	0.0
10:00 p.m.	0.0	0.0	0.0
11:00 p.m.	0.2	0.3	0.0



Halls Bayou Pedestrian Bridge at Hartwick Road

Location Information				
Location Name	Halls Bayc	Halls Bayou Pedestrian Bridge at Hartwick Road		
Location Description	Pedestrian bridge across Halls Bayou at Hartwick Road			
	(adjacent to Worsham Elementary School)			
Jurisdiction	Harris Cou	inty/East Aldine District		
Agency Deployed		Galveston Area Council, Texas Transportation Institute, and		
		uston: Parks and Recreation Department		
GPS Coordinates	29°53'6.30	D"N, 95°20'33.63"W		
Surrounding Land Uses	North	Single-Family Residential, Keith-Weiss Park		
	South	Single-Family Residential		
	East	Institutional (Worsham Elementary School),		
		Single-Family Residential		
	West	Single-Family Residential		
What object was device secured to?	Bridge Rai	ling		
Sidewalk Width	5'			
Buffer Width	N/A (Off-Road Pedestrian Facility)			
Street Width	N/A (Off-Road Pedestrian Facility)			
Parallel Parking	N/A (Off-Road Pedestrian Facility)			
Landscaping or Trees	No			
Sidewalk Pavement Type	Concrete			
ADA Ramps	No			
Sidewalk Condition	Fair (Some	e Cracking and Edge Deterioration on Approaches to Bridge)		
Speed Limit	N/A (Off-F	Road Pedestrian Facility)		
Street Lighting	No			
Street Traffic Volume	N/A (Off-Road Pedestrian Facility)			
Transit	No			
Shade	No			
Have counts been collected by H-GAC at this location before?	No			

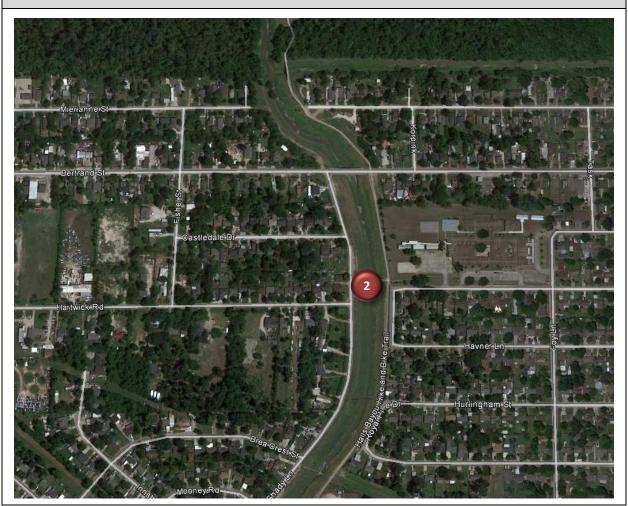
Trends

• There tends to be much higher usage on weekdays than during weekends.

On weekdays, usage is highest in the afternoon (2:00 p.m. – 4:00 p.m.). Usage is also high in the morning (7:00 a.m. – 8:00 a.m.). The timeframes when usage is highest correspond with the arrival and departure of students at nearby Worsham Elementary School (7:45 a.m. – 3:00 p.m.).

• During weekends, usage peaks midday (11:00 a.m. – 2:00 p.m.).







Houston-Galveston Area Council

Daily Usage

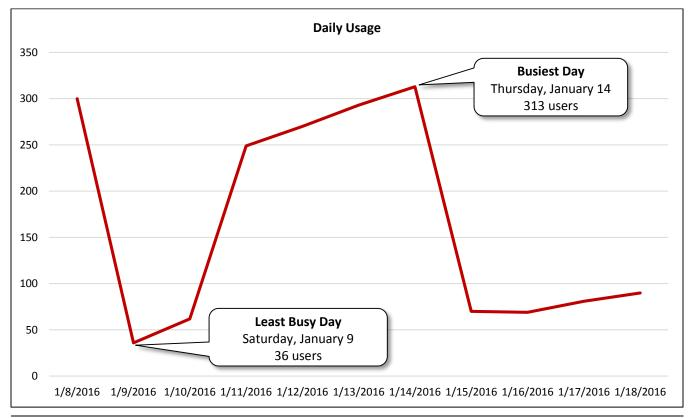
Halls Bayou Pedestrian Bridge at Hartwick Road

Hans Bayou Fedestilan Bhage at hartw					
		Select Weather Data*			
Date	Users	High Temperature (°F)	Low Temperature (°F)	Precipitation (inches)	
Friday, January 8, 2016	300	68	50	0.06	
Saturday, January 9, 2016	36	62	42	Т	
Sunday, January 10, 2016	62	52	37	0	
Monday, January 11, 2016	249	56	32	0	
Tuesday, January 12, 2016	270	62	35	0	
Wednesday, January 13, 2016	293	64	36	0	
Thursday, January 14, 2016	313	65	44	0	
Friday, January 15, 2016	70	72	45	0	
Saturday, January 16, 2016	69	60	42	0.17	
Sunday, January 17, 2016	81	57	36	0	
Monday, January 18, 2016	90	61	36	0	
Total	1,833	Notes			
Average Daily Usage	167	Martin Luther Kir	Martin Luther King, Jr. Day: January 18, 2016		
Average Daily Usage (Weekday)	226				
/	220				

62

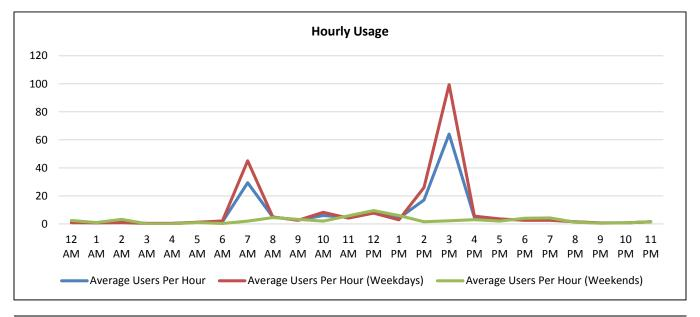
*Weather conditions recorded at KHOU.

Average Daily Usage (Weekend)



4610

Time of Day	Average Users Per Hour	Average Users Per Hour (Weekdays)	Average Users Per Hour (Weekends)
12:00 a.m.	1.5	0.9	2.5
1:00 a.m.	0.8	0.7	1.0
2:00 a.m.	1.7	0.9	3.3
3:00 a.m.	0.3	0.4	0.0
4:00 a.m.	0.3	0.4	0.0
5:00 a.m.	1.1	1.1	1.0
6:00 a.m.	1.5	2.1	0.1
7:00 a.m.	29.4	45.0	2.0
8:00 a.m.	4.8	5.0	4.
9:00 a.m.	2.8	2.6	3.
10:00 a.m.	6.0	8.3	2.
11:00 a.m.	4.7	4.1	5.
12:00 p.m.	8.4	7.7	9.
1:00 p.m.	4.0	2.9	6.
2:00 p.m.	17.1	26.0	1.
3:00 p.m.	64.1	99.4	2.
4:00 p.m.	4.6	5.6	3.
5:00 p.m.	3.0	3.6	2.
6:00 p.m.	3.1	2.6	4.
7:00 p.m.	3.2	2.6	4.
8:00 p.m.	1.5	1.6	1.
9:00 p.m.	0.6	0.7	0.
10:00 p.m.	0.7	0.7	0.
11:00 p.m.	1.5	1.6	1.



Halls Bayou Trail at Hopper Road

Location Information				
Location Name	Halls Bayo	Halls Bayou Trail at Hopper Road		
Location Description	Shared-use path along Halls Bayou (parallel to Royal Pine Drive) at Hopper Road			
Jurisdiction	Harris Cou	inty/East Aldine District		
Agency Deployed		Galveston Area Council, Texas Transportation Institute, and uston: Parks and Recreation Department		
GPS Coordinates	29°52'45.4	47"N, 95°20'37.52"W		
Surrounding Land Uses	North	Single-Family Residential		
	South	Single-family Residential		
	East	Single-Family Residential		
	West	Commercial, Single-Family Residential		
What object was device secured to?	Sign Post	Halls Bayou Jogging Trail) South of Hopper Road		
Sidewalk Width	5′			
Buffer Width	Approximately 25' between Halls Bayou Trail and Royal Pine Drive (Varies)			
Street Width	Two-Lane Undivided Roadway			
Parallel Parking	No			
Landscaping or Trees	No			
Sidewalk Pavement Type	Asphalt			
ADA Ramps	No			
Sidewalk Condition	Fair (Some	e Cracking and Edge Deterioration)		
Speed Limit	30 miles p	er hour		
Street Lighting	No			
Street Traffic Volume	N/A			
Transit	Nearby (METRO Bus Stop 450' Southwest at Shady Lane/Warwick Road Intersection)			
Shade	No			
Have counts been collected by H-GAC at this location before?	No			

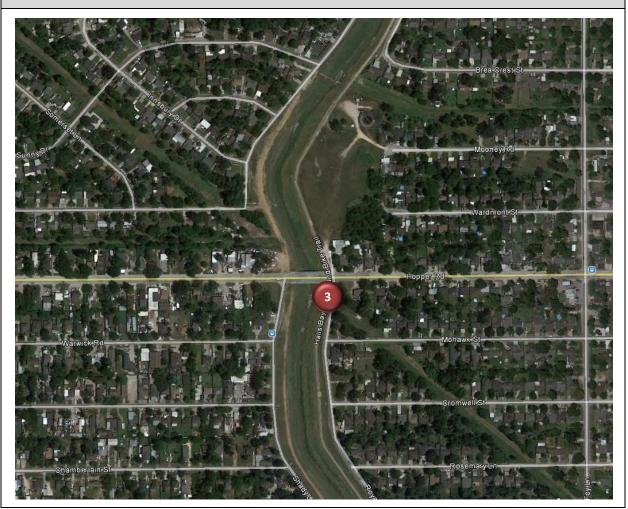
Trends

• Usage tends to be higher on weekdays than during weekends.

• On weekdays, usage is highest in the evening (5:00 p.m. – 6:00 p.m.).

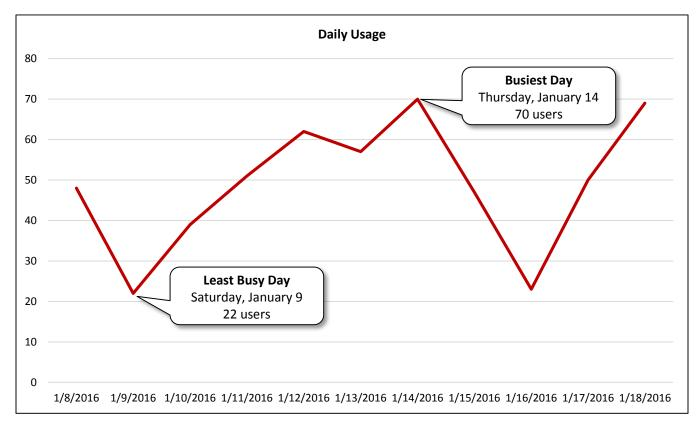
• During weekends, usage remains relatively steady throughout the morning and early afternoon.

Location Information: Map

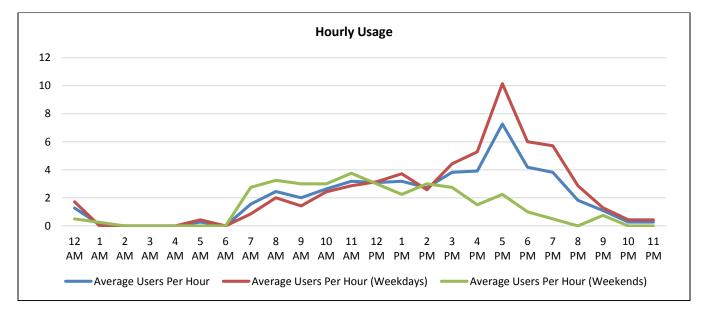




Daily Usage				
Halls Bayou Trail at Hopper Road Select Weather Data*				
Date	Users	High Temperature (°F)	Low Temperature (°F)	Precipitation (inches)
Friday, January 8, 2016	48	68	50	0.06
Saturday, January 9, 2016	22	62	42	Т
Sunday, January 10, 2016	39	52	37	0
Monday, January 11, 2016	51	56	32	0
Tuesday, January 12, 2016	62	62	35	0
Wednesday, January 13, 2016	57	64	36	0
Thursday, January 14, 2016	70	65	44	0
Friday, January 15, 2016	47	72	45	0
Saturday, January 16, 2016	23	60	42	0.17
Sunday, January 17, 2016	50	57	36	0
Monday, January 18, 2016	69	61	36	0
Total	538	Notes		
Average Daily Usage	49	Martin Luther Kin	ig, Jr. Day: January 18,	2016
Average Daily Usage (Weekday)	58			
Average Daily Usage (Weekend)	34			



Hourly Usage Halls Bayou Trail at	t Hopper Road		
Time of Day	Average Users Per Hour	Average Users Per Hour (Weekdays)	Average Users Per Hour (Weekends)
12:00 a.m.	1.3	1.7	0.5
1:00 a.m.	0.1	0.0	0.3
2:00 a.m.	0.0	0.0	0.0
3:00 a.m.	0.0	0.0	0.0
4:00 a.m.	0.0	0.0	0.0
5:00 a.m.	0.3	0.4	0.0
6:00 a.m.	0.0	0.0	0.0
7:00 a.m.	1.5	0.9	2.8
8:00 a.m.	2.5	2.0	3.3
9:00 a.m.	2.0	1.4	3.0
10:00 a.m.	2.6	2.4	3.0
11:00 a.m.	3.2	2.9	3.8
12:00 p.m.	3.1	3.1	3.0
1:00 p.m.	3.2	3.7	2.3
2:00 p.m.	2.7	2.6	3.0
3:00 p.m.	3.8	4.4	2.8
4:00 p.m.	3.9	5.3	1.5
5:00 p.m.	7.3	10.1	2.3
6:00 p.m.	4.2	6.0	1.0
7:00 p.m.	3.8	5.7	0.5
8:00 p.m.	1.8	2.9	0.0
9:00 p.m.	1.1	1.3	0.8
10:00 p.m.	0.3	0.4	0.0
11:00 p.m.	0.3	0.4	0.0



Halls Bayou Pedestrian Bridge at Kowis Street

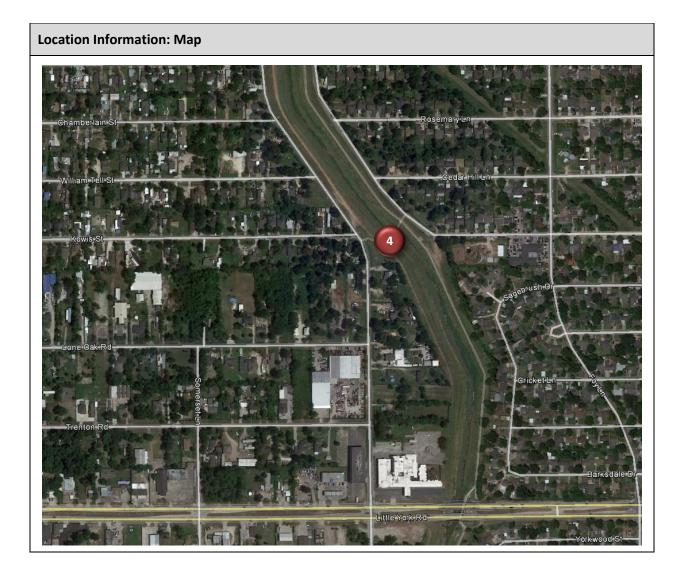
Location Information				
Location Name	Halls Bayo	Halls Bayou Pedestrian Bridge at Kowis Street		
Location Description	Pedestrian bridge across Halls Bayou at Kowis Street			
Jurisdiction	Harris Cou	inty/East Aldine District		
Agency Deployed		Galveston Area Council, Texas Transportation Institute, and uston: Parks and Recreation Department		
GPS Coordinates	29°52'30.5	53"N, 95°20'32.28"W		
Surrounding Land Uses	North	Single-Family Residential		
	South	Single-Family Residential, Commercial, Office		
	East	Water Treatment Facility, Institutional (Church), Single-Family Residential		
	West Single-Family Residential			
What object was device secured to?	Bridge Railing			
Sidewalk Width	5'			
Buffer Width	N/A (Off-Road Pedestrian Facility)			
Street Width	N/A (Off-Road Pedestrian Facility)			
Parallel Parking	N/A (Off-Road Pedestrian Facility)			
Landscaping or Trees	No			
Sidewalk Pavement Type	Concrete			
ADA Ramps	No			
Sidewalk Condition	Fair (Some	e Cracking and Edge Deterioration on Approaches to Bridge)		
Speed Limit	N/A (Off-F	Road Pedestrian Facility)		
Street Lighting	No			
Street Traffic Volume	N/A (Off-Road Pedestrian Facility)			
Transit	No			
Shade	No			
Have counts been collected by H-GAC at this location before?	No			

Trends

• Usage tends to be higher on weekdays than during weekends.

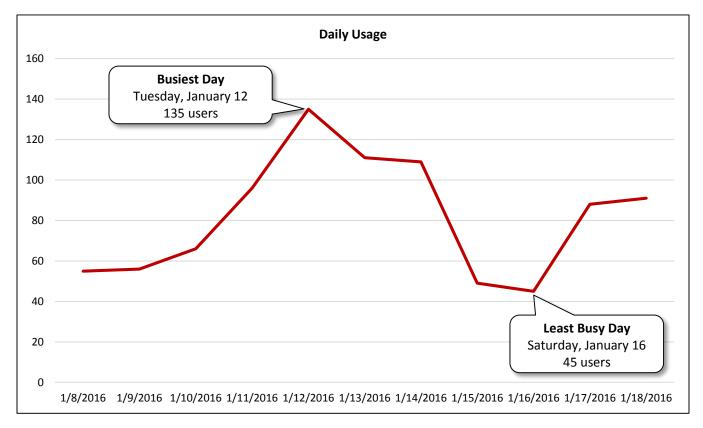
• On weekdays, usage is highest in the evening (5:00 p.m. – 6:00 p.m.).

• During weekends, usage varies throughout the day. Usage is highest in the early morning (2:00 a.m. – 3:00 a.m.) and mid-afternoon (2:00 p.m. – 3:00 p.m.).

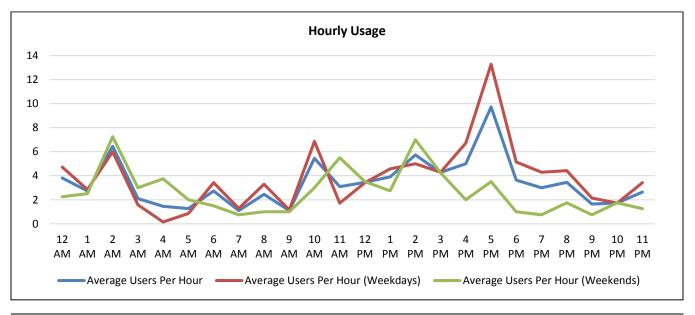


Location Information: Photos integral of the transformation of the transformatio of the transformation of t

Daily Usage Halls Bayou Pedestrian Bridge at Kowis Street				
	Select Weather Data*			
Date	Users	High Temperature (°F)	Low Temperature (°F)	Precipitation (inches)
Friday, January 8, 2016	55	68	50	0.06
Saturday, January 9, 2016	56	62	42	Т
Sunday, January 10, 2016	66	52	37	0
Monday, January 11, 2016	96	56	32	0
Tuesday, January 12, 2016	135	62	35	0
Wednesday, January 13, 2016	111	64	36	0
Thursday, January 14, 2016	109	65	44	0
Friday, January 15, 2016	49	72	45	0
Saturday, January 16, 2016	45	60	42	0.17
Sunday, January 17, 2016	88	57	36	0
Monday, January 18, 2016	91	61	36	0
Total	901	Notes		
Average Daily Usage	82	Martin Luther Kir	ng, Jr. Day: January 18,	2016
Average Daily Usage (Weekday)	92			
Average Daily Usage (Weekend)	64			



Time of Day	Average Users Per Hour	Average Users Per Hour (Weekdays)	Average Users Per Hour (Weekends)
12:00 a.m.	3.8	4.7	2.3
1:00 a.m.	2.7	2.9	2.5
2:00 a.m.	6.5	6.0	7.3
3:00 a.m.	2.1	1.6	3.0
4:00 a.m.	1.5	0.1	3.8
5:00 a.m.	1.3	0.9	2.0
6:00 a.m.	2.7	3.4	1.
7:00 a.m.	1.1	1.3	0.8
8:00 a.m.	2.5	3.3	1.0
9:00 a.m.	1.1	1.1	1.0
10:00 a.m.	5.5	6.9	3.0
11:00 a.m.	3.1	1.7	5.
12:00 p.m.	3.5	3.4	3.
1:00 p.m.	3.9	4.6	2.3
2:00 p.m.	5.7	5.0	7.0
3:00 p.m.	4.3	4.3	4.3
4:00 p.m.	5.0	6.7	2.
5:00 p.m.	9.7	13.3	3.
6:00 p.m.	3.6	5.1	1.0
7:00 p.m.	3.0	4.3	0.
8:00 p.m.	3.5	4.4	1.3
9:00 p.m.	1.6	2.1	0.
10:00 p.m.	1.7	1.7	1.
11:00 p.m.	2.6	3.4	1.



Halls Bayou Trail at Little York Road (Road Access)

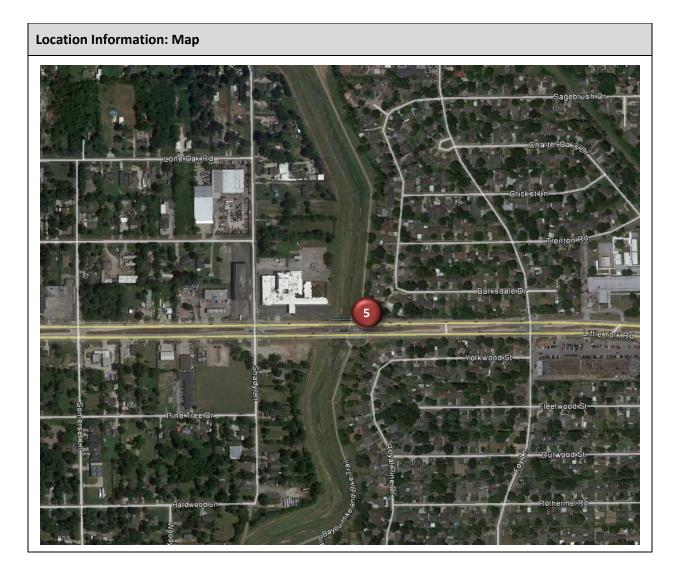
Location Information				
Location Name	Halls Bayo	Halls Bayou Trail at Little York Road (Road Access)		
Location Description	Shared-use path connecting sidewalk along Little York Road Westbound with Halls Bayou Trail			
Jurisdiction	City of Ho	uston		
Agency Deployed		Galveston Area Council, Texas Transportation Institute, and uston: Parks and Recreation Department		
GPS Coordinates	29°52'16.4	41"N, 95°20'26.95"W		
Surrounding Land Uses	North	Single-Family Residential		
	South	Single-Family Residential		
	East	Single-Family Residential, Commercial, Institutional (Scarborough Elementary School)		
	West Commercial, Office, Single-Family Residential			
What object was device secured to?	Gate Post North of Little York Road			
Sidewalk Width	6'			
Buffer Width	N/A (Off-Road Shared-Use Path)			
Street Width	N/A (Off-Road Shared-Use Path)			
Parallel Parking	N/A (Off-Road Shared-Use Path)			
Landscaping or Trees	No			
Sidewalk Pavement Type	Asphalt			
ADA Ramps	No			
Sidewalk Condition	Poor (Maj	or Cracking and Edge Deterioration)		
Speed Limit	N/A (Off-F	Road Shared-Use Path)		
Street Lighting	No			
Street Traffic Volume	N/A (Off-Road Shared-Use Path)			
Transit	Nearby (METRO Bus Stop 400' West at Little York Road/Shady Lane Intersection)			
Shade	No			
Have counts been collected by H-GAC at this location before?	No			

Trends

• Usage tends to be higher on weekdays than during weekends.

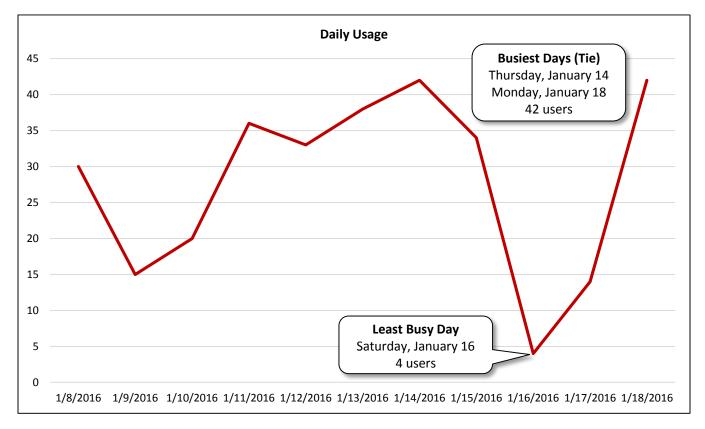
• On weekdays, usage generally increases as the day progresses, peaking in the late afternoon (3:00 p.m. – 6:00 p.m.).

• During weekends, usage peaks in the late afternoon (3:00 p.m. – 4:00 p.m.).

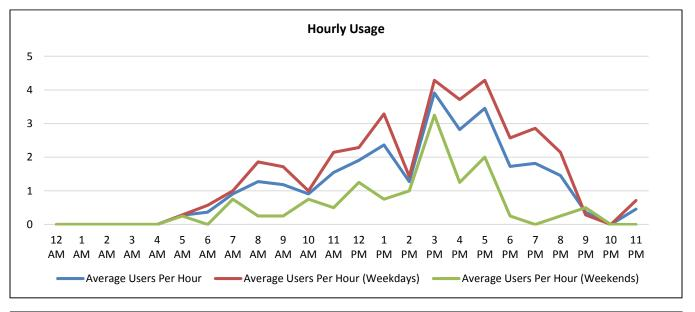




Daily Usage Halls Bayou Trail at Little York Road (Road Access)				
		Select Weather Data*		
Date	Users	High Temperature (°F)	Low Temperature (°F)	Precipitation (inches)
Friday, January 8, 2016	30	68	50	0.06
Saturday, January 9, 2016	15	62	42	Т
Sunday, January 10, 2016	20	52	37	0
Monday, January 11, 2016	36	56	32	0
Tuesday, January 12, 2016	33	62	35	0
Wednesday, January 13, 2016	38	64	36	0
Thursday, January 14, 2016	42	65	44	0
Friday, January 15, 2016	34	72	45	0
Saturday, January 16, 2016	4	60	42	0.17
Sunday, January 17, 2016	14	57	36	0
Monday, January 18, 2016	42	61	36	0
Total	308	Notes		
Average Daily Usage	28	Martin Luther Kir	ng, Jr. Day: January 18,	2016
Average Daily Usage (Weekday)	36			
Average Daily Usage (Weekend)	13			



Time of Day	Average Users Per Hour	Average Users Per Hour (Weekdays)	Average Users Per Hour (Weekends)
12:00 a.m.	0.0	0.0	0.0
1:00 a.m.	0.0	0.0	0.0
2:00 a.m.	0.0	0.0	0.0
3:00 a.m.	0.0	0.0	0.0
4:00 a.m.	0.0	0.0	0.0
5:00 a.m.	0.3	0.3	0.3
6:00 a.m.	0.4	0.6	0.0
7:00 a.m.	0.9	1.0	0.8
8:00 a.m.	1.3	1.9	0.3
9:00 a.m.	1.2	1.7	0.3
10:00 a.m.	0.9	1.0	0.8
11:00 a.m.	1.5	2.1	0.5
12:00 p.m.	1.9	2.3	1.3
1:00 p.m.	2.4	3.3	0.8
2:00 p.m.	1.3	1.4	1.0
3:00 p.m.	3.9	4.3	3.3
4:00 p.m.	2.8	3.7	1.3
5:00 p.m.	3.5	4.3	2.0
6:00 p.m.	1.7	2.6	0.3
7:00 p.m.	1.8	2.9	0.0
8:00 p.m.	1.5	2.1	0.3
9:00 p.m.	0.4	0.3	0.5
10:00 p.m.	0.0	0.0	0.0
11:00 p.m.	0.5	0.7	0.0



Houston-Galveston Area Council

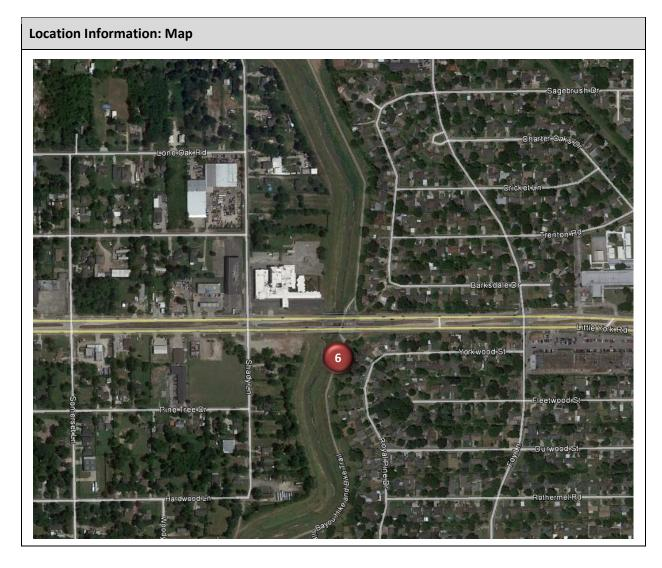
Halls Bayou Trail at Little York Road

Location Information				
Location Name	Halls Ba	Halls Bayou Trail at Little York Road		
Location Description	Shared-	Shared-use path along Halls Bayou at Little York Road		
Jurisdiction	City of H	louston		
Agency Deployed	Houstor	n-Galveston Area Council, Texas Transportation Institute, and		
	City of ⊦	Iouston: Parks and Recreation Department		
GPS Coordinates	29°52'14	4.03"N, 95°20'28.10"W		
Surrounding Land Uses	North	Single-Family Residential		
	South	Single-Family Residential		
	East	Single-Family Residential, Commercial,		
		Institutional (Scarborough Elementary School)		
	West	Commercial, Office, Single-Family Residential		
What object was device secured to?	-	t (Trail for Joggers and Walkers Only/No Motorized Vehicles)		
	South of Little York Road			
Sidewalk Width	6'			
Buffer Width	N/A (Off-Road Shared-Use Path)			
Street Width	N/A (Off-Road Shared-Use Path)			
Parallel Parking	N/A (Off-Road Shared-Use Path)			
Landscaping or Trees	No			
Sidewalk Pavement Type	Asphalt			
ADA Ramps	No			
Sidewalk Condition	Poor			
	(Major (Cracking, Edge Deterioration, and Vegetation Growing in Cracks)		
Speed Limit	N/A (Of	f-Road Shared-Use Path)		
Street Lighting	No			
Street Traffic Volume	N/A (Off-Road Shared-Use Path)			
Transit	Nearby			
		Bus Stop 400' West at Little York Road/Shady Lane Intersection)		
Shade	No			
Have counts been collected by H-GAC at this location before?	No			

Trends

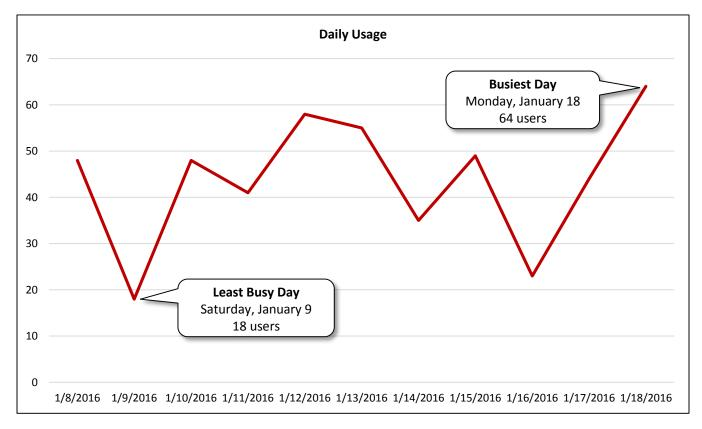
• Usage tends to be higher on weekdays than during weekends.

- On weekdays, usage peaks in the early afternoon (12:00 p.m. 2:00 p.m.) and evening (5:00 p.m. 6:00 p.m.).
- During weekends, usage varies throughout the day. Usage is highest in the morning (7:00 a.m. 8:00 a.m.).

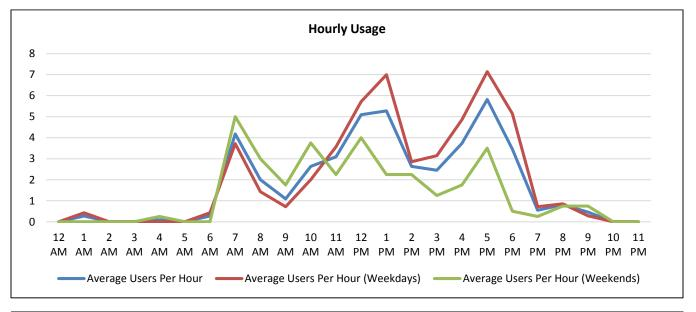


Location Information: PhotosImage 11: Halls Bayou Trail Facing NorthImage 12: Halls Bayou Trail Facing South

Daily Usage Halls Bayou Trail at Little York Road				
		Select Weather Data*		
Date	Users	High Temperature (°F)	Low Temperature (°F)	Precipitation (inches)
Friday, January 8, 2016	48	68	50	0.06
Saturday, January 9, 2016	18	62	42	Т
Sunday, January 10, 2016	48	52	37	0
Monday, January 11, 2016	41	56	32	0
Tuesday, January 12, 2016	58	62	35	0
Wednesday, January 13, 2016	55	64	36	0
Thursday, January 14, 2016	35	65	44	0
Friday, January 15, 2016	49	72	45	0
Saturday, January 16, 2016	23	60	42	0.17
Sunday, January 17, 2016	44	57	36	0
Monday, January 18, 2016	64	61	36	0
Total	483	Notes		
Average Daily Usage	44	Martin Luther Kir	ng, Jr. Day: January 18,	2016
Average Daily Usage (Weekday)	50			
Average Daily Usage (Weekend)	33			



Hourly Usage Halls Bayou Trail at	t Little York Road		
Time of Day	Average Users Per Hour	Average Users Per Hour (Weekdays)	Average Users Per Hour (Weekends)
12:00 a.m.	0.0	0.0	0.0
1:00 a.m.	0.3	0.4	0.0
2:00 a.m.	0.0	0.0	0.0
3:00 a.m.	0.0	0.0	0.0
4:00 a.m.	0.1	0.0	0.3
5:00 a.m.	0.0	0.0	0.0
6:00 a.m.	0.3	0.4	0.0
7:00 a.m.	4.2	3.7	5.0
8:00 a.m.	2.0	1.4	3.0
9:00 a.m.	1.1	0.7	1.8
10:00 a.m.	2.6	2.0	3.8
11:00 a.m.	3.1	3.6	2.3
12:00 p.m.	5.1	5.7	4.0
1:00 p.m.	5.3	7.0	2.3
2:00 p.m.	2.6	2.9	2.3
3:00 p.m.	2.5	3.1	1.3
4:00 p.m.	3.7	4.9	1.8
5:00 p.m.	5.8	7.1	3.5
6:00 p.m.	3.5	5.1	0.5
7:00 p.m.	0.5	0.7	0.3
8:00 p.m.	0.8	0.9	0.8
9:00 p.m.	0.5	0.3	0.8
10:00 p.m.	0.0	0.0	0.0
11:00 p.m.	0.0	0.0	0.0



Halls Bayou Trail at Bentley Street

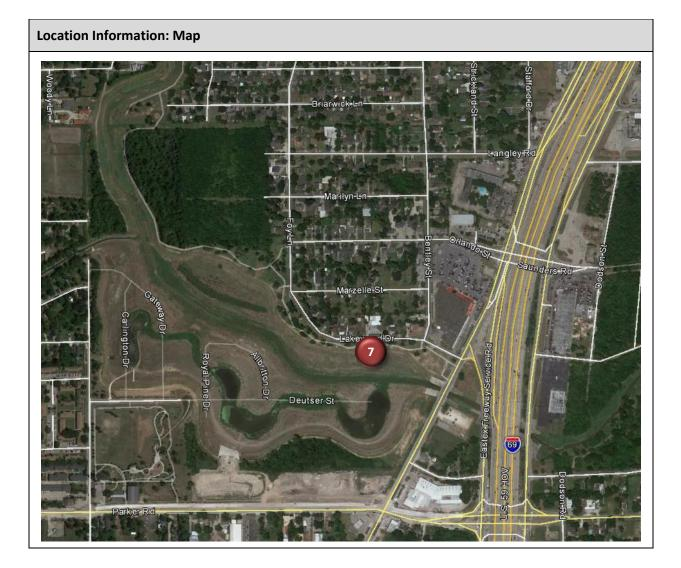
Location Information			
Location Name	Halls Bayou Trail at Bentley Street		
Location Description	Shared-use path along Halls Bayou (parallel to Lakewood Drive) near the intersection of Bentley Street and Lakewood Drive		
Jurisdiction	City of Ho	puston	
Agency Deployed		Galveston Area Council, Texas Transportation Institute, and puston: Parks and Recreation Department	
GPS Coordinates	29°51'46	.38"N, 95°20'12.03"W	
Surrounding Land Uses	North	Single-Family Residential, Commercial/Retail	
	South	Vacant Land/Detention Area	
	East	Commercial/Retail	
	West	Single-Family Residential, Mary Withers Park	
What object was device secured to?	Utility Po	le West of Bentley Street/Lakewood Drive Intersection	
Sidewalk Width	8′		
Buffer Width	Approximately 20' between Halls Bayou Trail and Lakewood Drive (Varies)		
Street Width	Two-Lane Undivided Roadway		
Parallel Parking	No		
Landscaping or Trees	Yes		
Sidewalk Pavement Type	Concrete		
ADA Ramps	Yes		
Sidewalk Condition	Good		
Speed Limit	30 miles	per hour	
Street Lighting	Yes		
Street Traffic Volume	Not Available		
Transit	Nearby (METRO Bus Stop 700' East at Lakewood Drive/Jensen Drive Intersection)		
Shade	No		
Have counts been collected by H-GAC at this location before?	No		

Trends

• Usage tends to be higher on weekdays than during weekends.

On weekdays, usage is highest in the early afternoon (12:00 p.m. – 2:00 p.m.) and evening (5:00 p.m. – 6:00 p.m.).

During weekends, usage is highest in the morning (8:00 a.m. – 9:00 a.m.) and late afternoon (3:00 p.m. – 4:00 p.m.).

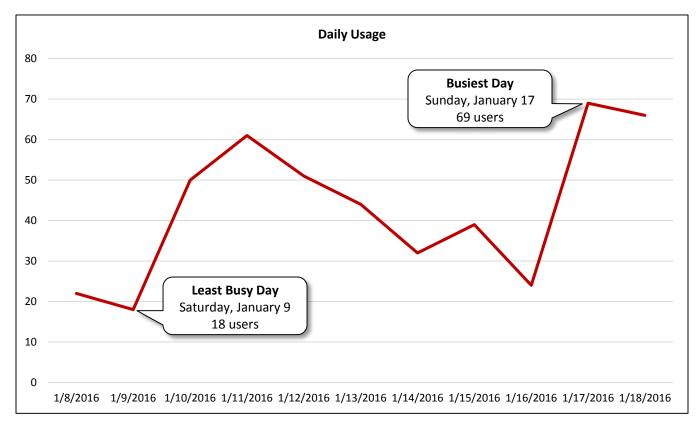




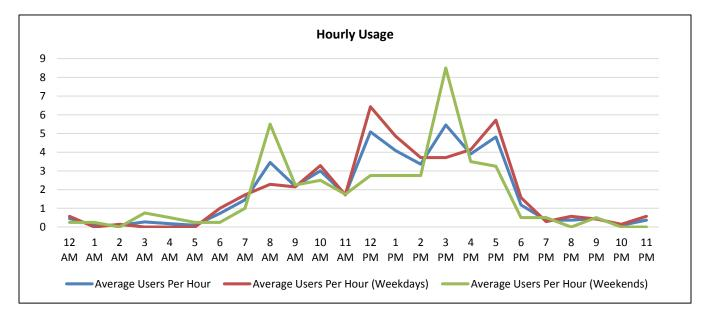
Daily Usage				
		Select Weather Data*		
Date	Users	High Temperature (°F)	Low Temperature (°F)	Precipitation (inches)
Friday, January 8, 2016	22	68	50	0.06
Saturday, January 9, 2016	18	62	42	Т
Sunday, January 10, 2016	50	52	37	0
Monday, January 11, 2016	61	56	32	0
Tuesday, January 12, 2016	51	62	35	0
Wednesday, January 13, 2016	44	64	36	0
Thursday, January 14, 2016	32	65	44	0
Friday, January 15, 2016	39	72	45	0
Saturday, January 16, 2016	24	60	42	0.17
Sunday, January 17, 2016	69	57	36	0
Monday, January 18, 2016	66	61	36	0

Total	476
Average Daily Usage	43
Average Daily Usage (Weekday)	45
Average Daily Usage (Weekend)	40

Martin Luther King, Jr. Day: January 18, 2016



Hourly Usage							
Time of Day	Average Users Per Hour	Average Users Per Hour (Weekdays)	Average Users Per Hour (Weekends)				
12:00 a.m.	0.5	0.6	0.3				
1:00 a.m.	0.1	0.0	0.3				
2:00 a.m.	0.1	0.1	0.0				
3:00 a.m.	0.3	0.0	0.8				
4:00 a.m.	0.2	0.0	0.5				
5:00 a.m.	0.1	0.0	0.3				
6:00 a.m.	0.7	1.0	0.3				
7:00 a.m.	1.5	1.7	1.0				
8:00 a.m.	3.5	2.3	5.5				
9:00 a.m.	2.2	2.1	2.3				
10:00 a.m.	3.0	3.3	2.5				
11:00 a.m.	1.7	1.7	1.8				
12:00 p.m.	5.1	6.4	2.8				
1:00 p.m.	4.1	4.9	2.8				
2:00 p.m.	3.4	3.7	2.8				
3:00 p.m.	5.5	3.7	8.5				
4:00 p.m.	3.9	4.1	3.5				
5:00 p.m.	4.8	5.7	3.3				
6:00 p.m.	1.2	1.6	0.5				
7:00 p.m.	0.4	0.3	0.5				
8:00 p.m.	0.4	0.6	0.0				
9:00 p.m.	0.5	0.4	0.5				
10:00 p.m.	0.1	0.1	0.0				
11:00 p.m.	0.4	0.6	0.0				



Counter A

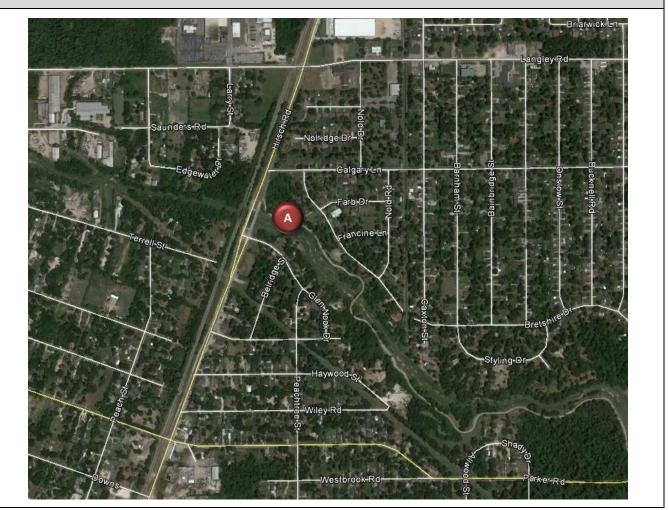
Halls Bayou Trail at Hirsch Road

Location Information				
Location Name	Halls Bayou Trail at Hirsch Road			
Location Description	Shared-use path along Halls Bayou at Hirsch Road			
Jurisdiction	City of Houston			
Agency Deployed	Houston-Galveston Area Council, Texas Transportation Institute, and City of Houston: Parks and Recreation Department			
GPS Coordinates	29°51'46.47"N, 95°19'2.42"W			
Surrounding Land Uses	North	Vacant Land, Single-Family Residential		
	South	Vacant Land, Single-Family Residential		
	East	Vacant Land, Single-Family Residential		
	West	Vacant Land, Single-Family Residential		
What object was device secured to?	Railing along Shared-Use Path East of Hirsch Road			
Sidewalk Width	10'			
Buffer Width	N/A (Off-Road Shared-Use Path)			
Street Width	N/A (Off-Road Shared-Use Path)			
Parallel Parking	N/A (Off-Road Shared-Use Path)			
Landscaping or Trees	Yes			
Sidewalk Pavement Type	Concrete			
ADA Ramps	Yes			
Sidewalk Condition	Good			
Speed Limit	N/A (Off-Road Shared-Use Path)			
Street Lighting	No			
Street Traffic Volume	N/A (Off-Road Shared-Use Path)			
Transit	Nearby (METRO Bus Stop 550' north at Hirsch Road/Calgary Lane Intersection)			
Shade	Intermittent Shade			
Have counts been collected by H-GAC at this location before?	Νο			

Notes

Counter A malfunctioned and did not collect data during the deployment period.







Counter B

Halls Bayou Trail at Parker Road

Location Information					
Location Name	Halls Bayou Trail at Parker Road				
Location Description	Shared-use path along Halls Bayou at Parker Road				
Jurisdiction	City of Houston				
Agency Deployed	Houston-Galveston Area Council, Texas Transportation Institute, and City of Houston: Parks and Recreation Department				
GPS Coordinates	29°51'22.61"N, 95°18'21.70"W				
Surrounding Land Uses	North	Vacant Land			
	South	Vacant Land, Tidwell Park			
	East	Vacant Land, Single-Family Residential, Commercial/Retail			
	West	Vacant Land, Single-Family Residential			
What object was device secured to?	Railing along Shared-Use Path West of Parker Road				
Sidewalk Width	10'				
Buffer Width	N/A (Off-Road Shared-Use Path)				
Street Width	N/A (Off-Road Shared-Use Path)				
Parallel Parking	N/A (Off-Road Shared-Use Path)				
Landscaping or Trees Yes					
Sidewalk Pavement Type	Pavement Type Concrete				
ADA Ramps	Yes				
Sidewalk Condition	Good				
Speed Limit	N/A (Off-Road Shared-Use Path)				
Street Lighting	No				
Street Traffic Volume	N/A (Off-Road Shared-Use Path)				
Transit	No				
Shade	Yes				
Have counts been collected by H-GAC at this location before?	No				

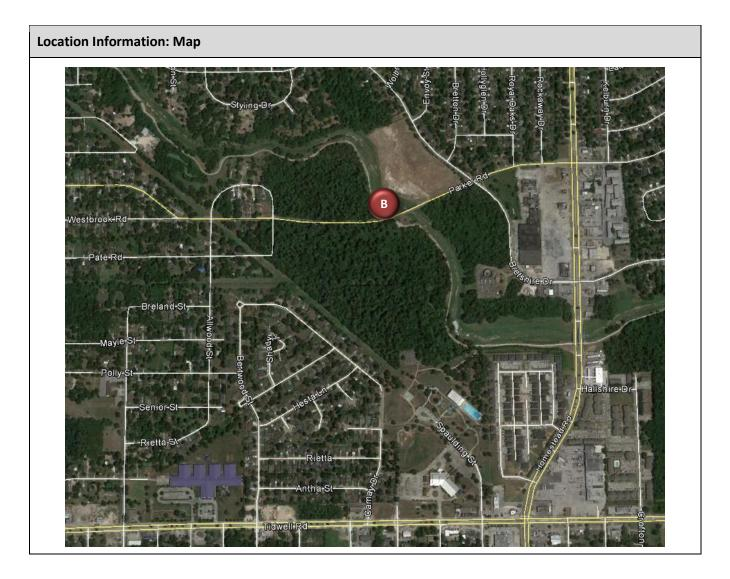
Trends

• Overall, pedestrian/bicycle usage is low at this location.

• Usage tends to be higher during weekends than on weekdays.

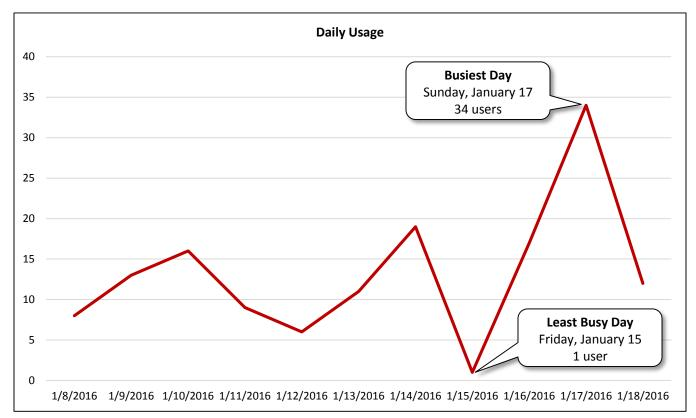
• On weekdays, usage is highest in the late afternoon (4:00 p.m. – 5:00 p.m.).

• During weekends, usage is highest in the evening (5:00 p.m. – 6:00 p.m.).

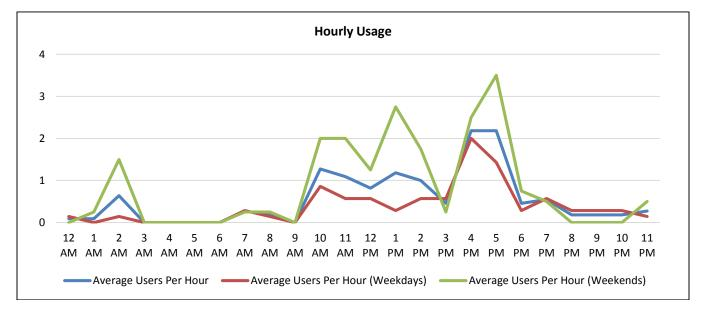


Location Information: PhotosImage 17: Halls Bayou Trail Facing EastImage 18: Halls Bayou Trail Facing West

Daily Usage Halls Bayou Trail at Parker Road							
	Users	Select Weather Data*					
Date		High Temperature (°F)	Low Temperature (°F)	Precipitation (inches)			
Friday, January 8, 2016	8	68	50	0.06			
Saturday, January 9, 2016	13	62	42	Т			
Sunday, January 10, 2016	16	52	37	0			
Monday, January 11, 2016	9	56	32	0			
Tuesday, January 12, 2016	6	62	35	0			
Wednesday, January 13, 2016	11	64	36	0			
Thursday, January 14, 2016	19	65	44	0			
Friday, January 15, 2016	1	72	45	0			
Saturday, January 16, 2016	17	60	42	0.17			
Sunday, January 17, 2016	34	57	36	0			
Monday, January 18, 2016	12	61	36	0			
Total	146	Notes					
Average Daily Usage	13	Martin Luther Kin	Martin Luther King, Jr. Day: January 18, 2016				
Average Daily Usage (Weekday)	9						
Average Daily Usage (Weekend)	20						



Halls Bayou Trail a	t Parker Road		
Time of Day	Average Users Per Hour	Average Users Per Hour (Weekdays)	Average Users Per Hour (Weekends)
12:00 a.m.	0.1	0.1	0.0
1:00 a.m.	0.1	0.0	0.3
2:00 a.m.	0.6	0.1	1.5
3:00 a.m.	0.0	0.0	0.0
4:00 a.m.	0.0	0.0	0.0
5:00 a.m.	0.0	0.0	0.0
6:00 a.m.	0.0	0.0	0.0
7:00 a.m.	0.3	0.3	0.3
8:00 a.m.	0.2	0.1	0.3
9:00 a.m.	0.0	0.0	0.0
10:00 a.m.	1.3	0.9	2.0
11:00 a.m.	1.1	0.6	2.0
12:00 p.m.	0.8	0.6	1.3
1:00 p.m.	1.2	0.3	2.8
2:00 p.m.	1.0	0.6	1.8
3:00 p.m.	0.5	0.6	0.3
4:00 p.m.	2.2	2.0	2.5
5:00 p.m.	2.2	1.4	3.5
6:00 p.m.	0.5	0.3	0.8
7:00 p.m.	0.5	0.6	0.5
8:00 p.m.	0.2	0.3	0.0
9:00 p.m.	0.2	0.3	0.0
10:00 p.m.	0.2	0.3	0.0
11:00 p.m.	0.3	0.1	0.5



Counter C

Halls Bayou Trail at Homestead Road

Location Information				
Location Name	Halls Bayc	Halls Bayou Trail at Homestead Road		
Location Description	Shared-use path along Halls Bayou at Homestead Road			
Jurisdiction	City of Ho	uston		
Agency Deployed	Houston-Galveston Area Council, Texas Transportation Institute, and City of Houston: Parks and Recreation Department			
GPS Coordinates	29°51'10.0	51"N, 95°18'0.33"W		
Surrounding Land Uses	North	Commercial/Retail, Single-Family Residential		
	South	Commercial/Retail, Multi-Family Residential		
	East	Vacant Land, Institutional (Forest Brook Middle School), Single-Family Residential		
	West	Multi-Family Residential, Tidwell Park, Vacant Land		
What object was device secured to?	Railing alc	ng Shared-Use Path under Homestead Road Overpass		
Sidewalk Width	10'			
Buffer Width	N/A (Off-Road Shared-Use Path)			
Street Width	N/A (Off-Road Shared-Use Path)			
Parallel Parking	N/A (Off-F	Road Shared-Use Path)		
Landscaping or Trees	Yes			
Sidewalk Pavement Type	Concrete			
ADA Ramps	Yes			
Sidewalk Condition	Good			
Speed Limit	N/A (Off-F	Road Shared-Use Path)		
Street Lighting	No			
Street Traffic Volume	N/A (Off-Road Shared-Use Path)			
Transit	No			
Shade	Intermittent Shade			
Have counts been collected by H-GAC at this location before?	No			

Trends

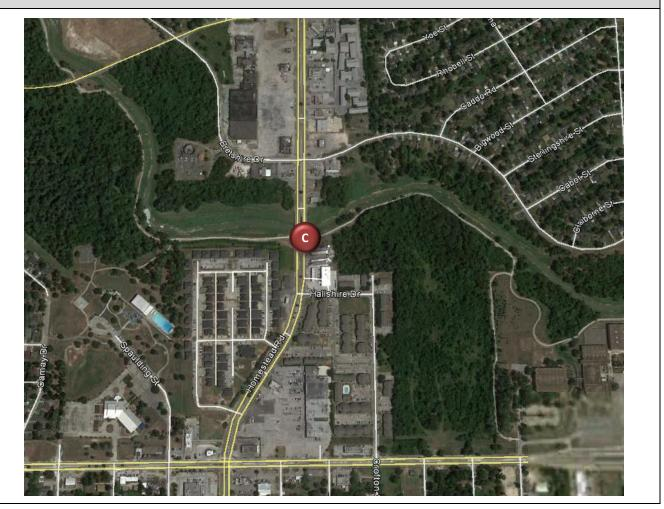
• Overall, pedestrian/bicycle usage is low at this location.

• On average, the number of users is similar on weekdays as it is during weekends.

• On weekdays, usage peaks in the late afternoon (3:00 p.m. – 4:00 p.m.).

• During weekends, usage peaks in the evening (5:00 p.m. – 6:00 p.m.).

Location Information: Map



Location Information: Photos



Image 19: Halls Bayou Trail Facing East


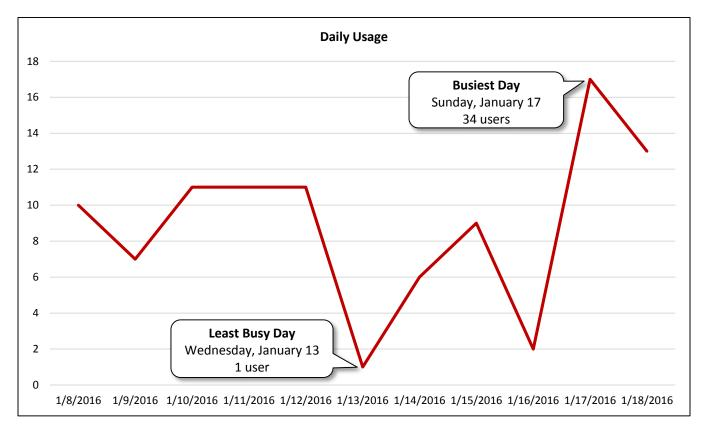
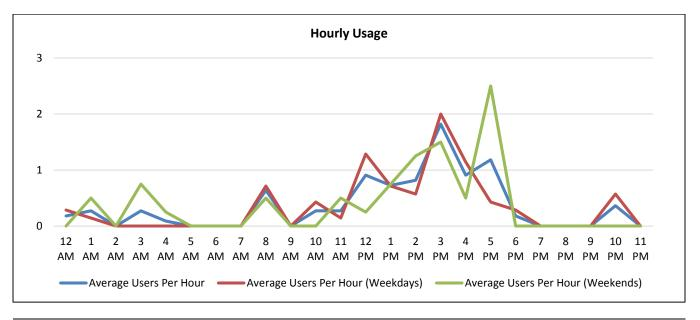


Image 20: Halls Bayou Trail Facing West

Daily Usage				
Halls Bayou Trail at Homestead Road		Select Weather Data*		
Date	Users	High Temperature (°F)	Low Temperature (°F)	Precipitation (inches)
Friday, January 8, 2016	10	68	50	0.06
Saturday, January 9, 2016	7	62	42	Т
Sunday, January 10, 2016	11	52	37	0
Monday, January 11, 2016	11	56	32	0
Tuesday, January 12, 2016	11	62	35	0
Wednesday, January 13, 2016	1	64	36	0
Thursday, January 14, 2016	6	65	44	0
Friday, January 15, 2016	9	72	45	0
Saturday, January 16, 2016	2	60	42	0.17
Sunday, January 17, 2016	17	57	36	0
Monday, January 18, 2016	13	61	36	0
Total	98	Notes		
Average Daily Usage	9	Martin Luther King, Jr. Day: January 18, 2016		2016
Average Daily Usage (Weekday)	9			
Average Daily Usage (Weekend)	9			



Halls Bayou Trail at Time of Day	Average Users Per Hour	Average Users Per Hour (Weekdays)	Average Users Per Hour (Weekends)	
12:00 a.m.	0.2	0.3	0.0	
1:00 a.m.	0.3	0.1	0.5	
2:00 a.m.	0.0	0.0	0.0	
3:00 a.m.	0.3	0.0	0.8	
4:00 a.m.	0.1	0.0	0.3	
5:00 a.m.	0.0	0.0	0.0	
6:00 a.m.	0.0	0.0	0.0	
7:00 a.m.	0.0	0.0	0.0	
8:00 a.m.	0.6	0.7	0.5	
9:00 a.m.	0.0	0.0	0.0	
10:00 a.m.	0.3	0.4	0.0	
11:00 a.m.	0.3	0.1	0.5	
12:00 p.m.	0.9	1.3	0.3	
1:00 p.m.	0.7	0.7	0.8	
2:00 p.m.	0.8	0.6	1.3	
3:00 p.m.	1.8	2.0	1.5	
4:00 p.m.	0.9	1.1	0.5	
5:00 p.m.	1.2	0.4	2.5	
6:00 p.m.	0.2	0.3	0.0	
7:00 p.m.	0.0	0.0	0.0	
8:00 p.m.	0.0	0.0	0.0	
9:00 p.m.	0.0	0.0	0.0	
10:00 p.m.	0.4	0.6	0.0	
11:00 p.m.	0.0	0.0	0.0	



Counter D

Halls Bayou Trail Spur at Forest Brook Middle School

Location Information			
Location Name	Halls Bayou Trail Spur at Forest Brook Middle School		
Location Description	Shared-use path connecting Forest Brook Middle School to Halls Bayou Trail		
Jurisdiction	City of Ho	uston	
Agency Deployed		Galveston Area Council, Texas Transportation Institute, and uston: Parks and Recreation Department	
GPS Coordinates	29°50'55.9	95"N, 95°17'44.73"W	
Surrounding Land Uses	North	Vacant Land, Single-Family Residential	
	South	Single-Family Residential, Institutional (Church)	
	East	Institutional (Forest Brook Middle School), Vacant Land	
	West	Vacant Land, Multi-Family Residential	
What object was device secured to?	Sign Post	(End Bicycle Route)	
Sidewalk Width	10'		
Buffer Width	N/A (Off-Road Shared-Use Path)		
Street Width	N/A (Off-Road Shared-Use Path)		
Parallel Parking	N/A (Off-Road Shared-Use Path)		
Landscaping or Trees	Yes		
Sidewalk Pavement Type	Concrete		
ADA Ramps	Yes		
Sidewalk Condition	Good		
Speed Limit	N/A (Off-F	Road Shared-Use Path)	
Street Lighting	No		
Street Traffic Volume	N/A (Off-Road Shared-Use Path)		
Transit	Nearby (METRO Bus Stop 150' South at Tidwell Road/Sherbourne Street Intersection)		
Shade	Intermittent Shade		
Have counts been collected by H-GAC at this location before?	No		

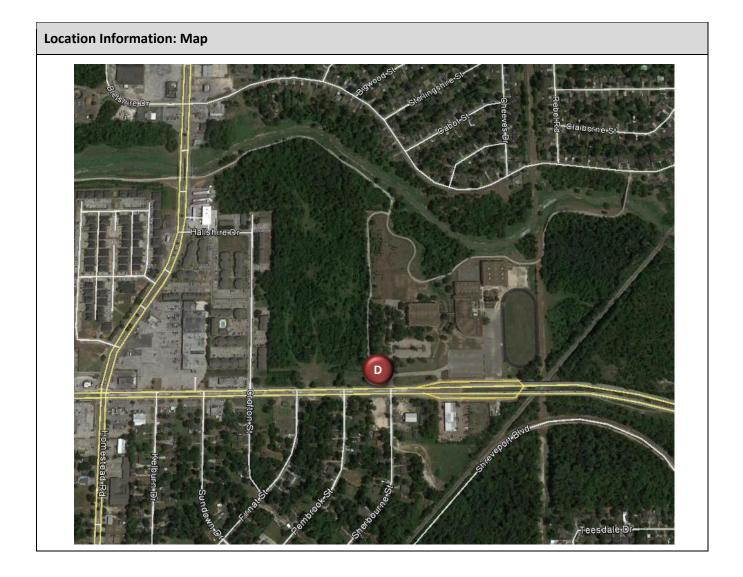
Trends

• Overall, pedestrian/bicycle usage is low at this location.

• Usage tends to be higher on weekdays than during weekends.

• During weekends, there is very little usage. Over two weekends, only three users passed the counter.

• On weekdays, usage is highest midday (12:00 p.m. – 1:00 p.m.).



Location Information: Photos

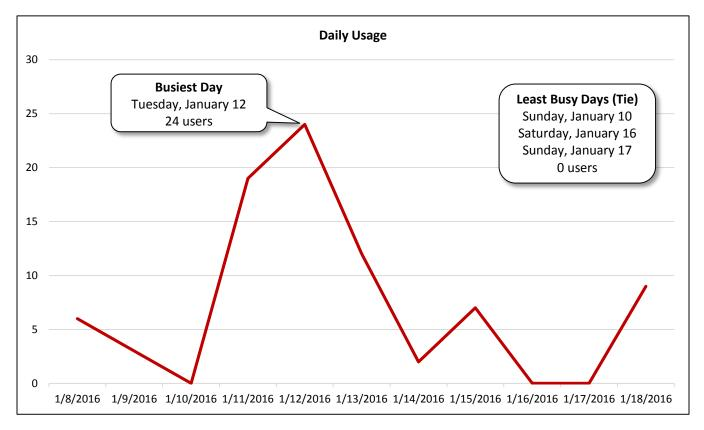


Image 21: Spur to Halls Bayou Trail Facing East

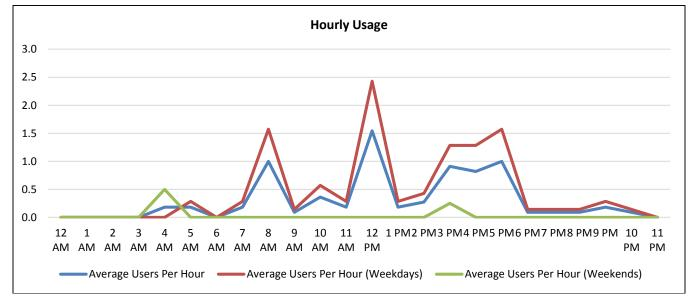


Image 22: Spur to Halls Bayou Trail Facing West

Daily Usage Halls Bayou Trail Spur at Forest Brook Middle School				
		Select Weather Data*		
Date	Users	High Temperature (°F)	Low Temperature (°F)	Precipitation (inches)
Friday, January 8, 2016	6	68	50	0.06
Saturday, January 9, 2016	3	62	42	Т
Sunday, January 10, 2016	0	52	37	0
Monday, January 11, 2016	19	56	32	0
Tuesday, January 12, 2016	24	62	35	0
Wednesday, January 13, 2016	12	64	36	0
Thursday, January 14, 2016	2	65	44	0
Friday, January 15, 2016	7	72	45	0
Saturday, January 16, 2016	0	60	42	0.17
Sunday, January 17, 2016	0	57	36	0
Monday, January 18, 2016	9	61	36	0
Total	82	Notes		
Average Daily Usage	7	Martin Luther King, Jr. Day: January 18, 2016		2016
Average Daily Usage (Weekday)	11			
Average Daily Usage (Weekend)	1			



Time of Day	Average Users Per Hour	Average Users Per Hour (Weekdays)	Average Users Per Hour (Weekends)	
12:00 a.m.	0.0	0.0	0.0	
1:00 a.m.	0.0	0.0	0.0	
2:00 a.m.	0.0	0.0	0.0	
3:00 a.m.	0.0	0.0	0.0	
4:00 a.m.	0.2	0.0	0.5	
5:00 a.m.	0.2	0.3	0.0	
6:00 a.m.	0.0	0.0	0.0	
7:00 a.m.	0.2	0.3	0.0	
8:00 a.m.	1.0	1.6	0.0	
9:00 a.m.	0.1	0.1	0.0	
10:00 a.m.	0.4	0.6	0.0	
11:00 a.m.	0.2	0.3	0.0	
12:00 p.m.	1.5	2.4	0.0	
1:00 p.m.	0.2	0.3	0.0	
2:00 p.m.	0.3	0.4	0.0	
3:00 p.m.	0.9	1.3	0.3	
4:00 p.m.	0.8	1.3	0.0	
5:00 p.m.	1.0	1.6	0.0	
6:00 p.m.	0.1	0.1	0.0	
7:00 p.m.	0.1	0.1	0.0	
8:00 p.m.	0.1	0.1	0.0	
9:00 p.m.	0.2	0.3	0.0	
10:00 p.m.	0.1	0.1	0.0	
11:00 p.m.	0.0	0.0	0.0	



Counter E Halls Bayou Trail at Bretshire Drive

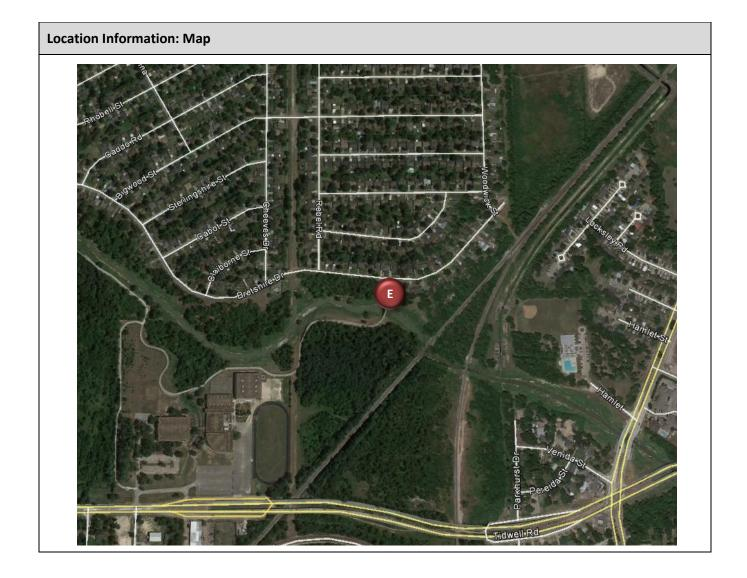
Location Information				
Location Name	Halls Bayo	Halls Bayou Trail at Bretshire Drive		
Location Description	Shared-use path along Halls Bayou at Bretshire Drive east of Rebel Road			
Jurisdiction	City of Ho	uston		
Agency Deployed	Houston-Galveston Area Council, Texas Transportation Institute, and City of Houston: Parks and Recreation Department			
GPS Coordinates	29°51'9.13	3"N, 95°17'23.87"W		
Surrounding Land Uses	North	Single-Family Residential		
	South	Vacant Land, Institutional (Forest Brook Middle School)		
	East	Single-Family Residential		
	West	Single-Family Residential		
What object was device secured to?	Bridge Rai	ling		
Sidewalk Width	16'			
Buffer Width	N/A (Off-Road Shared-Use Path)			
Street Width	N/A (Off-Road Shared-Use Path)			
Parallel Parking	N/A (Off-Road Shared-Use Path)			
Landscaping or Trees	Yes			
Sidewalk Pavement Type	Concrete			
ADA Ramps	Yes			
Sidewalk Condition	Good			
Speed Limit	N/A (Off-F	Road Shared-Use Path)		
Street Lighting	No			
Street Traffic Volume	N/A (Off-Road Shared-Use Path)			
Transit	No			
Shade	No			
Have counts been collected by H-GAC at this location before?	No			

Trends

• On average, the number of users is similar on weekdays as it is during weekends.

• On weekdays, usage is highest in the late afternoon (4:00 p.m. – 6:00 p.m.).

• During weekends, usage peaks mid-day (10:00 a.m. – 1:00 p.m.).



Location Information: Photos

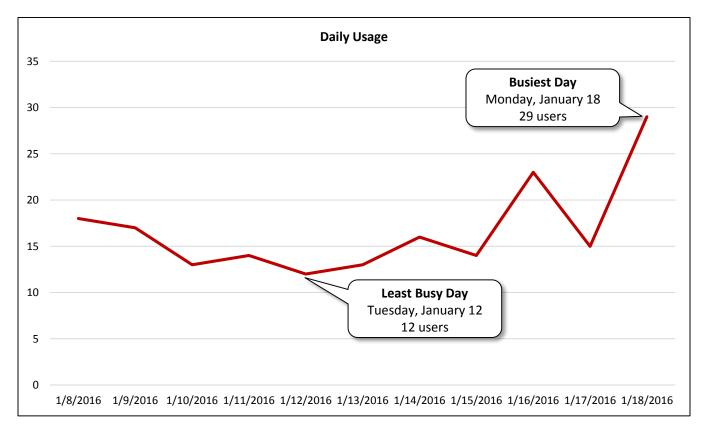


Image 23: Halls Bayou Trail Facing East

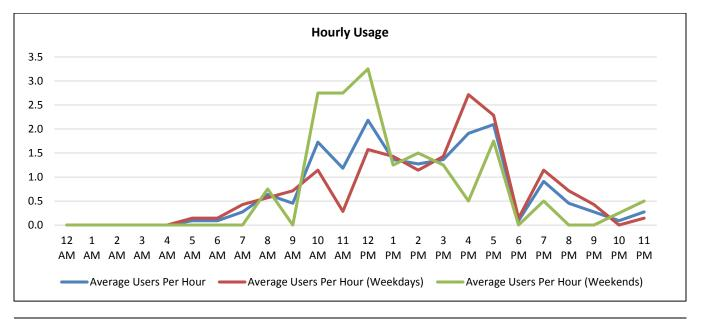


Image 24: Halls Bayou Trail Facing West

Daily Usage Halls Bayou Trail at Bretshire Drive					
		Select Weather Data*			
Date	Users	High Temperature (°F)	Low Temperature (°F)	Precipitation (inches)	
Friday, January 8, 2016	18	68	50	0.06	
Saturday, January 9, 2016	17	62	42	Т	
Sunday, January 10, 2016	13	52	37	0	
Monday, January 11, 2016	14	56	32	0	
Tuesday, January 12, 2016	12	62	35	0	
Wednesday, January 13, 2016	13	64	36	0	
Thursday, January 14, 2016	16	65	44	0	
Friday, January 15, 2016	14	72	45	0	
Saturday, January 16, 2016	23	60	42	0.17	
Sunday, January 17, 2016	15	57	36	0	
Monday, January 18, 2016	29	61	36	0	
Total	184	Notes			
Average Daily Usage	17	Martin Luther King, Jr. Day: January 18, 2016		2016	
Average Daily Usage (Weekday)	17				
Average Daily Usage (Weekend)	17				



Time of Day	Average Users Per Hour	Average Users Per Hour (Weekdays)	Average Users Per Hour (Weekends)	
12:00 a.m.	0.0	0.0	0.0	
1:00 a.m.	0.0	0.0	0.0	
2:00 a.m.	0.0	0.0	0.0	
3:00 a.m.	0.0	0.0	0.0	
4:00 a.m.	0.0	0.0	0.0	
5:00 a.m.	0.1	0.1	0.0	
6:00 a.m.	0.1	0.1	0.0	
7:00 a.m.	0.3	0.4	0.0	
8:00 a.m.	0.6	0.6	0.8	
9:00 a.m.	0.5	0.7	0.0	
10:00 a.m.	1.7	1.1	2.8	
11:00 a.m.	1.2	0.3	2.8	
12:00 p.m.	2.2	1.6	3.3	
1:00 p.m.	1.4	1.4	1.3	
2:00 p.m.	1.3	1.1	1.5	
3:00 p.m.	1.4	1.4	1.3	
4:00 p.m.	1.9	2.7	0.5	
5:00 p.m.	2.1	2.3	1.8	
6:00 p.m.	0.1	0.1	0.0	
7:00 p.m.	0.9	1.1	0.5	
8:00 p.m.	0.5	0.7	0.0	
9:00 p.m.	0.3	0.4	0.0	
10:00 p.m.	0.1	0.0	0.3	
11:00 p.m.	0.3	0.1	0.5	



Counter F

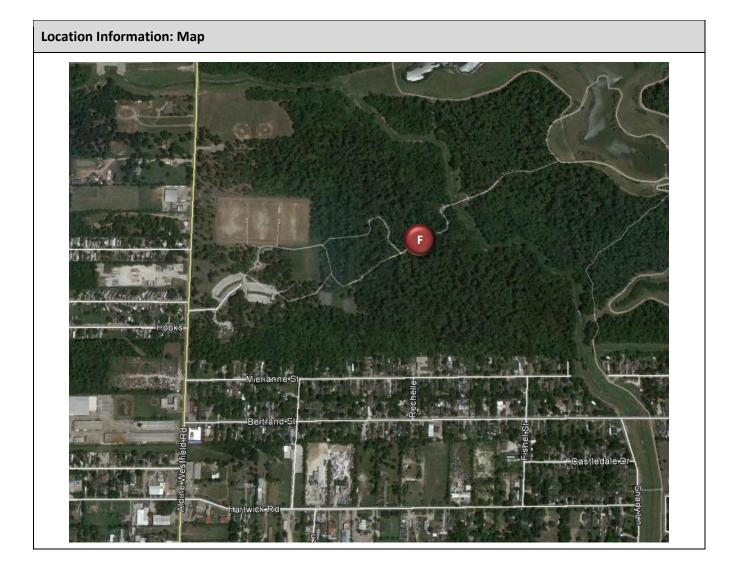
Halls Bayou Trail at Keith-Weiss Park

Location Information				
Location Name	Halls Bayo	Halls Bayou Trail at Keith-Weiss Park		
Location Description	Shared-use path within Keith-Weiss Park near Aldine Westfield Road Entrance			
Jurisdiction	City of Ho	uston		
Agency Deployed		Galveston Area Council, Texas Transportation Institute, and uston: Parks and Recreation Department		
GPS Coordinates	29°53'26.	67"N, 95°20'56.00"W		
Surrounding Land Uses	North	Keith-Weiss Park		
	South	Keith-Weiss Park, Single-Family Residential		
	East	Keith-Weiss Park		
	West	Keith-Weiss Park, Residential (Mobile Home Parks), Commercial		
What object was device secured to?	Tree			
Sidewalk Width	8'			
Buffer Width	N/A (Off-Road Shared-Use Path)			
Street Width*	N/A (Off-Road Shared-Use Path)			
Parallel Parking	N/A (Off-F	Road Shared-Use Path)		
Landscaping or Trees	Yes			
Sidewalk Pavement Type	Concrete			
ADA Ramps	Yes			
Sidewalk Condition	Good			
Speed Limit	N/A (Off-F	Road Shared-Use Path)		
Street Lighting	No			
Street Traffic Volume	N/A (Off-Road Shared-Use Path)			
Transit	No			
Shade	Yes			
Have counts been collected by H-GAC at this location before?	No			

Trends

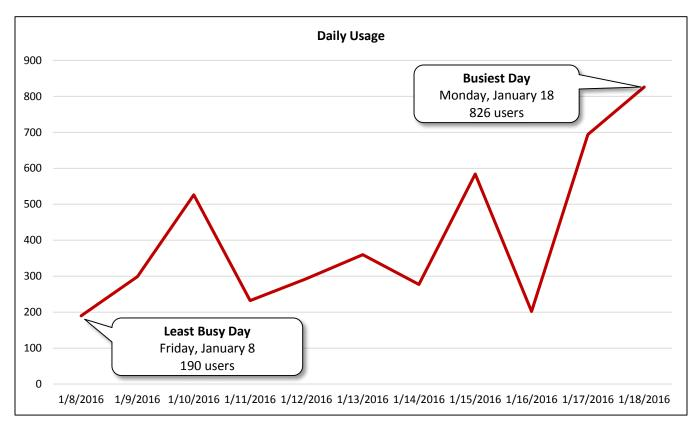
• Usage tends to be higher during weekends than on weekdays.

- On weekdays, usage increases as the day progresses, peaking in the late afternoon (4:00 p.m. 6:00 p.m.).
- During weekends, usage increases as the day progresses, peaking in the late afternoon (3:00 p.m. 5:00 p.m.).
- The busiest day was Monday, January 18, 2016, which was a nationally-recognized holiday (Martin Luther King, Jr. Day).

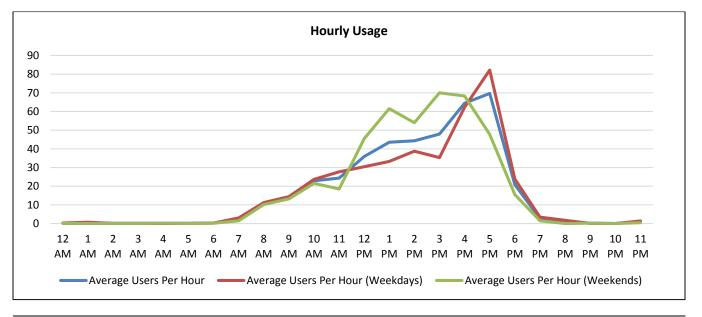


Location Information: PhotosImage 25: Halls Bayou Trail Facing EastImage 26: Halls Bayou Trail Facing West

Daily Usage Halls Bayou Trail at Keith-Weiss Park					
		Select Weather Data*			
Date	Users	High Temperature (°F)	Low Temperature (°F)	Precipitation (inches)	
Friday, January 8, 2016	190	68	50	0.06	
Saturday, January 9, 2016	299	62	42	Т	
Sunday, January 10, 2016	526	52	37	0	
Monday, January 11, 2016	232	56	32	0	
Tuesday, January 12, 2016	293	62	35	0	
Wednesday, January 13, 2016	360	64	36	0	
Thursday, January 14, 2016	277	65	44	0	
Friday, January 15, 2016	584	72	45	0	
Saturday, January 16, 2016	202	60	42	0.17	
Sunday, January 17, 2016	694	57	36	0	
Monday, January 18, 2016	826	61	36	0	
Total	4,483	Notes			
Average Daily Usage	408	Martin Luther King, Jr. Day: January 18, 2016		2016	
Average Daily Usage (Weekday)	395				
Average Daily Usage (Weekend)	430				



Hourly Usage Halls Bayou Trail at Keith-Weiss Park			
Time of Day	Average Users Per Hour	Average Users Per Hour (Weekdays)	Average Users Per Hour (Weekends)
12:00 a.m.	0.2	0.3	0.0
1:00 a.m.	0.5	0.7	0.0
2:00 a.m.	0.1	0.1	0.0
3:00 a.m.	0.1	0.1	0.0
4:00 a.m.	0.1	0.0	0.3
5:00 a.m.	0.1	0.1	0.0
6:00 a.m.	0.3	0.3	0.3
7:00 a.m.	2.5	3.0	1.5
8:00 a.m.	10.9	11.3	10.3
9:00 a.m.	14.0	14.4	13.3
10:00 a.m.	22.9	23.7	21.5
11:00 a.m.	24.4	27.7	18.5
12:00 p.m.	35.9	30.4	45.5
1:00 p.m.	43.5	33.3	61.5
2:00 p.m.	44.3	38.7	54.0
3:00 p.m.	47.9	35.3	70.0
4:00 p.m.	64.5	62.3	68.3
5:00 p.m.	69.6	82.1	47.8
6:00 p.m.	20.8	23.9	15.5
7:00 p.m.	2.7	3.4	1.5
8:00 p.m.	1.1	1.7	0.0
9:00 p.m.	0.2	0.1	0.3
10:00 p.m.	0.0	0.0	0.0
11:00 p.m.	1.1	1.4	0.5



Participants

City of Houston: Parks and Recreation Department www.houstontx.gov/parks/

Houston-Galveston Area Council: Pedestrian-Bicyclist Planning www.h-gac.com/go/pedbike

Texas Transportation Institute http://tti.tamu.edu/