HOUSTON-GALVESTON AREA COUNCIL



Temporary Pedestrian/Bicycle Counters

Data Summary

Deployment Summary					
Sponsoring Agonov	Houston-Galveston Area Council				
Sponsoring Agency	Texas Transportation Institute				
Deployment Period	Thursday, December 10, 2015 – Monday, January 4, 2016				
Number of Counters Deployed	13				
Facility Description	Sidewalks along Westheimer Road at Intersections within Major Commercial Areas (City of Houston: Highland Village and The Galleria)				
Locations Deployed (Houston-Ga	alveston Area Council)				
Counter #1	Weslayan Street Northbound South of Westheimer Road				
Counter #2	Westheimer Road Eastbound East of Weslayan Street				
Counter #3	Westheimer Road Westbound East of Weslayan Street				
Counter #4	Willowick Road Southbound North of Westheimer Road				
Counter #5	Willowick Road Northbound North of Westheimer Road				
Counter #6	Westheimer Road Eastbound West of Weslayan Street				
Counter #7	Westheimer Road Westbound West of Weslayan Street				
Locations Deployed (Texas Trans	portation Institute)				
Counter A	Weslayan Street Southbound South of Westheimer Road				
Counter B	Westheimer Road Eastbound East of McCue Road				
Counter C	Westheimer Road Eastbound West of McCue Road				
Counter D	McCue Road Northbound North of Westheimer Road				
Counter E	McCue Road Southbound North of Westheimer Road				
Counter F	Westheimer Road Westbound West of McCue Road				

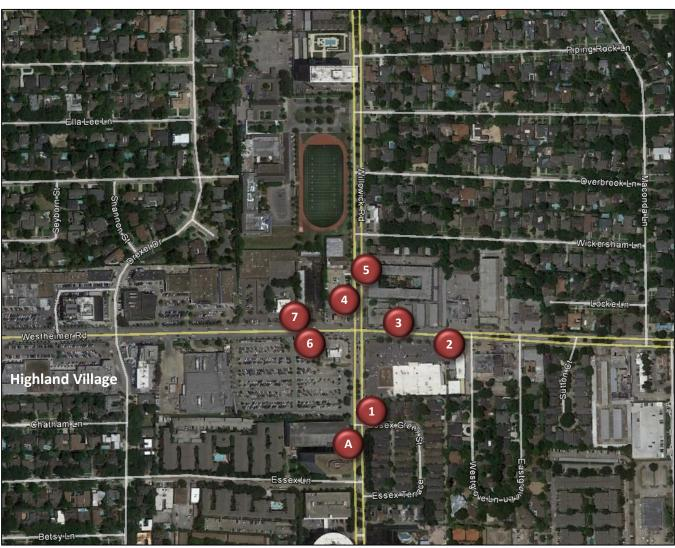
About the Temporary Pedestrian/Bicycle Counters

The Houston-Galveston Area Council (H-GAC) has temporary counters (TRAFx Infrared Trail Counters: Generation III) that can be borrowed by local governments and transportation agencies to count the number of people using off-street pedestrian and bicycle facilities. Infrared technology is used to count the number of people passing the counter. The counters do not differentiate between pedestrians and bicyclists, but count the total number of users.

The Texas Transportation Institute (TTI) owns additional temporary counters that it deploys along off-street pedestrian and bicycle facilities statewide.

Counter Locations

Westheimer Road at Weslayan Street/Willowick Road (City of Houston: Highland Village)



Counter	Location	Total Users	Average Daily Usage			
1	Weslayan Street Northbound South of Westheimer Road	1,592	61			
2	Westheimer Road Eastbound East of Weslayan Street	1,673	120			
3	Westheimer Road Westbound East of Weslayan Street	835	32			
4	Willowick Road Southbound North of Westheimer Road	3,141	121			
5	Willowick Road Northbound North Westheimer Road	1,389	53			
6	Westheimer Road Eastbound West of Weslayan Street	2,031	78			
7	Westheimer Road Westbound West of Weslayan Street	N/A	N/A			
Α	Weslayan Street Southbound South of Westheimer Road	2,678	103			
Note #1	Counter #2 stopped collecting data before the other counters, at approximately 9:00 p.m. on Wednesday, December 23,					

Note #1 Counter #2 stopped collecting data before the other counters, at approximately 9:00 p.m. on Wednesday, December 23, 2015.

Note #2 Counter #7 malfunctioned and did not collect data during the deployment period

Counter Locations

Westheimer Road at McCue Road (City of Houston: The Galleria)



Counter	Location	Total Users	Average Daily Usage
В	Westheimer Road Eastbound East of McCue Road	13,968	607
С	Westheimer Road Eastbound West of McCue Road	13,090	1,091
D	McCue Road Northbound North of Westheimer Road	3,777	145
E	McCue Road Southbound North of Westheimer Road	6,031	232
F	Westheimer Road Westbound West of McCue Road	9,877	658
_			

Note #3 Counter B stopped collecting data before the other counters, at approximately 9:45 p.m. on Friday, January 1, 2016.

Note #4 Counter C stopped collecting data before the other counters, at approximately 6:00 p.m. on Monday, December 21, 2015.

Note #5 At the end of the deployment period, Counter E was found on the ground at the bottom of the post it was attached to, which may have impacted data collected.

Note #6 Counter F was vandalized sometime during the deployment period, which may have impacted data collected.

Weslayan Street Northbound South of Westheimer Road

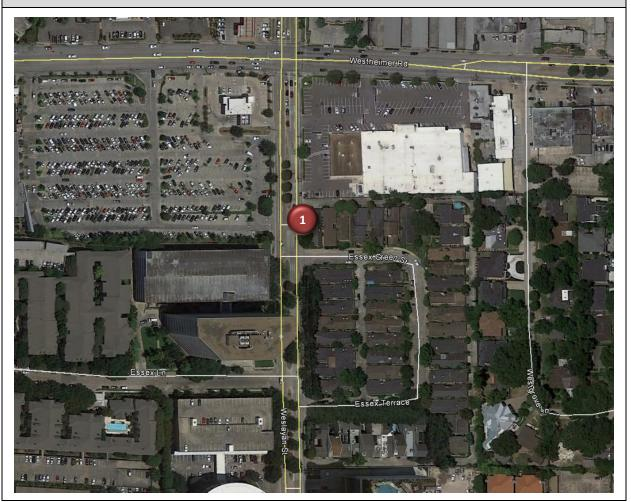
Location Information			
Location Name	Weslayan Street Northbound South of Westheimer Road		
Location Description	Sidewalk along Weslayan Street Northbound South of Westheimer Road near Highland Village (City of Houston)		
Jurisdiction	City of H	ouston	
Agency Deployed	Houston	-Galveston Area Council/Texas Transportation Institute	
GPS Coordinates	29°44'26	.64"N, 95°26'29.64"W	
Surrounding Land Uses	North Commercial/Retail, Multi-Family Residential, Single-Family Residential, Institutional (Looscan Neighborhood Library and River Oaks Baptist School)		
	South	Multi-Family Residential, Office	
	East	Multi-Family Residential, Commercial/Retail	
	West	Office, Commercial/Retail, Multi-Family Residential	
What object was device secured to?	Light Pos	t	
Sidewalk Width	4'		
Buffer Width	4.5′		
Street Width	Four-Lan	e Divided Roadway	
Parallel Parking	No		
Landscaping or Trees	Yes		
Sidewalk Pavement Type	Concrete		
ADA Ramps	Yes		
Sidewalk Condition	Good		
Speed Limit	35 miles	per hour	
Street Lighting	Yes		
Street Traffic Volume	24,617 (2700 Weslayan Street: 2013)		
Transit	Nearby (METRO Bus Stop 350' South on Weslayan Street Southbound)		
Shade	Yes		
Have counts been collected by H-GAC at this location before?	No		

Trends

• There tends to be higher usage on weekdays than during weekends.

• On weekdays, usage increases as the day progresses, with the highest usage in the late afternoon (4:00 p.m. – 5:00 p.m.).

• During weekends, usage is highest in the afternoon (1:00 p.m. – 5:00 p.m.).

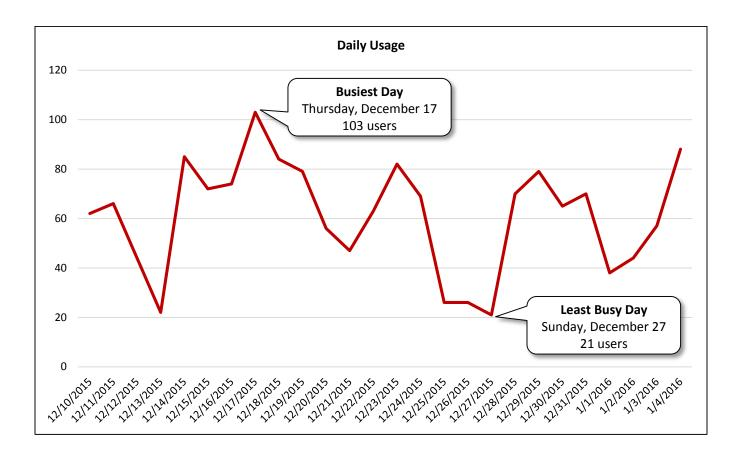


Location Information: Photos

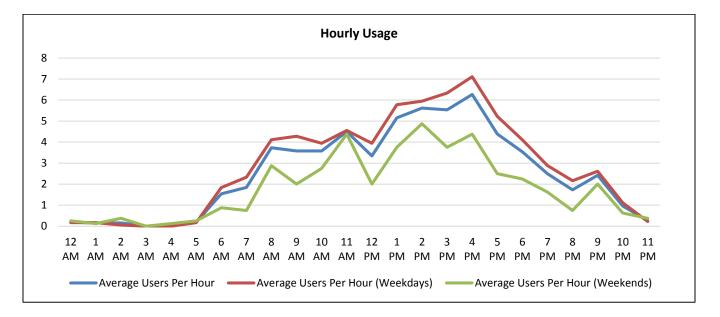


Weslayan Street Northbound South of Westheimer Road

		Select Weather Data*		
Date	Users	High Temperature (°F)	Low Temperature (°F)	Precipitation (inches)
Thursday, December 10, 2015	62	80	62	0
Friday, December 11, 2015	66	84	69	0
Saturday, December 12, 2015	44	77	71	0.06
Sunday, December 13, 2015	22	75	50	1.78
Monday, December 14, 2015	85	75	51	0
Tuesday, December 15, 2015	72	75	59	0.13
Wednesday, December 16, 2015	74	73	51	1.14
Thursday, December 17, 2015	103	66	46	0
Friday, December 18, 2015	84	62	42	0
Saturday, December 19, 2015	79	64	46	0
Sunday, December 20, 2015	56	69	53	0
Monday, December 21, 2015	47	75	66	0.28
Tuesday, December 22, 2015	63	73	62	0.01
Wednesday, December 23, 2015	82	84	69	0
Thursday, December 24, 2015	69	80	64	0
Friday, December 25, 2015	26	86	73	0
Saturday, December 26, 2015	26	78	73	0.02
Sunday, December 27, 2015	21	77	44	0.71
Monday, December 28, 2015	70	53	39	0.01
Tuesday, December 29, 2015	79	53	41	0
Wednesday, December 30, 2015	65	55	48	0
Thursday, December 31, 2015	70	53	48	0
Friday, January 1, 2016	38	50	46	0
Saturday, January 2, 2016	44	50	44	0.01
Sunday, January 3, 2016	57	62	42	0.02
Monday, January 4, 2016	88	62	41	0
Total	1,592	Notes		
Average Daily Usage	61	Christmas: Friday, December 25, 2015		
Average Daily Usage (Weekday)	69	9 New Year's Day: Friday, January 1, 2016 Houston Independent School District – Winter Break:		
Average Daily Usage (Weekend)	44			



Weslayan Street N	orthbound South of Westheimer Ro		
Time of Day	Average Users Per Hour	Average Users Per Hour (Weekdays)	Average Users Per Hour (Weekends)
12:00 a.m.	0.2	0.2	0.3
1:00 a.m.	0.2	0.2	0.1
2:00 a.m.	0.2	0.1	0.4
3:00 a.m.	0.0	0.0	0.0
4:00 a.m.	0.0	0.0	0.1
5:00 a.m.	0.2	0.2	0.3
6:00 a.m.	1.5	1.8	0.9
7:00 a.m.	1.8	2.3	0.8
8:00 a.m.	3.7	4.1	2.9
9:00 a.m.	3.6	4.3	2.0
10:00 a.m.	3.6	3.9	2.8
11:00 a.m.	4.5	4.6	4.4
12:00 p.m.	3.3	3.9	2.0
1:00 p.m.	5.2	5.8	3.8
2:00 p.m.	5.6	5.9	4.9
3:00 p.m.	5.5	6.3	3.8
4:00 p.m.	6.3	7.1	4.4
5:00 p.m.	4.4	5.2	2.5
6:00 p.m.	3.5	4.1	2.3
7:00 p.m.	2.5	2.9	1.6
8:00 p.m.	1.7	2.2	0.8
9:00 p.m.	2.4	2.6	2.0
10:00 p.m.	1.0	1.1	0.6
11:00 p.m.	0.3	0.2	0.4

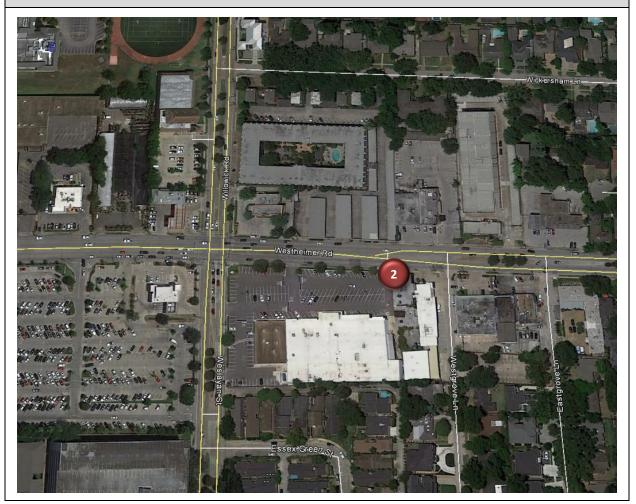


Westheimer Road Eastbound East of Weslayan Street

Location Information				
Location Name	Westhein	Westheimer Road Eastbound East of Weslayan Street		
Location Description	Sidewalk along Westheimer Road Eastbound East of Weslayan Street near Highland Village (City of Houston)			
Jurisdiction	City of Ho	puston		
Agency Deployed	Houston-	Galveston Area Council/Texas Transportation Institute		
GPS Coordinates	29°44'29.	77"N, 95°26'24.95"W		
Surrounding Land Uses	North	Commercial/Retail, Multi-Family Residential, Single-Family Residential		
	South	Commercial/Retail, Single-Family Residential, Multi-Family Residential		
	East	Commercial/Retail, Single-Family Residential		
	West	Commercial/Retail, Multi-Family Residential		
What object was device secured to?	Utility Po	le (In Front of <i>Real Patio Living</i> : 3737 Westheimer Road)		
Sidewalk Width	4'			
Buffer Width	4'			
Street Width	Four-Lane Divided Roadway			
Parallel Parking	No			
Landscaping or Trees	No			
Sidewalk Pavement Type	Concrete			
ADA Ramps	Yes			
Sidewalk Condition	Good			
Speed Limit	35 miles p	per hour		
Street Lighting	Yes			
Street Traffic Volume	28,278 (3	639 Westheimer Road: 2011)		
Transit	Nearby (METRO Bus Stop 500' West on Westheimer Road Eastbound)			
Shade	No			
Have counts been collected by H-GAC at this location before?	No			
Notes	Counter #2 stopped collecting data before the other counters, at approximately 9:00 p.m. on Wednesday, December 23, 2015.			

Trends

- There tends to be much higher usage on weekdays than during weekends.
- On weekdays, usage peaks in the late afternoon (4:00 p.m. 5:00 p.m.).
- During weekends, usage is highest in the morning (9:00 a.m. 12:00 p.m.) and late afternoon (4:00 p.m. 5:00 p.m.).
- Rain may affect usage, especially during weekends. The wettest day (Sunday, December 13: 1.78 inches of rain) had the least usage.



Location Information: Photos

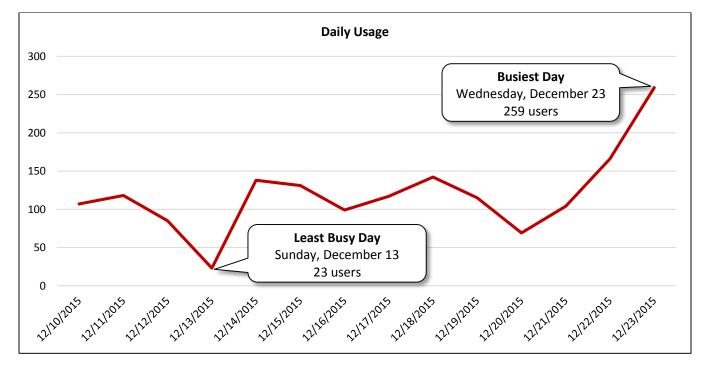


Westheimer Road Eastbound East of Weslayan Street

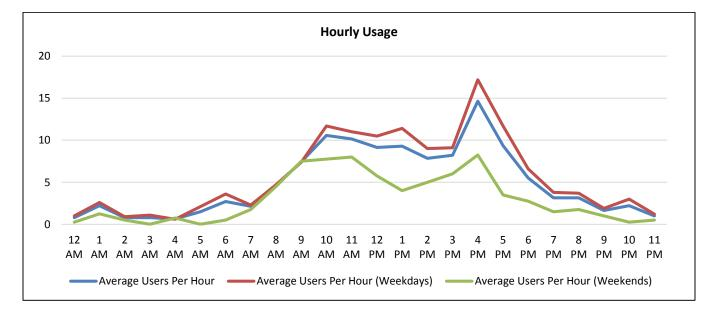
		:	Select Weather Data*	
Date	Users	High Temperature (°F)	Low Temperature (°F)	Precipitation (inches)
Thursday, December 10, 2015	107	80	62	0
Friday, December 11, 2015	118	84	69	0
Saturday, December 12, 2015	85	77	71	0.06
Sunday, December 13, 2015	23	75	50	1.78
Monday, December 14, 2015	138	75	51	0
Tuesday, December 15, 2015	131	75	59	0.13
Wednesday, December 16, 2015	99	73	51	1.14
Thursday, December 17, 2015	117	66	46	0
Friday, December 18, 2015	142	62	42	0
Saturday, December 19, 2015	115	64	46	0
Sunday, December 20, 2015	69	69	53	0
Monday, December 21, 2015	104	75	66	0.28
Tuesday, December 22, 2015	166	73	62	0.01
Wednesday, December 23, 2015	259	84	69	0
Total	1,673	Notes		
Average Daily Usage	120	Christmas: Friday, December 25, 2015		
Average Daily Usage (Weekday)	138	New Year's Day: Friday, January 1, 2016 Houston Independent School District – Winter Break:		
Average Daily Usage (Weekend)	73	Monday, December 21, 2015 – Monday, January 4, 2016		

*Weather conditions recorded at KSGR.

Note: Counter #2 stopped collecting data before the other counters, at approximately 9:00 p.m. on Wednesday, December 23, 2015.



Hourly Usage Westheimer Road Eastbound East of Weslayan Street					
Time of Day	Average Users Per Hour	Average Users Per Hour (Weekdays)	Average Users Per Hour (Weekends)		
12:00 a.m.	0.8	1.0	0.3		
1:00 a.m.	2.2	2.6	1.3		
2:00 a.m.	0.8	0.9	0.5		
3:00 a.m.	0.8	1.1	0.0		
4:00 a.m.	0.6	0.6	0.8		
5:00 a.m.	1.5	2.1	0.0		
6:00 a.m.	2.7	3.6	0.5		
7:00 a.m.	2.1	2.3	1.8		
8:00 a.m.	4.6	4.7	4.5		
9:00 a.m.	7.4	7.4	7.5		
10:00 a.m.	10.6	11.7	7.8		
11:00 a.m.	10.1	11.0	8.0		
12:00 p.m.	9.1	10.5	5.8		
1:00 p.m.	9.3	11.4	4.0		
2:00 p.m.	7.9	9.0	5.0		
3:00 p.m.	8.2	9.1	6.0		
4:00 p.m.	14.6	17.2	8.3		
5:00 p.m.	9.4	11.7	3.5		
6:00 p.m.	5.5	6.6	2.8		
7:00 p.m.	3.1	3.8	1.5		
8:00 p.m.	3.1	3.7	1.8		
9:00 p.m.	1.6	1.9	1.0		
10:00 p.m.	2.2	3.0	0.3		
11:00 p.m.	1.0	1.2	0.5		



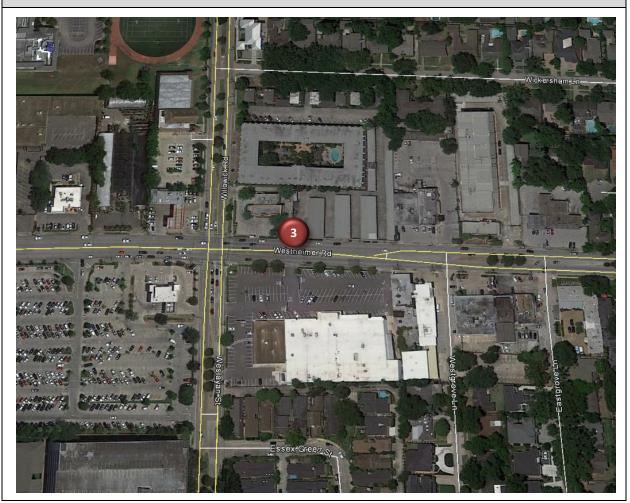
Westheimer Road Westbound East of Weslayan Street

Location Information				
Location Name	Westhein	Westheimer Road Westbound East of Weslayan Street		
Location Description	Sidewalk along Westheimer Road Westbound East of Weslayan Street near Highland Village (City of Houston)			
Jurisdiction	City of Ho	uston		
Agency Deployed	Houston-0	Galveston Area Council/Texas Transportation Institute		
GPS Coordinates	29°44'30.4	49"N, 95°26'27.73"W		
Surrounding Land Uses	North	Multi-Family Residential, Commercial/Retail, Single-Family Residential		
	South	Commercial/Retail, Multi-Family Residential, Single-Family Residential		
	East	Multi-Family Residential, Commercial/Retail, Single-Family Residential		
	West	Commercial/Retail		
What object was device secured to?	Utility Pol	e (Just East of Cadence Bank: 3754 Westheimer Road)		
Sidewalk Width	4'			
Buffer Width	4'			
Street Width	Four-Lane Divided Roadway			
Parallel Parking	No			
Landscaping or Trees	Yes			
Sidewalk Pavement Type	Concrete			
ADA Ramps	Yes			
Sidewalk Condition	Fair (Som	e Cracks and Debris)		
Speed Limit	35 miles p	ber hour		
Street Lighting	Yes			
Street Traffic Volume	28,278 (3639 Westheimer: 2011)			
Transit	Nearby (METRO Bus Stop 100' West on Westheimer Road Westbound)			
Shade	No			
Have counts been collected by H-GAC at this location before?	No			

Trends

• Usage tends to be higher on weekdays than during weekends.

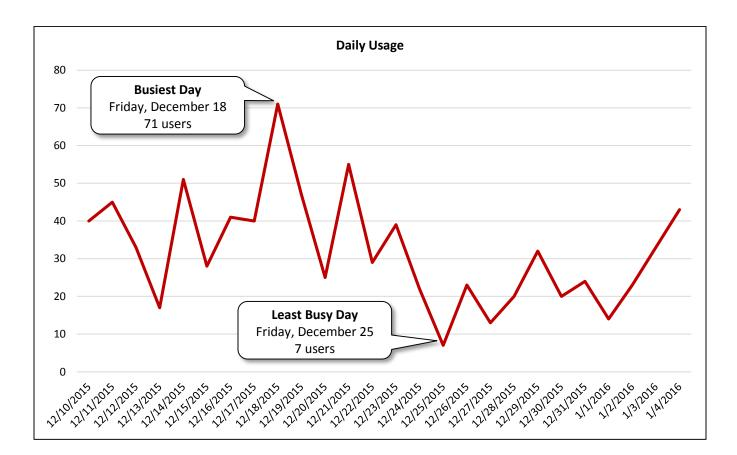
- On weekdays, usage peaks in the late afternoon (3:00 p.m. 4:00 p.m.).
- During weekends, usage is highest in the morning (9:00 a.m. 11:00 a.m.) and late afternoon (3:00 p.m. 5:00 p.m.).



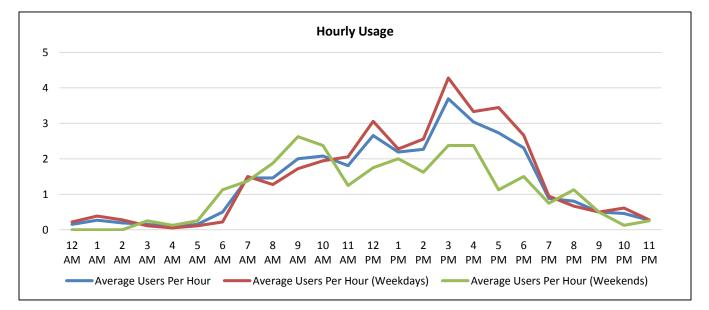
<image>

Westheimer Road Westbound East of Weslayan Street

		Select Weather Data*		
Date	Users	High Temperature (°F)	Low Temperature (°F)	Precipitation (inches)
Thursday, December 10, 2015	40	80	62	0
Friday, December 11, 2015	45	84	69	0
Saturday, December 12, 2015	33	77	71	0.06
Sunday, December 13, 2015	17	75	50	1.78
Monday, December 14, 2015	51	75	51	0
Tuesday, December 15, 2015	28	75	59	0.13
Wednesday, December 16, 2015	41	73	51	1.14
Thursday, December 17, 2015	40	66	46	0
Friday, December 18, 2015	71	62	42	0
Saturday, December 19, 2015	47	64	46	0
Sunday, December 20, 2015	25	69	53	0
Monday, December 21, 2015	55	75	66	0.28
Tuesday, December 22, 2015	29	73	62	0.01
Wednesday, December 23, 2015	39	84	69	0
Thursday, December 24, 2015	22	80	64	0
Friday, December 25, 2015	7	86	73	0
Saturday, December 26, 2015	23	78	73	0.02
Sunday, December 27, 2015	13	77	44	0.71
Monday, December 28, 2015	20	53	39	0.01
Tuesday, December 29, 2015	32	53	41	0
Wednesday, December 30, 2015	20	55	48	0
Thursday, December 31, 2015	24	53	48	0
Friday, January 1, 2016	14	50	46	0
Saturday, January 2, 2016	23	50	44	0.01
Sunday, January 3, 2016	33	62	42	0.02
Monday, January 4, 2016	43	62	41	0
Total	835	Notes		
Average Daily Usage	32	Christmas: Friday, December 25, 2015		
Average Daily Usage (Weekday)	35	New Year's Day: Friday, January 1, 2016		
Average Daily Usage (Weekend)	27	 Houston Independent School District – Winter Break: Monday, December 21, 2015 – Monday, January 4, 2016 		



Hourly Usage Westheimer Road	Westbound East of Weslayan Street	:	
Time of Day	Average Users Per Hour	Average Users Per Hour (Weekdays)	Average Users Per Hour (Weekends)
12:00 a.m.	0.2	0.2	0.0
1:00 a.m.	0.3	0.4	0.0
2:00 a.m.	0.2	0.3	0.0
3:00 a.m.	0.2	0.1	0.3
4:00 a.m.	0.1	0.1	0.1
5:00 a.m.	0.2	0.1	0.3
6:00 a.m.	0.5	0.2	1.1
7:00 a.m.	1.5	1.5	1.4
8:00 a.m.	1.5	1.3	1.9
9:00 a.m.	2.0	1.7	2.6
10:00 a.m.	2.1	1.9	2.4
11:00 a.m.	1.8	2.1	1.3
12:00 p.m.	2.7	3.1	1.8
1:00 p.m.	2.2	2.3	2.0
2:00 p.m.	2.3	2.6	1.6
3:00 p.m.	3.7	4.3	2.4
4:00 p.m.	3.0	3.3	2.4
5:00 p.m.	2.7	3.4	1.1
6:00 p.m.	2.3	2.7	1.5
7:00 p.m.	0.9	0.9	0.8
8:00 p.m.	0.8	0.7	1.1
9:00 p.m.	0.5	0.5	0.5
10:00 p.m.	0.5	0.6	0.1
11:00 p.m.	0.3	0.3	0.3



Counter #4 Willowick Road Southbound North of Westheimer Road

Location Information			
Location Name	Willowick Road Southbound North of Westheimer Road		
Location Description	Sidewalk along Willowick Road Southbound North of Westheimer Road near Highland Village (City of Houston)		
Jurisdiction	City of Ho	uston	
Agency Deployed	Houston-O	Galveston Area Council/Texas Transportation Institute	
GPS Coordinates	29°44'32.3	36"N, 95°26'30.33"W	
Surrounding Land Uses	North	Institutional (Looscan Neighborhood Library and River Oaks Baptist School), Multi-Family Residential, Single-Family Residential	
	South	Commercial/Retail	
	East	Commercial/Retail, Multi-Family Residential	
	West	Commercial/Retail	
What object was device secured to?	Utility Pole (Adjacent to <i>Roberts Mobil Car Care Center</i> : 3802 Westheimer Road)		
Sidewalk Width	4'		
Buffer Width	3'		
Street Width	Four-Lane Divided Roadway		
Parallel Parking	No		
Landscaping or Trees	Yes		
Sidewalk Pavement Type	Concrete		
ADA Ramps	Yes		
Sidewalk Condition	Good		
Speed Limit	30 miles p	er hour	
Street Lighting	Yes		
Street Traffic Volume	15,492 (2300 Willowick Road: 2011)		
Transit	Nearby (METRO Bus Stop 230' West on Westheimer Road Westbound)		
Shade	Yes		
Have counts been collected by H-GAC at this location before?	No		

Trends

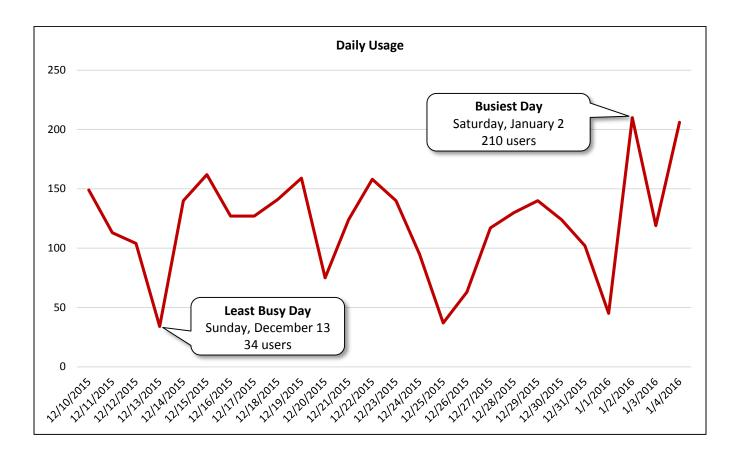
- Usage tends to be higher on weekdays than during weekends.
- On weekdays, usage remains high from midday through the afternoon (11:00 a.m. 6:00 p.m.).
- During weekends, usage is highest in the evening (7:00 p.m. 8:00 p.m.).
- Rain may affect usage, especially during weekends. The wettest day (Sunday, December 13: 1.78 inches of rain) had the least usage.



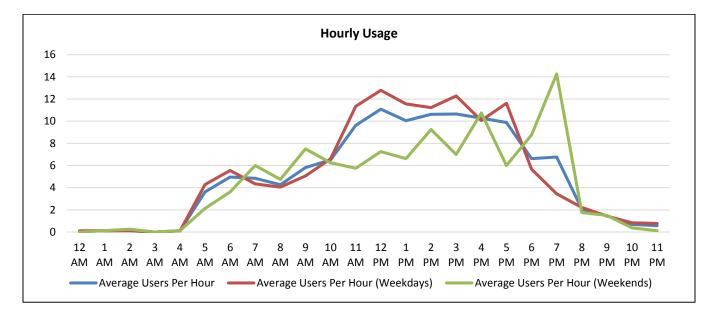


Willowick Road Southbound North of Westheimer Road

		Select Weather Data*			
Date	Users	High Temperature (°F)	Low Temperature (°F)	Precipitation (inches)	
Thursday, December 10, 2015	149	80	62	0	
Friday, December 11, 2015	113	84	69	0	
Saturday, December 12, 2015	104	77	71	0.06	
Sunday, December 13, 2015	34	75	50	1.78	
Monday, December 14, 2015	140	75	51	0	
Tuesday, December 15, 2015	162	75	59	0.13	
Wednesday, December 16, 2015	127	73	51	1.14	
Thursday, December 17, 2015	127	66	46	0	
Friday, December 18, 2015	141	62	42	0	
Saturday, December 19, 2015	159	64	46	0	
Sunday, December 20, 2015	75	69	53	0	
Monday, December 21, 2015	124	75	66	0.28	
Tuesday, December 22, 2015	158	73	62	0.01	
Wednesday, December 23, 2015	140	84	69	0	
Thursday, December 24, 2015	95	80	64	0	
Friday, December 25, 2015	37	86	73	0	
Saturday, December 26, 2015	63	78	73	0.02	
Sunday, December 27, 2015	117	77	44	0.71	
Monday, December 28, 2015	130	53	39	0.01	
Tuesday, December 29, 2015	140	53	41	0	
Wednesday, December 30, 2015	124	55	48	0	
Thursday, December 31, 2015	102	53	48	0	
Friday, January 1, 2016	45	50	46	0	
Saturday, January 2, 2016	210	50	44	0.01	
Sunday, January 3, 2016	119	62	42	0.02	
Monday, January 4, 2016	206	62	41	0	
Total	3,141	Notes			
Average Daily Usage	121		Christmas: Friday, December 25, 2015		
Average Daily Usage (Weekday)	126	New Year's Day: Friday, January 1, 2016 Houston Independent School District – Winter Break:			
Average Daily Usage (Weekend)	110	Monday, December 21, 2015 – Monday, January 4, 2016			



Time of Day	Average Users Per Hour	Average Users Per Hour (Weekdays)	Average Users Per Hour (Weekends)
12:00 a.m.	0.1	0.1	0.0
1:00 a.m.	0.1	0.1	0.1
2:00 a.m.	0.2	0.1	0.3
3:00 a.m.	0.0	0.0	0.0
4:00 a.m.	0.1	0.1	0.1
5:00 a.m.	3.6	4.3	2.1
6:00 a.m.	5.0	5.6	3.6
7:00 a.m.	4.8	4.3	6.0
8:00 a.m.	4.3	4.1	4.8
9:00 a.m.	5.8	5.1	7.5
10:00 a.m.	6.5	6.6	6.3
11:00 a.m.	9.6	11.3	5.8
12:00 p.m.	11.1	12.8	7.3
1:00 p.m.	10.0	11.6	6.6
2:00 p.m.	10.6	11.2	9.3
3:00 p.m.	10.7	12.3	7.0
4:00 p.m.	10.3	10.1	10.8
5:00 p.m.	9.9	11.6	6.0
6:00 p.m.	6.6	5.7	8.8
7:00 p.m.	6.8	3.4	14.3
8:00 p.m.	2.1	2.2	1.8
9:00 p.m.	1.5	1.4	1.5
10:00 p.m.	0.7	0.8	0.4
11:00 p.m.	0.6	0.8	0.1



Counter #5 Willowick Road Northbound North of Westheimer Road

Location Information				
Location Name	Willowick Road Northbound North of Westheimer Road			
Location Description	Sidewalk along Willowick Road Northbound North of Westheimer Road near Highland Village (City of Houston)			
Jurisdiction	City of Ho	uston		
Agency Deployed	Houston-0	Galveston Area Council/Texas Transportation Institute		
GPS Coordinates	29°44'33.	56"N, 95°26'29.56"W		
Surrounding Land Uses	North	Multi-Family Residential, Single-Family Residential, Institutional (River Oaks Baptist School)		
	South	Multi-Family Residential, Commercial/Retail		
	East	Multi-Family Residential, Single-Family Residential		
	West	Institutional (Looscan Neighborhood Library), Commerical/Retail		
What object was device secured to?	Sign Post	(Pedestrian Crossing Ahead)		
Sidewalk Width	4'	4'		
Buffer Width	3'			
Street Width	Four-Lane Divided Roadway			
Parallel Parking	No			
Landscaping or Trees	No			
Sidewalk Pavement Type	Concrete			
ADA Ramps	Yes			
Sidewalk Condition	Good	Good		
Speed Limit	30 miles per hour			
Street Lighting	Yes			
Street Traffic Volume	15,492 (2300 Willowick Road: 2011)			
Transit	Nearby (METRO Bus Stop 300' South at Willowick Road/Westheimer Road Intersection)			
Shade	No			
Have counts been collected by H-GAC at this location before?	No			

Trends

• Usage tends to be higher on weekdays than during weekends.

• On weekdays, usage is highest in the morning (9:00 a.m. – 11:00 a.m.) and late afternoon (3:00 p.m. – 5:00 p.m.).

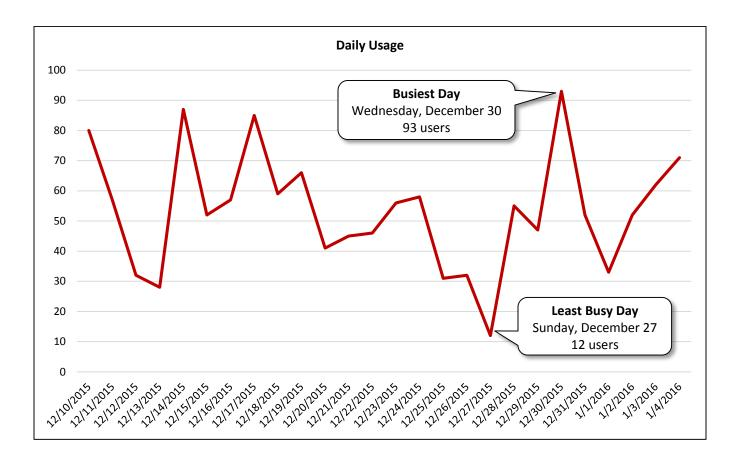
• During weekends, usage remains relatively steady during daylight hours.



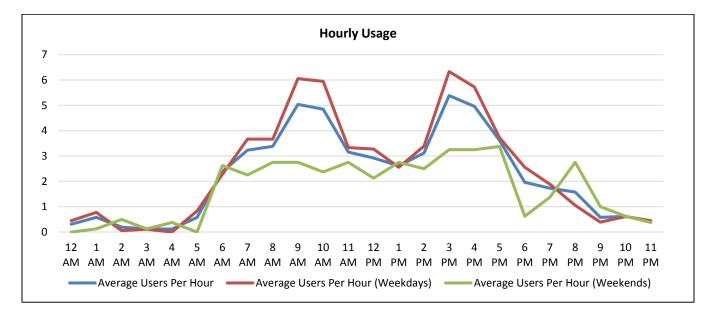


Willowick Road Northbound North of Westheimer Road

		Select Weather Data*		
Date	Users	High Temperature (°F)	Low Temperature (°F)	Precipitation (inches)
Thursday, December 10, 2015	80	80	62	0
Friday, December 11, 2015	57	84	69	0
Saturday, December 12, 2015	32	77	71	0.06
Sunday, December 13, 2015	28	75	50	1.78
Monday, December 14, 2015	87	75	51	0
Tuesday, December 15, 2015	52	75	59	0.13
Wednesday, December 16, 2015	57	73	51	1.14
Thursday, December 17, 2015	85	66	46	0
Friday, December 18, 2015	59	62	42	0
Saturday, December 19, 2015	66	64	46	0
Sunday, December 20, 2015	41	69	53	0
Monday, December 21, 2015	45	75	66	0.28
Tuesday, December 22, 2015	46	73	62	0.01
Wednesday, December 23, 2015	56	84	69	0
Thursday, December 24, 2015	58	80	64	0
Friday, December 25, 2015	31	86	73	0
Saturday, December 26, 2015	32	78	73	0.02
Sunday, December 27, 2015	12	77	44	0.71
Monday, December 28, 2015	55	53	39	0.01
Tuesday, December 29, 2015	47	53	41	0
Wednesday, December 30, 2015	93	55	48	0
Thursday, December 31, 2015	52	53	48	0
Friday, January 1, 2016	33	50	46	0
Saturday, January 2, 2016	52	50	44	0.01
Sunday, January 3, 2016	62	62	42	0.02
Monday, January 4, 2016	71	62	41	0
Total	1,389	Notes		
Average Daily Usage	53	Christmas: Friday, December 25, 2015		
Average Daily Usage (Weekday)	59	New Year's Day: Friday, January 1, 2016 Houston Independent School District – Winter Break:		
Average Daily Usage (Weekend)	41	Monday, December 21, 2015 – Monday, January 4, 2016		



Time of Day	Average Users Per Hour	Average Users Per Hour (Weekdays)	Average Users Per Hour (Weekends)
12:00 a.m.	0.3	0.4	0.0
1:00 a.m.	0.6	0.8	0.1
2:00 a.m.	0.2	0.1	0.5
3:00 a.m.	0.1	0.1	0.1
4:00 a.m.	0.1	0.0	0.4
5:00 a.m.	0.6	0.8	0.0
6:00 a.m.	2.4	2.3	2.6
7:00 a.m.	3.2	3.7	2.3
8:00 a.m.	3.4	3.7	2.8
9:00 a.m.	5.0	6.1	2.8
10:00 a.m.	4.8	5.9	2.4
11:00 a.m.	3.2	3.3	2.8
12:00 p.m.	2.9	3.3	2.1
1:00 p.m.	2.6	2.6	2.8
2:00 p.m.	3.1	3.4	2.5
3:00 p.m.	5.4	6.3	3.3
4:00 p.m.	5.0	5.7	3.3
5:00 p.m.	3.6	3.7	3.4
6:00 p.m.	2.0	2.6	0.6
7:00 p.m.	1.7	1.9	1.4
8:00 p.m.	1.6	1.1	2.8
9:00 p.m.	0.6	0.4	1.(
10:00 p.m.	0.6	0.6	0.6
11:00 p.m.	0.4	0.4	0.4



Westheimer Road Eastbound West of Weslayan Street

Location Information			
Location Name	Westheimer Road Eastbound West of Weslayan Street		
Location Description	Sidewalk along Westheimer Road Eastbound West of Weslayan Street near Highland Village (City of Houston)		
Jurisdiction	City of H	louston	
Agency Deployed	Houstor	n-Galveston Area Council/Texas Transportation Institute	
GPS Coordinates	29°44'2	9.99"N, 95°26'33.10"W	
Surrounding Land Uses	North	Commercial/Retail	
	South	Commercial/Retail	
	East	Commercial/Retail, Multi-Family Residential	
	West	Commercial/Retail	
What object was device secured to?	Sign Pos	t (Bicycles Crossing Ahead)	
Sidewalk Width	6′	6'	
Buffer Width	None		
Street Width	Six-Lane Undivided Roadway		
Parallel Parking	No		
Landscaping or Trees	Yes		
Sidewalk Pavement Type	Concrete		
ADA Ramps	Yes		
Sidewalk Condition	Good		
Speed Limit	35 miles	s per hour	
Street Lighting	Yes		
Street Traffic Volume	28,278 (3639 Westheimer Road: 2011)		
Transit	Nearby (METRO Bus Stop 220' West along Westheimer Road Eastbound)		
Shade	No		
Have counts been collected by H-GAC at this location before?	No		

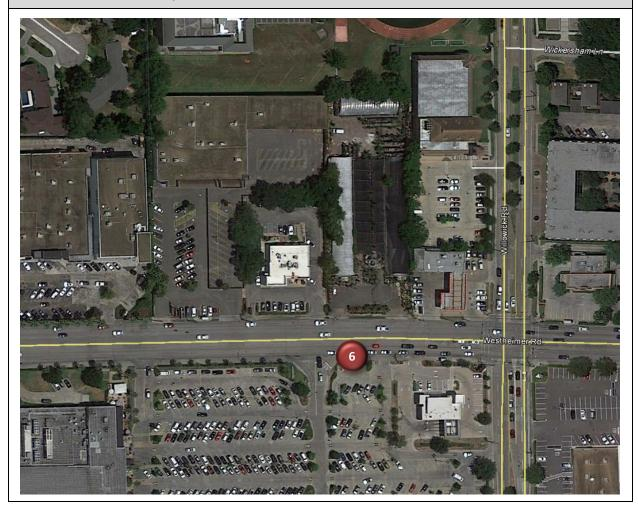
Trends

• Usage tends to be higher on weekdays than during weekends.

• On weekdays, usage peaks in the early afternoon (12:00 p.m. – 3:00 p.m.).

• During weekends, usage peaks in the late afternoon (3:00 p.m. – 5:00 p.m.).

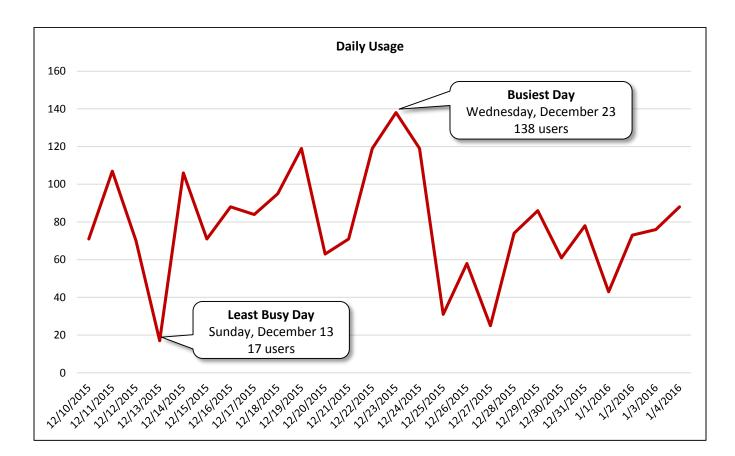
• Rain may affect usage, especially during weekends. The wettest day (Sunday, December 13: 1.78 inches of rain) had the least usage.



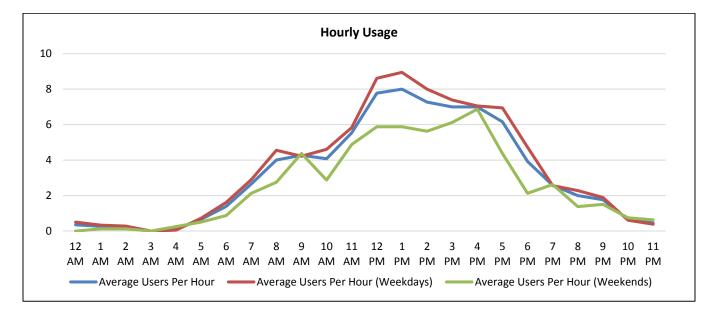


Westheimer Road Eastbound West of Weslayan Street

		Select Weather Data*		
Date	Users	High Temperature (°F)	Low Temperature (°F)	Precipitation (inches)
Thursday, December 10, 2015	71	80	62	0
Friday, December 11, 2015	107	84	69	0
Saturday, December 12, 2015	70	77	71	0.06
Sunday, December 13, 2015	17	75	50	1.78
Monday, December 14, 2015	106	75	51	0
Tuesday, December 15, 2015	71	75	59	0.13
Wednesday, December 16, 2015	88	73	51	1.14
Thursday, December 17, 2015	84	66	46	0
Friday, December 18, 2015	95	62	42	0
Saturday, December 19, 2015	119	64	46	0
Sunday, December 20, 2015	63	69	53	0
Monday, December 21, 2015	71	75	66	0.28
Tuesday, December 22, 2015	119	73	62	0.01
Wednesday, December 23, 2015	138	84	69	0
Thursday, December 24, 2015	119	80	64	0
Friday, December 25, 2015	31	86	73	0
Saturday, December 26, 2015	58	78	73	0.02
Sunday, December 27, 2015	25	77	44	0.71
Monday, December 28, 2015	74	53	39	0.01
Tuesday, December 29, 2015	86	53	41	0
Wednesday, December 30, 2015	61	55	48	0
Thursday, December 31, 2015	78	53	48	0
Friday, January 1, 2016	43	50	46	0
Saturday, January 2, 2016	73	50	44	0.01
Sunday, January 3, 2016	76	62	42	0.02
Monday, January 4, 2016	88	62	41	0
Total	2,031	Notes		
Average Daily Usage	78	Christmas: Friday, December 25, 2015		
Average Daily Usage (Weekday)	85	New Year's Day: Friday, January 1, 2016 Houston Independent School District – Winter Break:		
Average Daily Usage (Weekend)	63	Monday, December 21, 2015 – Monday, January 4, 2016		



Hourly Usage Westheimer Road Eastbound West of Weslayan Street			
Time of Day	Average Users Per Hour	Average Users Per Hour (Weekdays)	Average Users Per Hour (Weekends)
12:00 a.m.	0.3	0.5	0.0
1:00 a.m.	0.3	0.3	0.1
2:00 a.m.	0.2	0.3	0.1
3:00 a.m.	0.0	0.0	0.0
4:00 a.m.	0.1	0.1	0.3
5:00 a.m.	0.7	0.7	0.5
6:00 a.m.	1.4	1.6	0.9
7:00 a.m.	2.7	2.9	2.1
8:00 a.m.	4.0	4.6	2.8
9:00 a.m.	4.3	4.2	4.4
10:00 a.m.	4.1	4.6	2.9
11:00 a.m.	5.5	5.8	4.9
12:00 p.m.	7.8	8.6	5.9
1:00 p.m.	8.0	8.9	5.9
2:00 p.m.	7.3	8.0	5.6
3:00 p.m.	7.0	7.4	6.1
4:00 p.m.	7.0	7.1	6.9
5:00 p.m.	6.2	6.9	4.4
6:00 p.m.	3.9	4.7	2.1
7:00 p.m.	2.6	2.6	2.6
8:00 p.m.	2.0	2.3	1.4
9:00 p.m.	1.8	1.9	1.5
10:00 p.m.	0.7	0.6	0.8
11:00 p.m.	0.5	0.4	0.6



Westheimer Road Westbound West of Weslayan Street

Location Information				
Location Name	Westheimer Road Westbound West of Weslayan Street			
Location Description	Sidewalk along Westheimer Road Westbound West of Weslayan Street near Highland Village (Highland Village)			
Jurisdiction	City of H	ouston		
Agency Deployed	Houston	Galveston Area Council/Texas Transportation Institute		
GPS Coordinates	29°44'30	.66"N, 95°26'33.51"W		
Surrounding Land Uses	North	Commercial/Retail		
	South	Commercial/Retail		
	East	Commercial/Retail, Multi-Family Residential		
	West	Commercial/Retail		
What object was device secured to?	Utility Po	le		
Sidewalk Width	4'			
Buffer Width	3′	3'		
Street Width	Six-Lane Undivided Roadway			
Parallel Parking	No			
Landscaping or Trees	No			
Sidewalk Pavement Type	Concrete			
ADA Ramps	No			
Sidewalk Condition	Fair (Some Cracking)			
Speed Limit	35 miles	per hour		
Street Lighting	Yes			
Street Traffic Volume	28,278 (3639 Westheimer Road: 2011)			
Transit	Nearby (METRO Bus Stop 175' East at Westheimer Road/Weslayan Street)			
Shade	No			
Have counts been collected by H-GAC at this location before?	No			
Notes	Counter #7 malfunctioned and did not collect data during the deployment period.			





Counter A Weslayan Street Southbound South of Westheimer Road

Location Information				
Location Name	Weslayan Street Southbound South of Westheimer Road			
Location Description	Sidewalk along Weslayan Street Southbound South of Westheimer Road near Highland Village (City of Houston)			
Jurisdiction	City of Ho	uston		
Agency Deployed	Houston-O	Galveston Area Council/Texas Transportation Institute		
GPS Coordinates	29°44'24.4	49"N, 95°26'30.41"W		
Surrounding Land Uses	North	Commercial/Retail, Multi-Family Residential		
	South	Office, Multi-Family Residential		
	East	Multi-Family Residential		
	West	Office		
What object was device secured to?	Light Post			
Sidewalk Width	4'	4'		
Buffer Width	4.5'			
Street Width	Four-Lane Divided Roadway			
Parallel Parking	No			
Landscaping or Trees	Yes			
Sidewalk Pavement Type	Concrete			
ADA Ramps	Yes			
Sidewalk Condition	Good			
Speed Limit	35 miles p	er hour		
Street Lighting	Yes			
Street Traffic Volume	24,617 (2700 Weslayan Street: 2013)			
Transit	Nearby (METRO Bus Stop 150' South at Weslayan Street/Essex Lane Intersection)			
Shade	Yes			
Have counts been collected by H-GAC at this location before?	Νο			

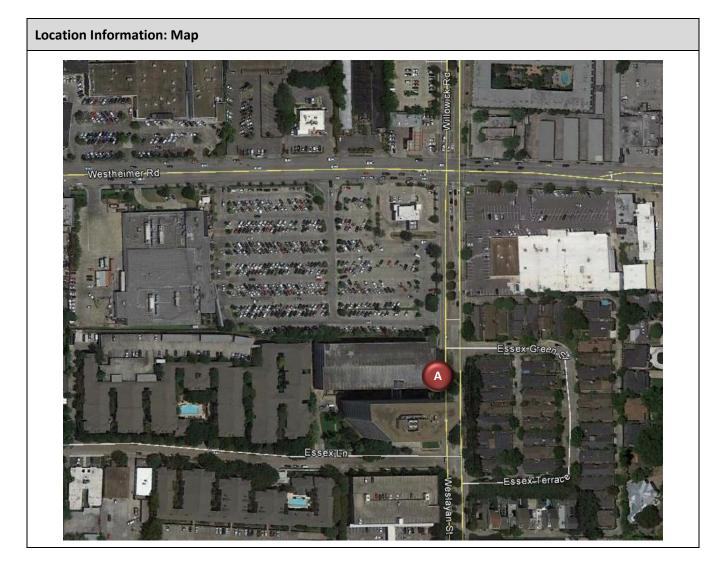
Trends

• Usage tends to be higher on weekdays than during weekends.

• On weekdays, usage is highest midday (12:00 p.m. – 1:00 p.m.).

During weekends, usage is highest in the late morning (10:00 a.m. – 11:00 a.m.) and late afternoon (2:00 p.m. – 6:00 p.m.).

• Rain may affect usage, especially during weekends. The two wettest days (Sunday, December 13: 1.78 inches of rain and Sunday, December 27: 0.71 inches of rain) had the least usage.



Location Information: Photos





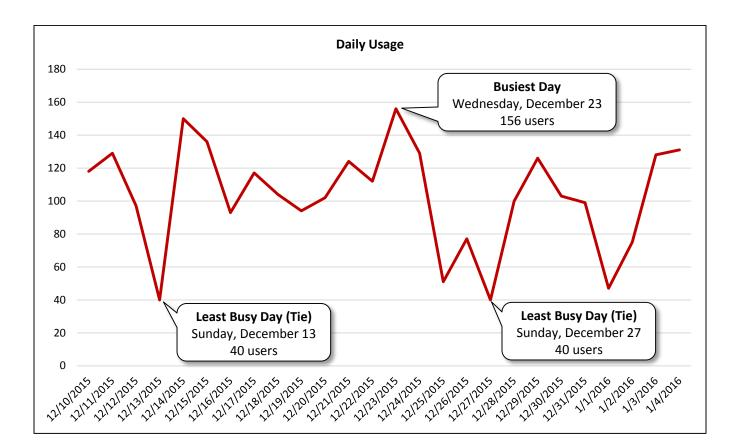
Image 16: Sidewalk along Weslayan Street Facing South

Daily Usage

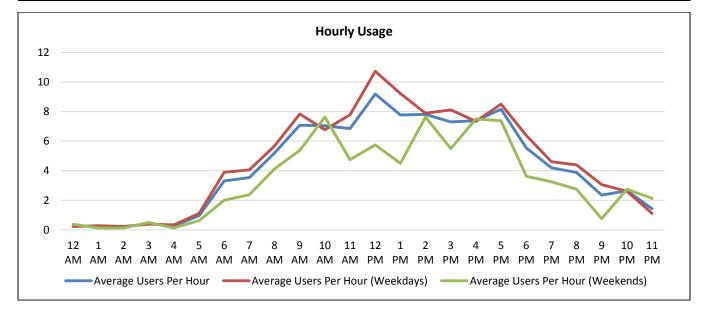
Weslayan Street Southbound South of Westheimer Road

			Select Weather Data*	
Date	Users	High Temperature (°F)	Low Temperature (°F)	Precipitation (inches)
Thursday, December 10, 2015	118	80	62	0
Friday, December 11, 2015	129	84	69	0
Saturday, December 12, 2015	97	77	71	0.06
Sunday, December 13, 2015	40	75	50	1.78
Monday, December 14, 2015	150	75	51	0
Tuesday, December 15, 2015	136	75	59	0.13
Wednesday, December 16, 2015	93	73	51	1.14
Thursday, December 17, 2015	117	66	46	0
Friday, December 18, 2015	104	62	42	0
Saturday, December 19, 2015	94	64	46	0
Sunday, December 20, 2015	102	69	53	0
Monday, December 21, 2015	124	75	66	0.28
Tuesday, December 22, 2015	112	73	62	0.01
Wednesday, December 23, 2015	156	84	69	0
Thursday, December 24, 2015	129	80	64	0
Friday, December 25, 2015	51	86	73	0
Saturday, December 26, 2015	77	78	73	0.02
Sunday, December 27, 2015	40	77	44	0.71
Monday, December 28, 2015	100	53	39	0.01
Tuesday, December 29, 2015	126	53	41	0
Wednesday, December 30, 2015	103	55	48	0
Thursday, December 31, 2015	99	53	48	0
Friday, January 1, 2016	47	50	46	0
Saturday, January 2, 2016	75	50	44	0.01
Sunday, January 3, 2016	128	62	42	0.02
Monday, January 4, 2016	131	62	41	0
Total	2,678	Notes		
Average Daily Usage	103	Christmas: Friday, December 25, 2015		
Average Daily Usage (Weekday)	113	New Year's Day: Friday, January 1, 2016 Houston Independent School District – Winter Break:		
Average Daily Usage (Weekend)	82	Monday, December 21, 2015 – Monday, January 4, 2016		

*Weather conditions recorded at KMCJ.



Time of Day	Average Users Per Hour	Average Users Per Hour (Weekdays)	Average Users Per Hour (Weekends)
12:00 a.m.	0.3	0.2	0.4
1:00 a.m.	0.2	0.3	0.1
2:00 a.m.	0.2	0.2	0.1
3:00 a.m.	0.4	0.4	0.5
4:00 a.m.	0.3	0.3	0.1
5:00 a.m.	1.0	1.1	0.6
6:00 a.m.	3.3	3.9	2.0
7:00 a.m.	3.5	4.1	2.4
8:00 a.m.	5.2	5.7	4.1
9:00 a.m.	7.1	7.8	5.4
10:00 a.m.	7.0	6.8	7.0
11:00 a.m.	6.8	7.8	4.
12:00 p.m.	9.2	10.7	5.8
1:00 p.m.	7.8	9.2	4.
2:00 p.m.	7.8	7.9	7.0
3:00 p.m.	7.3	8.1	5.
4:00 p.m.	7.4	7.3	7.
5:00 p.m.	8.2	8.5	7.4
6:00 p.m.	5.5	6.4	3.
7:00 p.m.	4.2	4.6	3.
8:00 p.m.	3.9	4.4	2.
9:00 p.m.	2.3	3.1	0.
10:00 p.m.	2.7	2.6	2.
11:00 p.m.	1.4	1.1	2.



Counter B

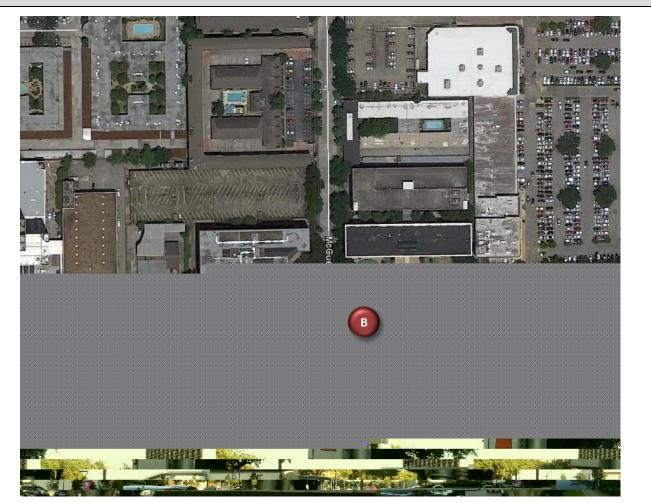
Westheimer Road Eastbound East of McCue Road

Location Information			
Location Name	Westheim	er Road Eastbound East of McCue Road	
Location Description	Sidewalk along Westheimer Road Eastbound East of McCue Road near The Galleria		
Jurisdiction	City of Ho	uston	
Agency Deployed	Houston-0	Galveston Area Council/Texas Transportation Institute	
GPS Coordinates	29°44'26.0	00"N, 95°27'50.51"W	
Surrounding Land Uses	North	Office, Hotel, Multi-Family Residential	
	South	Commercial/Retail	
	East	Commercial/Retail, Office	
	West	Commercial/Retail, Office, Hotel	
What object was device secured to?	Utility Pos	t	
Sidewalk Width	6'		
Buffer Width	9'		
Street Width	Seven-Lane Divided Roadway		
Parallel Parking	No		
Landscaping or Trees	Yes		
Sidewalk Pavement Type	Concrete		
ADA Ramps	Yes		
Sidewalk Condition	Good		
Speed Limit	35 miles p	er hour	
Street Lighting	Yes		
Street Traffic Volume	64,499 (50	000 Westheimer Road: 2011)	
Transit	Nearby (METRO Bus Stop 160' West along Westheimer Road Westbound at McCue Road)		
Shade	Yes		
Have counts been collected by H-GAC at this location before?	No		
Notes	Counter B stopped collecting data before the other counters, at approximately 9:45 p.m. on Friday, January 1, 2016.		

Trends

• Usage tends to be higher during weekends than on weekdays.

- On weekdays, usage increases as the day progresses, peaking in the late afternoon (3:00 p.m. 6:00 p.m.).
- During weekends, usage increases as the day progresses, peaking in the late afternoon (4:00 p.m. 5:00 p.m.).

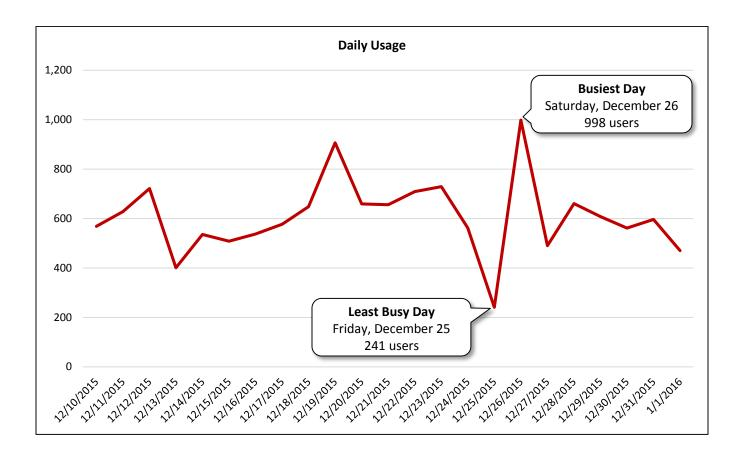




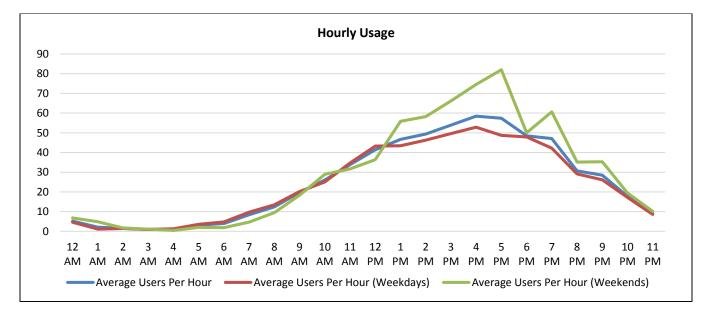
Daily Usage Westheimer Road Eastbound East of McCue Road				
		Select Weather Data*		
Date	Users	High Temperature (°F)	Low Temperature (°F)	Precipitation (inches)
Thursday, December 10, 2015	568	80	62	0
Friday, December 11, 2015	628	84	69	0
Saturday, December 12, 2015	721	77	71	0.06
Sunday, December 13, 2015	401	75	50	1.78
Monday, December 14, 2015	535	75	51	0
Tuesday, December 15, 2015	508	75	59	0.13
Wednesday, December 16, 2015	537	73	51	1.14
Thursday, December 17, 2015	577	66	46	0
Friday, December 18, 2015	648	62	42	0
Saturday, December 19, 2015	906	64	46	0
Sunday, December 20, 2015	659	69	53	0
Monday, December 21, 2015	656	75	66	0.28
Tuesday, December 22, 2015	709	73	62	0.01
Wednesday, December 23, 2015	729	84	69	0
Thursday, December 24, 2015	562	80	64	0
Friday, December 25, 2015	241	86	73	0
Saturday, December 26, 2015	998	78	73	0.02
Sunday, December 27, 2015	490	77	44	0.71
Monday, December 28, 2015	660	53	39	0.01
Tuesday, December 29, 2015	608	53	41	0
Wednesday, December 30, 2015	561	55	48	0
Thursday, December 31, 2015	596	53	48	0
Friday, January 1, 2016	470	50	46	0
Total	13,968	Notes		
Average Daily Usage	607	Christmas: Friday, December 25, 2015		
Average Daily Usage (Weekday)	576	New Year's Day: Friday, January 1, 2016 Houston Independent School District – Winter Break:		
Average Daily Usage (Weekend)	696	Monday, December 21, 2015 – Monday, January 4, 2016		

*Weather conditions recorded at KMCJ.

Note: Counter B stopped collecting data before the other counters, at approximately 9:45 p.m. on Friday, January 1, 2016.



Time of Day	Average Users Per Hour	Average Users Per Hour (Weekdays)	Average Users Per Hour (Weekends)
12:00 a.m.	5.2	4.6	6.8
1:00 a.m.	2.1	1.1	4.8
2:00 a.m.	1.5	1.5	1.7
3:00 a.m.	1.0	0.9	1.2
4:00 a.m.	1.1	1.3	0.5
5:00 a.m.	3.1	3.5	2.0
6:00 a.m.	4.0	4.8	1.8
7:00 a.m.	8.4	9.8	4.7
8:00 a.m.	12.4	13.5	9.5
9:00 a.m.	19.7	20.2	18.3
10:00 a.m.	26.1	25.1	29.0
11:00 a.m.	33.9	34.6	31.7
12:00 p.m.	41.4	43.2	36.3
1:00 p.m.	46.7	43.4	55.8
2:00 p.m.	49.4	46.3	58.2
3:00 p.m.	53.9	49.6	66.2
4:00 p.m.	58.5	52.8	74.5
5:00 p.m.	57.4	48.7	82.0
6:00 p.m.	48.4	47.9	50.0
7:00 p.m.	47.0	42.2	60.7
8:00 p.m.	30.7	29.1	35.2
9:00 p.m.	28.5	26.1	35.3
10:00 p.m.	17.8	17.2	19.5
11:00 p.m.	9.0	8.6	10.2



Counter C

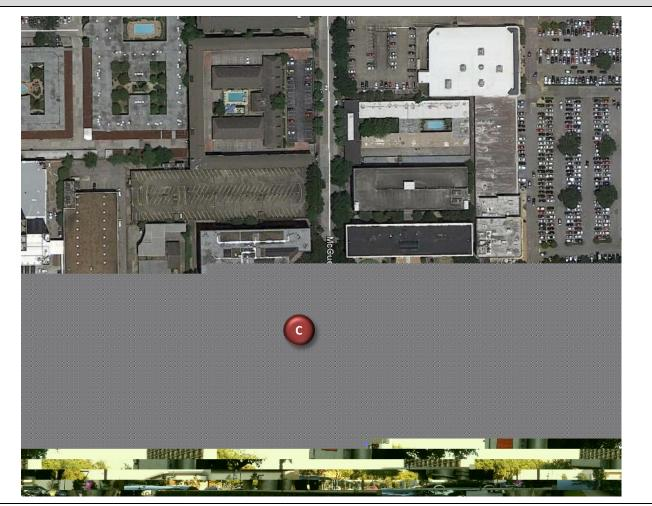
Westheimer Road Eastbound West of McCue Road

Location Information			
Location Name	Westhein	ner Road Eastbound West of McCue Road	
Location Description	Sidewalk along Westheimer Road Eastbound West of McCue Road near The Galleria		
Jurisdiction	City of Ho	uston	
Agency Deployed	Houston-0	Galveston Area Council	
GPS Coordinates	29°44'26.0	07"N, 95°27'51.86"W	
Surrounding Land Uses	North	Office, Hotel, Multi-Family Residential	
	South	Commercial/Retail	
	East	Commercial/Retail, Office	
	West	Commercial/Retail, Office, Hotel	
What object was device secured to?	Oak Tree	(First Oak Tree West of McCue Road)	
Sidewalk Width	6'		
Buffer Width	9'		
Street Width	Seven-Lane Divided Roadway		
Parallel Parking	No		
Landscaping or Trees	Yes		
Sidewalk Pavement Type	Concrete		
ADA Ramps	Yes		
Sidewalk Condition	Good		
Speed Limit	35 miles p	er hour	
Street Lighting	Yes		
Street Traffic Volume	64,499 (50	000 Westheimer Road: 2011)	
Transit	Nearby (METRO Bus Stop about 50' West along Westheimer Road Westbound)		
Shade	Yes		
Have counts been collected by H-GAC at this location before?	No		
Notes	Counter C stopped collecting data before the other counters, at approximately 6:00 p.m. on Monday, December 21, 2015.		

Trends

• Usage tends to be higher during weekends than on weekdays.

- On weekdays, usage increases as the day progresses, peaking in the late afternoon (4:00 p.m. 6:00 p.m.).
- During weekends, usage increases as the day progresses, peaking in the late afternoon (3:00 p.m. 6:00 p.m.).

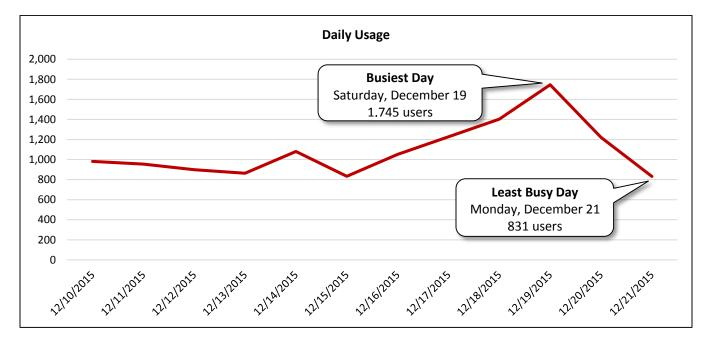


Location Information: PhotosImage 19: Sidewalk along Westheimer Road Facing EastImage 20: Sidewalk along Westheimer Road Facing Westheimer Road Facing

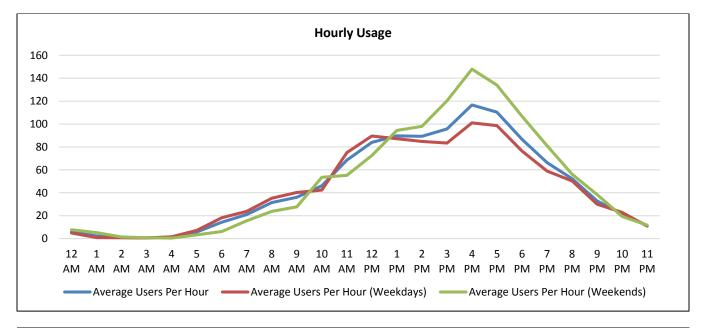
Daily Usage Westheimer Road Eastbound West of McCue Road				
		Select Weather Data*		
Date	Users	High Temperature (°F)	Low Temperature (°F)	Precipitation (inches)
Thursday, December 10, 2015	981	80	62	0
Friday, December 11, 2015	955	84	69	0
Saturday, December 12, 2015	899	77	71	0.06
Sunday, December 13, 2015	863	75	50	1.78
Monday, December 14, 2015	1080	75	51	0
Tuesday, December 15, 2015	834	75	59	0.13
Wednesday, December 16, 2015	1051	73	51	1.14
Thursday, December 17, 2015	1227	66	46	0
Friday, December 18, 2015	1403	62	42	0
Saturday, December 19, 2015	1745	64	46	0
Sunday, December 20, 2015	1221	69	53	0
Monday, December 21, 2015	831	75	66	0.28
Total	13,090	Notes		
Average Daily Usage	1,091	Christmas: Friday, December 25, 2015 New Year's Day: Friday, January 1, 2016 Houston Independent School District – Winter Break:		
Average Daily Usage (Weekday)	1,045			inter Break
Average Daily Usage (Weekend)	1,182	Monday, December 21, 2015 – Monday, January 4, 2016		

*Weather conditions recorded at KSGR.

Note: Counter C stopped collecting data before the other counters, at approximately 6:00 p.m. on Monday, December 21, 2015.



Time of Day	Eastbound West of McCue Road Average Users Per Hour	Average Users Per Hour	Average Users Per Hour	
Thine of Day	Average Osers i el fiour	(Weekdays)	(Weekends)	
12:00 a.m.	5.8	4.9	7.8	
1:00 a.m.	2.3	0.9	5.3	
2:00 a.m.	1.0	0.8	1.5	
3:00 a.m.	0.7	0.6	0.8	
4:00 a.m.	1.3	1.6	0.5	
5:00 a.m.	5.8	7.1	3.3	
6:00 a.m.	14.3	18.3	6.3	
7:00 a.m.	21.0	23.8	15.5	
8:00 a.m.	31.4	35.3	23.8	
9:00 a.m.	36.1	40.3	27.8	
10:00 a.m.	46.1	42.4	53.5	
11:00 a.m.	68.4	75.0	55.3	
12:00 p.m.	83.9	89.6	72.5	
1:00 p.m.	89.7	87.3	94.5	
2:00 p.m.	89.3	84.9	98.0	
3:00 p.m.	95.7	83.4	120.3	
4:00 p.m.	116.7	101.0	148.0	
5:00 p.m.	110.4	98.6	134.0	
6:00 p.m.	86.6	76.5	106.8	
7:00 p.m.	66.4	59.0	81.3	
8:00 p.m.	52.3	50.4	56.3	
9:00 p.m.	32.9	30.1	38.5	
10:00 p.m.	21.7	22.9	19.3	
11:00 p.m.	11.2	10.9	11.8	



Counter D

McCue Road Northbound North of Westheimer Road


Location Information				
Location Name	McCue Ro	McCue Road Northbound North of Westheimer Road		
Location Description	Sidewalk along McCue Road Northbound North of Westheimer Road near The Galleria			
Jurisdiction	City of Ho	uston		
Agency Deployed	Houston-0	Galveston Area Council/Texas Transportation Institute		
GPS Coordinates	29°44'27.	61"N, 95°27'50.97"W		
Surrounding Land Uses	North	Office, Hotel, Multi-Family Residential		
	South	Commercial/Retail		
	East	Office, Commercial Retail		
	West	Office, Commercial/Retail, Hotel		
What object was device secured to?	Light Post	(Second Light Post North of Westheimer Road)		
Sidewalk Width	4'			
Buffer Width	7'			
Street Width	Four-Lane Undivided Roadway			
Parallel Parking	No			
Landscaping or Trees	Yes			
Sidewalk Pavement Type	Brick Pavers			
ADA Ramps	Yes			
Sidewalk Condition	Fair (Som	e Cracking and Unevenness)		
Speed Limit	30 miles p	per hour		
Street Lighting	Yes			
Street Traffic Volume	Not Available			
Transit	Nearby (METRO Bus Stop 75' South at McCue Road/Westheimer Road Intersection)			
Shade	Yes			
Have counts been collected by H-GAC at this location before?	No			

Trends

• Usage tends to be higher on weekdays than during weekends.

• On weekdays, usage peaks midday (12:00 p.m. – 1:00 p.m.) and remains steady during the afternoon hours.

• During weekends, usage increases as the day progresses, peaking in the late afternoon (2:00 p.m. – 5:00 p.m.).



Location Information: Photos



Image 21: Sidewalk along McCue Road Facing North



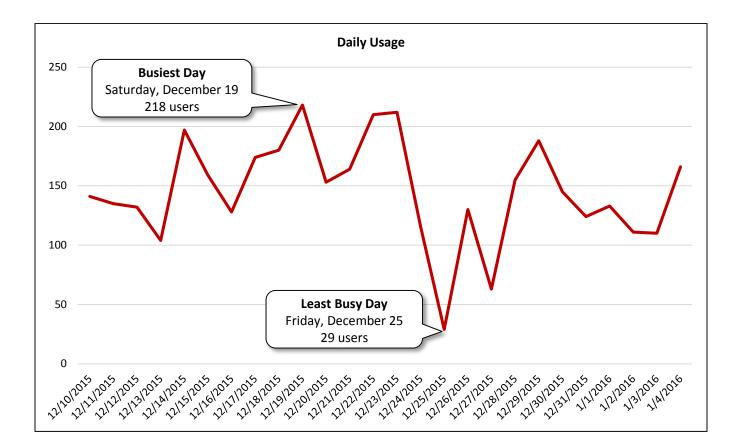
Image 22: Sidewalk along McCue Road Facing South

Daily Usage

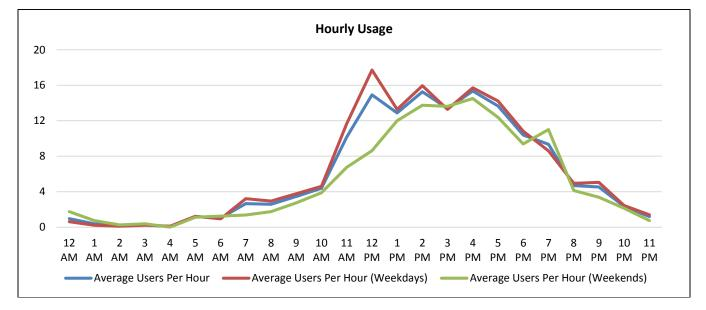
McCue Road Northbound North of Westheimer Road

		Select Weather Data*		
Date	Users	High Temperature (°F)	Low Temperature (°F)	Precipitation (inches)
Thursday, December 10, 2015	141	80	62	0
Friday, December 11, 2015	135	84	69	0
Saturday, December 12, 2015	132	77	71	0.06
Sunday, December 13, 2015	104	75	50	1.78
Monday, December 14, 2015	197	75	51	0
Tuesday, December 15, 2015	159	75	59	0.13
Wednesday, December 16, 2015	128	73	51	1.14
Thursday, December 17, 2015	174	66	46	0
Friday, December 18, 2015	180	62	42	0
Saturday, December 19, 2015	218	64	46	0
Sunday, December 20, 2015	153	69	53	0
Monday, December 21, 2015	164	75	66	0.28
Tuesday, December 22, 2015	210	73	62	0.01
Wednesday, December 23, 2015	212	84	69	0
Thursday, December 24, 2015	116	80	64	0
Friday, December 25, 2015	29	86	73	0
Saturday, December 26, 2015	130	78	73	0.02
Sunday, December 27, 2015	63	77	44	0.71
Monday, December 28, 2015	155	53	39	0.01
Tuesday, December 29, 2015	188	53	41	0
Wednesday, December 30, 2015	145	55	48	0
Thursday, December 31, 2015	124	53	48	0
Friday, January 1, 2016	133	50	46	0
Saturday, January 2, 2016	111	50	44	0.01
Sunday, January 3, 2016	110	62	42	0.02
Monday, January 4, 2016	166	62	41	0
Total	3,777	Notes		
Average Daily Usage	145	Christmas: Friday, December 25, 2015		
Average Daily Usage (Weekday)	153	New Year's Day: Friday, January 1, 2016 Houston Independent School District – Winter Break:		
Average Daily Usage (Weekend)	128	Monday, December 21, 2015 – Monday, January 4, 2016		

*Weather conditions recorded at KMCJ.



Time of Day	Average Users Per Hour	Average Users Per Hour	Average Users Per Hour
Time of Day	Average Users Per Hour	(Weekdays)	(Weekends)
12:00 a.m.	1.0	0.6	1.8
1:00 a.m.	0.4	0.2	0.8
2:00 a.m.	0.2	0.1	0.3
3:00 a.m.	0.3	0.2	0.4
4:00 a.m.	0.1	0.1	0.0
5:00 a.m.	1.2	1.2	1.1
6:00 a.m.	1.0	0.9	1.3
7:00 a.m.	2.7	3.2	1.4
8:00 a.m.	2.6	2.9	1.8
9:00 a.m.	3.5	3.8	2.8
10:00 a.m.	4.4	4.6	3.9
11:00 a.m.	10.2	11.7	6.8
12:00 p.m.	14.9	17.7	8.6
1:00 p.m.	12.9	13.3	12.0
2:00 p.m.	15.3	15.9	13.8
3:00 p.m.	13.4	13.3	13.6
4:00 p.m.	15.3	15.7	14.5
5:00 p.m.	13.7	14.2	12.4
6:00 p.m.	10.4	10.8	9.4
7:00 p.m.	9.3	8.6	11.0
8:00 p.m.	4.7	4.9	4.1
9:00 p.m.	4.5	5.1	3.4
10:00 p.m.	2.3	2.4	2.1
11:00 p.m.	1.2	1.4	0.8




Counter E

McCue Road Southbound North of Westheimer Road

Location Information			
Location Name	McCue Ro	oad Southbound North of Westheimer Road	
Location Description	Sidewalk along McCue Road Southbound North of Westheimer Road near The Galleria		
Jurisdiction	City of Ho	uston	
Agency Deployed	Houston-O	Galveston Area Council/Texas Transportation Institute	
GPS Coordinates	29°44'27.0	63"N, 95°27'51.57"W	
Surrounding Land Uses	North	Office, Hotel, Multi-Family Residential	
	South	Commercial/Retail	
	East	Office, Commercial Retail	
	West	Office, Commercial/Retail, Hotel	
What object was device secured to?	Light Post	(Second Light Post North of Westheimer Road)	
Sidewalk Width	6'		
Buffer Width	2.5'		
	(Note: Buffer surfaced with textured pavers.)		
Street Width	Four-Lane Undivided Roadway		
Parallel Parking	No		
Landscaping or Trees	Yes		
Sidewalk Pavement Type	Brick Pavers		
ADA Ramps	Yes		
Sidewalk Condition	Good		
Speed Limit	30 miles p	ber hour	
Street Lighting	Yes		
Street Traffic Volume	Not Available		
Transit	Yes (METRO Bus Stop 150' South at McCue Road/Westheimer Road Intersection)		
Shade	Yes		
Have counts been collected by H-GAC at this location before?	No		

Trends

- At the end of the deployment period, Counter E was found on the ground at the bottom of the post it was attached to, which may have impacted data collected.
- Usage tends to be slightly higher on weekdays than during weekends.
- Daily usage varied significantly. On 15 days, more than 250 people used the sidewalk. On five days, less than 25 people used the sidewalk.
- On weekdays, usage generally increases as the day progresses, peaking in the late afternoon (4:00 p.m. 6:00 p.m.).
- During weekends, usage increases as the day progresses, peaking in the late afternoon (4:00 p.m. 5:00 p.m.).



Location Information: Photos





Image 24: Sidewalk along McCue Road Facing South

Daily Usage

McCue Road Southbound North of Westheimer Road

		Select Weather Data*		
Date	Users	High Temperature (°F)	Low Temperature (°F)	Precipitation (inches)
Thursday, December 10, 2015	373	80	62	0
Friday, December 11, 2015	392	84	69	C
Saturday, December 12, 2015	323	77	71	0.06
Sunday, December 13, 2015	249	75	50	1.78
Monday, December 14, 2015	452	75	51	C
Tuesday, December 15, 2015	481	75	59	0.13
Wednesday, December 16, 2015	5	73	51	1.14
Thursday, December 17, 2015	281	66	46	0
Friday, December 18, 2015	376	62	42	0
Saturday, December 19, 2015	376	64	46	C
Sunday, December 20, 2015	9	69	53	C
Monday, December 21, 2015	0	75	66	0.28
Tuesday, December 22, 2015	0	73	62	0.01
Wednesday, December 23, 2015	14	84	69	C
Thursday, December 24, 2015	267	80	64	(
Friday, December 25, 2015	59	86	73	(
Saturday, December 26, 2015	307	78	73	0.02
Sunday, December 27, 2015	67	77	44	0.71
Monday, December 28, 2015	179	53	39	0.01
Tuesday, December 29, 2015	331	53	41	C
Wednesday, December 30, 2015	286	55	48	C
Thursday, December 31, 2015	290	53	48	C
Friday, January 1, 2016	188	50	46	C
Saturday, January 2, 2016	268	50	44	0.01
Sunday, January 3, 2016	206	62	42	0.02
Monday, January 4, 2016	252	62	41	0
Total	6,031	Notes		
Average Daily Usage	232	-	Christmas: Friday, December 25, 2015	
Average Daily Usage (Weekday)	235		New Year's Day: Friday, January 1, 2016 Houston Independent School District – Winter Break:	
Average Daily Lleage (Meakand)	226			

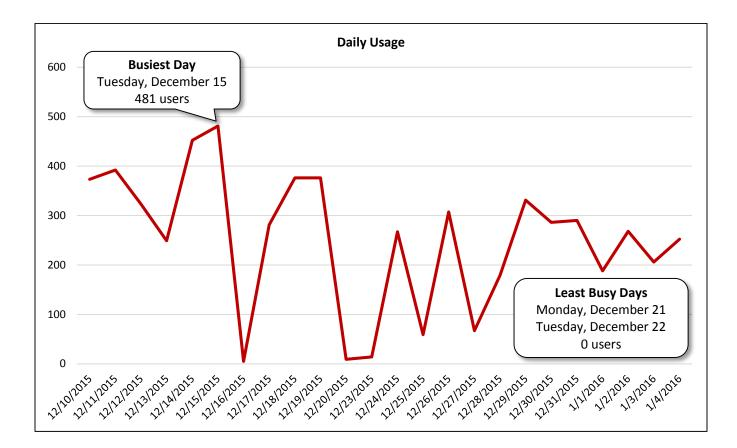
Average Daily Usage (Weekend) *Weather conditions recorded at KMCJ.

Note:

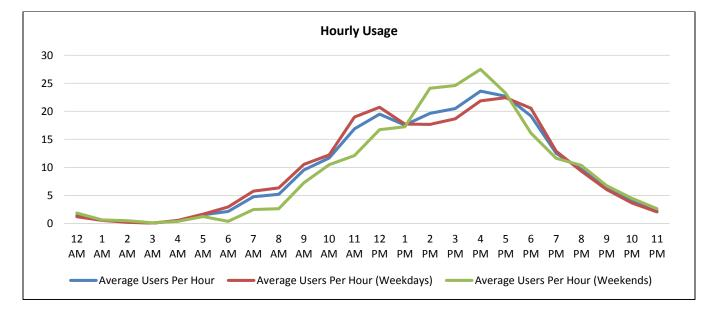
At the end of the deployment period, Counter E was found on the ground at the bottom of the post it was attached to, which may have impacted data collected.

Monday, December 21, 2015 – Monday, January 4, 2016

226



Hourly Usage McCue Road Southbound North of Westheimer Road			
Time of Day	Average Users Per Hour	Average Users Per Hour (Weekdays)	Average Users Per Hour (Weekends)
12:00 a.m.	1.4	1.2	1.9
1:00 a.m.	0.6	0.6	0.6
2:00 a.m.	0.3	0.2	0.5
3:00 a.m.	0.1	0.1	0.1
4:00 a.m.	0.5	0.6	0.4
5:00 a.m.	1.5	1.7	1.3
6:00 a.m.	2.2	2.9	0.4
7:00 a.m.	4.8	5.8	2.5
8:00 a.m.	5.2	6.3	2.6
9:00 a.m.	9.5	10.6	7.3
10:00 a.m.	11.7	12.2	10.5
11:00 a.m.	16.9	19.0	12.1
12:00 p.m.	19.5	20.7	16.8
1:00 p.m.	17.6	17.7	17.3
2:00 p.m.	19.7	17.7	24.1
3:00 p.m.	20.5	18.7	24.6
4:00 p.m.	23.6	21.9	27.5
5:00 p.m.	22.7	22.4	23.3
6:00 p.m.	19.2	20.6	16.1
7:00 p.m.	12.5	12.9	11.6
8:00 p.m.	9.7	9.3	10.4
9:00 p.m.	6.3	6.1	6.8
10:00 p.m.	3.9	3.7	4.5
11:00 p.m.	2.2	2.1	2.6



Counter F

Westheimer Road Westbound West of McCue Road

Location Information			
Location Name	Westheimer Road Westbound West of McCue Road		
Location Description	Sidewalk along Westheimer Road Westbound West of McCue Road near The Galleria		
Jurisdiction	City of Houston		
Agency Deployed	Houston-Galveston Area Council/Texas Transportation Institute		
GPS Coordinates	29°44'26.89"N, 95°27'53.02"W		
Surrounding Land Uses	North	Office, Hotel, Multi-Family Residential	
	South	Commercial/Retail	
	East	Office, Commercial/Retail	
	West	Office, Commercial/Retail, Hotel	
What object was device secured to?	Light Post		
Sidewalk Width	8'		
Buffer Width	1.5'		
Street Width*	Seven-Lane Divided Roadway		
Parallel Parking	No		
Landscaping or Trees	Yes		
Sidewalk Pavement Type	Concrete		
ADA Ramps	Yes		
Sidewalk Condition	Good		
Speed Limit	35 miles per hour		
Street Lighting	Yes		
Street Traffic Volume	64,499 (5000 Westheimer Road: 2011)		
Transit	Nearby (METRO Bus Stop 200' East at Westheimer Road/McCue Road Intersection)		
Shade	Intermittent Shade		
Have counts been collected by H-GAC at this location before?	No		
Notes	Counter F stopped collecting data before the other counters, at approximately 3:35 p.m. on Thursday, December 24, 2015.		

Trends

• Counter F was vandalized sometime during the deployment period, which may have impacted data collected.

- Daily usage varied significantly. Further data collection may be necessary to determine pedestrian/bicycle travel patterns in the area.
- Usage tends to be slightly higher on weekdays than during weekends.
- On weekdays, usage is highest in the late afternoon and evening (4:00 p.m. 8:00 p.m.). Peak usage on weekdays may be skewed, as usage was abnormally high the evening of Wednesday, December 16.
- During weekends, usage peaks in the late afternoon (4:00 p.m. 5:00 p.m.).

Location Information: Photos



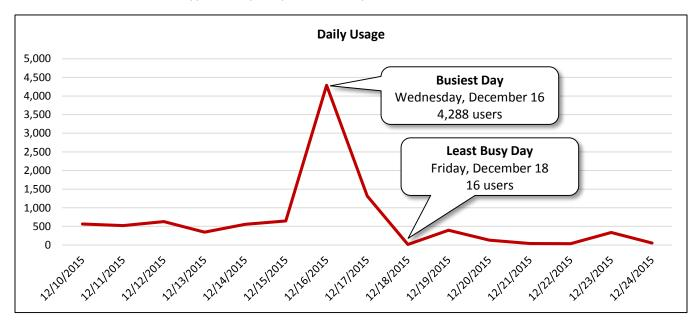


Image 26: Sidewalk along Westheimer Road Facing West

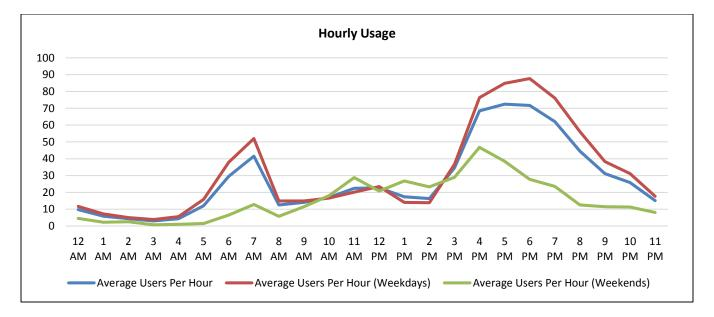
Daily Usage Westheimer Road Westbound West of McCue Road				
		Select Weather Data*		
Date	Users	High Temperature (°F)	Low Temperature (°F)	Precipitation (inches)
Thursday, December 10, 2015	565	80	62	0
Friday, December 11, 2015	523	84	69	0
Saturday, December 12, 2015	630	77	71	0.06
Sunday, December 13, 2015	347	75	50	1.78
Monday, December 14, 2015	554	75	51	0
Tuesday, December 15, 2015	645	75	59	0.13
Wednesday, December 16, 2015	4,288	73	51	1.14
Thursday, December 17, 2015	1,317	66	46	0
Friday, December 18, 2015	16	62	42	0
Saturday, December 19, 2015	395	64	46	0
Sunday, December 20, 2015	129	69	53	0
Monday, December 21, 2015	40	75	66	0.28
Tuesday, December 22, 2015	37	73	62	0.01
Wednesday, December 23, 2015	337	84	69	0
Thursday, December 24, 2015	54	80	64	0
Total	9,877	Notes		
Average Daily Usage	658		Christmas: Friday, December 25, 2015	
Average Daily Usage (Weekday)	761	New Year's Day: Friday, January 1, 2016 Houston Independent School District – Winter Break:		
Average Daily Usage (Weekend)	375		Monday, December 21, 2015 – Monday, January 4, 2016	

*Weather conditions recorded at KSGR.

Note: Counter F was vandalized sometime during the deployment period, which may have impacted data collected. It stopped collecting data before the other counters, at approximately 3:35 p.m. on Thursday, December 24, 2015.



Hourly Usage Westheimer Road Westbound West of McCue Road			
Time of Day	Average Users Per Hour	Average Users Per Hour (Weekdays)	Average Users Per Hour (Weekends)
12:00 a.m.	9.7	11.6	4.5
1:00 a.m.	5.9	7.2	2.3
2:00 a.m.	4.3	5.0	2.5
3:00 a.m.	3.0	3.8	0.8
4:00 a.m.	4.3	5.5	1.0
5:00 a.m.	12.0	15.8	1.5
6:00 a.m.	29.5	37.9	6.5
7:00 a.m.	41.5	52.0	12.8
8:00 a.m.	12.5	14.9	5.8
9:00 a.m.	14.0	14.9	11.5
10:00 a.m.	17.0	16.6	18.0
11:00 a.m.	22.4	20.1	28.8
12:00 p.m.	22.7	23.5	20.8
1:00 p.m.	17.4	14.0	26.8
2:00 p.m.	16.3	13.8	23.3
3:00 p.m.	34.6	36.6	29.0
4:00 p.m.	68.5	76.4	46.8
5:00 p.m.	72.5	84.8	38.5
6:00 p.m.	71.7	87.6	27.8
7:00 p.m.	62.1	76.1	23.5
8:00 p.m.	44.5	56.1	12.5
9:00 p.m.	31.1	38.3	11.5
10:00 p.m.	25.9	31.2	11.3
11:00 p.m.	15.1	17.6	8.0



Participants

Houston-Galveston Area Council: Pedestrian-Bicyclist Planning www.h-gac.com/go/pedbike

Texas Transportation Institute http://tti.tamu.edu/