



Our vision Provide excellent customer service by investing in infrastructure improvements, proactive communication, staff development and cost efficiencies Galveston County WCID #1 Dickinson's Water, District



What is H-GAC?

Austin Waller

Colorado

Fort Bend

Galveston

H-GAC 13 Counties & City of Houston

Serving Today • Planning for Tomorrow

8

h-gac.com



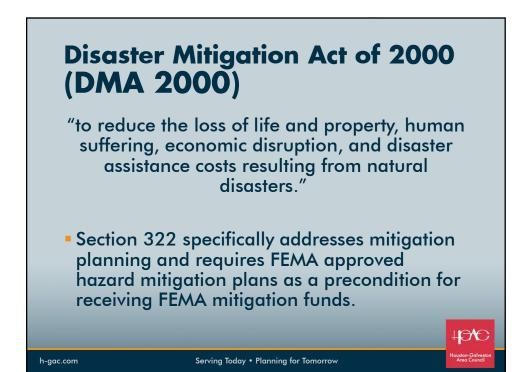
What is Hazard Mitigation Planning?

- Any action taken to reduce or eliminate the long-term risk to life, personal injury, and property damage that can result from a disaster
- The Hazard Mitigation Plan will assess the potential risk that natural hazards pose to buildings, infrastructure and equipment owned by WCID#1.

Serving Today • Planning for Tomorrow

10

h-gac.com



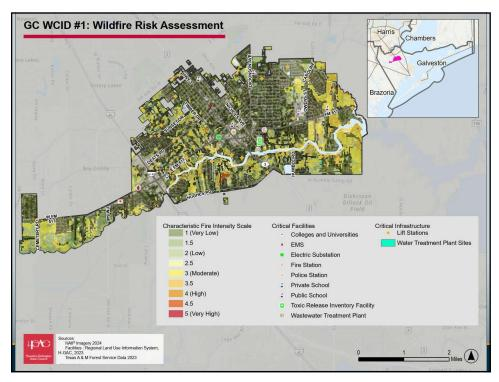




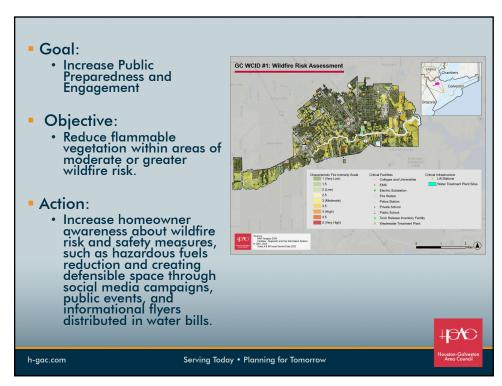




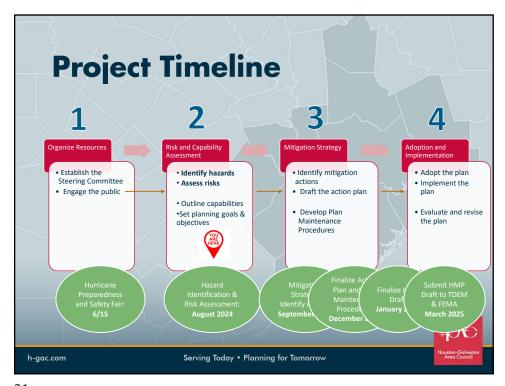


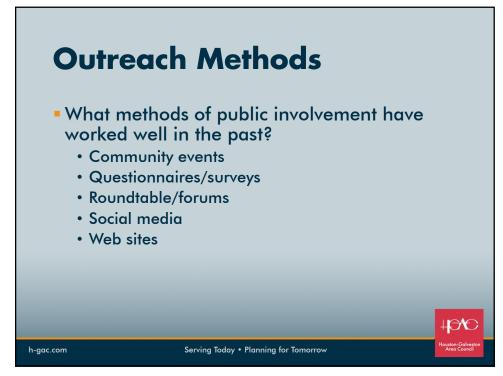


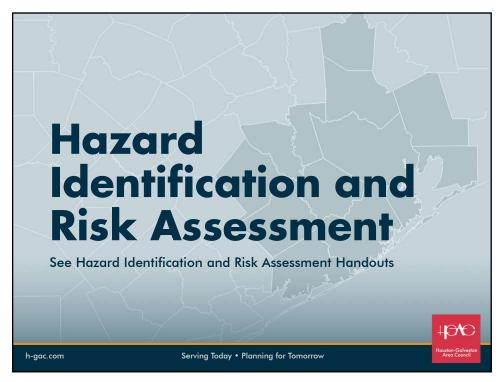












Hazard Identification		
City of Galveston Biologic Event Coastal Erosion Environmental Disaster Extreme Cold Extreme Heat Drought & Expansive Soils Fire (Wild & Urban) Flooding Hail Lightning Sea Level Change Tornado & Waterspout Tsunami Tropical Systems and Hurricanes Windstorm Winter Storm	Port of Galveston Coastal erosion/ land subsidence Cold Wave Drought Flooding Fog Heat Wave Hurricanes and tropical storms Lightning Pandemic Thunderstorms Tornadoes Winter storms	Chambers County Climate Change Drought Extreme Temperatures (heat and cold) Flooding (Street/Land) Flooding Geologic ULandslide, sinkholes, subsidence) Hurricane/Tropical Storm Tornado Severe Weather Unigh winds, lightning, hall) Severe Winter Storms Ublizzard, heavy snow, ice
h-gac.com	Serving Today • Planning for Tomorrow	Houston-Galveston Area Council



