## 2024 H-GAC Lidar Program

Jochen Floesser

Director Data Analytics & Research



## **Lidar Uses**

- Hazard Assessments
  - Inundation Mapping
  - Flood Mitigation & Resiliency
  - Drainage Analyses & Runoff Modeling hydro-flattened / hydro-enforced digital elevation models (DEMs)
- Vegetative / Canopy Cover
  - Utility / airport obstructions
- Feature Delineation & Mapping
  - Water bodies / wetlands / shorelines
  - Vegetation & land cover
  - Man-made structures
- Planning & Infrastructure
  - 3-D building / roadway models
- Agriculture, Forestry
- Geology, Mining, Energy

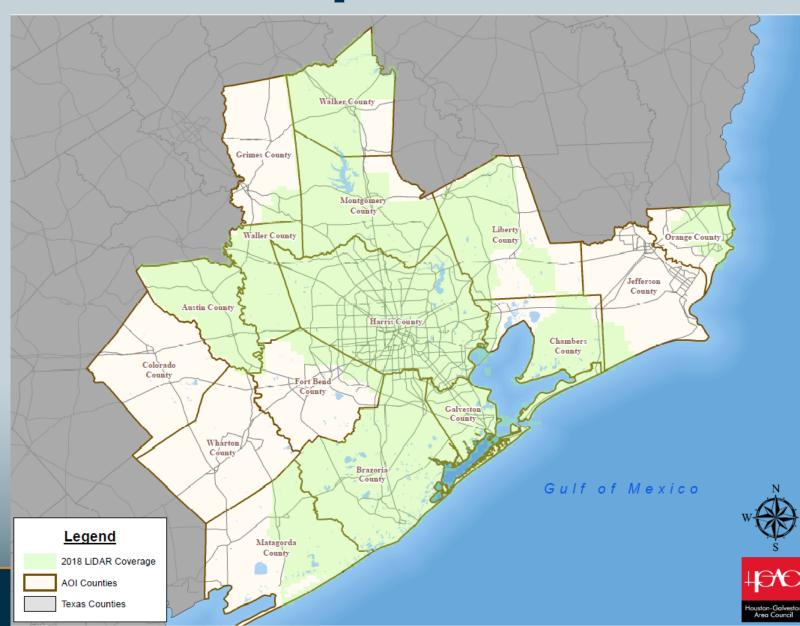






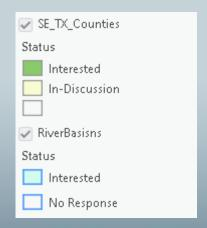
## 2018 Lidar Project

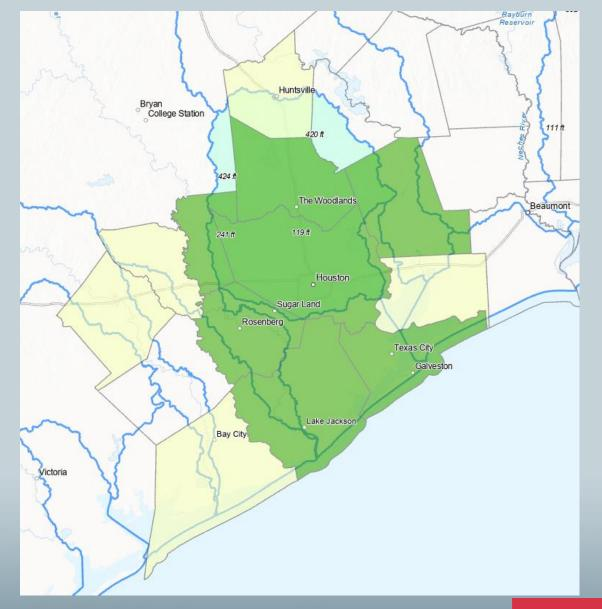
- Project Area
  - 5 full + 7 partial counties
  - ~9,800 square miles
- 4 pts/m<sup>2</sup>
- Hydro-flattened Bare-Earth Digital Elevation Models (DEMs)



# 2024 Potential Partners (as of Feb. '23)

- Local
- Regional
- State (\$?)
- Federal (\$?)







## Stakeholders

#### Local

- City of Houston, Pearland
- Harris Co. Flood Control
- Harris Co. Appraisal District
- Port of Houston
- 13 counties: Liberty, Ft. Bend, Harris, Montgomery, Colorado, Waller, ...

#### State

- TX Water Board TX Natural Resources Information System (TNRIS)
- TX Division of Emergency Mgt. (TDEM)
- TX Dept. of Transportation (TxDOT)
- Texas A&M Forest Service
- General Land Office (GLO)
- TX Park & Wildlife Dept. (TPWD)
- TX Commission on Environmental Quality (TCEQ)

#### Regional

- Harris / Galveston / Ft. Bend County Subsidence District
- San Jacinto, Lower Colorado, Brazos, Trinity River Authorities

#### Federal

- U.S. Geological Survey (USGS)
- U.S. Army Corps of Engineers HQ & Galveston (USACE SWG)
- National Atmospheric & Oceanic Agency (NOAA)
- Natural Resources Conservation Service (NRCS)
- Environmental Protection Agency (EPA)
- Federal Emergency Mgt. Agency (FEMA)
- U.S. Forest Service




## 2024 Lidar Scope


- Acquisition timeframe February 2024 ('leaf-off')
- Resolution / Point Density (USGS Quality Levels):


Quality Level	Point Density	DEM Resolution	Vertical Accuracy
QL 2	>= 2 pts/m <sup>2</sup>	1 m / 2ft	10 cm RMSE <sub>z</sub>
QL 2+	>= 4 pts/m <sup>2</sup>	0.5 m / 1 ft	10 cm RMSE <sub>z</sub>
QL 1	>= 8 pts/m <sup>2</sup>	0.5 m / 1 ft	10 cm RMSE <sub>z</sub>
QL 0	>= 8 pts/m <sup>2</sup>	0.5 m / 1 ft	5 cm RMSE <sub>z</sub>


#### Products:

- Classified point cloud: ground, vegetation (high, medium, low), structures, water, other/noise
- Hydro delineation breaklines
- Digital elevation models (DEMs)
  - Hydro-flattened water bodies >2 ac, >100 ft
  - Hydro-enforced? for drainage modeling
- Building footprint extraction?
- Cost ~\$250-300 / mi<sup>2</sup>









## **Tentative Timeline**

- Winter / Spring 2023
  - Initial outreach to stakeholders
  - Form interest group / round-table discussions
  - Secure commitments
- Late Spring / early summer 2023
  - Finalize scope (project area, deliverables, specifications)
  - Decide on funding / business model
  - Finalize partner agreements (cost share)
- Fall 2023
  - Issue RFP or submit application for funding
  - Vendor selection
- Winter 2024 (Feb)
  - Leaf-off acquisition
- Summer / Fall 2024
  - Product delivery



### Contact

#### Jochen Floesser

- Director Data Analytics & Research
- 346-272-9743 (m)
- jochen.floesser@h-gac.com

#### Thushara Ranatunga

- Remote Sensing Project Manager
- 832-681-2551
- thushara.ranatunga@h-gac.com

