Duningt No.	Pusic of Name	Daisa Francisca				Pro	ojected Allocati	ons by Fiscal Year	,				2040 2000 TOTAL
Project No.	Project Name	Prior Funding	18/19	19/20	20/21	21/22	22/23	23/24	24/25	25/26	26/27	27/28	2018–2028 TOTAL
Facilities													
FC-027	City Hall Renovation - City Hall	-	950,000	5,900,000	5,000,000	2,000,000	-	-	-	-	-	-	13,850,000
TBD	City Hall Renovation - Police Station	-	-	-	-	-	-	1,905,000	-	-	-	-	1,905,000
TBD	Fire Substation 2	-	-	398,000	2,716,000	-	-	-	-	-	-	-	3,114,000
Transportatio	n												
RD-020	Langston Blvd. from Eagle Dr. to Grand Parkway	-	2,250,000	6,000,000	-	-	-	-	-	-	-	-	8,250,000
RD-021	Perry Ave. from FM 1409 to FM 565	-	833,750	6,600,000	-	-	-	-	-	-	-	-	7,433,750
RD-022	Lakes of Champions Blvd. from Cotton Bayou to Perry Ave.	-	300,000	-	-	-	-	-	-	5,470,800	-	-	5,770,800
RD-017	Street Resurfacing - Phase 4	-	3,565,000	-	-	-	-	-	-	-	-	-	3,565,000
RD-024	Street Resurfacing - Phase 5	-	650,000	4,000,000	-	-	-	4,416,323	-	-	-	-	9,066,323
RD-006	Grand Parkway Gateway Enhancements	-	100,000	-	157,000	531,000	-	1,657,000	-	-	-	-	2,445,000
TBD	Interstate 10 Gateway Enhancements	-	-	128,000	-	-	-	2,209,000	-	-	-	-	2,337,000
TBD	Langston Blvd. from Eagle Dr. to Grand Parkway - Complete Boulevard, Landscaping, Hardscaping, Illumination	-	-	-	-	-	-	-	-	-	-	4,206,000	4,206,000
TBD	Perry Ave. from WWTP to FM 1409	-	-	149,000	1,229,000	-	-	-	-	-	-	-	1,378,000
TBD	FM 565 Reconstruction	-	-	-	-	-	-	-	-	-	18,043,000	-	18,043,000
TBD	Eagle Dr. from FM 565 to SH 146	-	-	-	-	-	-	-	-	27,368,000	-	-	27,368,000
Parks and Re	ecreation			•	<u> </u>	•		•		•	•		
TBD	Hackberry Park	-	-	-	1,000,000	1,000,000	-	1,000,000	1,000,000	2,000,000	2,000,000	1,000,000	9,000,000
Drainage													
DR-010	Drainage Master Plan	-	350,000	-	-	-	-	-	-	-	-	-	350,000
TBD	Cherry Point Drainage – Conveyance Solution	-	-	-	625,000	5,307,000	-	-	-	-	-	-	5,932,000
TBD	Cotton Bayou Diversion Channel	-	-	-	-	-	-	-	-	-	-	13,272,700	13,272,700
Water													
WA-007	12" Waterline from Magnolia Landing to Langston Blvd.	-	1,500,000	1,250,000	-	-	-	-	-	-	-	-	2,750,000
TBD	Waterline Hatcherville	-	-	-	-	-	-	-	4,958,487	-	-	-	4,958,487
TBD	12" Waterline along North SH 146	-	-	-	-	107,000	1,516,000	-	-	-	-	-	1,623,000
TBD	Perry Well Rehabilitation	-	100,000	-	-	-	-	-	-	-	-	-	100,000
Wastewater													
SS-002	Wastewater Treatment Plant (WWTP) Reconstruction	-	1,000,000	3,600,000	6,500,000	6,500,000	-	-	1,500,000	9,500,000	9,000,000	-	37,600,000
TBD	Lift Station Abandonment	-	-	3,224,000	-	-	-	-	-	-	-	-	3,224,000
TBD	Southern East-West Deep Sewer	-	-	-	-	- 1		7,874,000	-	-		-	7,874,000
Miscellaneou	s												
N/A	Salaries	-	1,131,593	1,188,173	1,247,581	1,309,960	1,375,458	1,444,231	1,516,443	1,592,265	1,671,878	1,755,472	14,233,055
TOTAL		-	12,730,343	32,437,173	18,474,581	16,754,960	2,891,458	20,505,554	8,974,930	45,931,065	30,714,878	20,234,172	209,649,115

Assumptions

⁽¹⁾ Cost estimates provided by Jones and Carter include 10% contingency.

⁽²⁾ Design costs assumed to be 15% of construction costs unless otherwise noted.

^{(3) 2%} inflation applied to land acquisition, design, and construction costs unless otherwise noted. Inflation not applied to 18/19 projects.

Funding Courses	Dries Funding				Р	rojected Allocation	ns by Fiscal Yea	ır				2018–2028 TOTAL
Funding Sources	Prior Funding	18/19	19/20	20/21	21/22	22/23	23/24	24/25	25/26	26/27	27/28	2018-2028 TOTAL
Bond - Series 2014	-	400,000	-	-	-	-	-	-	-	-	-	400,000
Bond - Series 2015	-	2,231,593	100,000	-	-	-	-	-	-	-	-	2,331,593
Bond - Series 2016	-	3,950,000	149,000	-	-	-	-	-	-	-	-	4,099,000
Bond - Series 2017A	-	2,648,750	398,000	3,945,000	-	-	-	-	-	-	-	6,991,750
Bond - Series 2019	-	3,500,000	19,538,173	5,697,581	-	-	-	-	-	-	-	28,735,754
Bond - Series 2020	-	-	9,028,000	6,250,000	6,500,000	-	-	-	-	-	-	21,778,000
Bond - Series 2021	-	-	-	1,957,000	2,009,960	-	-	-	-	-	-	3,966,960
Bond - Series 2022	-	-	-	-	2,831,000	1,375,458	-	-	-	-	-	4,206,458
Bond - Series 2024	-	-	-	-	-	-	12,631,554	3,016,443	500,000	-	-	16,147,997
Bond - Series 2025	-	-	-	-	-	-	-	5,958,487	10,592,265	9,000,000	-	25,550,752
Bond - Series 2026	-	-	-	-	-	-	-	-	7,470,800	1,671,878	-	9,142,678
Bond - Series 2027	-	-	-	-	-	-	-	-	-	2,000,000	1,755,472	3,755,472
Bond - Series 2028	-	-	-	-	-	-	-	-	-	-	5,206,000	5,206,000
Grant	-	-	2,418,000	468,750	3,980,250	-	5,905,500	-	21,894,400	14,434,400	9,954,525	59,055,825
Impact fees	-	-	-	-	107,000	1,516,000	-	-	-	-	-	1,623,000
Unallocated funds	-	-	806,000	156,250	1,326,750	-	1,968,500	-	5,473,600	3,608,600	3,318,175	16,657,875
TOTAL	-	12,730,343	32,437,173	18,474,581	16,754,960	2,891,458	20,505,554	8,974,930	45,931,065	30,714,878	20,234,172	209,649,115

Project Name	City Hall Renovation - City Hall	SOLUTE IN
Project Category	City Funded Facilities	
Project Number	FC-027	1
Project Description	Design and construction of City Hall expansion building. Includes remodeling of existing old senior center to convert into new council chambers and courts.	See As
Project Justification	City population growth requires additional staff. Existing facility is not large enough to accommodate required staff for the expected population growth of 30,000 people by 2035.	



- Notes:
 (1) Construction cost from city staff.
 (2) Design costs assumed to be 15% of construction cost.
 (3) No inflation applied to active project.

Project Coats	Prior Budget	Projected Allocations by Fiscal Year											
Project Costs	Prior Budget	18/19	19/20	20/21	21/22	22/23	23/24	24/25	25/26	26/27	27/28	TOTAL	
Land Acquisition												-	
Design and Surveying		950,000	900,000									1,850,000	
Construction			5,000,000	5,000,000	2,000,000							12,000,000	
Contingency and Inflation												-	
TOTAL	-	950,000	5,900,000	5,000,000	2,000,000	-	-	-	-	-	-	13,850,000	

- " -			Projected Allocations by Fiscal Year												
Funding Sources	Prior Funding	18/19	19/20	20/21	21/22	22/23	23/24	24/25	25/26	26/27	27/28	TOTAL			
Bond - Series 2014		50,000										50,000			
Bond - Series 2015		900,000	100,000									1,000,000			
Bond - Series 2016												-			
Bond - Series 2017A												-			
Bond - Series 2019			5,800,000	4,200,000								10,000,000			
Bond - Series 2020												-			
Bond - Series 2021				800,000	700,000							1,500,000			
Bond - Series 2022					1,300,000							1,300,000			
Bond - Series 2024												-			
Bond - Series 2025												-			
Bond - Series 2026												-			
Bond - Series 2027												-			
Bond - Series 2028												-			
Grant												-			
Impact fees												-			
Unallocated funds												-			
TOTAL	-	950,000	5,900,000	5,000,000	2,000,000	-	-	-	-	-	-	13,850,000			

Project Name	City Hall Renovation - Police Station	Marie and the state of the stat
Project Category	City Funded Facilities	
Project Number	TBD	
Project Description	Interior updates to the Mont Belvieu Police Department facility located within the City Hall Complex.	
Project Justification	Aging facilities at the Police Department require modernization in order to effectively serve the community.	P. FM 565

Notes: (1) Construction cost from city staff.

Project Coate	Dries Budget	Projected Allocations by Fiscal Year												
Project Costs	Prior Budget	18/19	19/20	20/21	21/22	22/23	23/24	24/25	25/26	26/27	27/28	TOTAL		
Land Acquisition												-		
Design and Surveying							225,000					225,000		
Construction							1,500,000					1,500,000		
Contingency and Inflation							180,000					180,000		
TOTAL	-	-	-	-	-	-	1,905,000	-	-	-	-	1,905,000		

F all a Oa aaa	Barrier and a					Projected Allocat	ions by Fiscal Year	r				TOTAL
Funding Sources	Prior Funding	18/19	19/20	20/21	21/22	22/23	23/24	24/25	25/26	26/27	27/28	TOTAL
Bond - Series 2014												-
Bond - Series 2015												-
Bond - Series 2016												-
Bond - Series 2017A												-
Bond - Series 2019												-
Bond - Series 2020												-
Bond - Series 2021												-
Bond - Series 2022												-
Bond - Series 2024							1,905,000					1,905,000
Bond - Series 2025												-
Bond - Series 2026												-
Bond - Series 2027												-
Bond - Series 2028												-
Grant												-
Impact fees												-
Unallocated funds												-
TOTAL	-	-	-	-	-	-	1,905,000	-	-	-	-	1,905,000

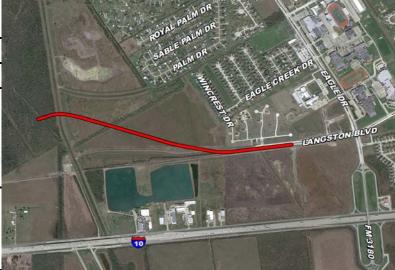
Project Name	Fire Substation 2			
Project Category	City Funded Facilities			
Project Number	TBD			
Project Description	Construction of new fire station facility located at the intersection of FM 1409 and Perry Ave.	PERRYAVE	3	
Project Justification	Area population growth requires additional fire service in order to effectively serve the community.			

Notes: (1) Construction cost from city staff.

Project Coate	Dries Budget		Projected Allocations by Fiscal Year												
Project Costs	Prior Budget	18/19	19/20	20/21	21/22	22/23	23/24	24/25	25/26	26/27	27/28	TOTAL			
Land Acquisition												-			
Design and Surveying			390,000									390,000			
Construction				2,610,000								2,610,000			
Contingency and Inflation			8,000	106,000								114,000			
TOTAL	-	-	398,000	2,716,000	-	-	-	-	-	-	-	3,114,000			

Frankling Occurred	Daise Francisco					Projected Allocati	ions by Fiscal Yea	ar				TOTAL
Funding Sources	Prior Funding	18/19	19/20	20/21	21/22	22/23	23/24	24/25	25/26	26/27	27/28	TOTAL
Bond - Series 2014												-
Bond - Series 2015												-
Bond - Series 2016												-
Bond - Series 2017A			398,000	2,716,000								3,114,000
Bond - Series 2019												-
Bond - Series 2020												-
Bond - Series 2021												-
Bond - Series 2022												-
Bond - Series 2024												-
Bond - Series 2025									-			-
Bond - Series 2026												-
Bond - Series 2027												-
Bond - Series 2028												-
Grant												-
Impact fees												-
Unallocated funds												-
TOTAL	-	-	398,000	2,716,000	-	-	-	-	-	-	-	3,114,000

Project Name	Langston Blvd. from Eagle Dr. to Grand Parkway	
Project Category	Transportation	
Project Number	RD-020	100
Project Description	Extend Langston Boulevard 0.8 miles to proposed Grand Parkway intersection. Construct as a two-lane, undivided 24-foot concrete roadway with curbs and storm sewer. Design to allow for future expansion to four-lane divided boulevard. Includes cost of mitigating impacts to wetlands.	
Project Justification	Roadway extension is needed to serve proposed Grand Parkway overpass and better connect the city to the regional transportation system. New east-west thoroughfare will increase transportation options for the community.	

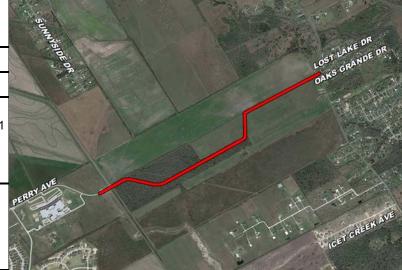


- (1) At the time of this CIP, design work was under contract.
 (2) Cobb Findley provided cost estimates for wetland mitigation.
 (3) Construction cost from estimate calculated by Jones and Carter.
 (4) No inflation applied to active project.

Project Costs	Prior Budget Projected Allocations by Fiscal Year									TOTAL		
Project Costs	Prior Budget	18/19	19/20	20/21	21/22	22/23	23/24	24/25	25/26	26/27	27/28	IOIAL
Land Acquisition/Wetland Mitigation		600,000										600,000
Design and Surveying		650,000										650,000
Construction		1,000,000	6,000,000									7,000,000
Contingency and Inflation												-
TOTAL	-	2,250,000	6,000,000	-	-	-	-	-	-	-	-	8,250,000

- " -	5. 5		Projected Allocations by Fiscal Year									70741
Funding Sources	Prior Funding -	18/19	19/20	20/21	21/22	22/23	23/24	24/25	25/26	26/27	27/28	TOTAL
Bond - Series 2014												-
Bond - Series 2015												-
Bond - Series 2016		385,000										385,000
Bond - Series 2017A		865,000										865,000
Bond - Series 2019		1,000,000	3,000,000									4,000,000
Bond - Series 2020			3,000,000									3,000,000
Bond - Series 2021												-
Bond - Series 2022												-
Bond - Series 2024												-
Bond - Series 2025												-
Bond - Series 2026												-
Bond - Series 2027												-
Bond - Series 2028												-
Grant												-
Impact fees												-
Unallocated funds												-
TOTAL	-	2,250,000	6,000,000	-	-	-	-	-	-	-	-	8,250,000

Project Name	Perry Ave. from FM 1409 to FM 565	SUMMA
Project Category	Transportation	SiDE OF
Project Number	RD-021	
Project Description	Extend Perry Avenue 1.28 miles to existing intersection of FM 565 and Oaks Grande Dr. Phase 1 includes storm sewer trunk main and paving for southern two lanes of boulevard section. Phase 2 includes buildout of remaining two boulevard lanes.	
Project Justification	Extension to FM 565 will create a new east-west thoroughfare, improving mobility for community members.	PERRYAVI



- Notes:
 (1) Construction cost from ARKK Engineers.
 (2) No inflation applied to active project.

Project Costs	Prior Budget Prior Budget								TOTAL			
Project Costs	Prior Budget	18/19	19/20	20/21	21/22	22/23	23/24	24/25	25/26	26/27	27/28	IOIAL
Land Acquisition												-
Design and Surveying		833,750										833,750
Construction			6,600,000									6,600,000
Contingency and Inflation												-
TOTAL	-	833,750	6,600,000	-	-	-	-	-	-	-	-	7,433,750

F	54.5		Projected Allocations by Fiscal Year									
Funding Sources	Prior Funding	18/19	19/20	20/21	21/22	22/23	23/24	24/25	25/26	26/27	27/28	TOTAL
Bond - Series 2014												-
Bond - Series 2015												-
Bond - Series 2016												-
Bond - Series 2017A		833,750										833,750
Bond - Series 2019			4,700,000									4,700,000
Bond - Series 2020			1,900,000									1,900,000
Bond - Series 2021												-
Bond - Series 2022												-
Bond - Series 2024												-
Bond - Series 2025												-
Bond - Series 2026												-
Bond - Series 2027												-
Bond - Series 2028												-
Grant												-
Impact fees												-
Unallocated funds												-
TOTAL	-	833,750	6,600,000	-	-	-	-	-	-	-	-	7,433,750

Project Name	Lakes of Champions Blvd. from Cotton Bayou to Perry Ave.
Project Category	Transportation
Project Number	RD-022
Project Description	Expand 0.93 mile of existing two-lane Lakes of Champions Boulevard to four-lane configuration with landscaped median. Includes paving, storm sewer, landscape, hardscape, and illumination.
Project Justification	Increase capacity and efficiency of Lakes of Champions to accommodate development east of Eagle Drive and better serve the needs of BHISD.



Notes: (1) Construction cost from city staff.

Project Coate	Dries Budget		Projected Allocations by Fiscal Year										
Project Costs	Prior Budget	18/19	19/20	20/21	21/22	22/23	23/24	24/25	25/26	26/27	27/28	TOTAL	
Land Acquisition												-	
Design and Surveying		300,000							301,800			601,800	
Construction									4,460,000			4,460,000	
Contingency and Inflation									709,000			709,000	
TOTAL	-	300,000	-	-	-	-	-	-	5,470,800	-	-	5,770,800	

F. allian On annua	D.C. E. J.P.				ı	Projected Allocati	ions by Fiscal Yea	ar				TOTAL
Funding Sources	Prior Funding -	18/19	19/20	20/21	21/22	22/23	23/24	24/25	25/26	26/27	27/28	TOTAL
Bond - Series 2014												-
Bond - Series 2015												-
Bond - Series 2016												-
Bond - Series 2017A		300,000										300,000
Bond - Series 2019												-
Bond - Series 2020												-
Bond - Series 2021												-
Bond - Series 2022												-
Bond - Series 2024												-
Bond - Series 2025												-
Bond - Series 2026									5,470,800			5,470,800
Bond - Series 2027												-
Bond - Series 2028												-
Grant												-
Impact fees												-
Unallocated funds												-
TOTAL	-	300,000	-	-	-	-	-	-	5,470,800	-	-	5,770,800

Project Name Street Res	urfacing - Phase 4
Project Category Train	nsportation
Project Number	RD-017
Project Description community. Includes s Streets include: Trinity I	and concrete streets within the come drainage improvements. Dr., Bridgette Ln., Kathleen Dr., vis Ln., and Krystine Dr.
	rete conditions necessitate ng on city streets.

- Notes:
 (1) Construction cost from city staff.
 (2) No inflation applied to active project.

Droinet Conta	Dries Budget	Projected Allocations by Fiscal Year													
Project Costs	Prior Budget	18/19	19/20	20/21	21/22	22/23	23/24	24/25	25/26	26/27	27/28	TOTAL			
Land Acquisition												-			
Design and Surveying		465,000										465,000			
Construction		3,100,000										3,100,000			
Contingency and Inflation												-			
TOTAL	-	3,565,000	-	-	-	-	-	-	-	-	-	3,565,000			

Funding Courses	Daisa Francisco				F	Projected Allocati	ions by Fiscal Ye	ar				TOTAL
Funding Sources	Prior Funding	18/19	19/20	20/21	21/22	22/23	23/24	24/25	25/26	26/27	27/28	TOTAL
Bond - Series 2014												-
Bond - Series 2015												-
Bond - Series 2016		3,565,000										3,565,000
Bond - Series 2017A												-
Bond - Series 2019												-
Bond - Series 2020												-
Bond - Series 2021												-
Bond - Series 2022												-
Bond - Series 2024												-
Bond - Series 2025												-
Bond - Series 2026												-
Bond - Series 2027												-
Bond - Series 2028												-
Grant												-
Impact fees												-
Unallocated funds												-
TOTAL	-	3,565,000	-	-	-	-	-	_	-	-	-	3,565,000

Project Name	Street Resurfacing - Phase 5	KINGS POINT OR
Project Category	Transportation	KINGS
Project Number	RD-024	CHERRY POINT DR
Project Description	Resurfacing of asphalt and concrete streets within the community. Includes some drainage, water, and sewe improvements. Streets include: Cherry Creek Dr., White Oak Ln., Cherry Point Rd., Royal Palm Dr., Sable Palm Dr., and Palm Dr.	
Project Justification	Deteriorating concrete conditions necessitate resurfacing on city streets.	Convile DR PERRY

- (1) Construction cost from city staff.(2) No inflation applied to active project.

Project Costs	Prior Budget		Projected Allocations by Fiscal Year								TOTAL	
Project Costs	Prior Budget	18/19	19/20	20/21	21/22	22/23	23/24	24/25	25/26	26/27	27/28	IOIAL
Land Acquisition												-
Design and Surveying		650,000										650,000
Construction			4,000,000				4,000,000					8,000,000
Contingency and Inflation							416,323					416,323
TOTAL	-	650,000	4,000,000	-	-	-	4,416,323	-	-	-	-	9,066,323

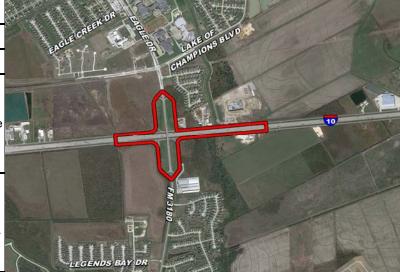
- " -						Projected Allocat	ions by Fiscal Yea	ar			T0741	
Funding Sources	Prior Funding	18/19	19/20	20/21	21/22	22/23	23/24	24/25	25/26	26/27	27/28	TOTAL
Bond - Series 2014												-
Bond - Series 2015												-
Bond - Series 2016												-
Bond - Series 2017A		650,000										650,000
Bond - Series 2019												-
Bond - Series 2020			4,000,000									4,000,000
Bond - Series 2021												-
Bond - Series 2022												-
Bond - Series 2024							4,416,323					4,416,323
Bond - Series 2025												-
Bond - Series 2026												-
Bond - Series 2027												-
Bond - Series 2028												-
Grant												-
Impact fees												-
Unallocated funds												-
TOTAL	-	650,000	4,000,000	-	-	-	4,416,323	-	-	-	-	9,066,323

- Notes:
 (1) Design cost from city staff.
 (2) Project scheduled to follow TxDOT construction.

Project Costs	Prior Budget	Projected Allocations by Fiscal Year										
Project Costs	Prior Budget	18/19	19/20	20/21	21/22	22/23	23/24	24/25	25/26	26/27	27/28	TOTAL
Land Acquisition												-
Design and Surveying		100,000		150,000								250,000
Construction					500,000		1,500,000					2,000,000
Contingency and Inflation				7,000	31,000		157,000					195,000
TOTAL	-	100,000	-	157,000	531,000	-	1,657,000	-	-	-	-	2,445,000

F	Dries Funding				Р	Projected Allocat	ions by Fiscal Year	•				TOTAL
Funding Sources	Prior Funding	18/19	19/20	20/21	21/22	22/23	23/24	24/25	25/26	26/27	27/28	TOTAL
Bond - Series 2014												-
Bond - Series 2015		100,000										100,000
Bond - Series 2016												-
Bond - Series 2017A												-
Bond - Series 2019												-
Bond - Series 2020												-
Bond - Series 2021				157,000								157,000
Bond - Series 2022					531,000							531,000
Bond - Series 2024							1,657,000					1,657,000
Bond - Series 2025												-
Bond - Series 2026												-
Bond - Series 2027												-
Bond - Series 2028												-
Grant												-
Impact fees												-
Unallocated funds												-
TOTAL	-	100,000	-	157,000	531,000	-	1,657,000	-	_	-	-	2,445,000

Project Name	Interstate 10 Gateway Enhancements
Project Category	Transportation
Project Number	TBD
Project Description	Design and construction of monumentation and beautification at Eagle Drive overpass along Interstate 10.
Project Justification	Monumentation will welcome Mont Belvieu residents and visitors and help establish city brand and identity.

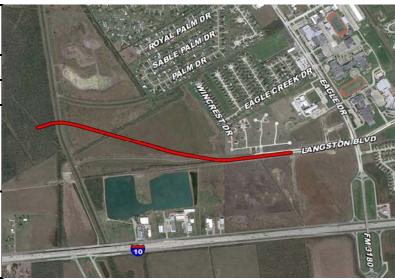


- Notes:
 (1) Construction cost from city staff.
 (2) Project scheduled to follow TxDOT construction.

Dreiget Coate	Dries Budget	Projected Allocations by Fiscal Year										
Project Costs	Prior Budget	18/19	19/20	20/21	21/22	22/23	23/24	24/25	25/26	26/27	27/28	TOTAL
Land Acquisition												-
Design and Surveying			125,000									125,000
Construction							2,000,000					2,000,000
Contingency and Inflation			3,000				209,000					212,000
TOTAL	-	-	128,000	ı	-	-	2,209,000	-	1	-	-	2,337,000

5	Barrier and a	Projected Allocations by Fiscal Year										
Funding Sources	Prior Funding	18/19	19/20	20/21	21/22	22/23	23/24	24/25	25/26	26/27	27/28	TOTAL
Bond - Series 2014												-
Bond - Series 2015												_
Bond - Series 2016												-
Bond - Series 2017A												-
Bond - Series 2019												-
Bond - Series 2020			128,000									128,000
Bond - Series 2021												-
Bond - Series 2022												-
Bond - Series 2024							2,209,000					2,209,000
Bond - Series 2025												-
Bond - Series 2026												-
Bond - Series 2027												-
Bond - Series 2028												_
Grant												-
Impact fees												-
Unallocated funds												-
TOTAL	-	-	128,000	-	-	-	2,209,000	-	_	-	-	2,337,000

Project Name	Langston Blvd. from Eagle Dr. to Grand Parkway - Complete Boulevard, Landscaping, Hardscaping, Illumination
Project Category	Transportation
Project Number	TBD
Project Description	Construct final two lanes to expand roadway to complete boulevard configuration. Install decorative landscaping, specialty lighting, and paving along Langston Blvd. as elements of the future Hackberry Park.
Project Justification	Development and Grand Parkway necessitate additional roadway capacity to serve community. Aesthetic improvements positively impact the community. The road is a major component of the future Hackberry Park as adopted by City Council.



- Notes:
 (1) Construction cost from city staff.
 (2) Project in +5 year range.

Project Costs	Dries Budget				I	Projected Allocati	ons by Fiscal Yea	ar				TOTAL
Project Costs	Prior Budget	18/19	19/20	20/21	21/22	22/23	23/24	24/25	25/26	26/27	27/28	IOIAL
Land Acquisition												-
Design and Surveying											459,000	459,000
Construction											3,060,000	3,060,000
Contingency and Inflation											687,000	687,000
TOTAL	-	-	-	-	-	-	-	-	-	-	4,206,000	4,206,000

F	Direction of the second					Projected Allocati	ions by Fiscal Yea	ar				TOTAL
Funding Sources	Prior Funding -	18/19	19/20	20/21	21/22	22/23	23/24	24/25	25/26	26/27	27/28	TOTAL
Bond - Series 2014												-
Bond - Series 2015												-
Bond - Series 2016												-
Bond - Series 2017A												-
Bond - Series 2019												-
Bond - Series 2020												-
Bond - Series 2021												-
Bond - Series 2022												-
Bond - Series 2024												-
Bond - Series 2025												-
Bond - Series 2026												-
Bond - Series 2027												-
Bond - Series 2028											4,206,000	4,206,000
Grant												-
Impact fees												-
Unallocated funds												-
TOTAL	-	-	-	-	-	-	-	-	-	-	4,206,000	4,206,000

Project Name	Perry Ave. from WWTP to FM 1409
Project Category	Transportation
Project Number	TBD
Project Description	Construct 0.87 mile of two-lane roadway to complete buildout of the Perry Avenue boulevard section. Includes pavement and storm sewer.
Project Justification	New development and population growth necessitate expansion of city road network. Perry Ave. extension will accommodate traffic from BHIS and future FM 1409.

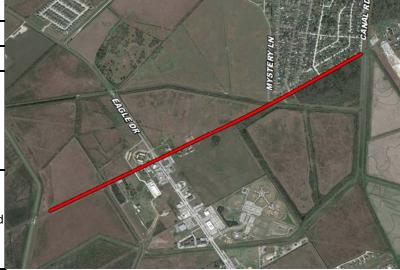


- (1) Construction cost from estimate calculated by Jones and Carter.(2) Potential cost share with Barbers Hill Independent School District.

Project Conto	Dries Budget	Projected Allocations by Fiscal Year										
Project Costs	Prior Budget	18/19	19/20	20/21	21/22	22/23	23/24	24/25	25/26	26/27	27/28	TOTAL
Land Acquisition												-
Design and Surveying			146,000									146,000
Construction				1,181,000								1,181,000
Contingency and Inflation			3,000	48,000								51,000
TOTAL	-	-	149,000	1,229,000	-	-	-	-	-	-	-	1,378,000

F	B. C. C. C.					Projected Allocat	ions by Fiscal Yea	ar				TOTAL
Funding Sources	Prior Funding	18/19	19/20	20/21	21/22	22/23	23/24	24/25	25/26	26/27	27/28	TOTAL
Bond - Series 2014												-
Bond - Series 2015												-
Bond - Series 2016			149,000									149,000
Bond - Series 2017A				1,229,000								1,229,000
Bond - Series 2019												-
Bond - Series 2020												-
Bond - Series 2021												-
Bond - Series 2022												-
Bond - Series 2024												-
Bond - Series 2025												-
Bond - Series 2026												-
Bond - Series 2027												-
Bond - Series 2028												-
Grant												-
Impact fees												-
Unallocated funds												-
TOTAL	-	-	149,000	1,229,000	-	-	-	-	-	-	-	1,378,000

Project Name	FM 565 Reconstruction	(a
Project Category	Transportation	No.
Project Number	TBD	
Project Description	Reconstruction of FM 565 from Grand Parkway to Canal St. in support of the planned Town Center. Project will consist of two phases: (1) 3,300 LF of urban boulevard from Grand Parkway to Eagle Drive (102-ft ROW) and (2) 6,400 LF of improved roadway from Eagle Dr. to Canal St. (70-ft ROW).	
Project Justification	To support the development of the Town Center proposed by the Mont Belvieu Livable Centers Study (2018), public infrastructure improvements are needed along FM 565, which is a central corridor within the Town Center.	



- (1) Construction unit costs adapted from reconstruction costs for Eagle Drive between Interstate 10 and FM 565 (2011).
 (2) Project in 5 to 10 year range.
 (3) Contingent upon grant funding (80% grant, 20% local).
 (4) Inflation calculated from 2011 base year.

Project Coate	Project Costs Prior Budget		Projected Allocations by Fiscal Year										
Project Costs	Prior Budget	18/19	19/20	20/21	21/22	22/23	23/24	24/25	25/26	26/27	27/28	TOTAL	
Land Acquisition												-	
Design and Surveying										1,750,000		1,750,000	
Construction										11,656,000		11,656,000	
Contingency and Inflation										4,637,000		4,637,000	
TOTAL	-	-	-	-	-	-	-	-	-	18,043,000	-	18,043,000	

Fdina O	Dei au Farradiu a					Projected Allocat	ions by Fiscal Yea	ar				TOTAL
Funding Sources	Prior Funding -	18/19	19/20	20/21	21/22	22/23	23/24	24/25	25/26	26/27	27/28	TOTAL
Bond - Series 2014												-
Bond - Series 2015												-
Bond - Series 2016												-
Bond - Series 2017A												-
Bond - Series 2019												-
Bond - Series 2020												-
Bond - Series 2021												-
Bond - Series 2022												-
Bond - Series 2024												-
Bond - Series 2025												-
Bond - Series 2026												-
Bond - Series 2027												-
Bond - Series 2028												-
Grant										14,434,400		14,434,400
Impact fees												-
Unallocated funds										3,608,600		3,608,600
TOTAL	-	-	-	-	-	-	-	_	-	18,043,000	-	18,043,000

Project Name	Eagle Dr. from FM 565 to SH 146	
Project Category	Transportation	POINT DR
Project Number	TBD	CHERRY, PC
Project Description	Reconstruction of Eagle Dr. from FM 565 to SH 146 from undivided 2-lane roadway to divided 4-lane boulevard.	Halk Day
Project Justification	New development north of FM 565 necessitates increased roadway capacity to better serve community members.	Loop 200

- (1) Construction unit costs adapted from reconstruction costs for Eagle Drive between Interstate 10 and FM 565 (2011).
 (2) Project in 5 to 10 year range.
 (3) Contingent upon grant funding (80% grant, 20% local).
 (4) Inflation calculated from 2011 base year.

Project Coate	Project Costs Prior Budget		Projected Allocations by Fiscal Year											
Project Costs	Prior Budget	18/19	19/20	20/21	21/22	22/23	23/24	24/25	25/26	26/27	27/28	TOTAL		
Land Acquisition												-		
Design and Surveying									2,710,000			2,710,000		
Construction									18,031,000			18,031,000		
Contingency and Inflation									6,627,000			6,627,000		
TOTAL	-	-	-	-	-	-	-	-	27,368,000	-	-	27,368,000		

F all a Oa aaa	Barrier and a					Projected Allocat	ions by Fiscal Yea	ar				TOTAL
Funding Sources	Prior Funding	18/19	19/20	20/21	21/22	22/23	23/24	24/25	25/26	26/27	27/28	TOTAL
Bond - Series 2014												-
Bond - Series 2015												-
Bond - Series 2016												-
Bond - Series 2017A												-
Bond - Series 2019												-
Bond - Series 2020												_
Bond - Series 2021												-
Bond - Series 2022												-
Bond - Series 2024												_
Bond - Series 2025												-
Bond - Series 2026												-
Bond - Series 2027												-
Bond - Series 2028												_
Grant									21,894,400			21,894,400
Impact fees												-
Unallocated funds									5,473,600			5,473,600
TOTAL	-	-	-	-	-	-	-	-	27,368,000	-	-	27,368,000

Project Name	Hackberry Park							
Project Category	Parks and Recreation							
Project Number	TBD							
Project Description	Design and development costs associated with the creation of Hackberry Park, including detention ponds and amenities.							
Project Justification	Detention ponds necessary to mitigate drainage impact of future development. Additionally, new public park will improve the quality of life of Mont Belvieu community members.							



- (1) Construction cost from city staff \$1 million per year for 10 years.
 (2) Design cost approximately 11% of construction cost.
 (3) Potential for partnership with developers for payment of \$36,000 per acre-foot of storage.
 (4) No inflation applied to this project.

Project Costs	Prior Budget		Projected Allocations by Fiscal Year										
Project Costs	Prior Budget	18/19	19/20	20/21	21/22	22/23	23/24	24/25	25/26	26/27	27/28	TOTAL	
Land Acquisition												-	
Design and Surveying				100,000	100,000		100,000	100,000	200,000	200,000	100,000	900,000	
Construction				900,000	900,000		900,000	900,000	1,800,000	1,800,000	900,000	8,100,000	
Contingency and Inflation												-	
TOTAL	-	-	-	1,000,000	1,000,000	-	1,000,000	1,000,000	2,000,000	2,000,000	1,000,000	9,000,000	

F	D.C. E. J.P.				Р	rojected Allocati	ons by Fiscal Yea	r				TOTAL
Funding Sources	Prior Funding	18/19	19/20	20/21	21/22	22/23	23/24	24/25	25/26	26/27	27/28	TOTAL
Bond - Series 2014												-
Bond - Series 2015												-
Bond - Series 2016												-
Bond - Series 2017A												-
Bond - Series 2019												-
Bond - Series 2020												-
Bond - Series 2021				1,000,000								1,000,000
Bond - Series 2022					1,000,000							1,000,000
Bond - Series 2024							1,000,000					1,000,000
Bond - Series 2025								1,000,000				1,000,000
Bond - Series 2026									2,000,000			2,000,000
Bond - Series 2027										2,000,000		2,000,000
Bond - Series 2028											1,000,000	1,000,000
Grant												-
Impact fees												-
Unallocated funds												-
TOTAL	-	-	-	1,000,000	1,000,000	-	1,000,000	1,000,000	2,000,000	2,000,000	1,000,000	9,000,000

Project Name	Drainage Master Plan
Project Category	Drainage
Project Number	DR-010
Project Description	Engineering consultant shall perform analysis of existing drainage system and identify necessary future improvements. Includes analysis of areas flooded during Hurricane Harvey.
Project Justification	Population growth, development, and aging infrastructure necessitate a plan for how to best distribute city resources towards drainage issues.

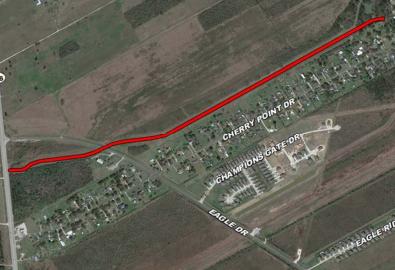


- Notes:
 (1) Consulting services cost from city staff.
 (2) No inflation applied to active planning project.

Project Costs	Dries Budget	Projected Allocations by Fiscal Year									TOTAL	
	Prior Budget	18/19	19/20	20/21	21/22	22/23	23/24	24/25	25/26	26/27	27/28	IOIAL
Land Acquisition												-
Design and Surveying		350,000										350,000
Construction												-
Contingency and Inflation												-
TOTAL	-	350,000	-	-	-	-	-	-	-	-	-	350,000

Frankling Occurred	Daise Francisco		Projected Allocations by Fiscal Year										
Funding Sources	Prior Funding	18/19	19/20	20/21	21/22	22/23	23/24	24/25	25/26	26/27	27/28	TOTAL	
Bond - Series 2014		350,000										350,000	
Bond - Series 2015												-	
Bond - Series 2016												-	
Bond - Series 2017A												-	
Bond - Series 2019												-	
Bond - Series 2020												-	
Bond - Series 2021												-	
Bond - Series 2022												-	
Bond - Series 2024												-	
Bond - Series 2025												-	
Bond - Series 2026												-	
Bond - Series 2027												-	
Bond - Series 2028												-	
Grant												-	
Impact fees												-	
Unallocated funds												-	
TOTAL	-	350,000	-	-	-	-	-	_	-	-	-	350,000	

Project Name	Cherry Point Drainage – Conveyance Solution
Project Category	Drainage
Project Number	TBD
Project Description	Enlarge existing Cherry Point drainage channel from SH 146 to a point 1.2 miles downstream as a trapezoidal grass channel. Near Cherry Point Drive, channel will be enlarged into a trapezoidal concretelined channel. Also includes construction of mitigation pond.
Project Justification	Insufficient drainage within the Cherry Point watershed currently causes ponding in subdivisions and bridge overtopping during storm events.



- (1) Construction cost estimate from City of Mont Belvieu Master Drainage Plan (Klotz Associates, 2009) and direction from city staff.
 (2) Design cost assumed to be 12% of construction cost.
 (3) Contingent on FEMA grant funding (75% federal, 25% local).

Droinet Conta	Dries Budget	Projected Allocations by Fiscal Year										TOTAL
Project Costs	Prior Budget	18/19	19/20	20/21	21/22	22/23	23/24	24/25	25/26	26/27	27/28	IOIAL
Land Acquisition												-
Design and Surveying				600,000								600,000
Construction					5,000,000							5,000,000
Contingency and Inflation				25,000	307,000							332,000
TOTAL	-	-	-	625,000	5,307,000	-	-	-	-	-	_	5,932,000

From diversi Occurred	Daisa Francisco	Prior Funding Projected Allocations by Fiscal Year										
Funding Sources	Prior Funding	18/19	19/20	20/21	21/22	22/23	23/24	24/25	25/26	26/27	27/28	TOTAL
Bond - Series 2014												-
Bond - Series 2015												-
Bond - Series 2016												-
Bond - Series 2017A												-
Bond - Series 2019												-
Bond - Series 2020												-
Bond - Series 2021												-
Bond - Series 2022												-
Bond - Series 2024												-
Bond - Series 2025												-
Bond - Series 2026												-
Bond - Series 2027												-
Bond - Series 2028												-
Grant				468,750	3,980,250							4,449,000
Impact fees												-
Unallocated funds				156,250	1,326,750							1,483,000
TOTAL	-	-	-	625,000	5,307,000	-	-	-	-	-	-	5,932,000

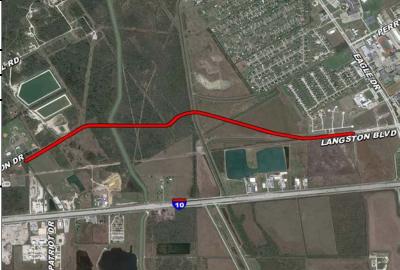
Project Name	Cotton Bayou Diversion Channel	
Project Category	Drainage	
Project Number	TBD	
Project Description	Construction of a 15,200 LF, 1,000 CFS overflow channel to service the Cotton Bayou watershed.	PERRY AVE
Project Justification	Mitigation of drainage issues related to ponding withir the watershed, especially between Eagle Drive and Cotton Bayou.	CLE DR

- (1) Construction cost estimate from City of Mont Belvieu Cotton Bayou Overflow Channel Feasibility Report (RPS Klotz Associates, 2016).
 (2) Design cost assumed to be 15% of construction cost.
 (3) Contingent on FEMA grant funding (75% federal, 25% local).
 (4) Inflation calculated from 2016 base year.

Project Costs	Dries Budget		Projected Allocations by Fiscal Year										
	Prior Budget	18/19	19/20	20/21	21/22	22/23	23/24	24/25	25/26	26/27	27/28	TOTAL	
Land Acquisition											2,213,000	2,213,000	
Design and Surveying											854,700	854,700	
Construction											5,698,000	5,698,000	
Contingency and Inflation											4,507,000	4,507,000	
TOTAL	-	-	-	-	-	-	-	-	-	-	13,272,700	13,272,700	

Franklin in Occurred	Daisa Francisca					Projected Allocat	ions by Fiscal Yea	ar				TOTAL
Funding Sources	Prior Funding	18/19	19/20	20/21	21/22	22/23	23/24	24/25	25/26	26/27	27/28	TOTAL
Bond - Series 2014												-
Bond - Series 2015												-
Bond - Series 2016												-
Bond - Series 2017A												-
Bond - Series 2019												-
Bond - Series 2020												-
Bond - Series 2021												-
Bond - Series 2022												-
Bond - Series 2024												-
Bond - Series 2025												-
Bond - Series 2026												-
Bond - Series 2027												-
Bond - Series 2028												-
Grant											9,954,525	9,954,525
Impact fees												-
Unallocated funds											3,318,175	3,318,175
TOTAL	-	-	-	-	-	-	-	-	-	-	13,272,700	13,272,700

Project Name	12" Waterline from Magnolia Landing to Langston Blvd.	
Project Category	Water	ERO
Project Number	WA-007	
Project Description	Design and construction 1.87 miles of new 12-inch water line and associated infrastructure.	on or
Project Justification	Additional water service needed to support future residential and commercial development. New waterline will close loop south of the City and provide water for businesses on Interstate 10.	LA TRIBUTE OF THE PROPERTY OF



- (1) Construction cost from internal estimate calculated by Jones & Carter.(2) No inflation applied to active project.

Project Costs Pr	Dries Budget				Projected Allocations by Fiscal Year							
	Prior Budget	18/19	19/20	20/21	21/22	22/23	23/24	24/25	25/26	26/27	27/28	TOTAL
Land Acquisition		100,000										100,000
Design and Surveying		300,000	150,000									450,000
Construction		1,100,000	1,100,000									2,200,000
Contingency and Inflation												-
TOTAL	-	1,500,000	1,250,000	-	-	-	-	-	-	-	-	2,750,000

Formalism Commons	Dui en Franciio a					Projected Allocati	ions by Fiscal Yea	ar				TOTAL
Funding Sources	Prior Funding	18/19	19/20	20/21	21/22	22/23	23/24	24/25	25/26	26/27	27/28	TOTAL
Bond - Series 2014												-
Bond - Series 2015												-
Bond - Series 2016												-
Bond - Series 2017A												-
Bond - Series 2019		1,500,000	1,250,000									2,750,000
Bond - Series 2020												-
Bond - Series 2021												-
Bond - Series 2022												-
Bond - Series 2024												-
Bond - Series 2025												-
Bond - Series 2026												-
Bond - Series 2027												-
Bond - Series 2028												-
Grant												-
Impact fees												-
Unallocated funds												-
TOTAL	-	1,500,000	1,250,000	-	-	-	-	-	-	-	-	2,750,000

Project Name	Waterline Hatcherville
Project Category	Water
Project Number	TBD
Project Description	Replacement of existing 2.22-mile 8" water line heading south from 12849 Hatcherville Rd. to the intersection of Hatcherville Rd. and Crosby Rd., then east on Crosby Rd. to the intersection with SH 146.
Project Justification	Increase capacity of aged infrastructure to better service local industry.



Notes:

(1) Construction cost from estimate calculated by Jones and Carter.(2) Due to high density of pipelines, assume entire water line will be bored.

Project Coats	Dries Budget				Projected Allocations by Fiscal Year								
Project Costs	Prior Budget	18/19	19/20	20/21	21/22	22/23	23/24	24/25	25/26	26/27	27/28	TOTAL	
Land Acquisition												-	
Design and Surveying								527,370				527,370	
Construction								3,515,800				3,515,800	
Contingency and Inflation								915,317				915,317	
TOTAL	-	-	-	-	-	-	-	4,958,487	-	-	-	4,958,487	

F. and in an Occurred	Daise Franchises	Projected Allocations by Fiscal Year											
Funding Sources	Prior Funding	18/19	19/20	20/21	21/22	22/23	23/24	24/25	25/26	26/27	27/28	TOTAL	
Bond - Series 2014												-	
Bond - Series 2015												-	
Bond - Series 2016												-	
Bond - Series 2017A												-	
Bond - Series 2019												-	
Bond - Series 2020												-	
Bond - Series 2021												-	
Bond - Series 2022												-	
Bond - Series 2024												-	
Bond - Series 2025								4,958,487				4,958,487	
Bond - Series 2026												-	
Bond - Series 2027												-	
Bond - Series 2028												-	
Grant												-	
Impact fees												-	
Unallocated funds													
TOTAL	-	-	-	-	-	-	-	4,958,487	-	-	-	4,958,487	

Project Name	12" Waterline along North SH 146	
Project Category	Water	146
Project Number	TBD	
Project Description	Construction of new 1.11-mile water line heading north from north bank of CWA Canal along SH 146, then east along FM 3360 to city limit south of Cherry Point Road.	
Project Justification	New waterline will provide additional capacity to northern section of the city and complete the loop in the existing waterline network.	146

- Notes:
 (1) Construction cost from city staff.
 (2) Project in +5 year range.
 (3) Design has been completed.

Dreiget Coate	Prior Budget		Projected Allocations by Fiscal Year											
Project Costs	Prior Budget	18/19	19/20	20/21	21/22	22/23	23/24	24/25	25/26	26/27	27/28	TOTAL		
Land Acquisition					100,000							100,000		
Design and Surveying												-		
Construction						1,400,000						1,400,000		
Contingency and Inflation					7,000	116,000						123,000		
TOTAL	-	1	-	-	107,000	1,516,000	-	-	1	-	-	1,623,000		

F	B. C. F. C. P. C.				P	rojected Allocation	ons by Fiscal Ye	ar				TOTAL
Funding Sources	Prior Funding	18/19	19/20	20/21	21/22	22/23	23/24	24/25	25/26	26/27	27/28	TOTAL
Bond - Series 2014												-
Bond - Series 2015												-
Bond - Series 2016												-
Bond - Series 2017A												-
Bond - Series 2019												-
Bond - Series 2020												-
Bond - Series 2021												-
Bond - Series 2022												-
Bond - Series 2024												-
Bond - Series 2025												-
Bond - Series 2026												-
Bond - Series 2027												-
Bond - Series 2028												-
Grant												-
Impact fees					107,000	1,516,000						1,623,000
Unallocated funds												-
TOTAL	-	-	-	-	107,000	1,516,000	-	-	-	-	-	1,623,000

Project Name	Perry Well Rehabilitation	
Project Category	Water	admiodRDR
Project Number	TBD	and one wood of the
Project Description	Rehabilitation and maintenance of existing water well.	
Project Justification	Aging infrastructure requires renovation to meet demands of growing community.	

Notes: (1) Construction cost from city staff.

Drainet Conto	Dries Budget	Projected Allocations by Fiscal Year										
Project Costs	Prior Budget	18/19	19/20	20/21	21/22	22/23	23/24	24/25	25/26	26/27	27/28	TOTAL
Land Acquisition												-
Design and Surveying												-
Construction		100,000										100,000
Contingency and Inflation												-
TOTAL	-	100,000	-	-	-	-	-	-	-	-	-	100,000

Fording Comme	Daise Free diese				ı	Projected Allocati	ions by Fiscal Yea	ar				TOTAL
Funding Sources	Prior Funding -	18/19	19/20	20/21	21/22	22/23	23/24	24/25	25/26	26/27	27/28	TOTAL
Bond - Series 2014												-
Bond - Series 2015		100,000										100,000
Bond - Series 2016												-
Bond - Series 2017A												-
Bond - Series 2019												-
Bond - Series 2020												-
Bond - Series 2021												-
Bond - Series 2022												-
Bond - Series 2024												-
Bond - Series 2025												-
Bond - Series 2026												-
Bond - Series 2027												-
Bond - Series 2028												-
Grant												-
Impact fees												-
Unallocated funds												-
TOTAL	-	100,000	-	-	-	-	-	-	-	-	-	100,000

Project Name	Wastewater Treatment Plant (WWTP) Reconstruction					
Project Category	Wastewater					
Project Number SS-002						
Project Description	Expansion of the 1.5MGD WWTP to 4.5 MGD through the construction of a new facility and repurposing of the existing facility.					
Project Justification	Current WWTP is nearing capacity and must be expanded to meet future demand. Expansion shall also bring facility into compliance with TCEQ regulations.					



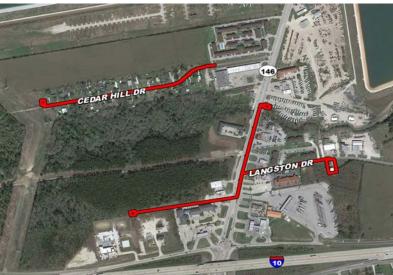
- (1) Cost from estimate produced by Jones & Carter based on estimated need of additional 3 MGD of capacity.
 (2) Does not include costs for interim phase.
 (3) Construction cost includes construction management and inspection

- (4) Phase I = \$15 million for capacity of 1.5 MGD.
 (5) Phase II = \$18 million for capacity of 1.5 MGD to include a factor for inflation of approximately 16%.

Project Costs	Dries Budget				ı	Projected Allocations by Fiscal Year						
Project Costs	Prior Budget	18/19	19/20	20/21	21/22	22/23	23/24	24/25	25/26	26/27	27/28	TOTAL
Land Acquisition												-
Design and Surveying		1,000,000	600,000					1,500,000	500,000			3,600,000
Construction			3,000,000	6,500,000	6,500,000				9,000,000	9,000,000		34,000,000
Contingency and Inflation												-
TOTAL	-	1,000,000	3,600,000	6,500,000	6,500,000	-	-	1,500,000	9,500,000	9,000,000	-	37,600,000

F	Duian Francisco				Pr	ojected Allocat	ions by Fiscal Ye	ar				TOTAL
Funding Sources	Prior Funding	18/19	19/20	20/21	21/22	22/23	23/24	24/25	25/26	26/27	27/28	TOTAL
Bond - Series 2014												-
Bond - Series 2015												-
Bond - Series 2016												-
Bond - Series 2017A												-
Bond - Series 2019		1,000,000	3,600,000	250,000								4,850,000
Bond - Series 2020				6,250,000	6,500,000							12,750,000
Bond - Series 2021												-
Bond - Series 2022												-
Bond - Series 2024								1,500,000	500,000			2,000,000
Bond - Series 2025									9,000,000	9,000,000		18,000,000
Bond - Series 2026												-
Bond - Series 2027												-
Bond - Series 2028												-
Grant												-
Impact fees												-
Unallocated funds												-
TOTAL	-	1,000,000	3,600,000	6,500,000	6,500,000	-	-	1,500,000	9,500,000	9,000,000	-	37,600,000

Project Name	Lift Station Abandonment	*
Project Category	Wastewater	
Project Number	TBD	
Project Description	Includes abandonment of three lift stations, construction of a new lift station on Langston Dr., abandonment of approximately 6,800 LF of sanitary sewer, and installation of approximately 1,800 LF of force main and 3,200 LF of gravity sewer.	CEDAR HILL DR
Project Justification	Aging infrastructure must be replaced to serve local industry.	



Notes:

(1) Construction and contingency costs from City of Mont Belvieu
Wastewater Collection System Planning Study (Parsons, October 2018).
(2) Contingent on FEMA grant funding (75% federal, 25% local).

Project Costs	Prior Budget	Projected Allocations by Fiscal Year										
	Prior Budget	18/19	19/20	20/21	21/22	22/23	23/24	24/25	25/26	26/27	27/28	TOTAL
Land Acquisition												-
Design and Surveying			350,000									350,000
Construction			2,810,000									2,810,000
Contingency and Inflation			64,000									64,000
TOTAL	-	-	3,224,000	-	-	-	-	-	-	-	-	3,224,000

F all a Oa aaa	B. C. F. C. F. C.	Projected Allocations by Fiscal Year										
Funding Sources	Prior Funding	18/19	19/20	20/21	21/22	22/23	23/24	24/25	25/26	26/27	27/28	TOTAL
Bond - Series 2014												-
Bond - Series 2015												-
Bond - Series 2016												-
Bond - Series 2017A												-
Bond - Series 2019												-
Bond - Series 2020												-
Bond - Series 2021												-
Bond - Series 2022												-
Bond - Series 2024												-
Bond - Series 2025												-
Bond - Series 2026												-
Bond - Series 2027												-
Bond - Series 2028												-
Grant			2,418,000									2,418,000
Impact fees												-
Unallocated funds			806,000									806,000
TOTAL	-	-	3,224,000	-	-	-	-	-	-	-	-	3,224,000

Project Name	Southern East-West Deep Sewer	III
Project Category	Wastewater	0002
Project Number	TBD	
Project Description	Design and construction of 17,400 LF of deep sanitary sewer (varying sizes) connecting lift station 11 to existing 42" sewer at Perry Ave. and Eagle Dr. along Langston Blvd.	HILL DR
Project Justification	Additional system capacity from new sanitary sewer connection will offset inflow and infiltration.	



Notes:

(1) Construction and contingency costs from City of Mont Belvieu
Wastewater Collection System Planning Study (Parsons, October 2018).
(2) Contingent on FEMA grant funding (75% federal, 25% local).

Project Costs	Dries Budget	Projected Allocations by Fiscal Year										
	Prior Budget	18/19	19/20	20/21	21/22	22/23	23/24	24/25	25/26	26/27	27/28	TOTAL
Land Acquisition												-
Design and Surveying							753,000					753,000
Construction							5,015,000					5,015,000
Contingency and Inflation							2,106,000					2,106,000
TOTAL	-	-	-	-	-	-	7,874,000	-	-	-	-	7,874,000

Franklin n. Ooranno	Dais a Francisco	Projected Allocations by Fiscal Year										
Funding Sources	Prior Funding	18/19	19/20	20/21	21/22	22/23	23/24	24/25	25/26	26/27	27/28	TOTAL
Bond - Series 2014												-
Bond - Series 2015												-
Bond - Series 2016												-
Bond - Series 2017A												-
Bond - Series 2019												-
Bond - Series 2020												-
Bond - Series 2021												-
Bond - Series 2022												-
Bond - Series 2024												_
Bond - Series 2025												-
Bond - Series 2026												-
Bond - Series 2027												-
Bond - Series 2028												_
Grant							5,905,500					5,905,500
Impact fees												-
Unallocated funds							1,968,500					1,968,500
TOTAL	-	-	_	-	-	-	7,874,000	-	-	-	-	7,874,000

Project Name	Salaries	SH 11.
Project Category	Miscellaneous	166
Project Number	N/A	OOMT OF
Project Description	Allocations for salaries for city staff.	THE SUMMYSIDE DR
Project Justification	Allocations for salaries for city staff.	SUN OIL RD

Notes: (1) Costs from city staff. Assume 5% annual inflation.

Project Costs	Prior Budget	Projected Allocations by Fiscal Year										TOTAL
	Prior Budget	18/19	19/20	20/21	21/22	22/23	23/24	24/25	25/26	26/27	27/28	IOIAL
Land Acquisition												-
Design and Surveying												-
Construction												-
Contingency and Inflation												-
TOTAL	-	1,131,593	1,188,173	1,247,581	1,309,960	1,375,458	1,444,231	1,516,443	1,592,265	1,671,878	1,755,472	14,233,055

F	545	Projected Allocations by Fiscal Year										
Funding Sources	Prior Funding -	18/19	19/20	20/21	21/22	22/23	23/24	24/25	25/26	26/27	27/28	TOTAL
Bond - Series 2014												-
Bond - Series 2015		1,131,593										1,131,593
Bond - Series 2016												-
Bond - Series 2017A												-
Bond - Series 2019			1,188,173	1,247,581								2,435,754
Bond - Series 2020												-
Bond - Series 2021					1,309,960							1,309,960
Bond - Series 2022						1,375,458						1,375,458
Bond - Series 2024							1,444,231	1,516,443				2,960,674
Bond - Series 2025									1,592,265			1,592,265
Bond - Series 2026										1,671,878		1,671,878
Bond - Series 2027											1,755,472	1,755,472
Bond - Series 2028												-
Grant												-
Impact fees												-
Unallocated funds												-
TOTAL	-	1,131,593	1,188,173	1,247,581	1,309,960	1,375,458	1,444,231	1,516,443	1,592,265	1,671,878	1,755,472	14,233,055